Overview Plan



The information provided on this map is intended to be general information only. While considerable effort has been made to ensure that the information provided on this map is accurate, current and otherwise adequate in all respects, Queenstown Lakes District Council does not accept any responsibility for content and shall not be responsible for, and excludes all liability, with relation to any claims whatsoever arising from the use of this map and data held within.



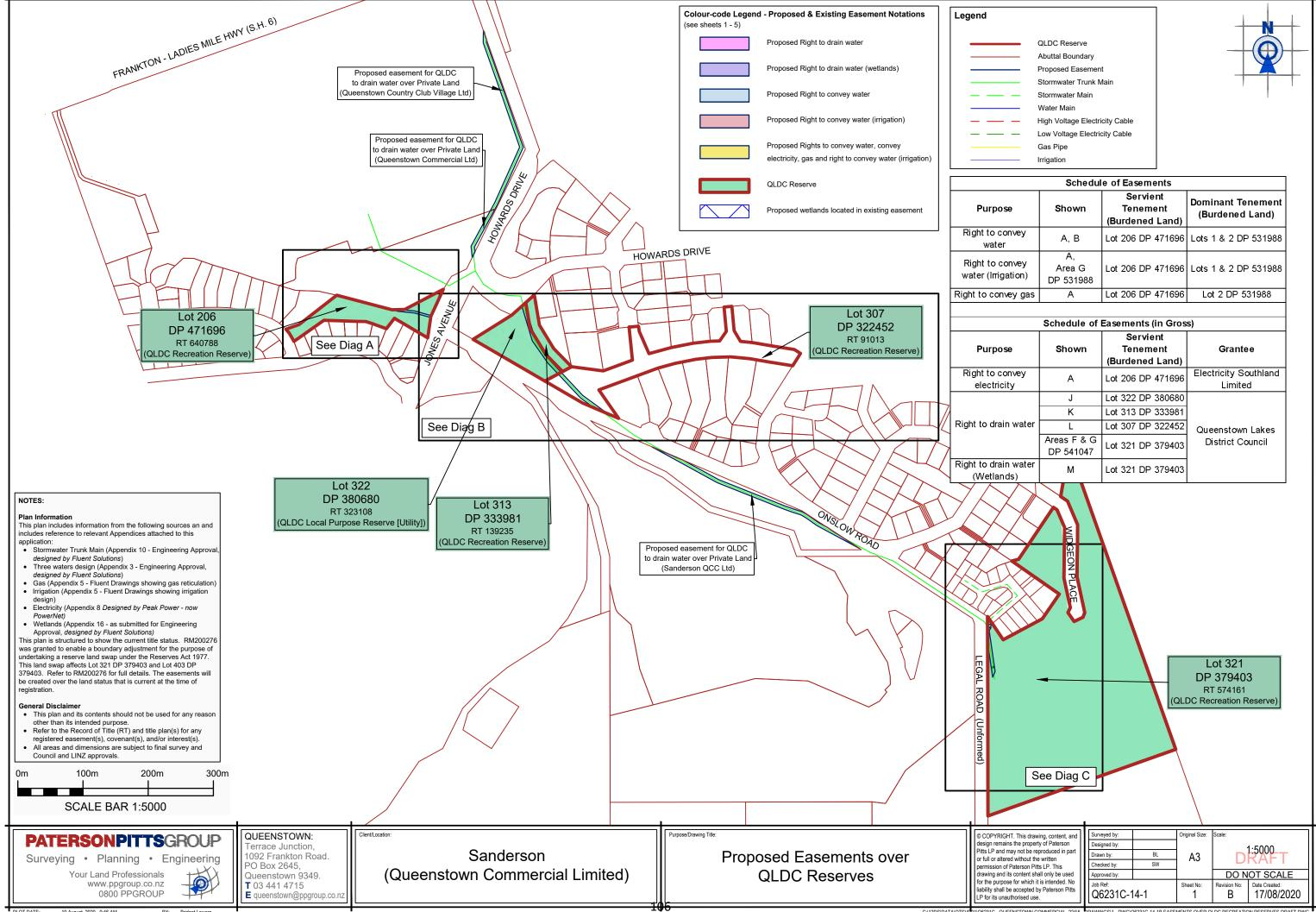
Scale: 1:9,028

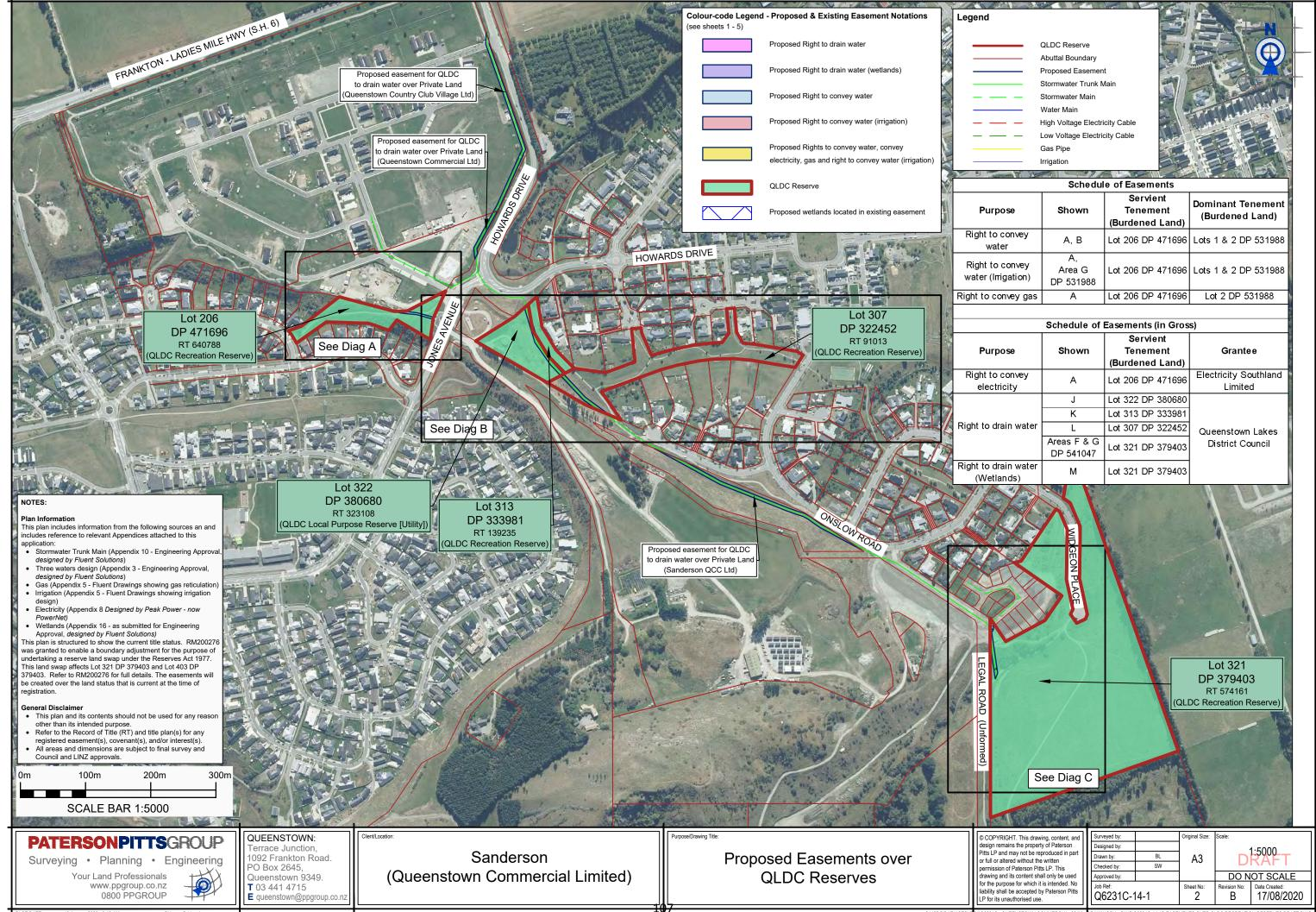
0 0.3 0.6 1.2 km L 1 1 1051 L J

Map Date: 18/11/2020



Attachment B





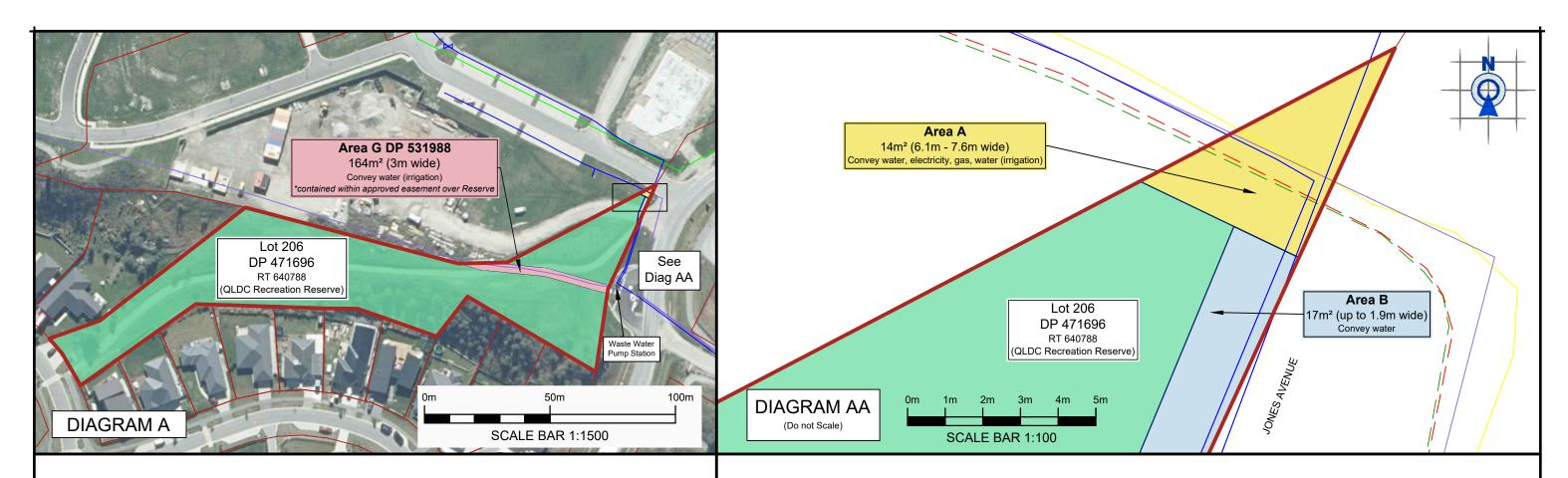




Figure 1: Water (irrigation) pipe route (Area G DP 531988) Jones Avenue Reserve Lot 206 DP 471696

Figure 2: Water (irrigation) pipe route (Area G DP 531988) Jones Avenue Reserve Lot 206 DP 471696

PATERSONPITTSGROUP

Surveying • Planning • Engineering

Your Land Professionals www.ppgroup.co.nz 0800 PPGROUP

QUEENSTOWN: 1092 Frankton Road. PO Box 2645, Queenstown 9349. **T** 03 441 4715

Sanderson (Queenstown Commercial Limited) Proposed Easements over **QLDC** Reserves

© COPYRIGHT. This drawing, content, and design remains the property of Paterson Pitts LP and may not be reproduced in part or full or altered without the written permission of Paterson Pitts LP. This drawing and its content shall only be used for the pareness of which it is intended. Me for the purpose for which it is intended. No liability shall be accepted by Paterson Pitts LP for its unauthorised use.

Surveyed by:		Original Size:	Scale:	
Designed by:			,	Varios
Drawn by:	BL	A3 Varies		valles
Checked by:	SW] /10		
Approved by:			DO NOT SCALE	
Job Ref: Q6231C-14-1		Sheet No:	Revision No:	Date Created: 17/08/2020

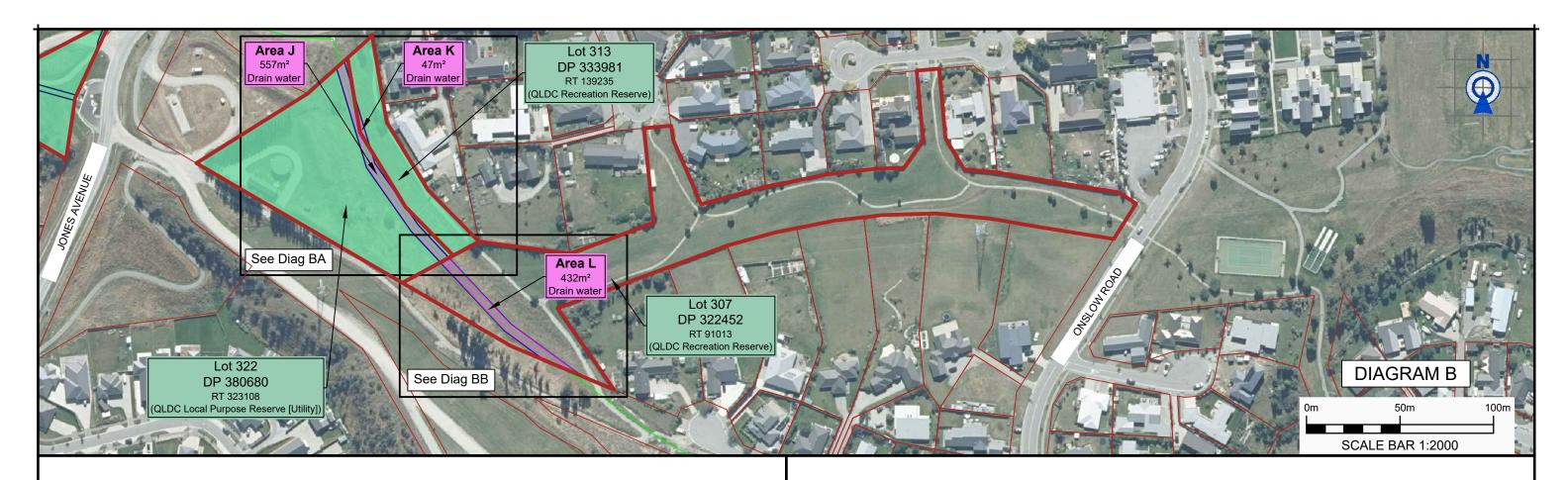




Figure 3:Stormwater pipe route - Lake Hayes Estate - Reserve Land

Figure 4:
Stormwater pipe route - Lake Hayes Estate - Reserve Land

PATERSONPITTSGROUP
Surveying • Planning • Engineering
Your Land Professionals
www.ppgroup.co.nz
0800 PPGROUP

QUEENSTOWN:
Terrace Junction,
1092 Frankton Road.
PO Box 2645,
Queenstown 9349.
T 03 441 4715

Sanderson (Queenstown Commercial Limited)

© COPYRIGHT. This drawing, content, and design remains the property of Paterson Pitts LP and may not be reproduced in part or full or altered without the written permission of Paterson Pitts LP. This drawing and its content shall only be used for the purpose for which it is intended. No liability shall be accepted by Paterson Pitts LP for its unauthorised use.

Surveyed by:		Original Size:	Scale:	
Designed by:				Varion
Drawn by:	BL	A3		Varies
Checked by:	SW	, 10		
Approved by:			DO NOT SCALE	
Job Ref: Q6231C-14-1		Sheet No:	Revision No:	Date Created: 17/08/2020

Proposed Easements over QLDC Reserves

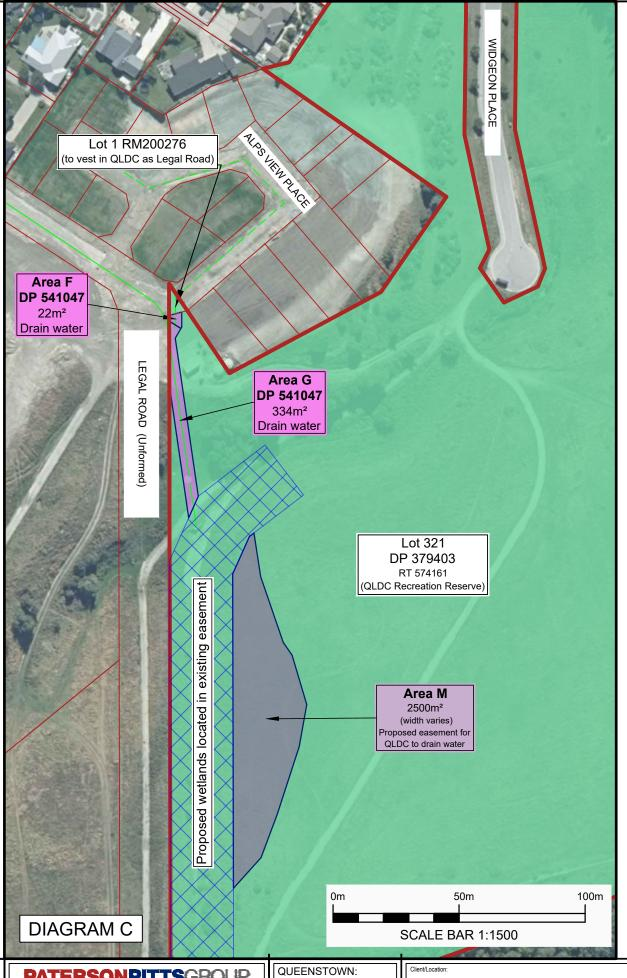




Figure 5: Lot 321 DP 379403 Reserve Land

PATERSONPITTSGROUP

Surveying • Planning • Engineering

Your Land Professionals

www.ppgroup.co.nz

0800 PPGROUP

QUEENSTOWN:
Terrace Junction,
1092 Frankton Road.
PO Box 2645,
Queenstown 9349.
T 03 441 4715

Sanderson (Queenstown Commercial Limited)

Proposed Easements over QLDC Reserves

© COPYRIGHT. This drawing, content, and design remains the property of Paterson Pitts LP and may not be reproduced in part or full or altered without the written permission of Paterson Pitts LP. This drawing and its content shall only be used for the purpose for which it is intended. No liability shall be accepted by Paterson Pitts LP for its unauthorised use.

Surveyed by:		Original Size:	Scale:		
Designed by:				Varios	
Drawn by:	BL	A3		Varies	
Checked by:	SW	, 10			
Approved by:			DO NOT SCALE		
Job Ref: Q6231C-14-1		Sheet No:	Revision No:	Date Created: 17/08/2020	