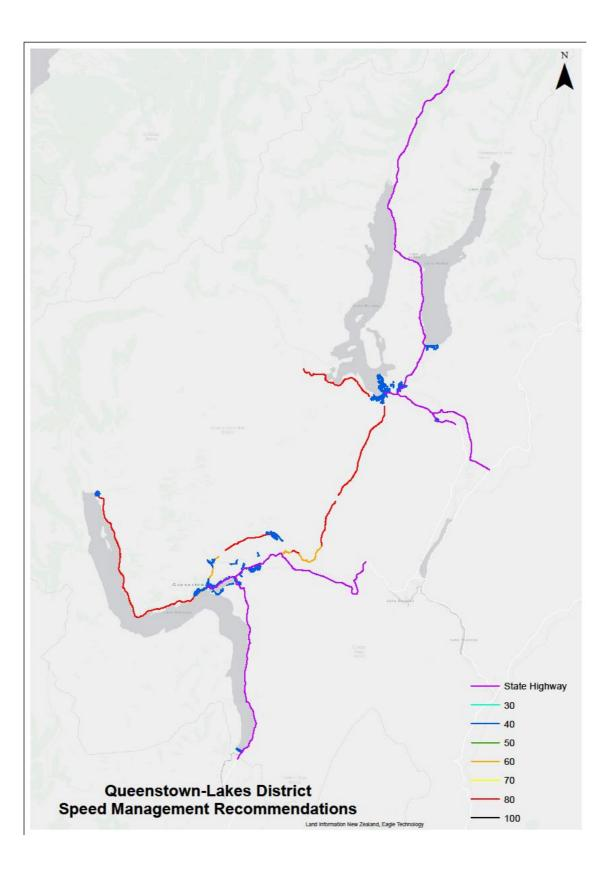
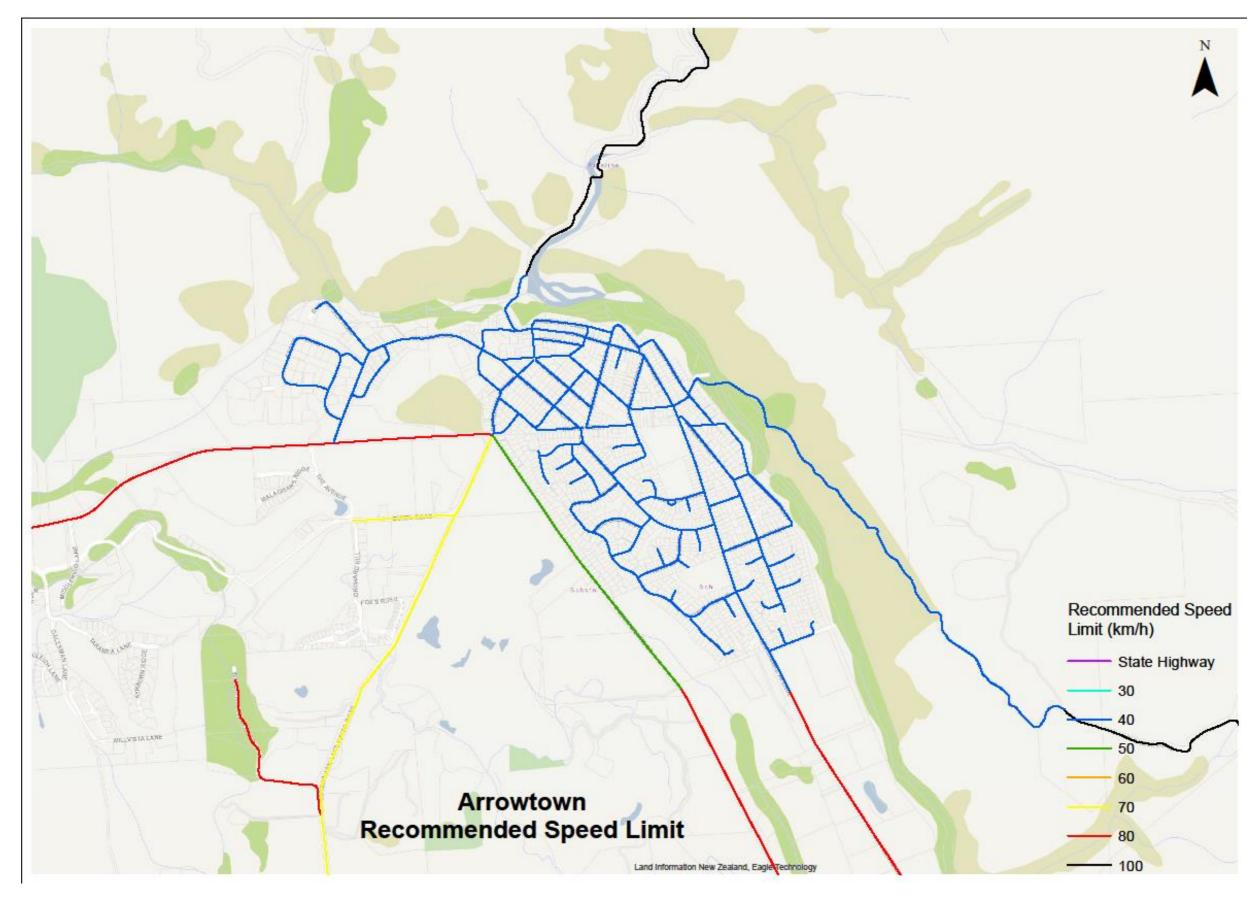
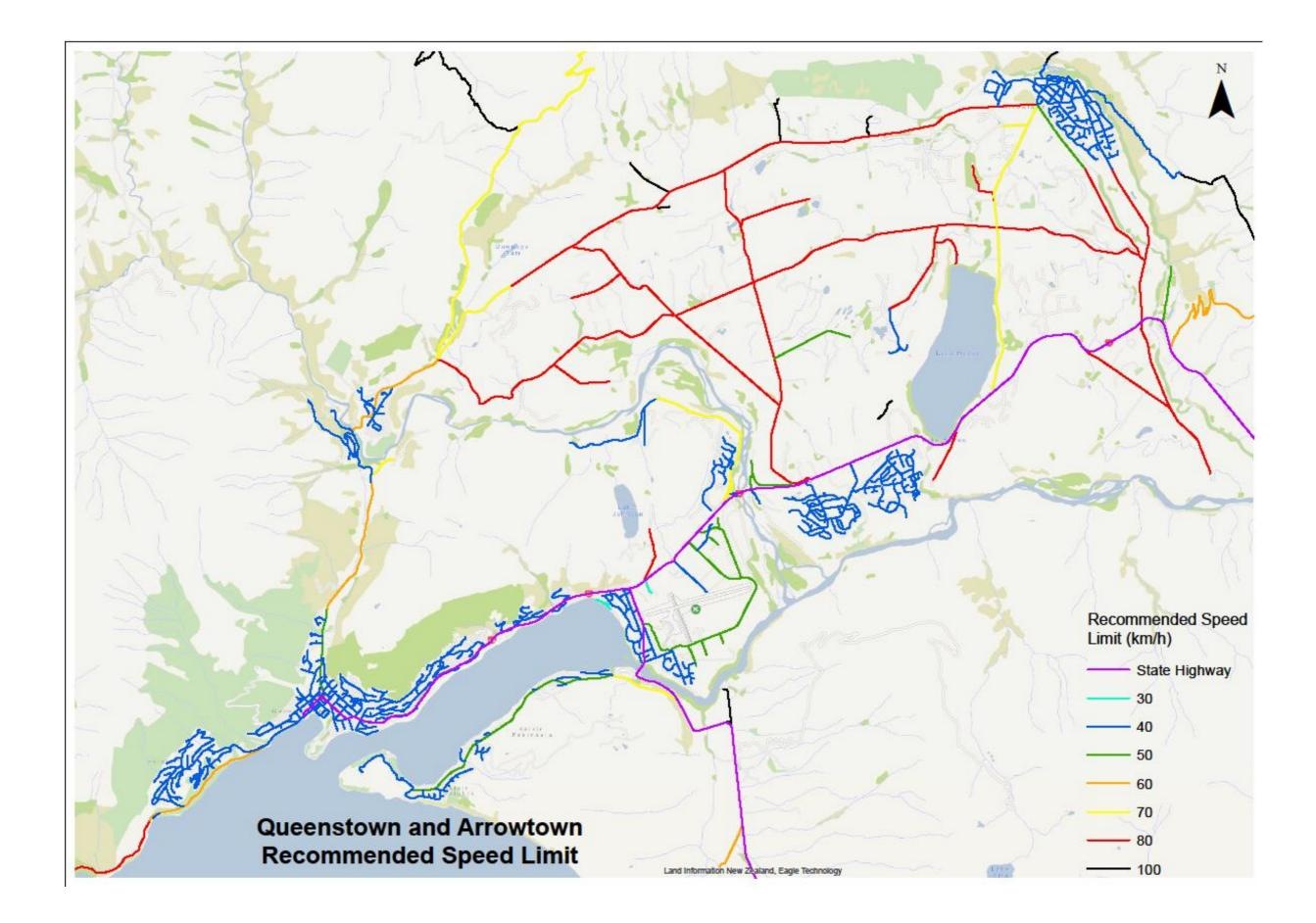
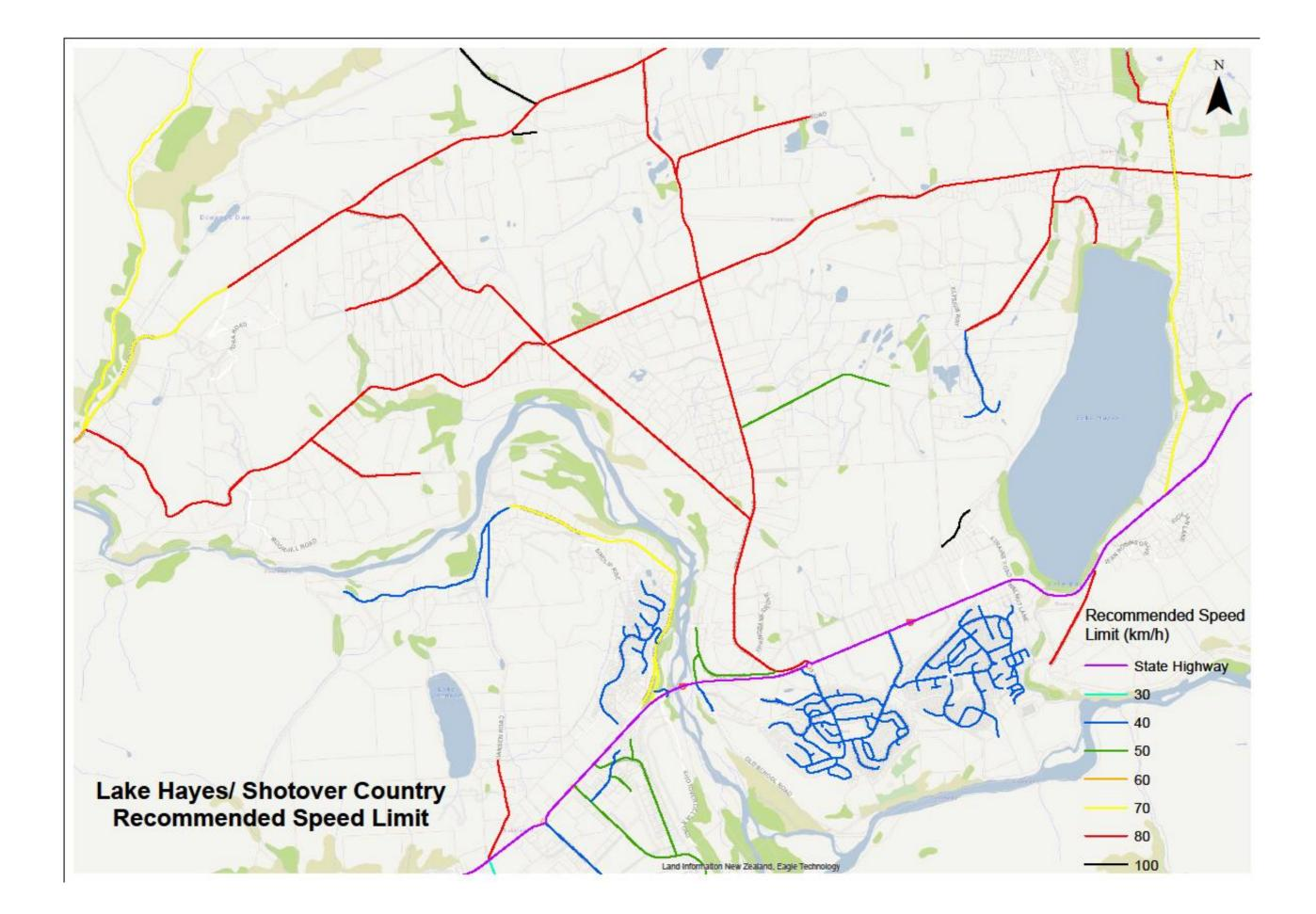
1.1 CONSULTATION NETWORK MAP

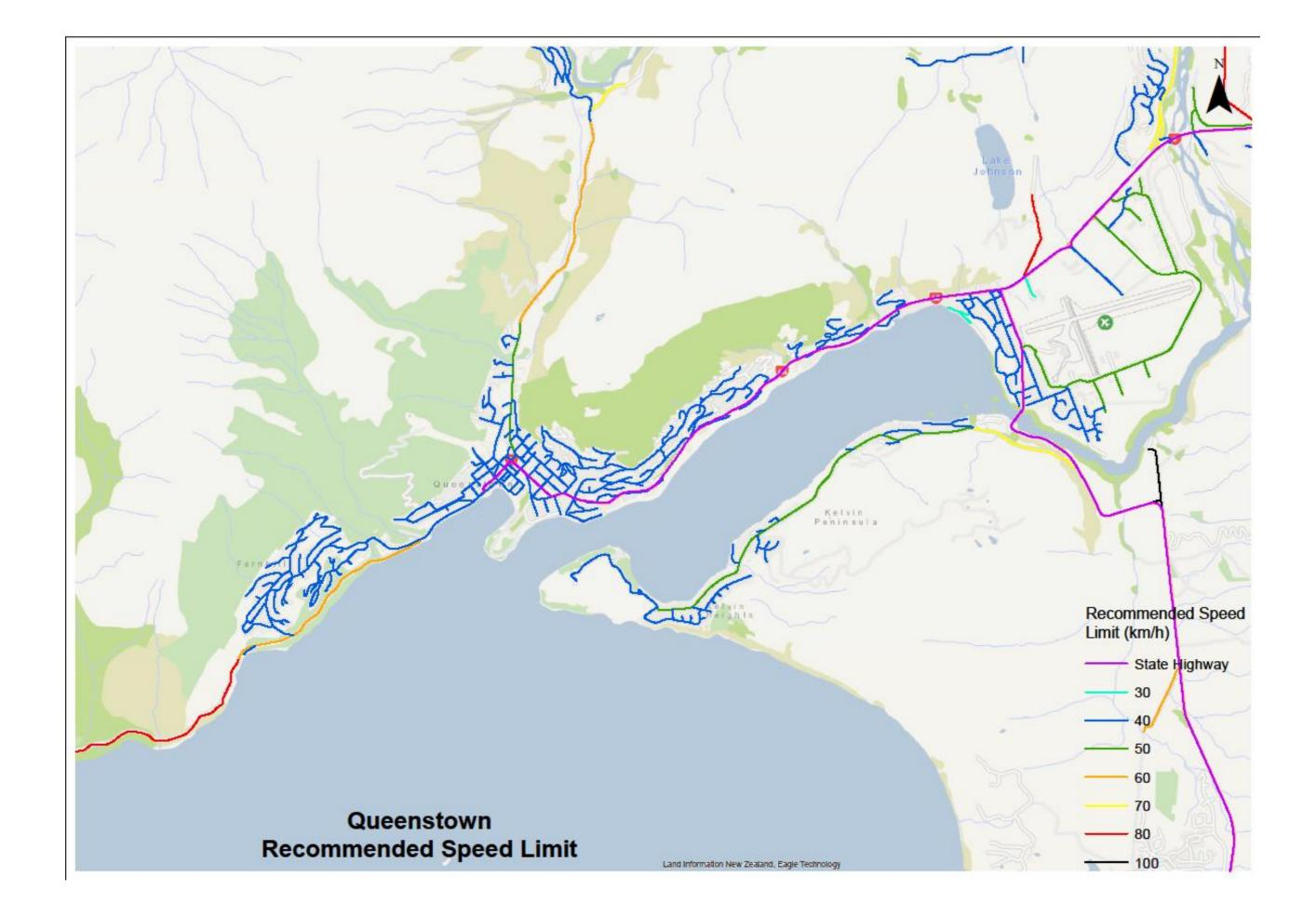


1.1.1 Urban traffic areas



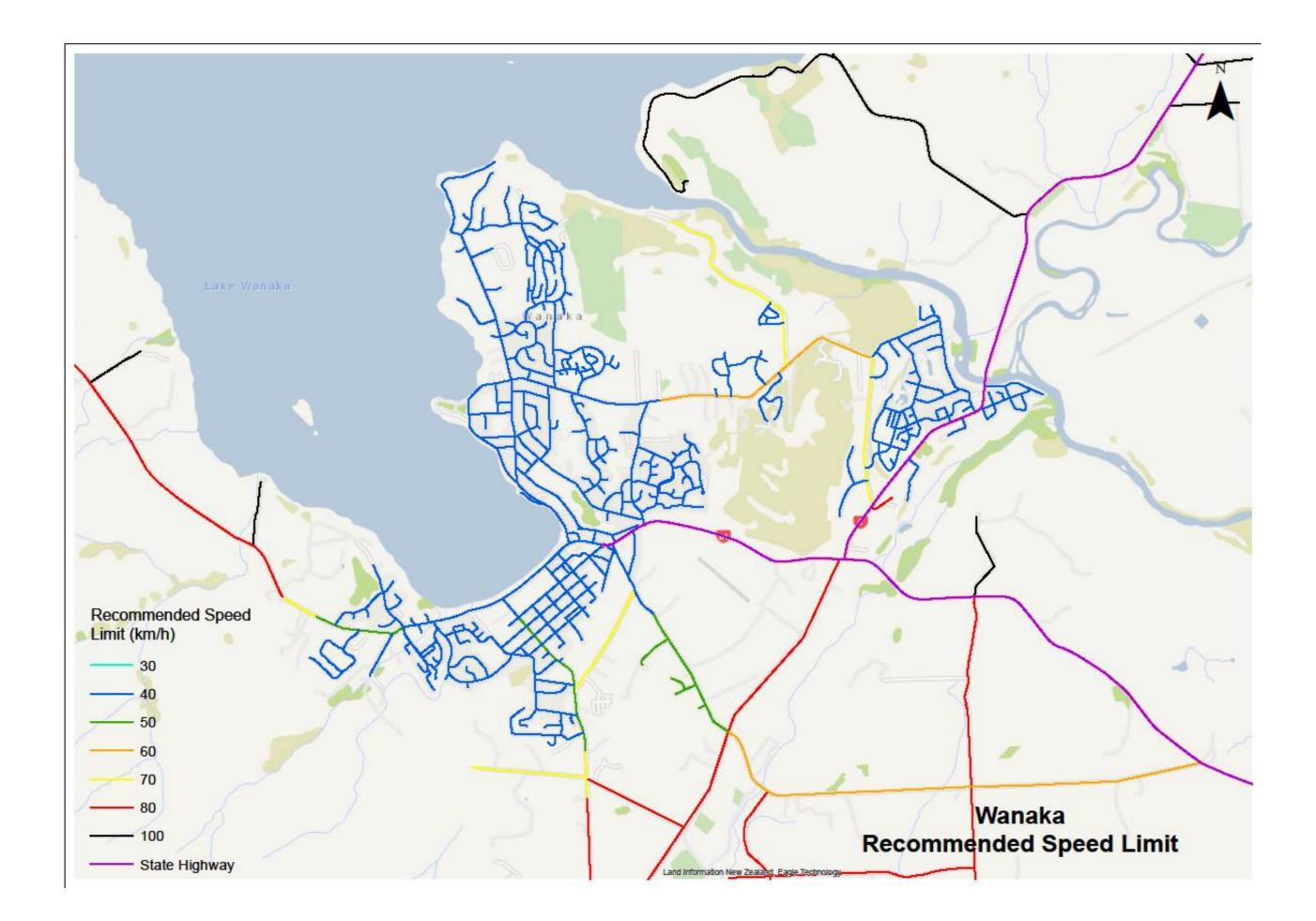


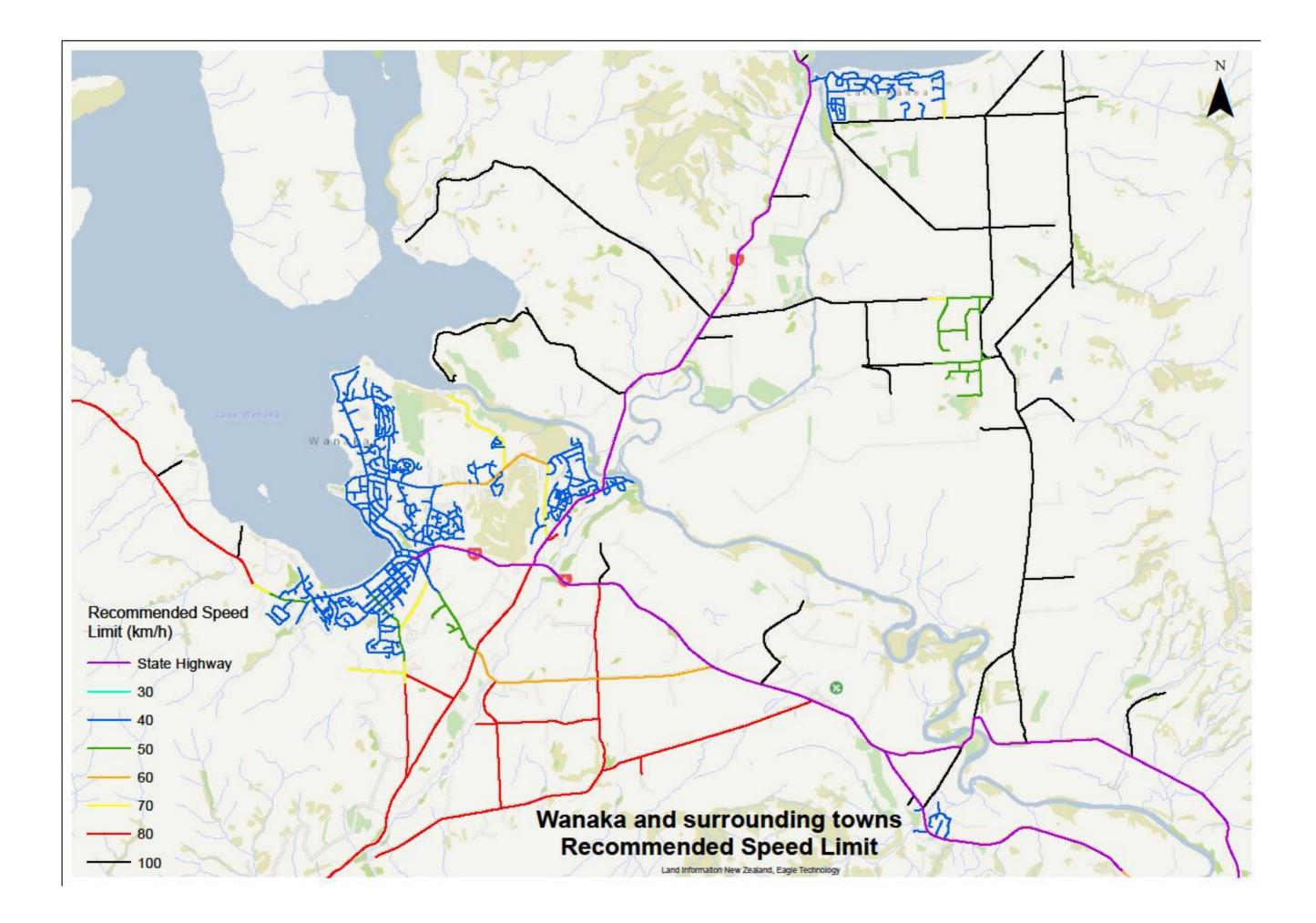




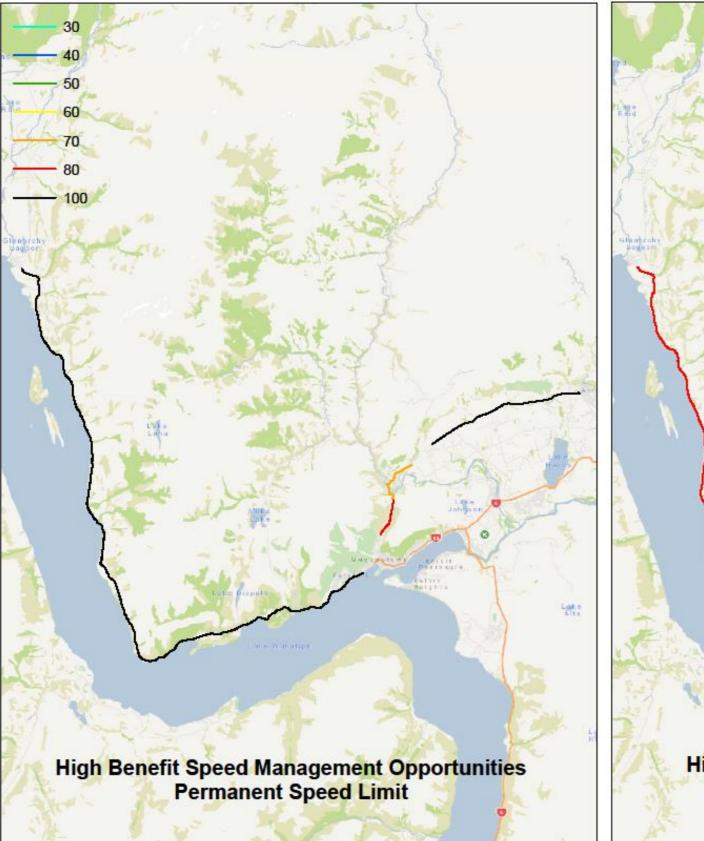






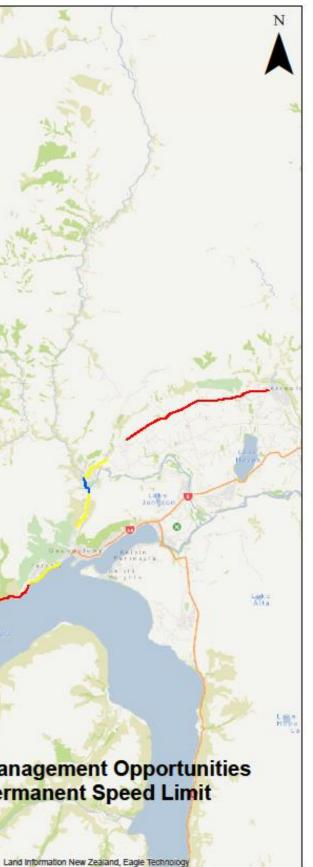


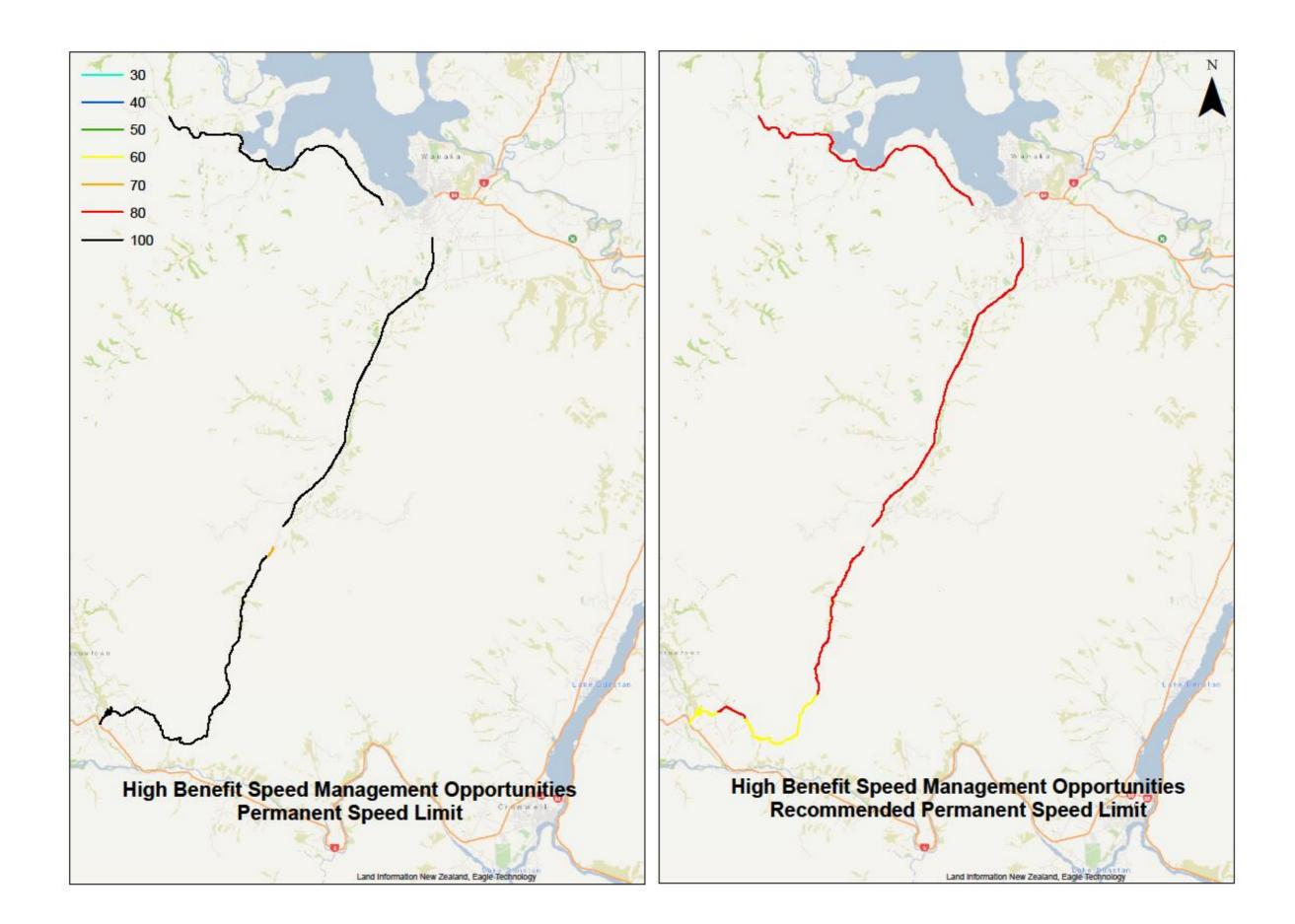
1.1.2 High benefit opportunities to reduce death and serious injuries



Land Information New Zealand, Eagle Technology

High Benefit Speed Management Opportunities Recommended Permanent Speed Limit





1.1.3 Reduced speed sign posted areas

