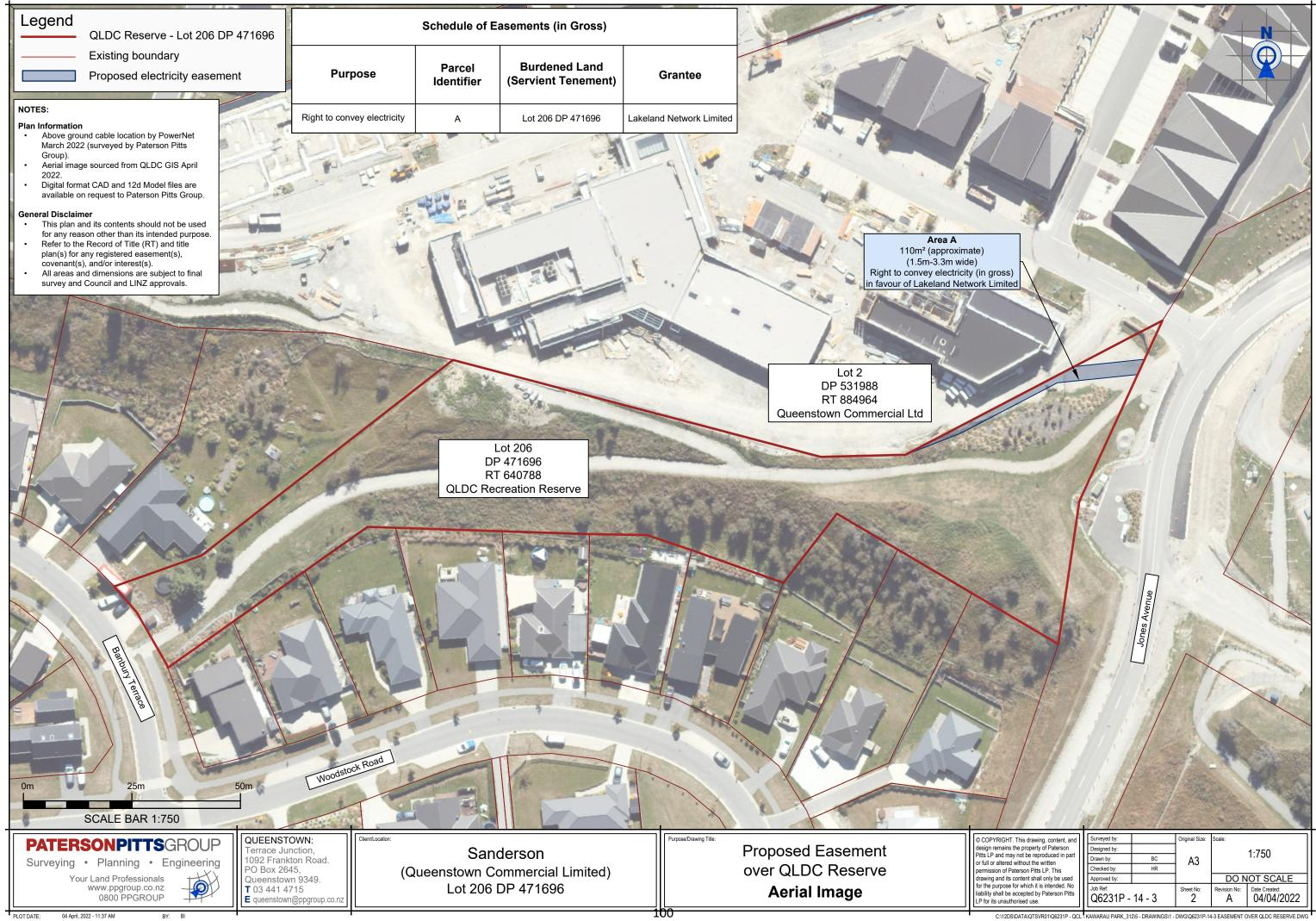
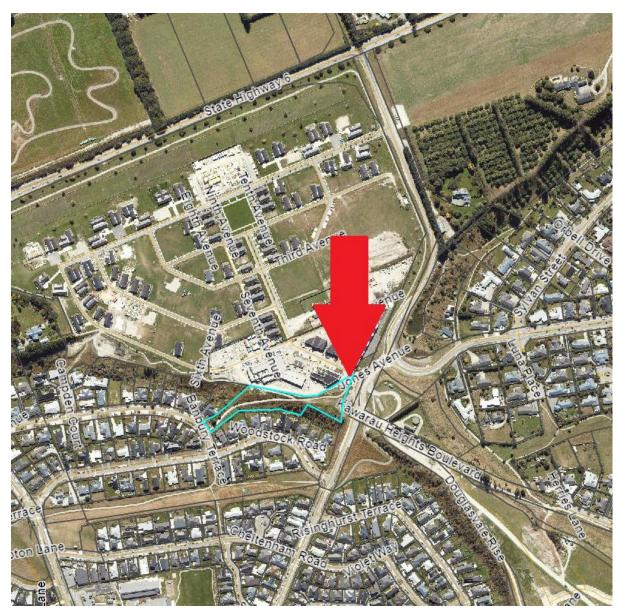


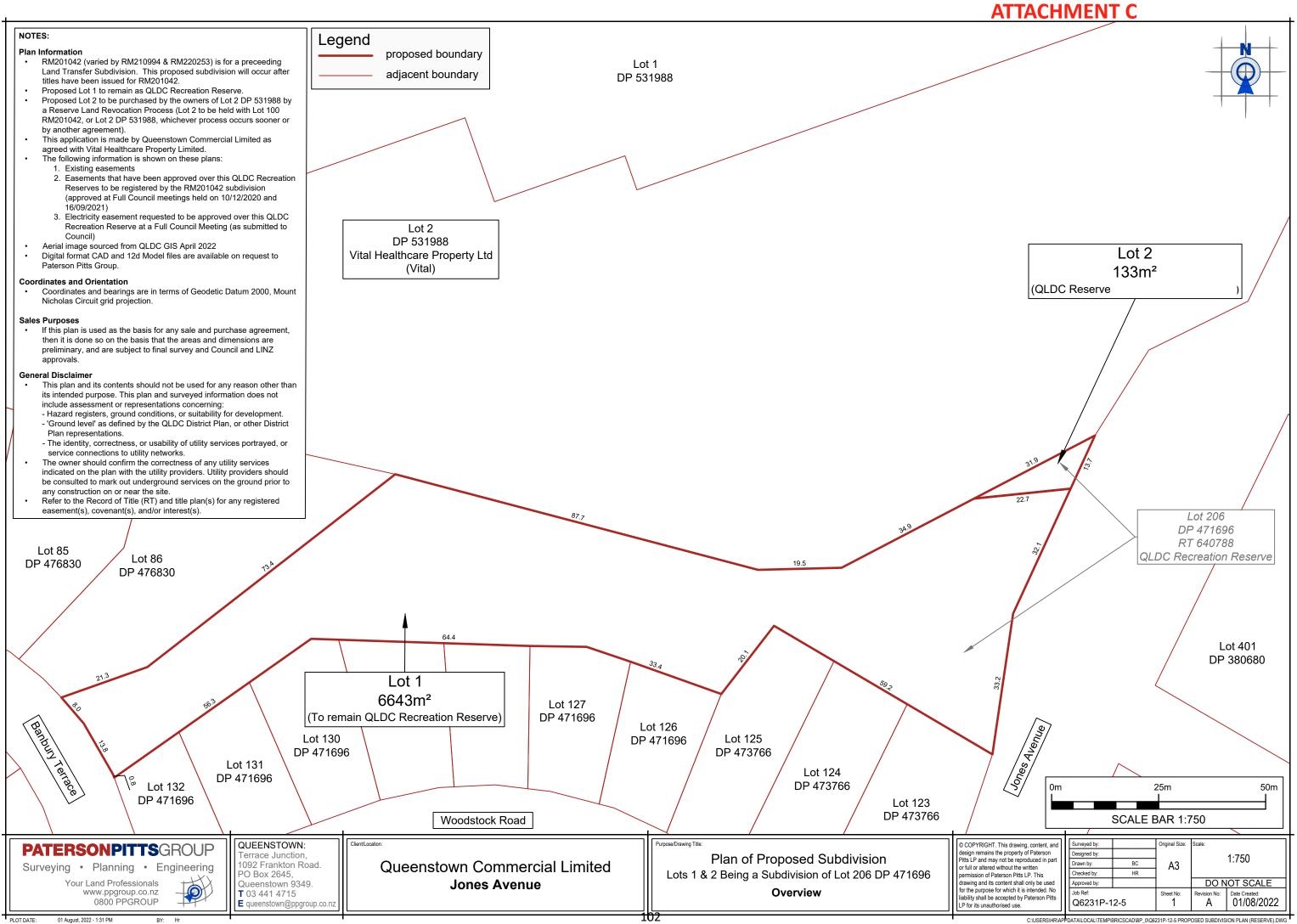
C:\12DS\DATA\QTSVR01\Q6231P - QCL - KAWARAU PARK 312/5 - DRAWINGS\1 - DWG\Q6231P-14-3 EASEMENT OVER QLDC RESERVE.DW(

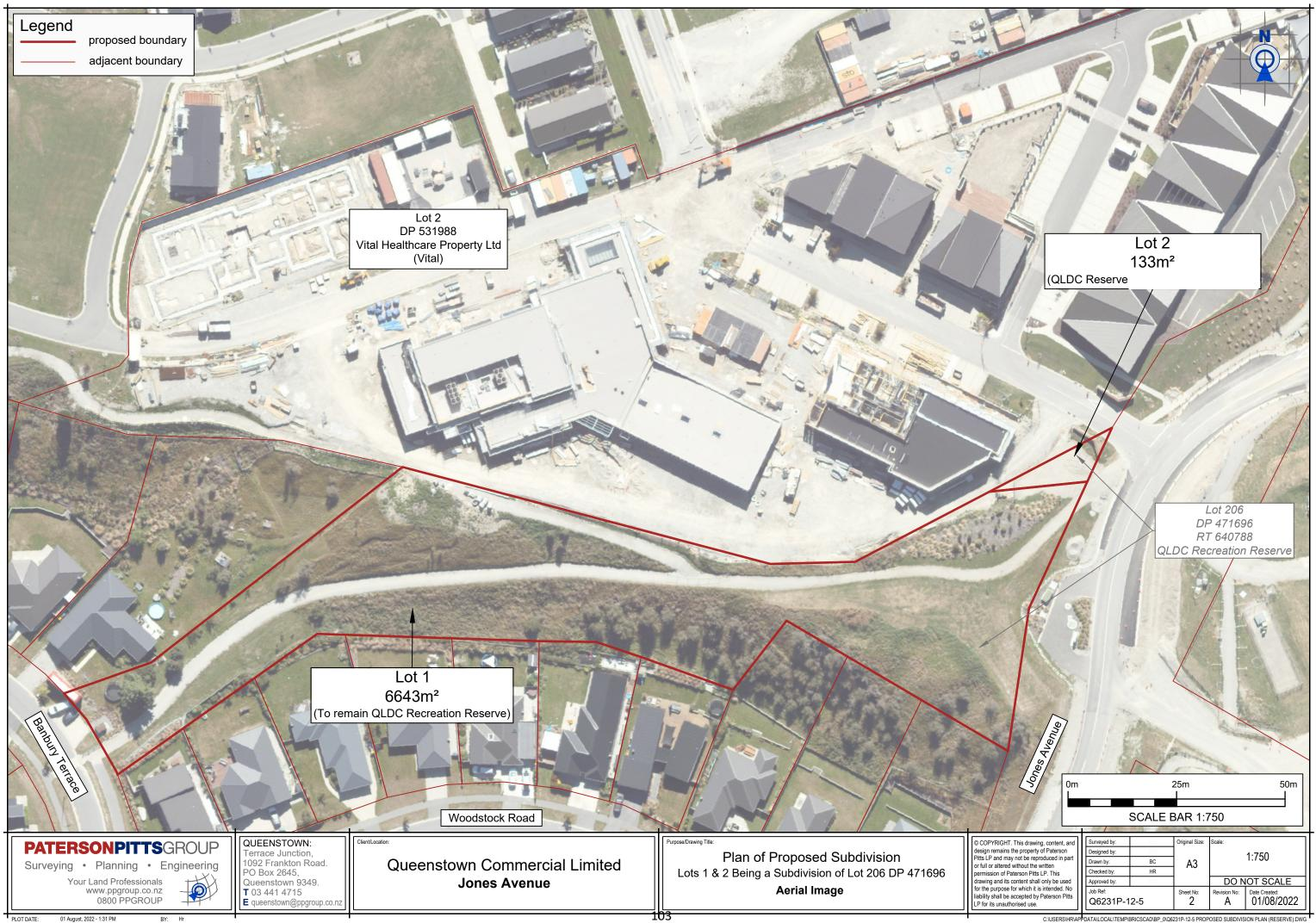


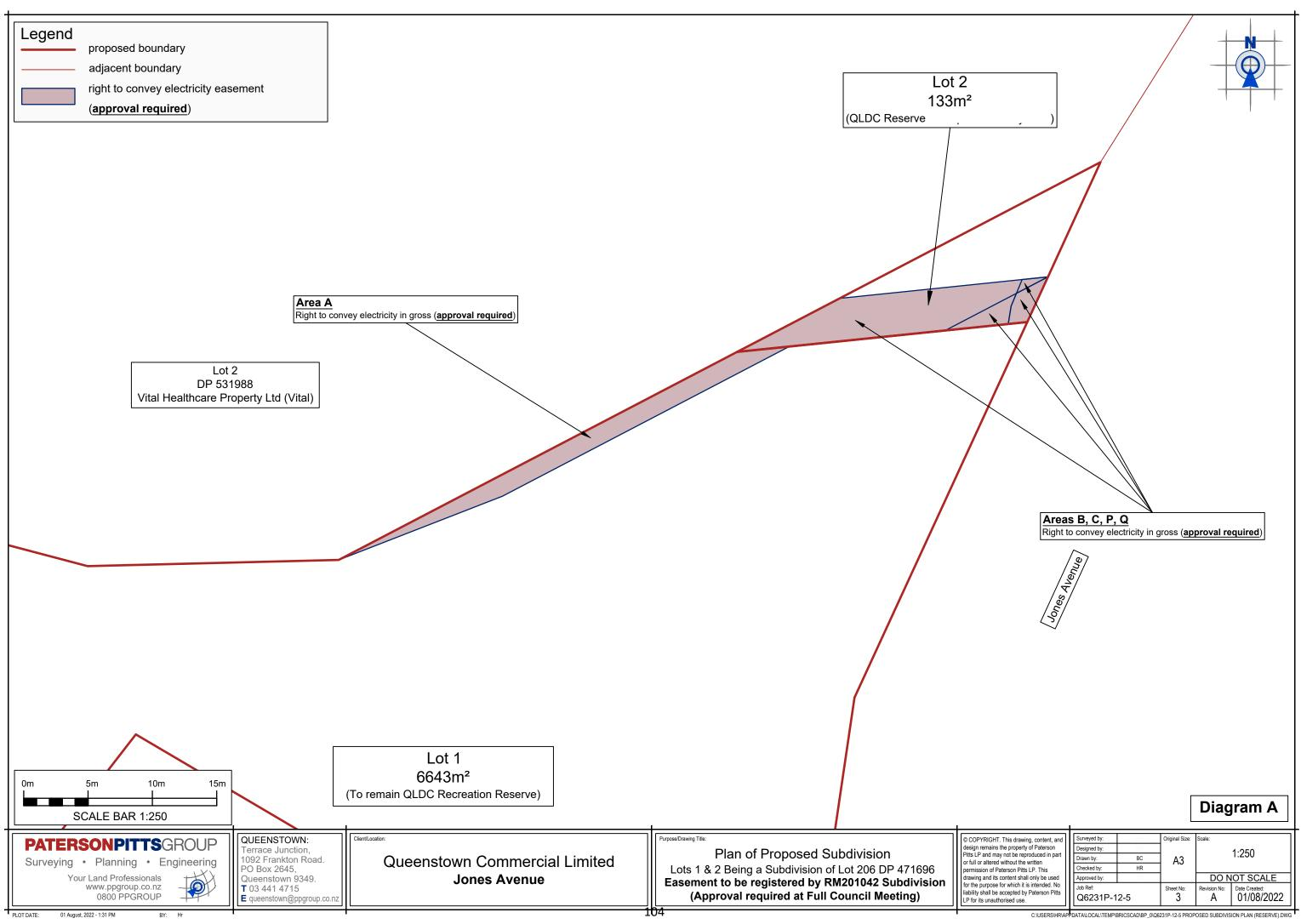
ATTACHMENT B - Location and Overview Plan

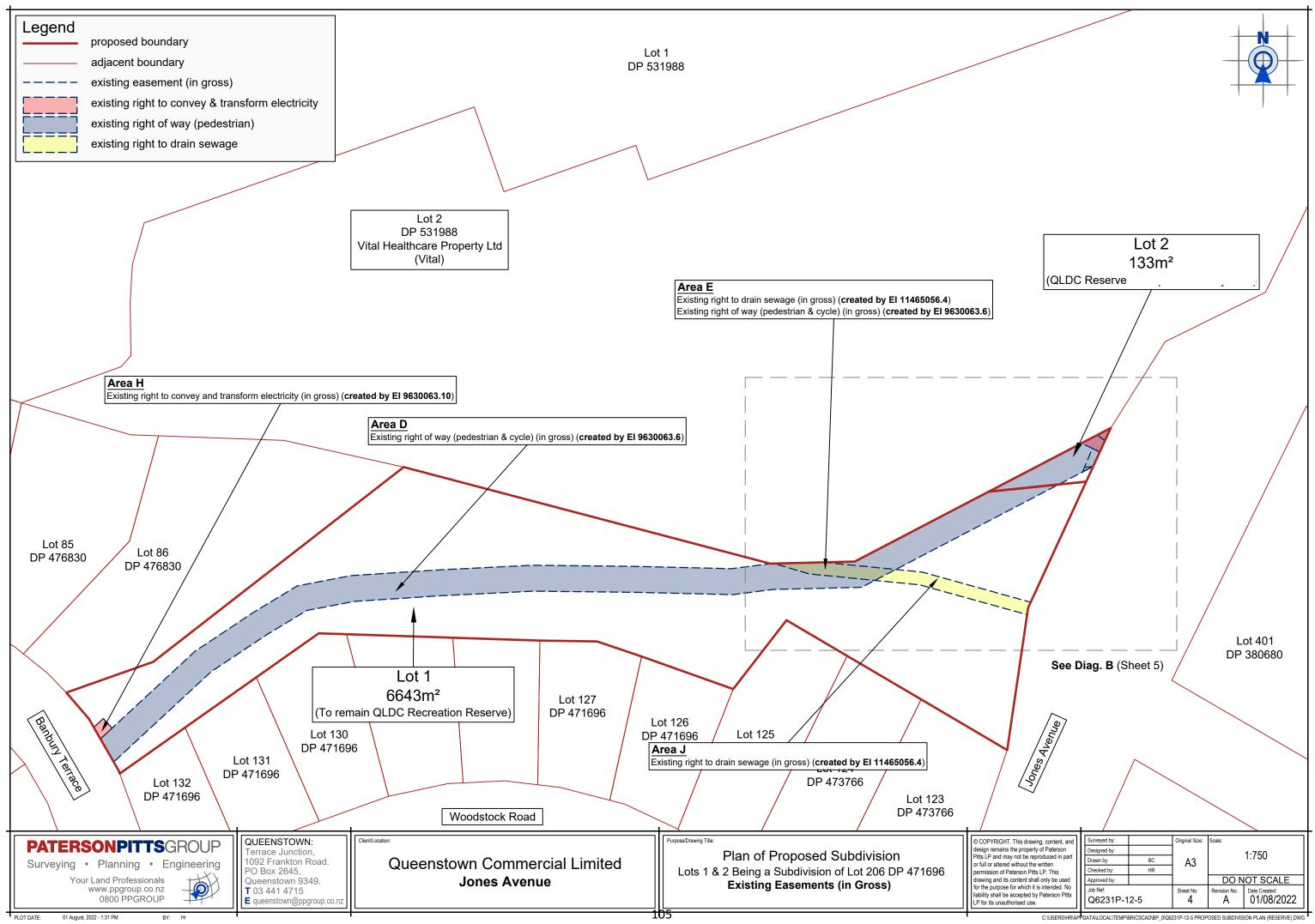
The Reserve is between Shotover Country (left) and Lake Hayes Estate (right)

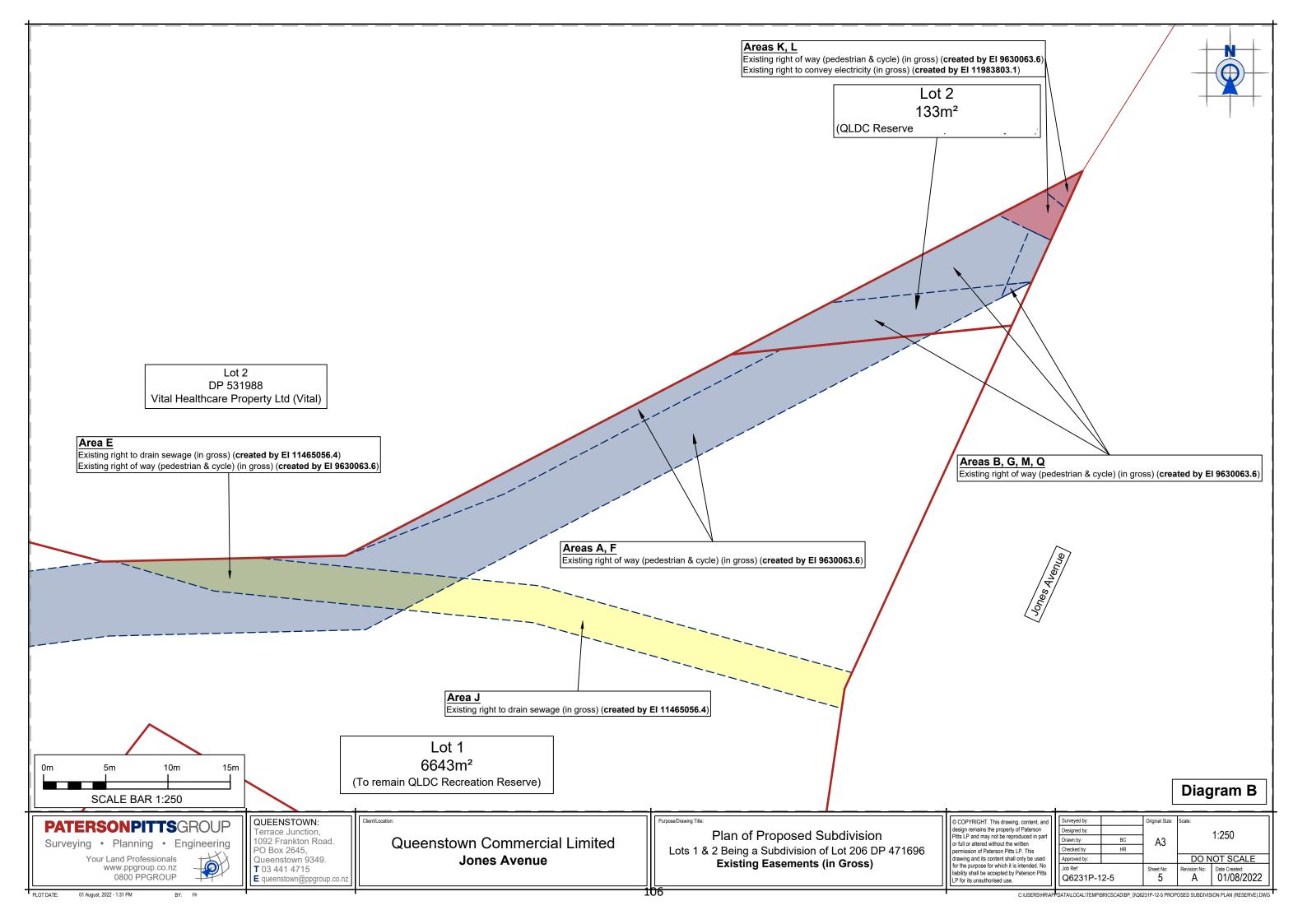


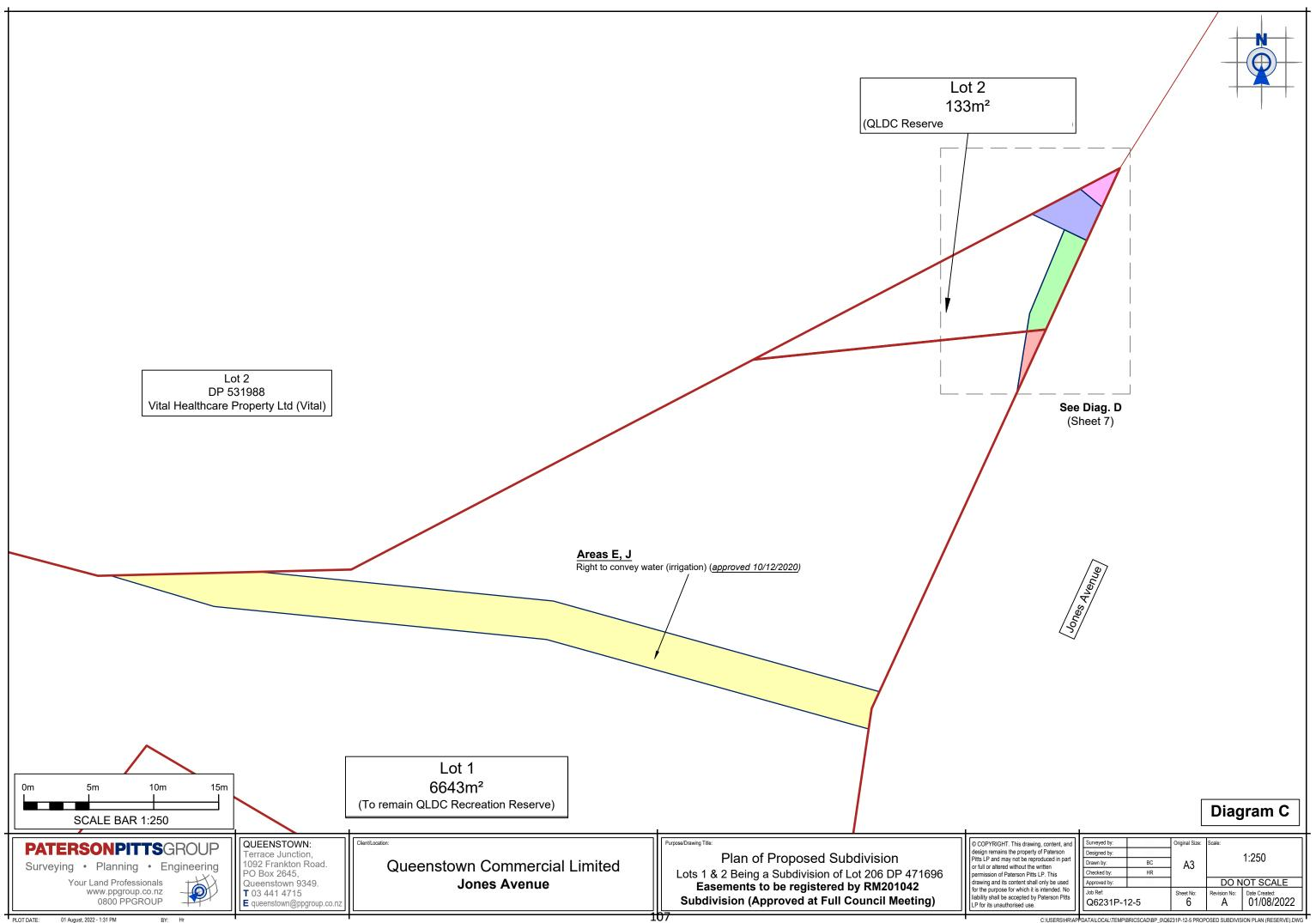












C:\USERS\HR\APPDATA\LOCAL\TEMP\BRICSCAD\BP_0\Q6231P-12-5 PROPOSED SUBDIVISION PLAN (RESERVE).DW

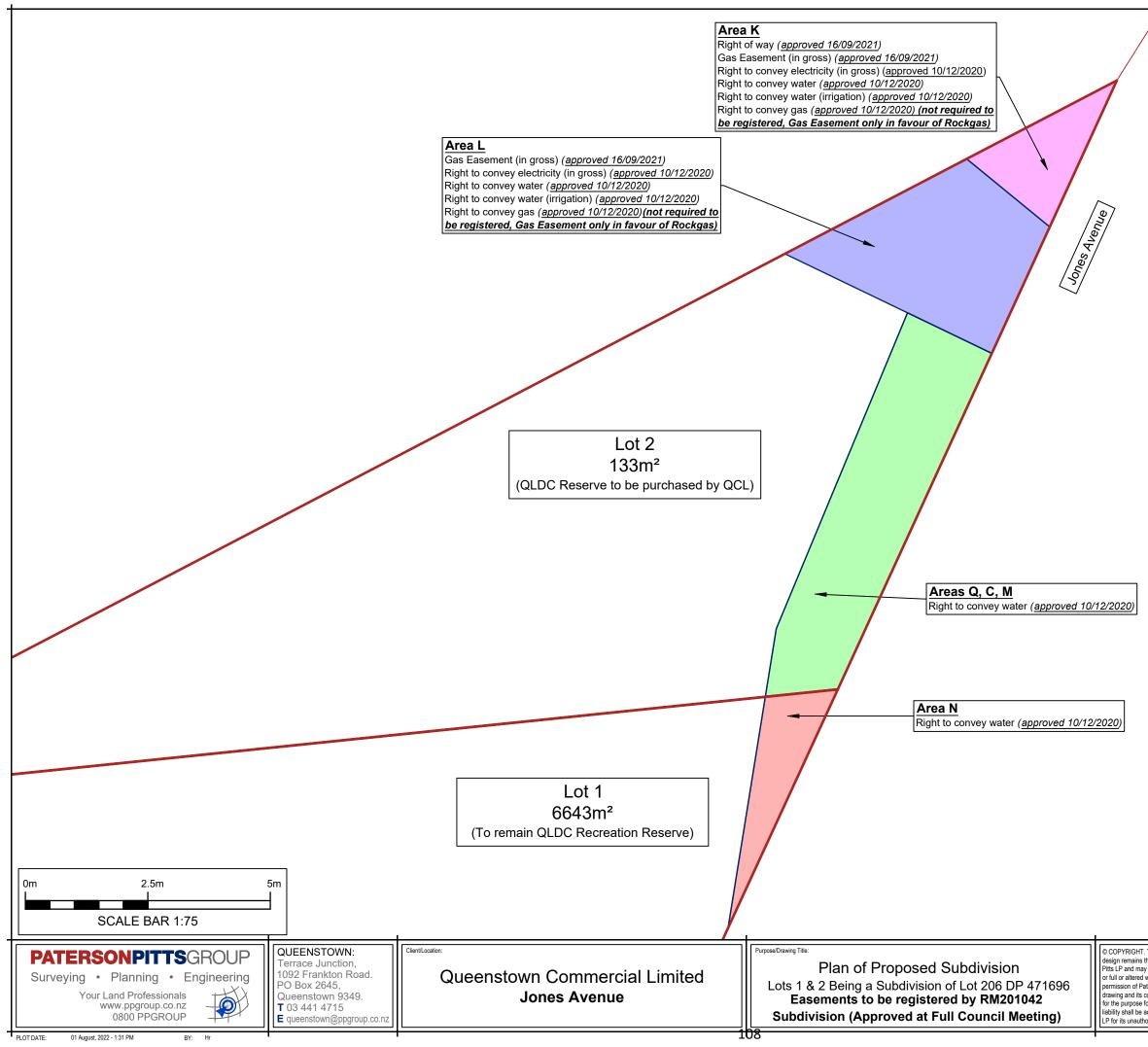
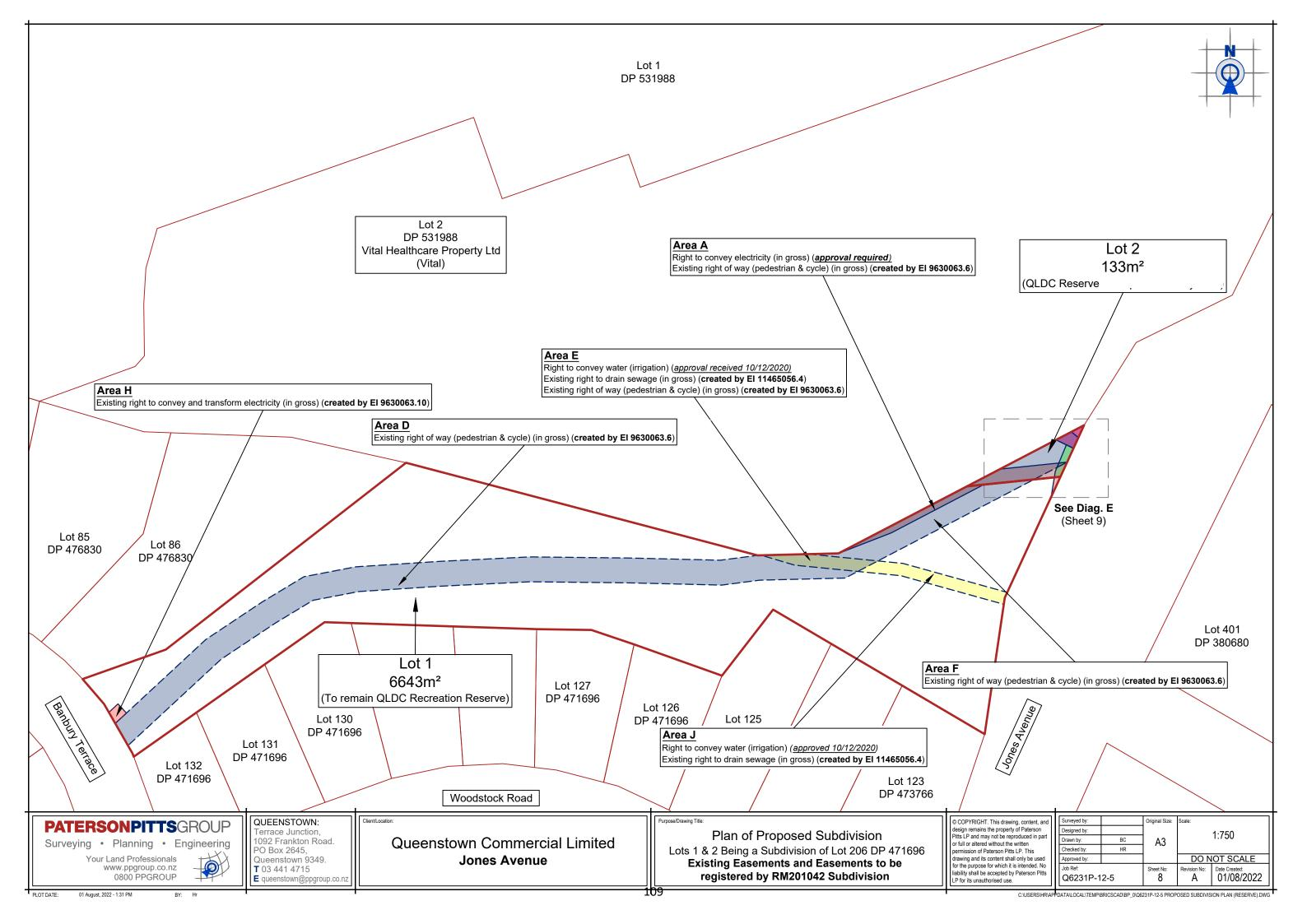


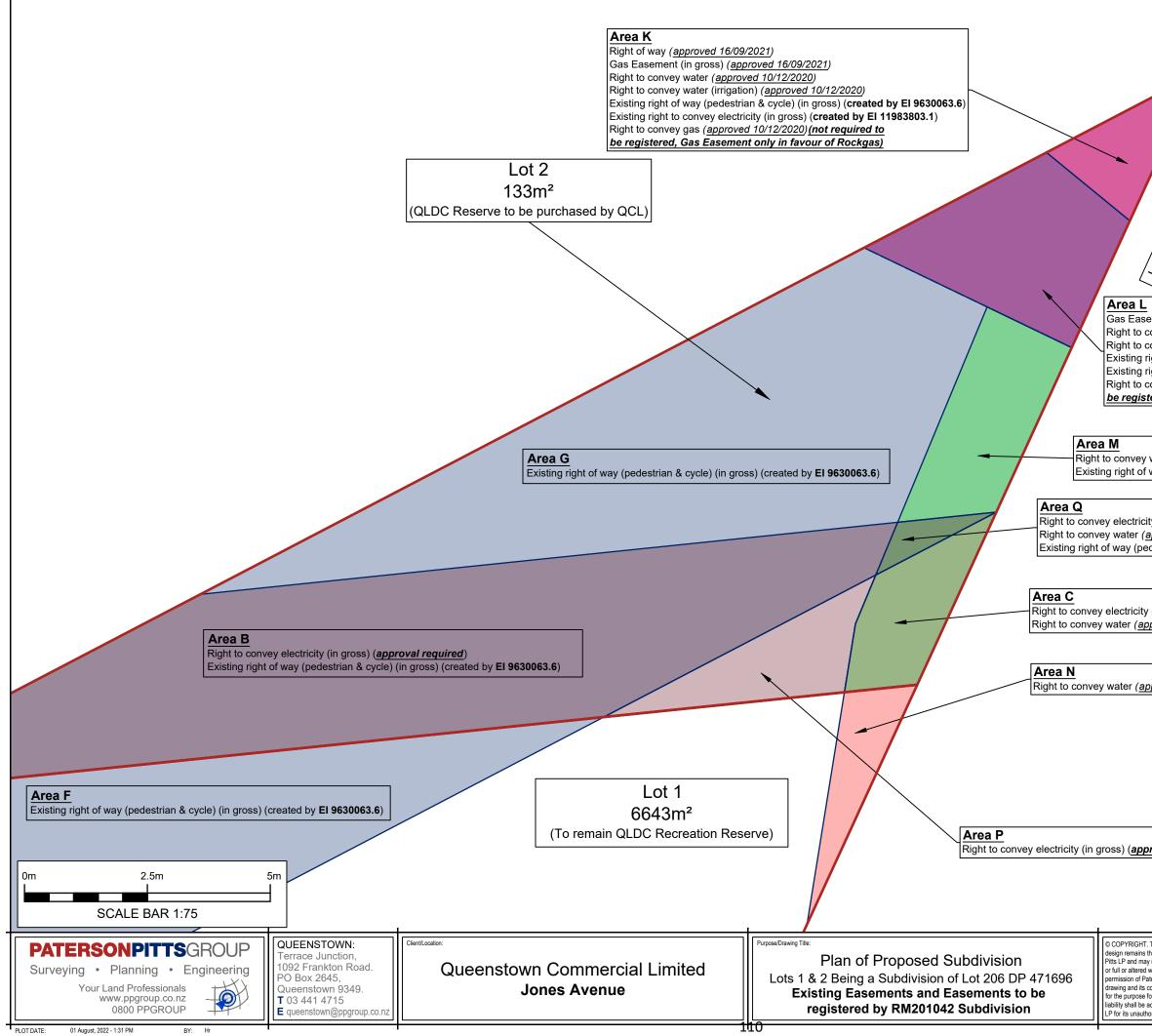


Diagram D

This drawing, content, and the property of Paterson y not be reproduced in part without the written terson Pitts LP. This content shall only be used for which it is intended. No accepted by Paterson Pitts orised use.	Surveyed by:	XXX	Original Size:	Scale:	
	Designed by:	XXX		1:75	
	Drawn by:	BC	A3		
	Checked by:	HR	/.0		
	Approved by:	XXX		DO NOT SCALE	
	Job Ref: Q6231P-12-5		Sheet No: 7	Revision No:	Date Created: 01/08/2022

C:\USERS\HR\APPDATA\LOCAL\TEMP\BRICSCAD\BP_0\Q6231P-12-5 PROPOSED SUBDIVISION PLAN (RESERVE).DWG





Jones Avenue					
ement (in gross) (convey water (<u>app</u> convey water (irrig right of way (pede right to convey ele convey gas (<u>appro</u> tered, Gas Easer	proved 10/12 gation) (<u>appr</u> strian & cycl ectricity (in g pved 10/12/2	2/2020) roved 10/1 le) (in gros ross) (crea 2020) (not l	<u>2/2020)</u> s) (create ated by E required	l 119838 <u>to</u>	
water (<u>approved</u> way (pedestrian & ity (in gross) (app approved 10/12/2	& cycle) (in g roval requin 020)	gross) (cre r ed)			53.6)
edestrian & cycle) y (in gross) (appro pproved 10/12/202	oval require		<u>EI 96300</u>	63.6)	
<u>pproved 10/12/20</u>	<u>20)</u>				
proval required)				Diag	gram E
T. This drawing, content, and the property of Paterson ay not be reproduced in part without the written atterson Pitts LP. This content shall only be used for which it is intended. No accepted by Paterson Pitts horised use.	Surveyed by: Designed by: Drawn by: Checked by: Approved by: Job Ref: Q6231P-1	вс ня 2-5	Original Size: A3 Sheet No: 9	Scale: DO N Revision No: A	1:75 IOT SCALE Date Created: 01/08/2022
C:\USERS\HR\AP	PDATA\LOCAL\TEMP\	BRICSCAD\BP_0\Q6	231P-12-5 PROP	OSED SUBDIVIS	SION PLAN (RESERVE).DWG