Development Contribution Contributing Area Maps

1. Wakatipu / Wānaka Areas

1.1. Transport, Community Infrastructure & Reserve Improvements

2. Queenstown

2.1. Water Supply
Includes Queenstown, Kelvin Heights, Frankton, Shotover
Country Lakes Hayes, Ladies Mile, Quail Rise, Southern

2.2. Wastewater
Includes Queenstown, Kelvin Heights, Frankton, Quail Rise,
Southern Corridor, Arthurs Point

- 2.3. Stormwater
- 2.4. Eastern Access Road (EAR)

3. Frankton Flats

3.1. Stormwater

4. Ladies Mile

11 Wastewater

5. Shotover Country

5.1. Wastewater

6. Lake Hayes

6.1. Wastewater

7. Arrowtown

- 7.1. Water Supply
- 7.2. Wastewater
- 7.3. Stormwatei

8. Arthurs Point

8.1. Water Supply

9. Glenorchy

9.1. Water Supply & Stormwate

10. Kingston

10.1. Water Supply, Wasterwater & Stormwater

11. Wānaka / Albert Town

11.1. Water Supply

12. Wānaka / Albert Town / Luggate

12.1. Wastewater Includes Airport

13. Wānaka

13.1. Stormwater

14. Albert Town

14.1 Stormwate

15. Luggate

15.1. Water Supply Includes Airport

15.2. Stormwate

16. Hāwea

16.1. Water Supply

16.2. Wastewater & Stormwater

17. Cardrona

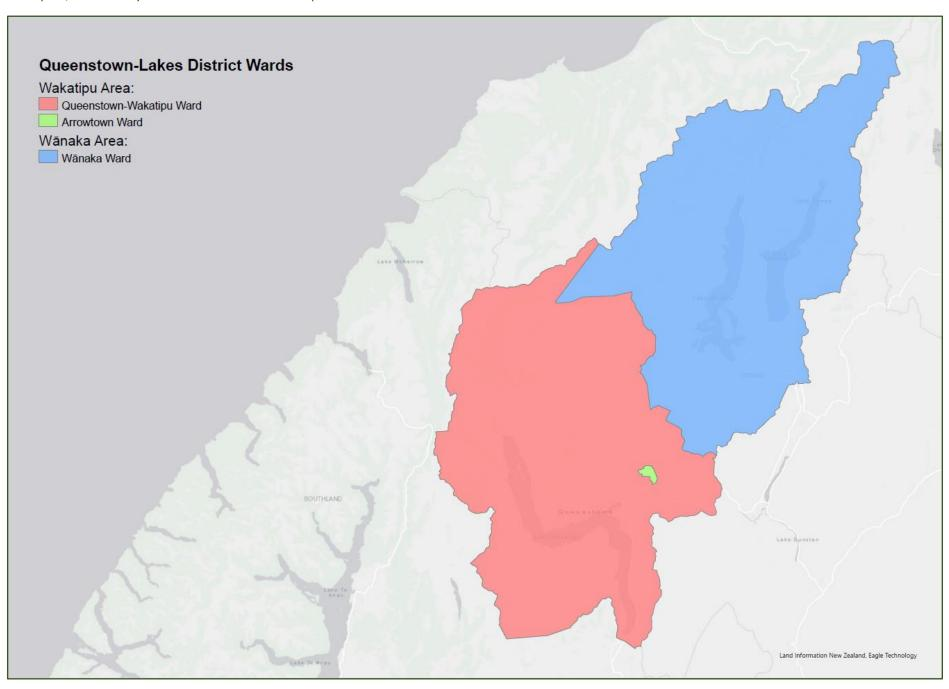
17.1. Water Supply & Wastewater

18. Reserve Land Maps – from Parks and Open Spaces Strategy

- 18.1. Wakatipu Basin
- 18.2. Queenstown & Frankton
- 18.3. Jacks Point
- 18.4. Arrowtown
- 18.5. Kingstor
- 18.6. Glenorchy
- 18.7. Cardrona Valley
- 18.8. Wānaka & Upper Clutha
- 18.9. Wānaka
- 18.10. Luggate
- 18.11. Lake Hāwea
- 18.12 Makarora
- 18.13. Makarora West

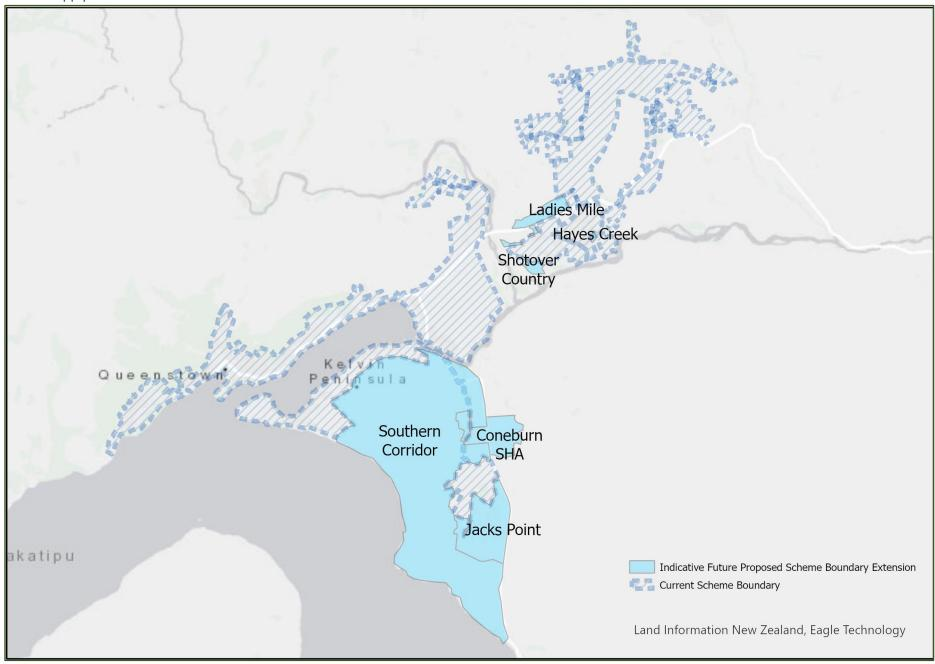
1. Wakatipu / Wanaka Areas

1.1. Transport, Community Infrastructure & Reserve Improvements

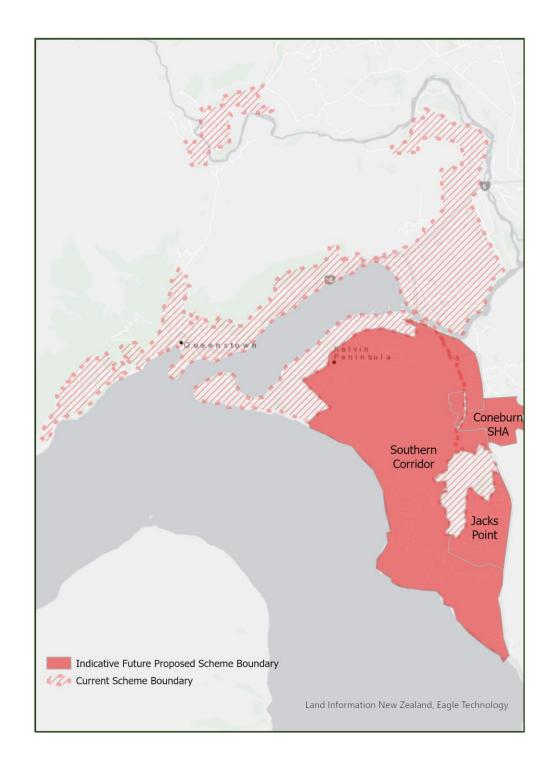


2. Queenstown

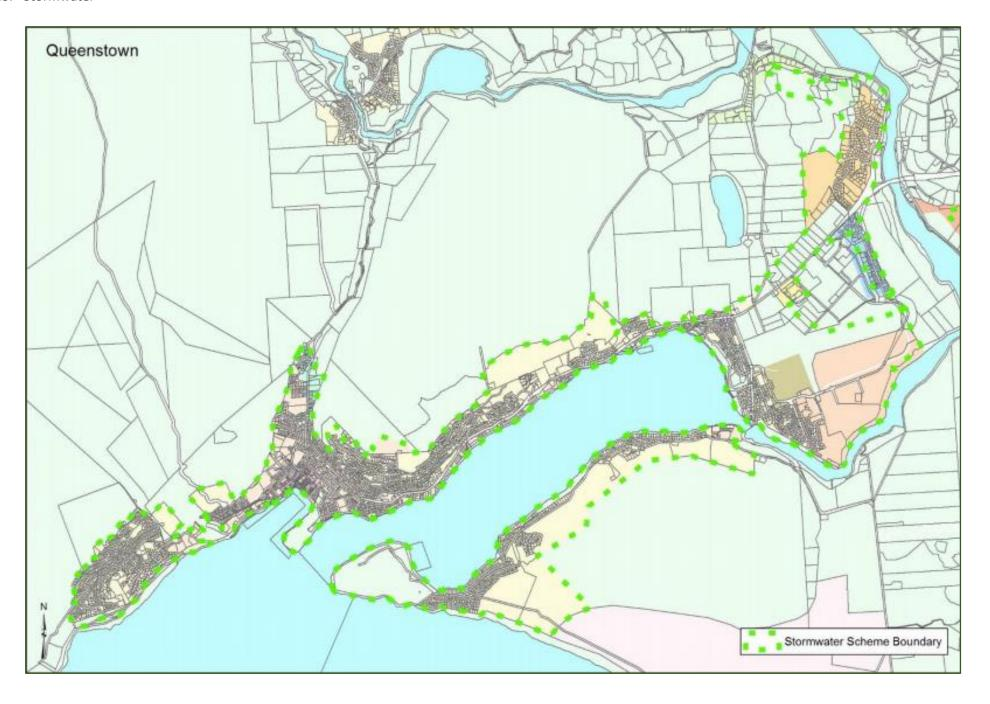
2.1. Water Supply



2.2. Wastewater



2.3. Stormwater

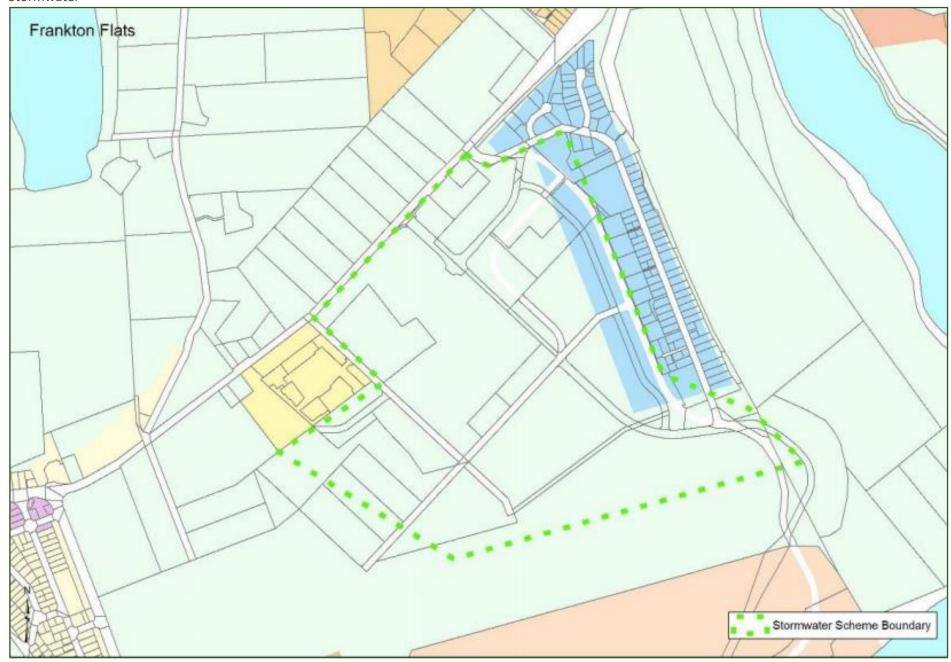


2.4. Eastern Access Road (EAR)



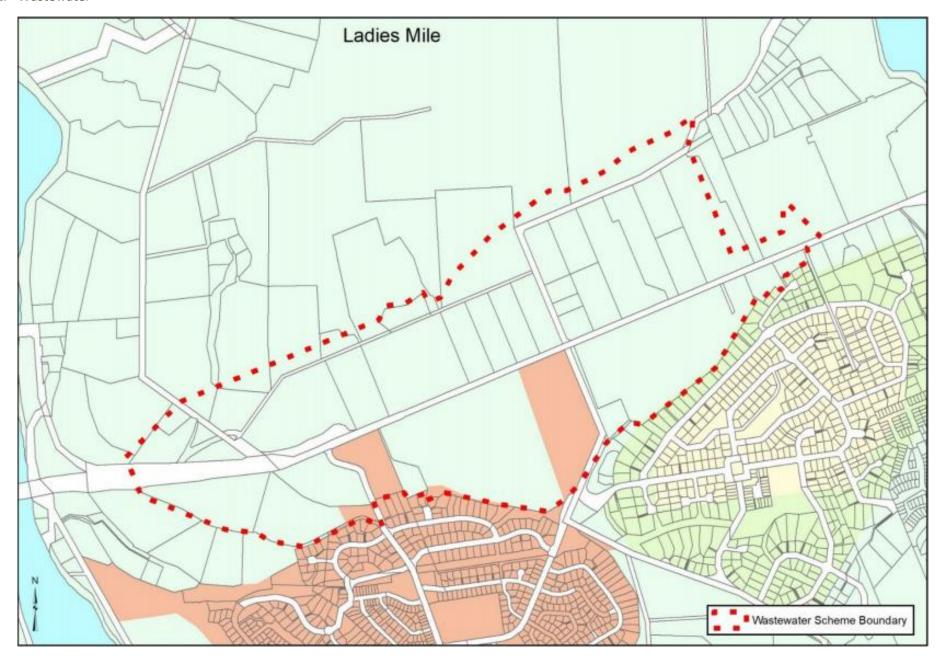
3. Frankton Flats

3.1. Stormwater



4. Ladies Mile

4.1. Wastewater



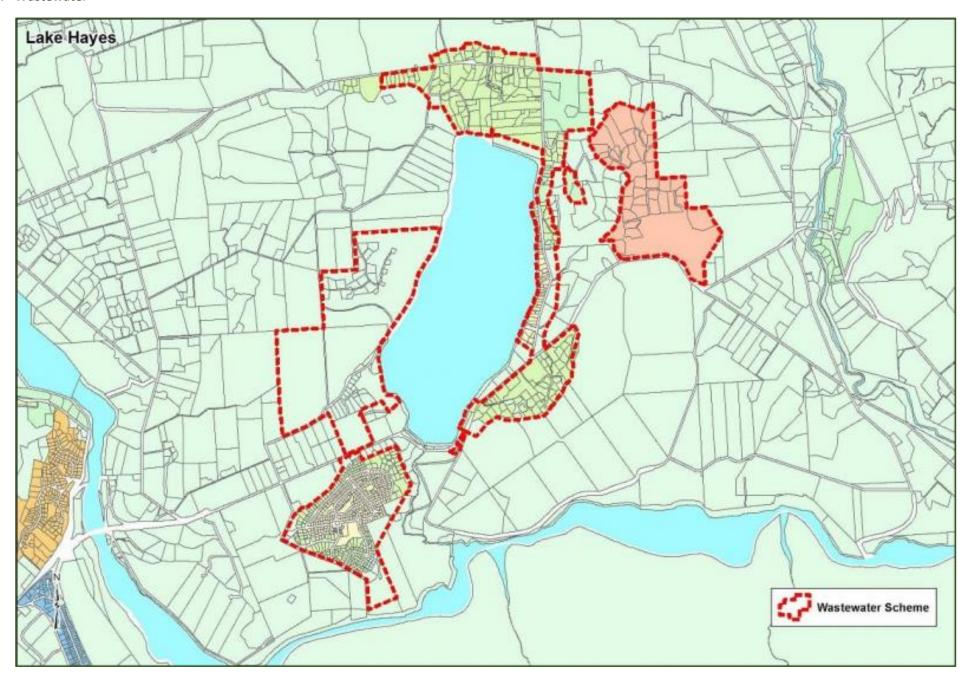
5. Shotover Country

5.1. Wastewater



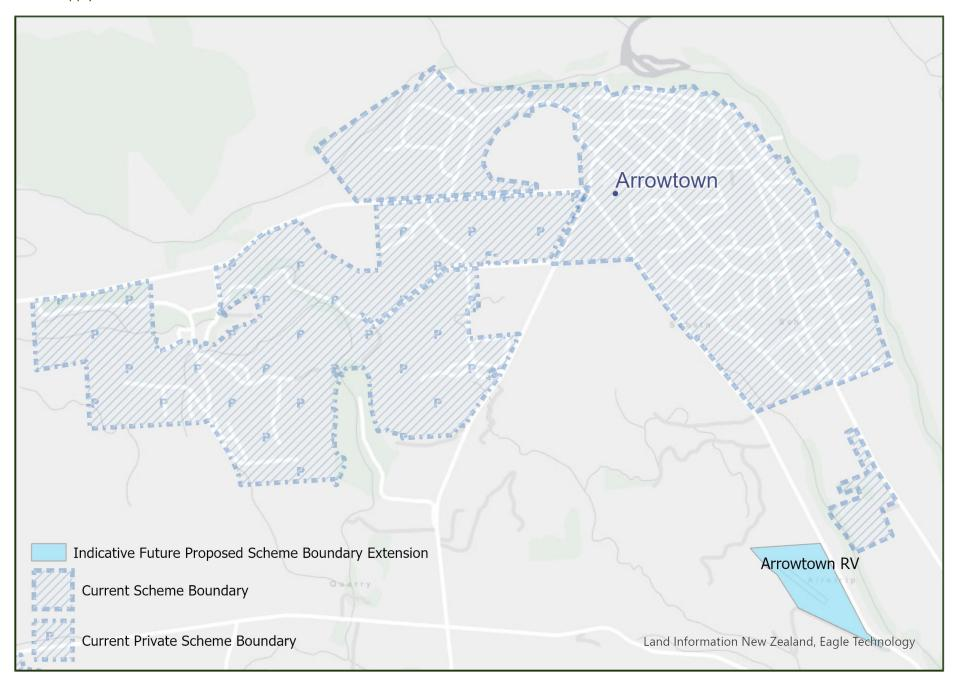
6. Lake Hayes

6.1. Wastewater

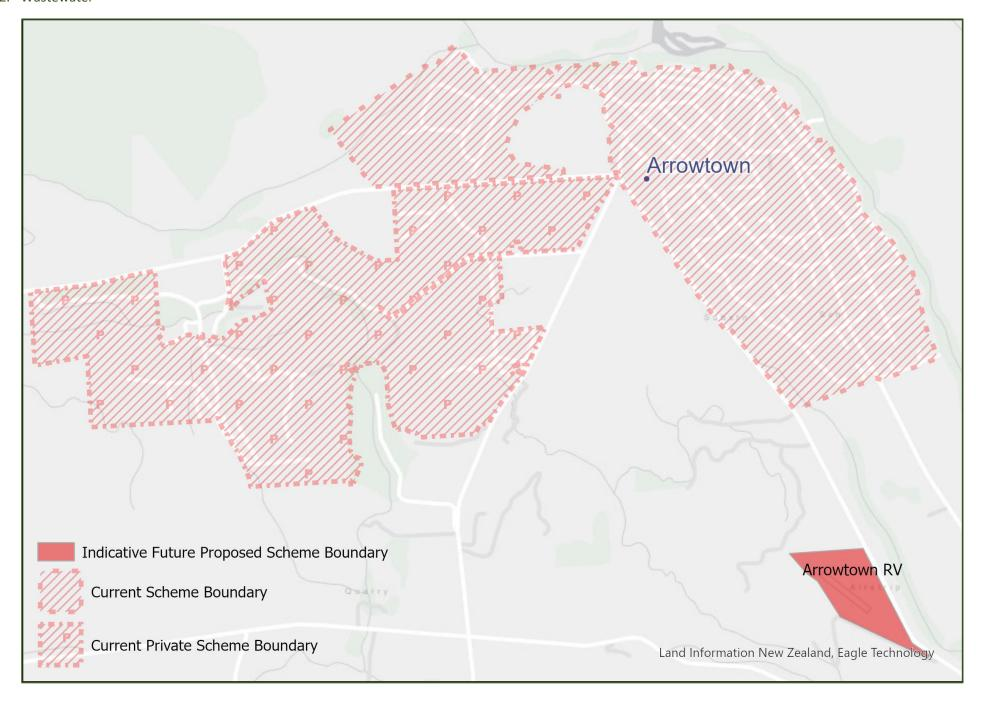


7. Arrowtown

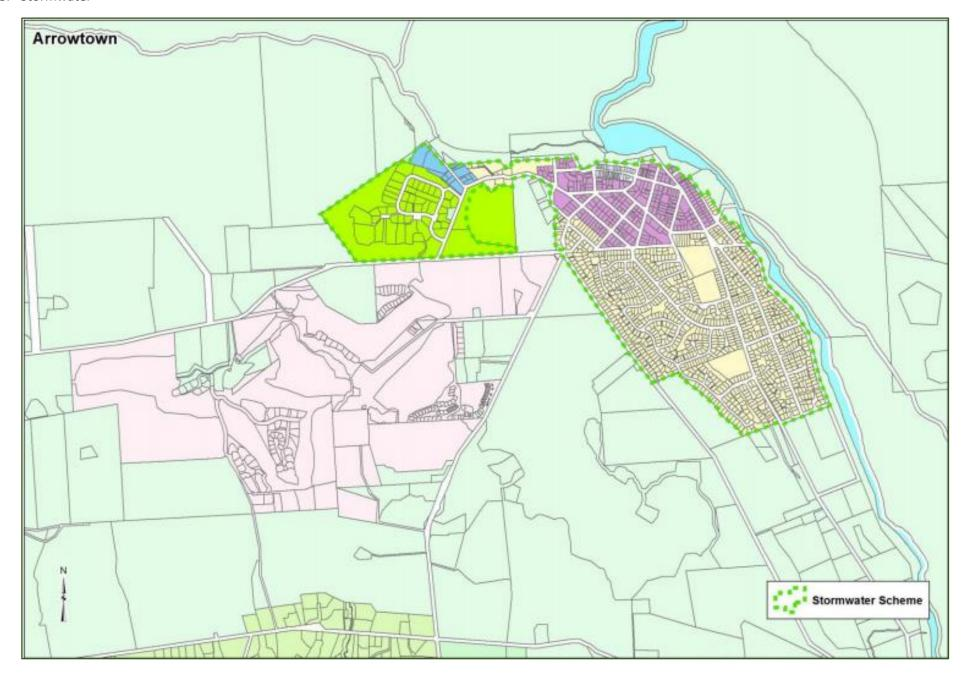
7.1. Water Supply



7.2. Wastewater

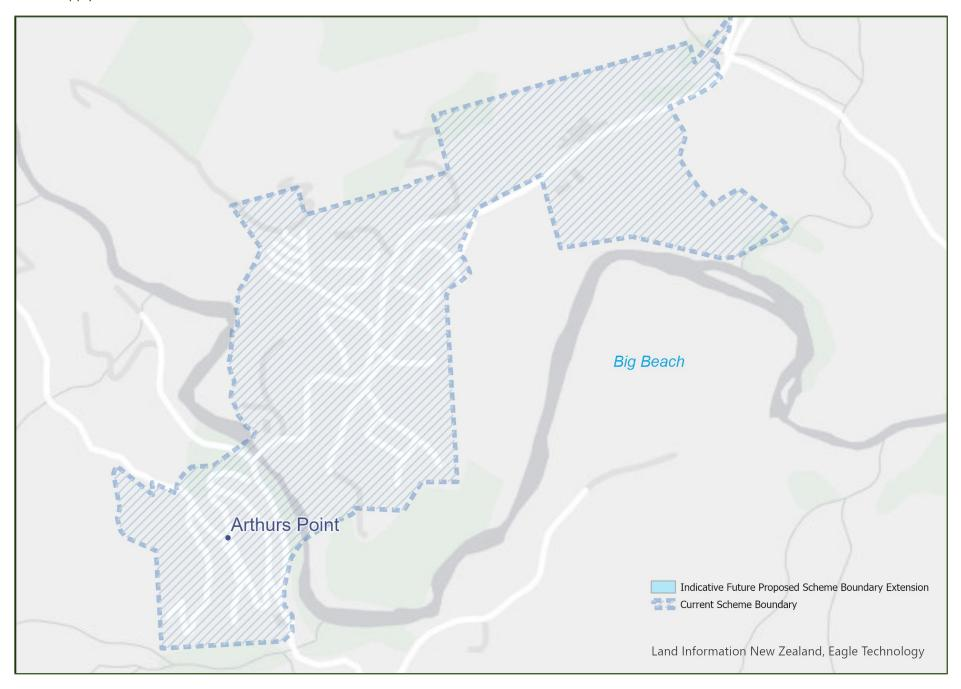


7.3. Stormwater



8. Arthurs Point

8.1. Water Supply



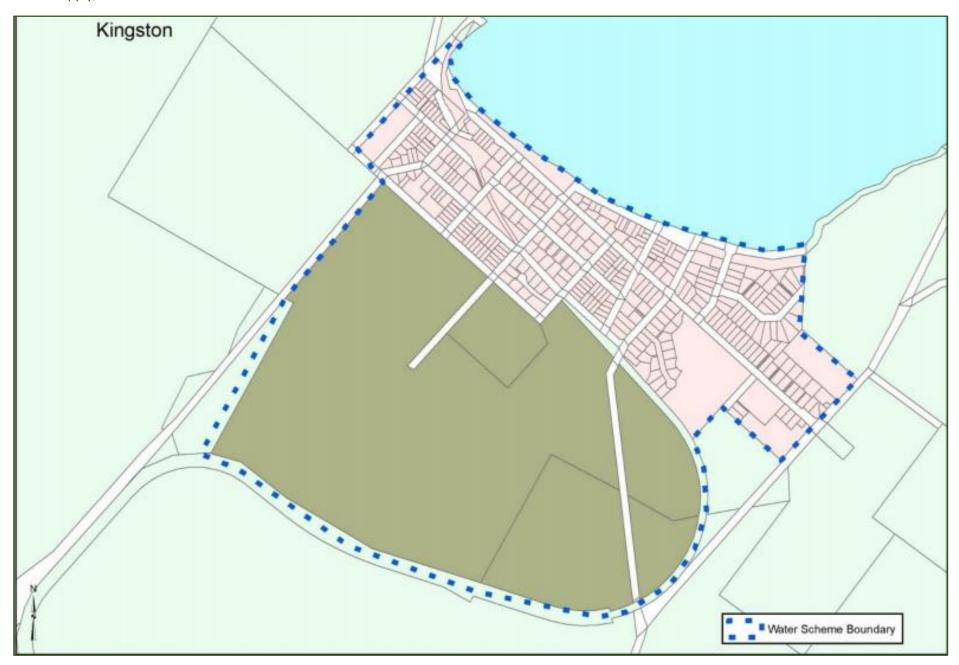
9. Glenorchy

9.1. Water Supply & Stormwater



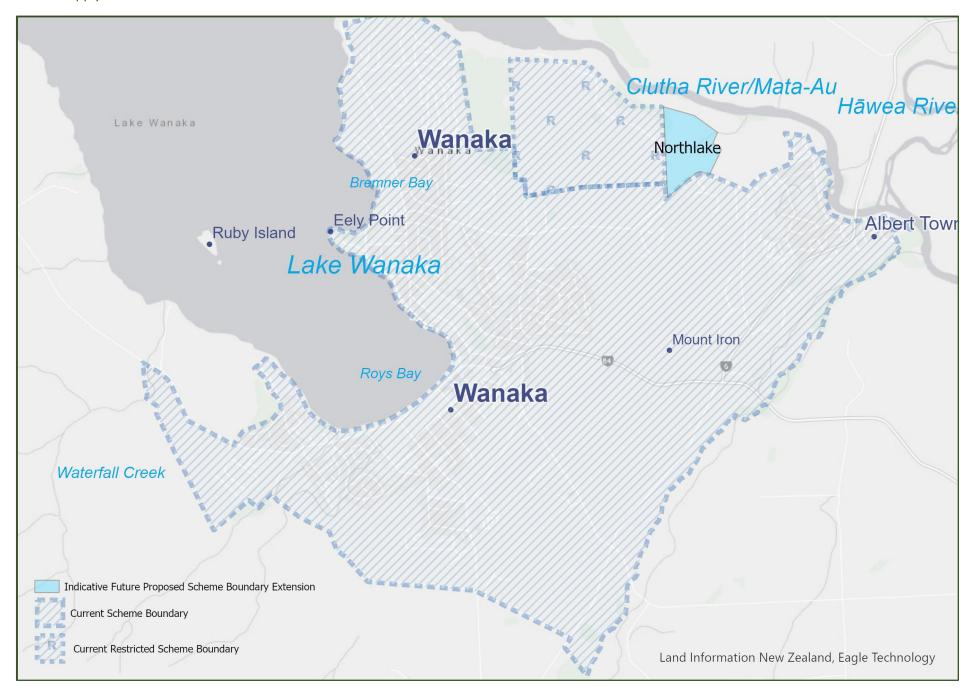
10. Kingston

10.1. Water Supply, Wastewater & Stormwater



11. Wānaka / Albert Town

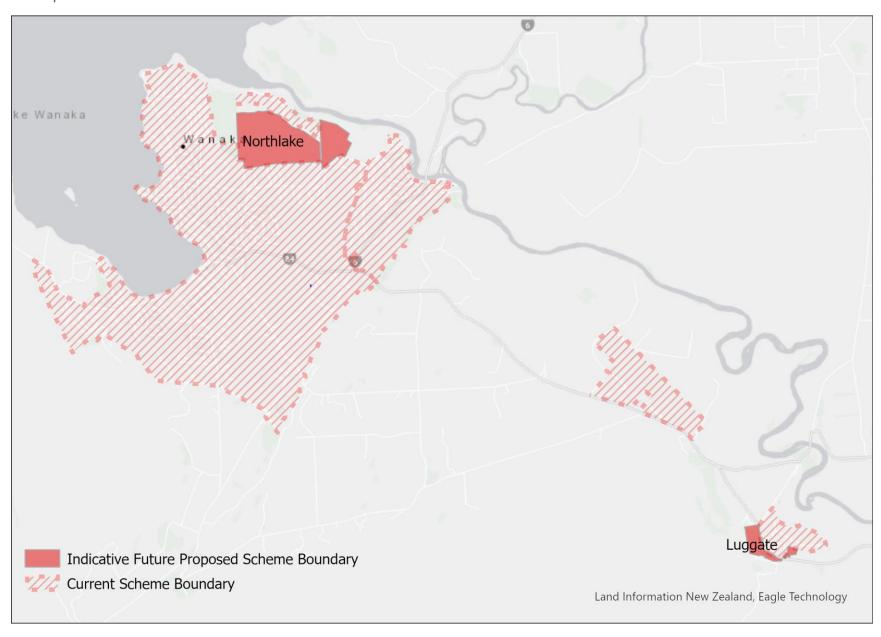
11.1. Water Supply



12. Wānaka / Albert Town / Luggate

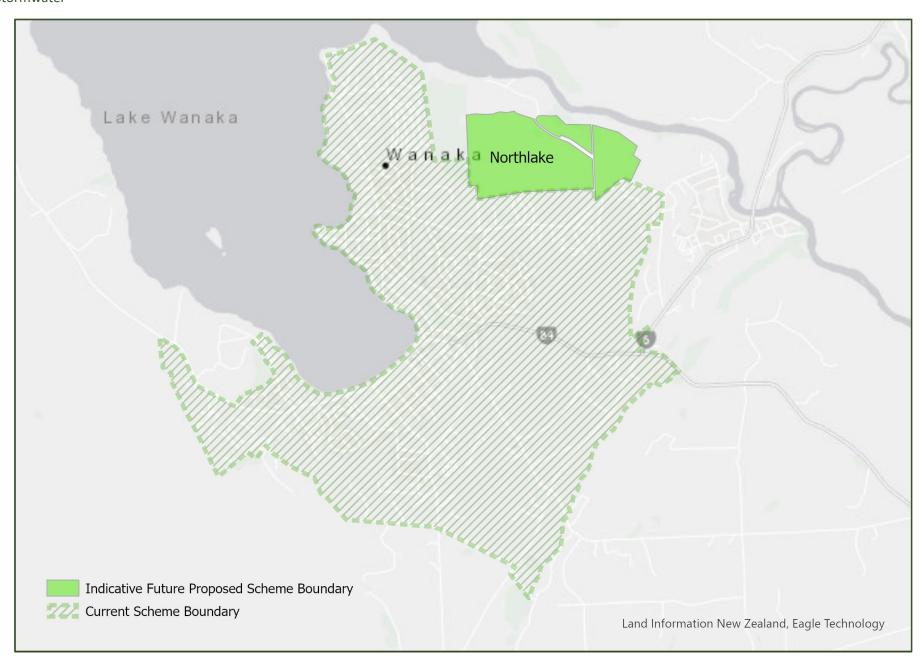
12.1. Wastewater

Includes Airport



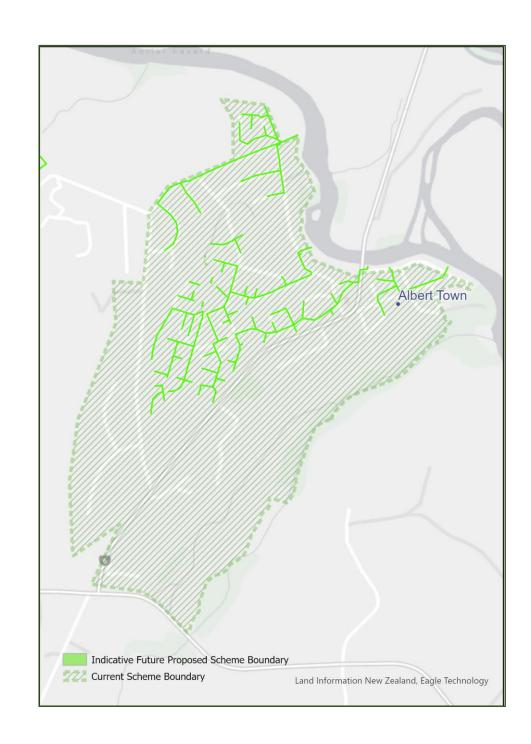
13. Wānaka

13.1. Stormwater



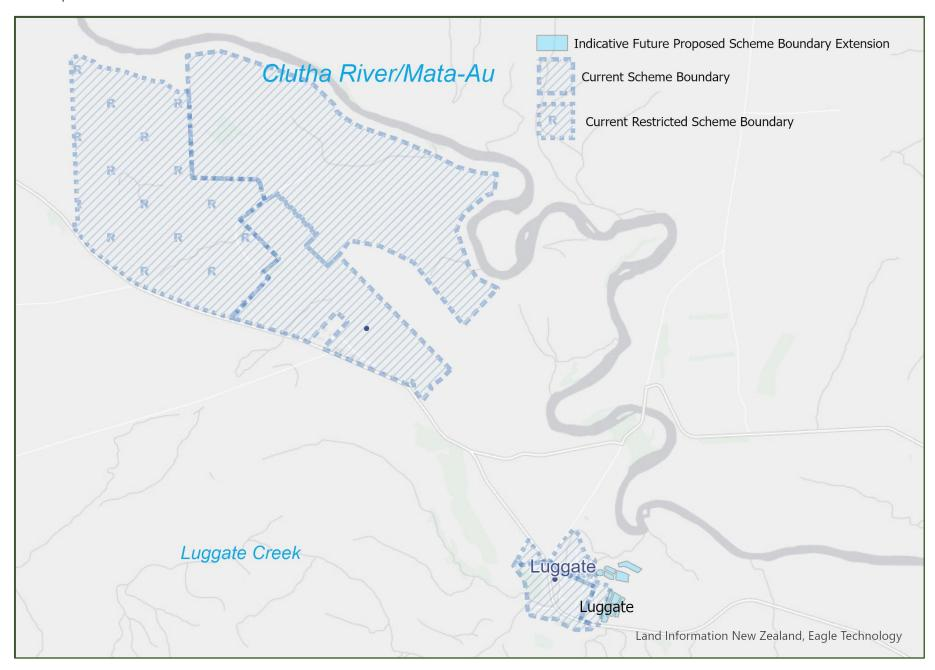
14. Albert Town

14.1. Stormwater



15. Luggate

15.1. Water Supply *Includes Airport*

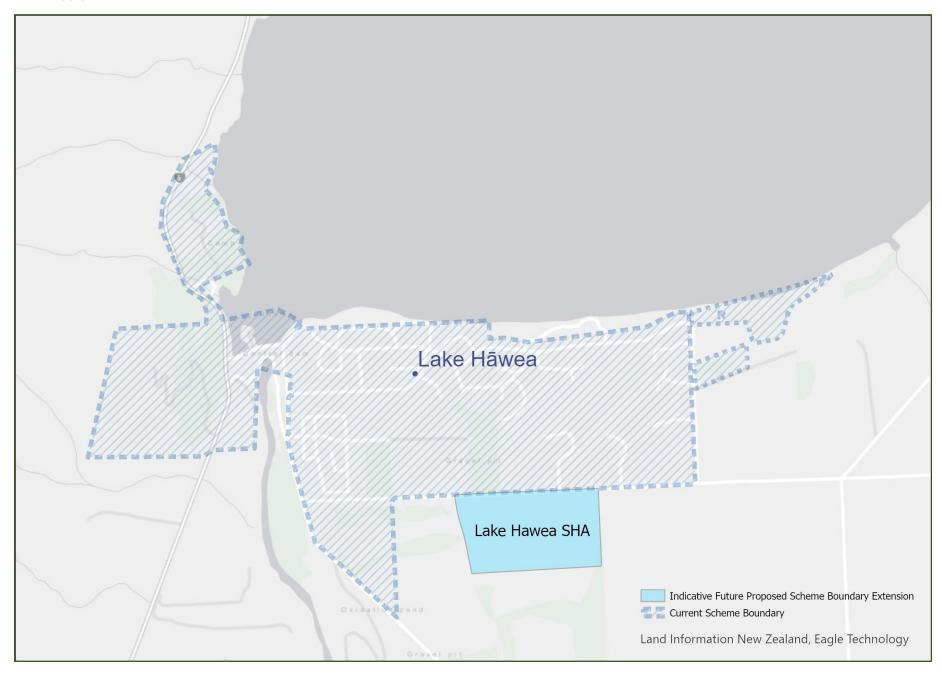


15.2. Stormwater



16. Hāwea

16.1. Water Supply

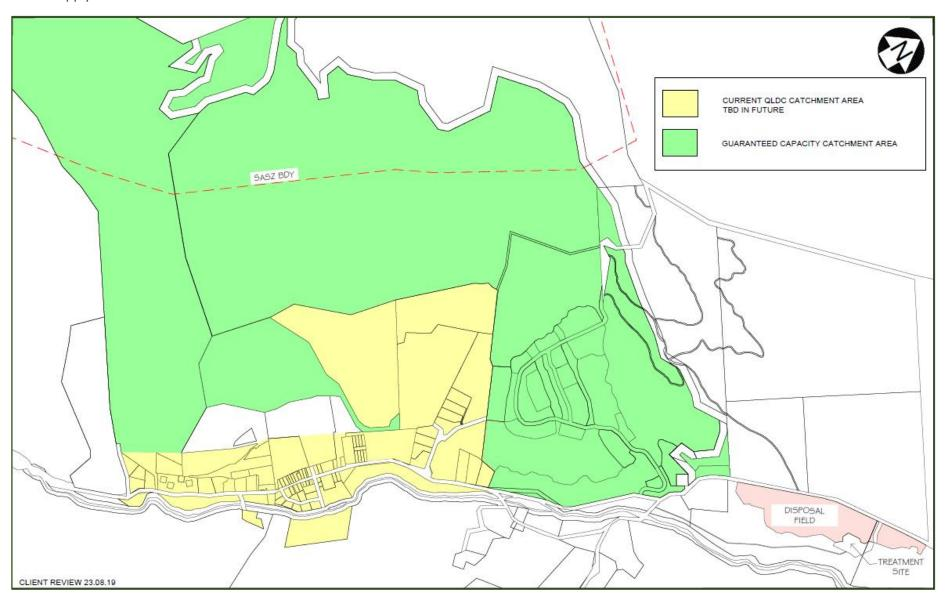


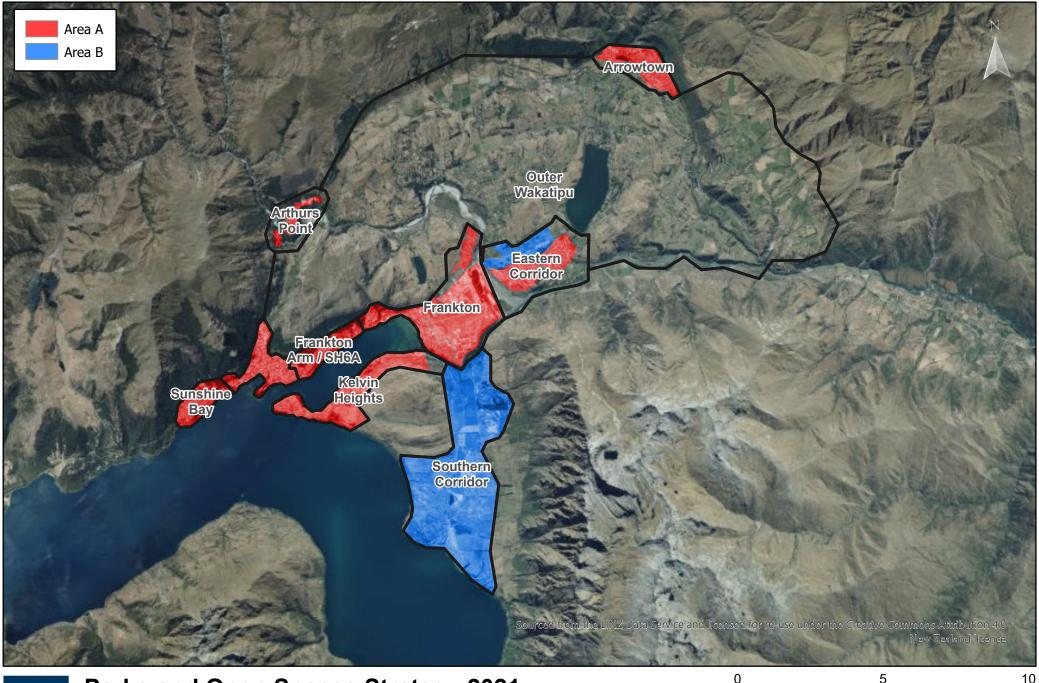
16.2. Wastewater & Stormwater



17. Cardrona

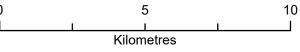
17.1. Water Supply & Wastewater







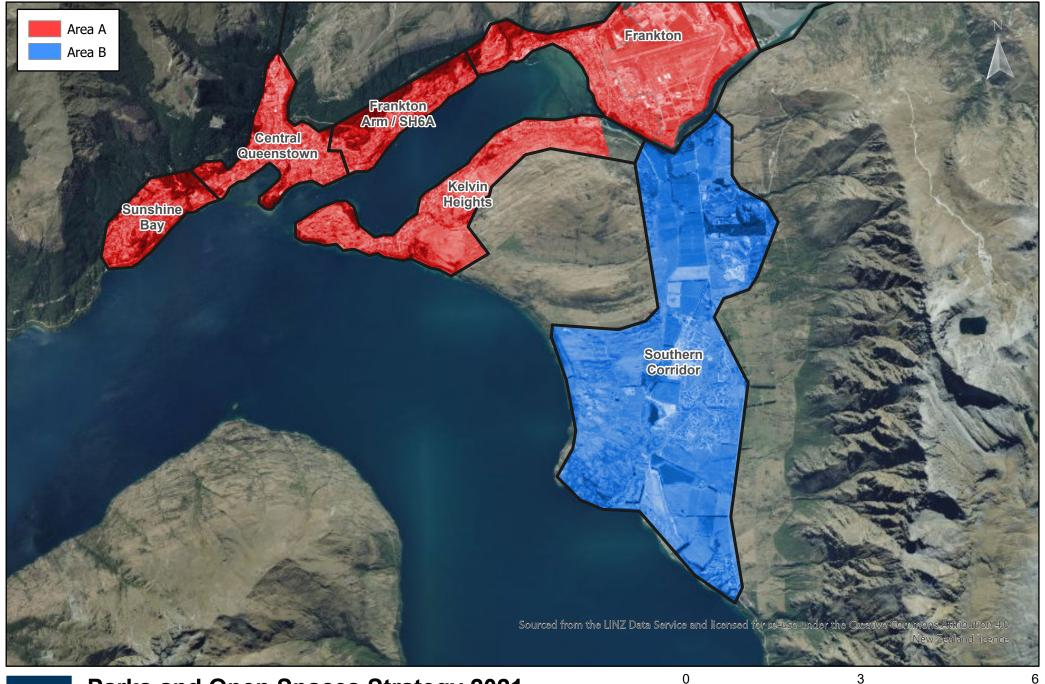
Parks and Open Spaces Strategy 2021 Wakatipu Basin



Map Date: 18/02/2021 Page 1 of 13

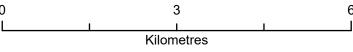
Map Date: 18/02/2021

Page 2 of 13

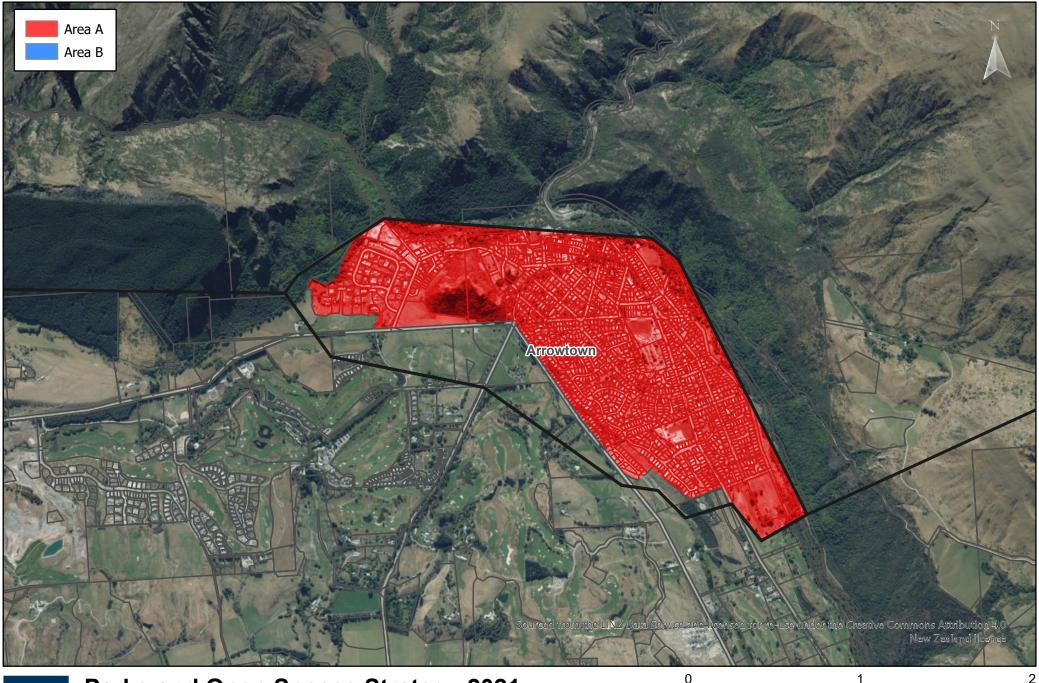




Parks and Open Spaces Strategy 2021 Jacks Point

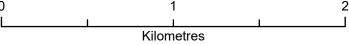


Map Date: 18/02/2021 Page 3 of 13

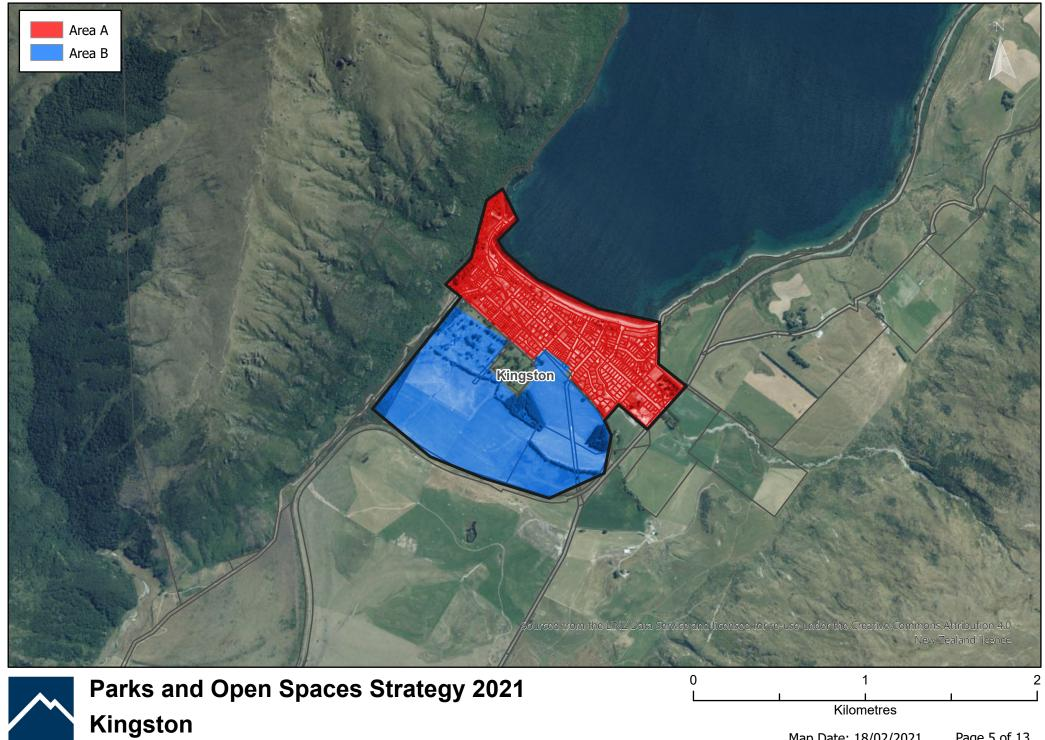




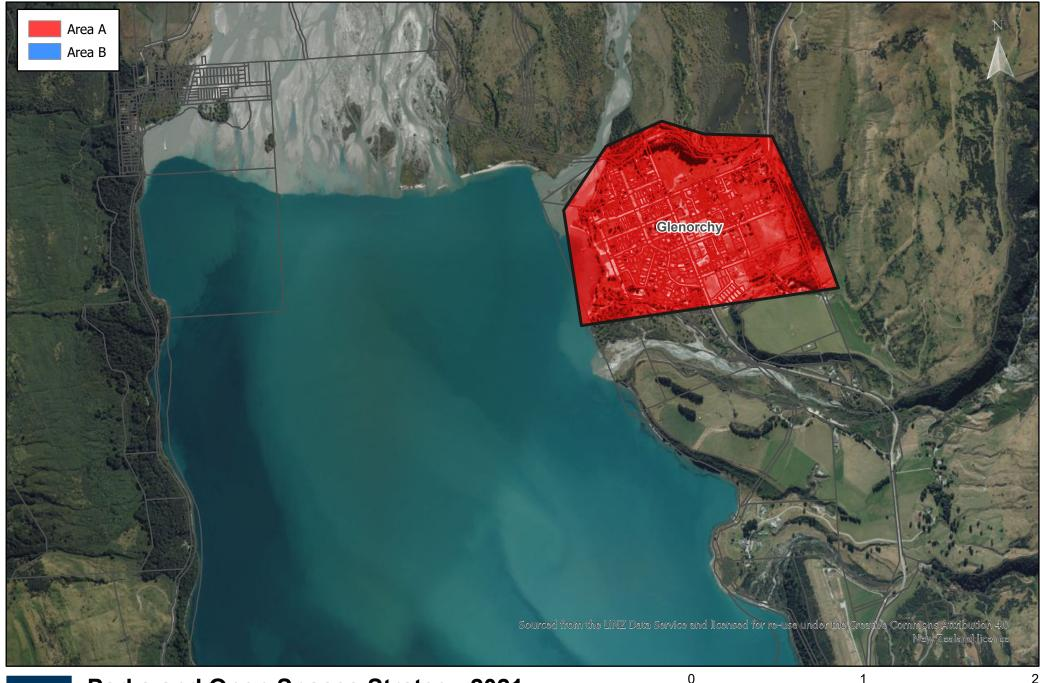
Parks and Open Spaces Strategy 2021 Arrowtown



Map Date: 18/02/2021 Page 4 of 13

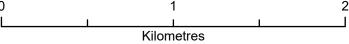


Map Date: 18/02/2021 Page 5 of 13

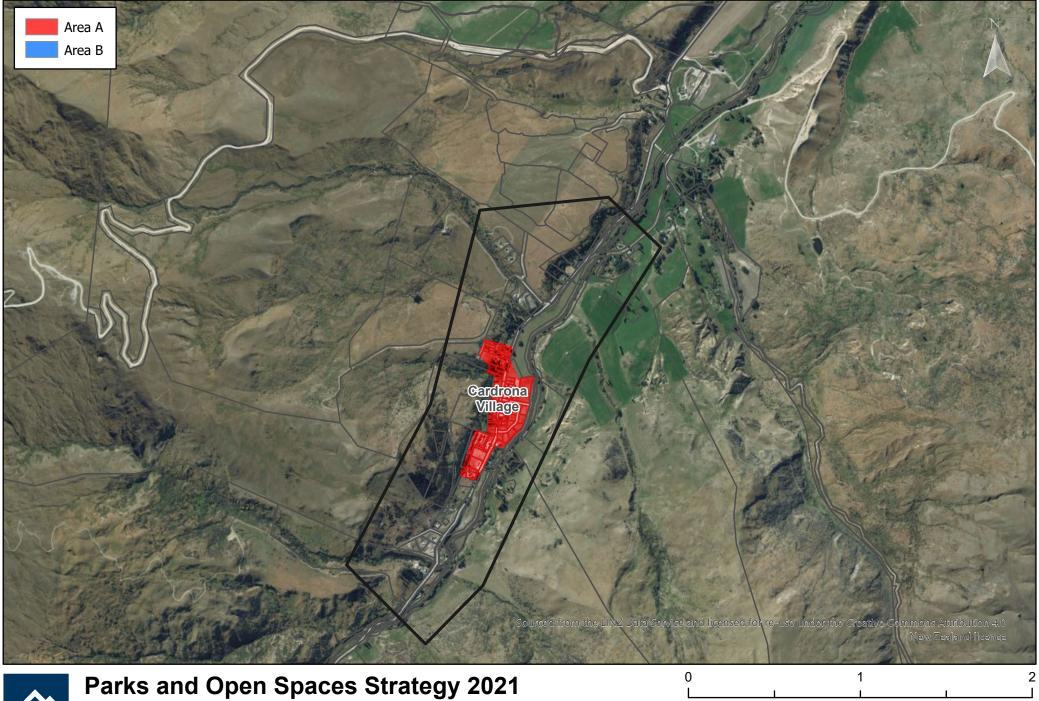




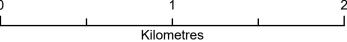
Parks and Open Spaces Strategy 2021 Glenorchy and Kinloch



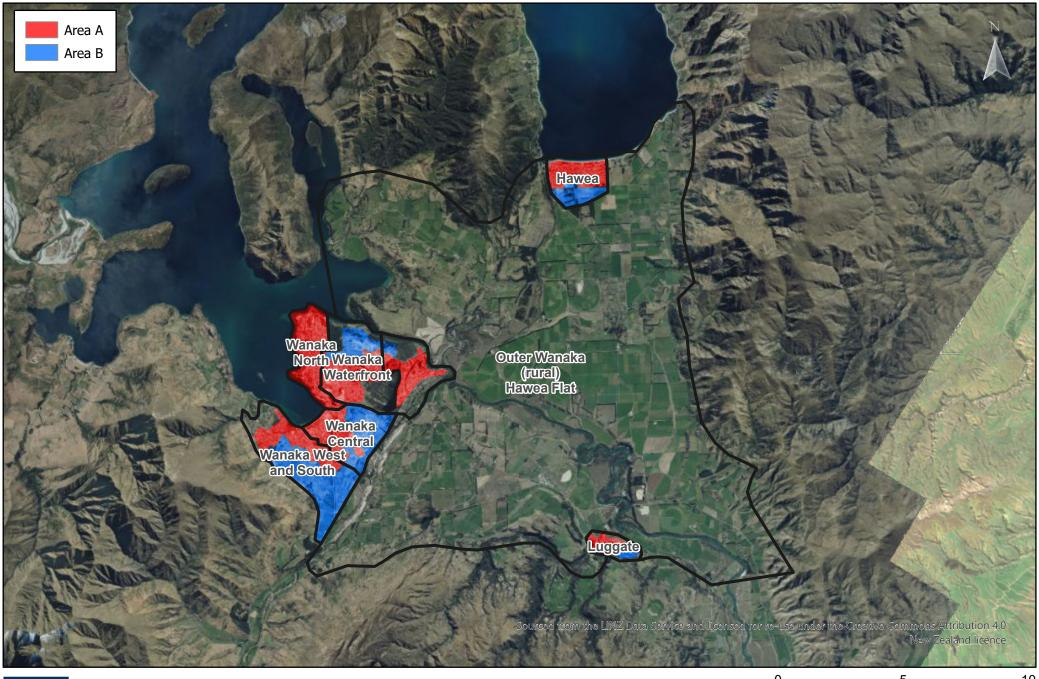
Map Date: 18/02/2021 Page 6 of 13



Cardrona Valley

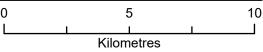


Map Date: 18/02/2021 Page 7 of 13

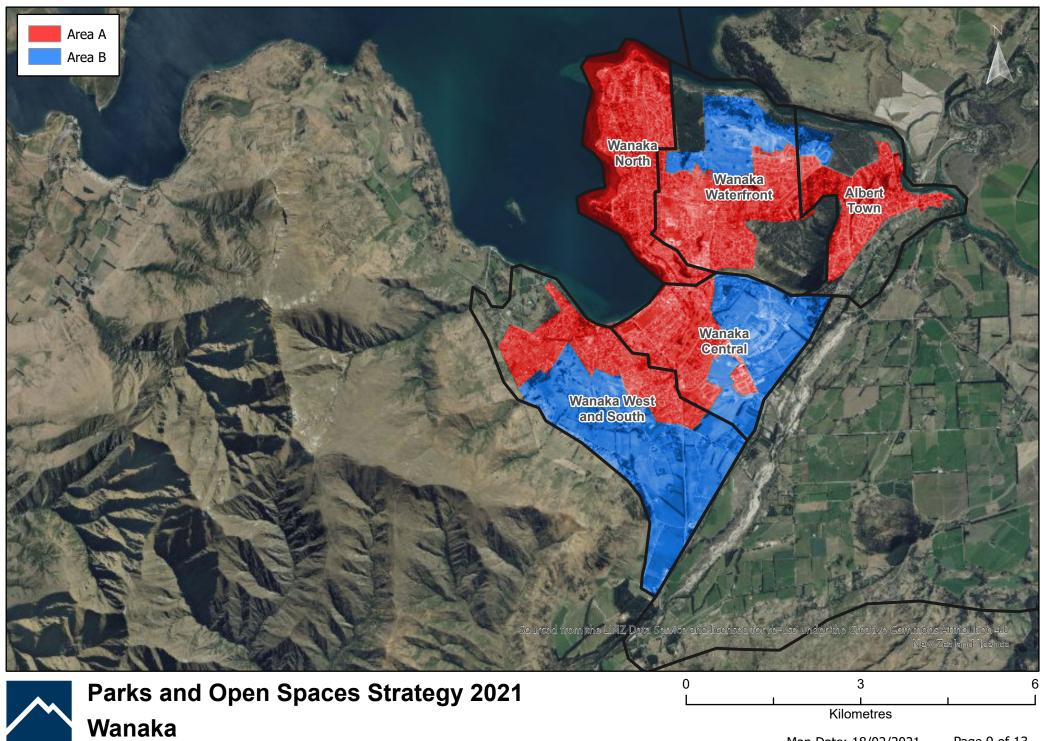




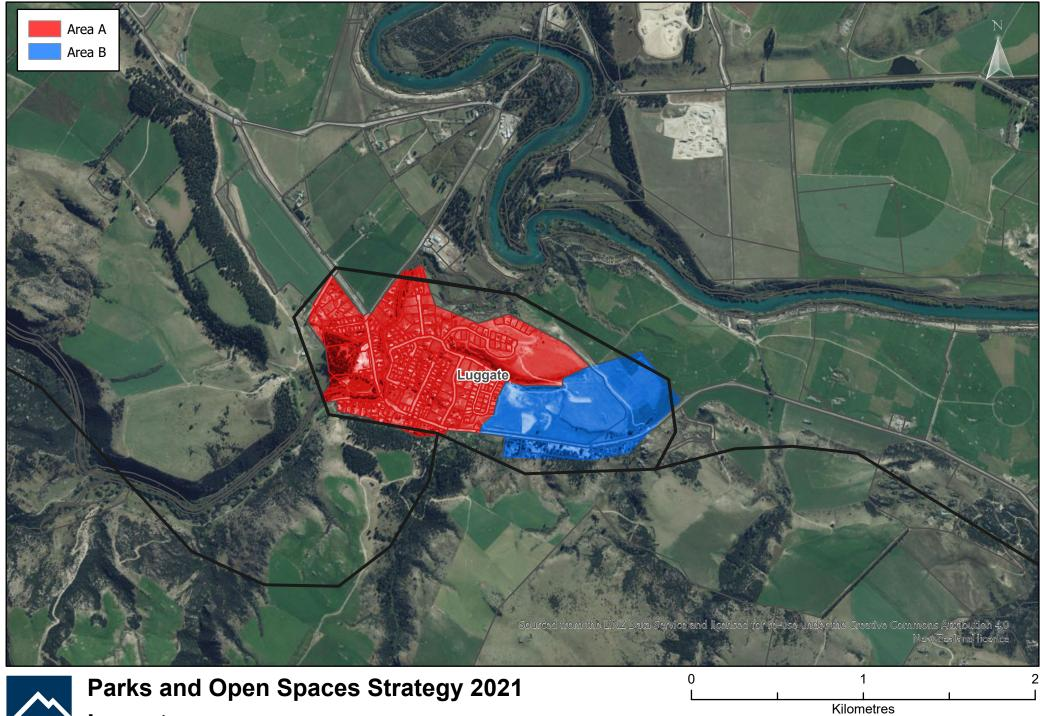
Parks and Open Spaces Strategy 2021 Wanaka and Upper Clutha



Map Date: 18/02/2021 Page 8 of 13

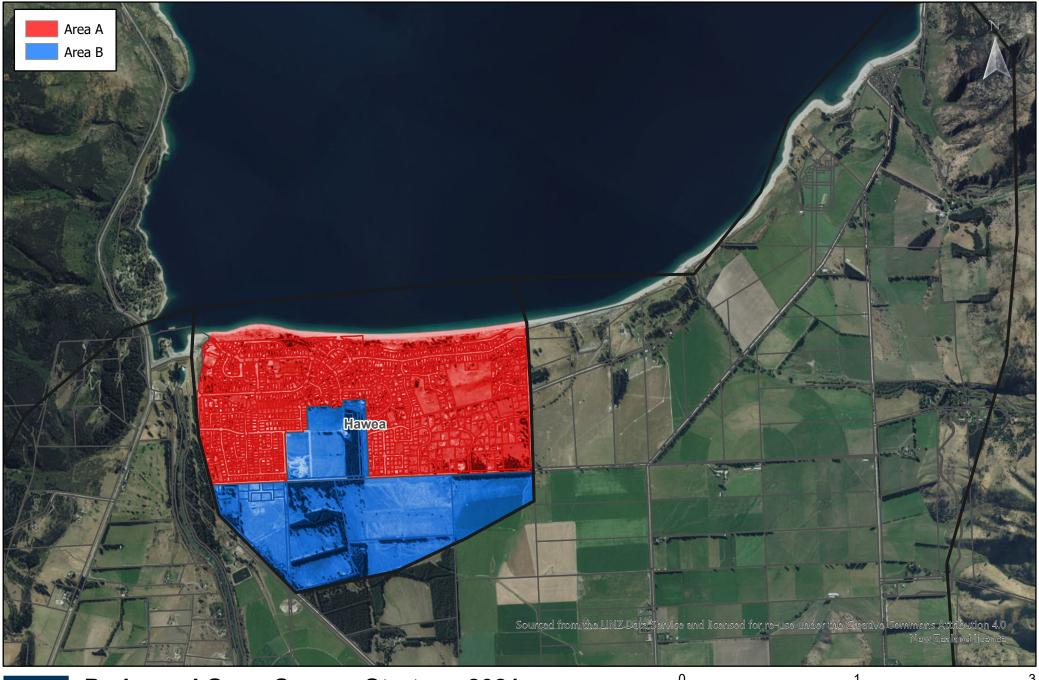


Map Date: 18/02/2021 Page 9 of 13



Luggate

Map Date: 18/02/2021 Page 10 of 13






Parks and Open Spaces Strategy 2021 Lake Hawea Map Date: 18/02/2021 Page 11 of 13





Parks and Open Spaces Strategy 2021 Makaroa

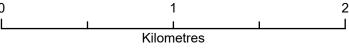


Map Date: 18/02/2021 Page 12 of 13





Parks and Open Spaces Strategy 2021 Makaroa West



Map Date: 18/02/2021 Page 13 of 13