ATTACHMENT A

Request to adjust water and wastewater scheme boundaries

WATERFALL PARK

28 April 2020

Richard Powell (cc: Ulrich Glasner) Development Infrastructure Engineer Queenstown Lakes District Council Private Bag 50072 QUEENSTOWN 9348

Dear Mr Powell,

RE: REQUEST TO ADJUST WATER AND WASTEWATER SCHEME BOUNDARIES

This letter is a request to adjust the existing Lake Hayes Water and Wastewater scheme boundaries to incorporate land contained within Lots 1 - 4 DP540788 and to adjust the existing private sub-scheme boundary over the Waterfall Park Zone. The extension and amendments proposed in this application are consequential upon the granting of the Waterfall Park hotel consent (RM180584) and the implementation of these services under the Waterfall Park access road consent (RM171280). This application seeks to reflect water and wastewater scheme boundaries that reflect the implementation of these two consents.

It is also proposed to adjust the boundaries to enable the existing Ayrburn Homestead on Lot 2 (residential connection) to be serviced by mains reticulation and avoid any adverse effects to Mill Creek from on-site discharge.

Please find attached to this letter the following accompanying information:

- Attachment A Plans identifying the existing and proposed scheme boundaries.
- Attachments B1 and B2 Wastewater modelling reports undertaken by Beca and Hydraulic Analysis Ltd (HAL) on behalf of QLDC.
- Attachment C Water modelling report undertaken by Mott Macdonald on behalf of QLDC.

Waterfall Park Zone is currently shown on the scheme boundary maps as falling within the private sub-scheme boundaries that also service Millbrook. The consented hotel within Waterfall Park (RM180584) is being serviced via the Lake Hayes scheme for both water and wastewater and the infrastructure for this is currently being installed along the new Access Road to the Waterfall Park Zone and as required to connect into the respective mains within the Arrowtown-Lake Hayes Road corridor. This infrastructure also allows for irrigation of the planting associated with the implementation of the Access Road and conditions of consent.

Water and wastewater modelling has been undertaken by Beca, HAL, and Mott MacDonald as per Attachments B1, B2, and C. These indicate that the consented hotel (RM 180584) plus additional modelled capacity can be serviced by the Lake Hayes scheme.

In reference to Section 5 of the Queenstown Lakes District Council Water Supply Boundary Adjustment Policy (2016):

- 1. The existing QLDC water main at the intersection of Arrowtown-Lake Hayes Road and Speargrass Flat Road is currently being extended to the property boundary as approved under RM180584. The water main within the new Access Road to the Waterfall Park Zone can then service the area within the requested extended scheme boundary.
- 2. All costs to extend the QLDC water supply network is being covered by the applicant.
- 3. The level of service of the scheme is not significantly compromised by the extension as validated by QLDC modelling attached.
- 4. Design and construction complies with the applicable QLDC design standards and policies.
- 5. Extensions within the Arrowtown-Lake Hayes Road corridor are vested to QLDC. Reticulation within Lots 1-4 LT540788 (RM191096) will be privately owned.
- 6. The level of service is covered within the water modelling undertaken at Attachment C and RM180584.
- 7. Irrigation demands have been included within the water modelling undertaken at Attachment C.
- 8. The requested extension seeks to reflect the implementation of the RM180584 consent.

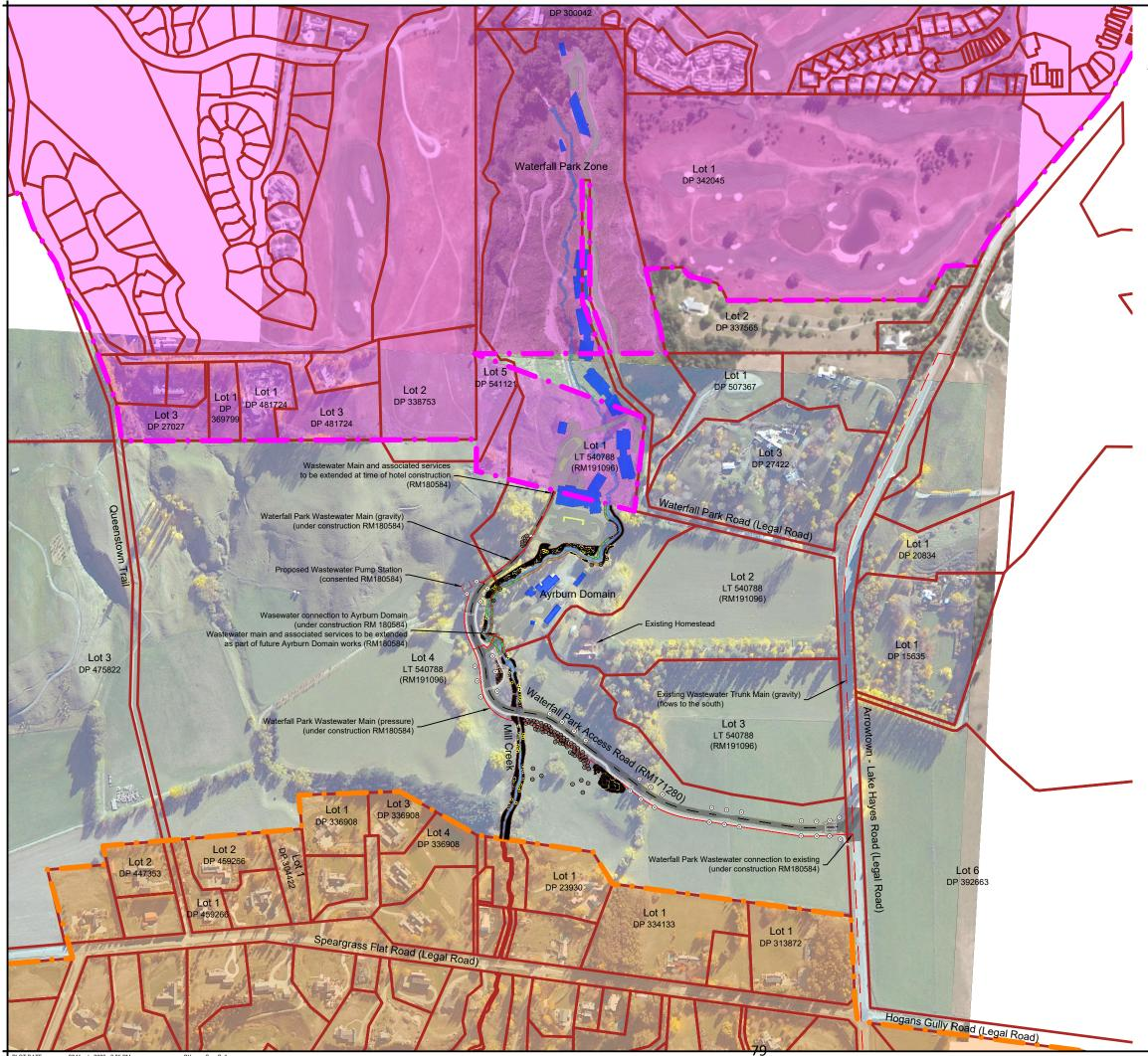
Yours faithfully,


Mitit

Lauren Christie General Manager - Queenstown

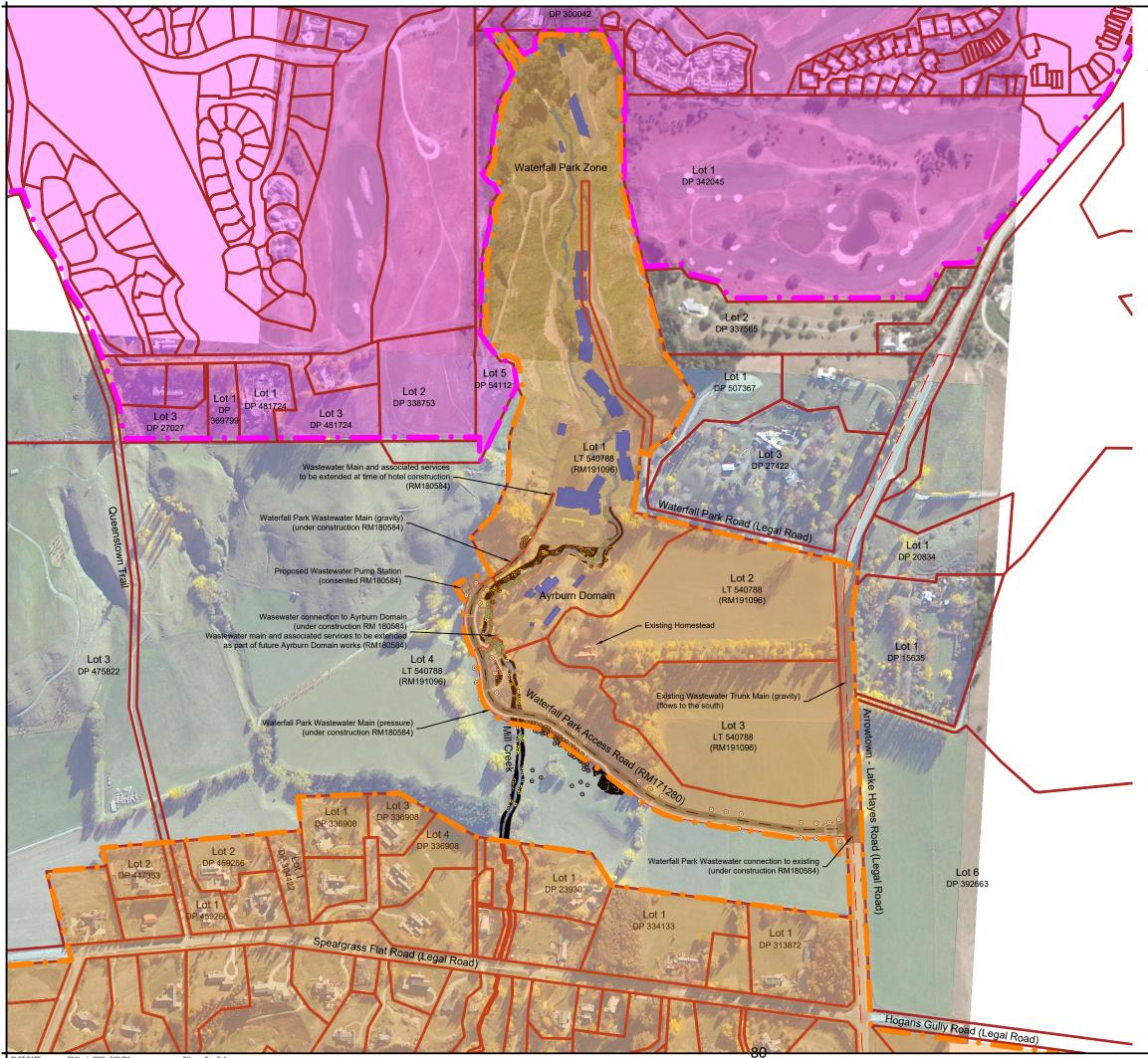
ATTACHMENT B


Service Scheme Boundaries



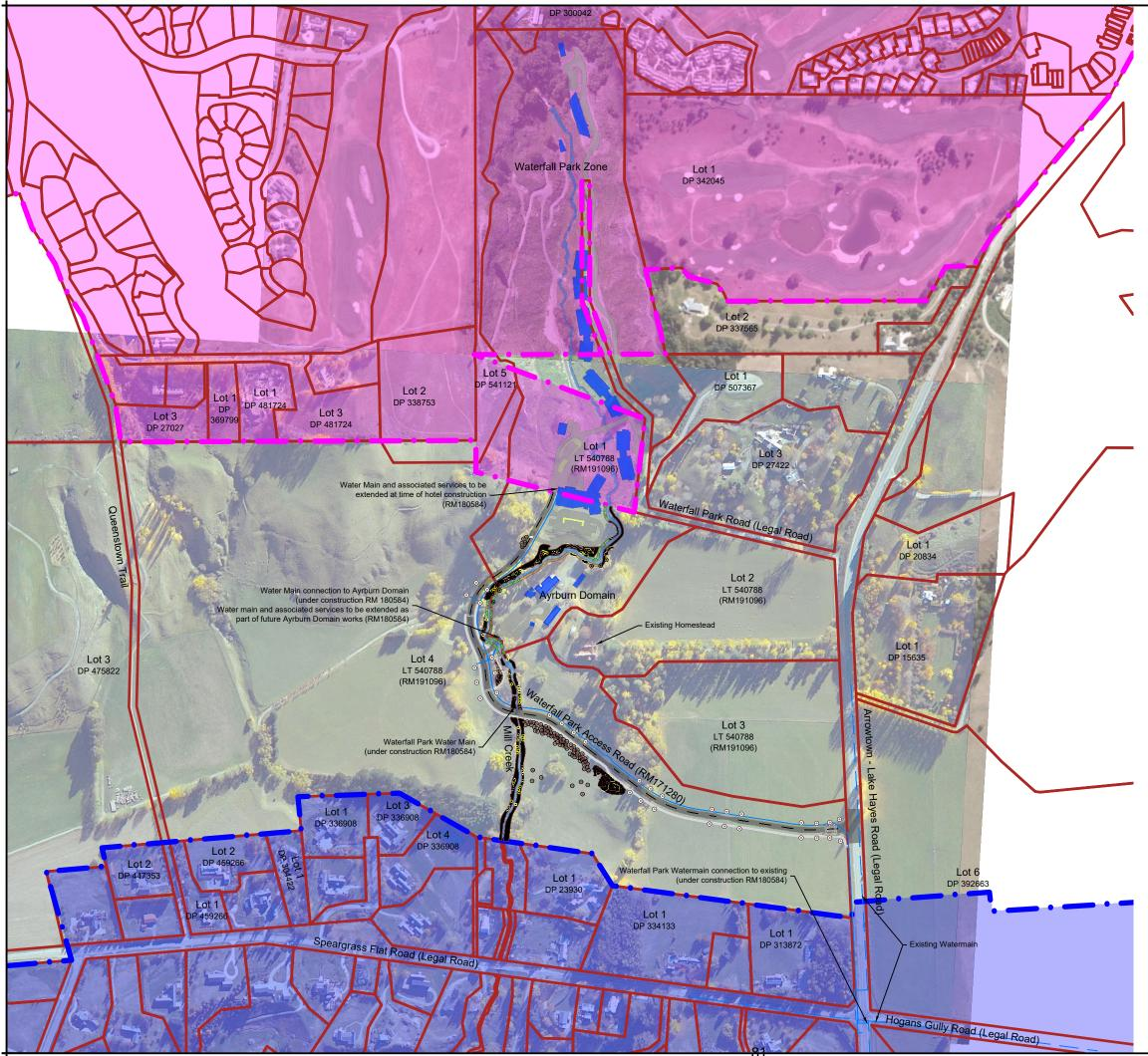



J:\JOBS\Q_6388_WINTON PARTNERS WATERFALL PARK\CAD\Q6388-16-21_25 SERVICE SCHEME BOUNDARIES.DWG

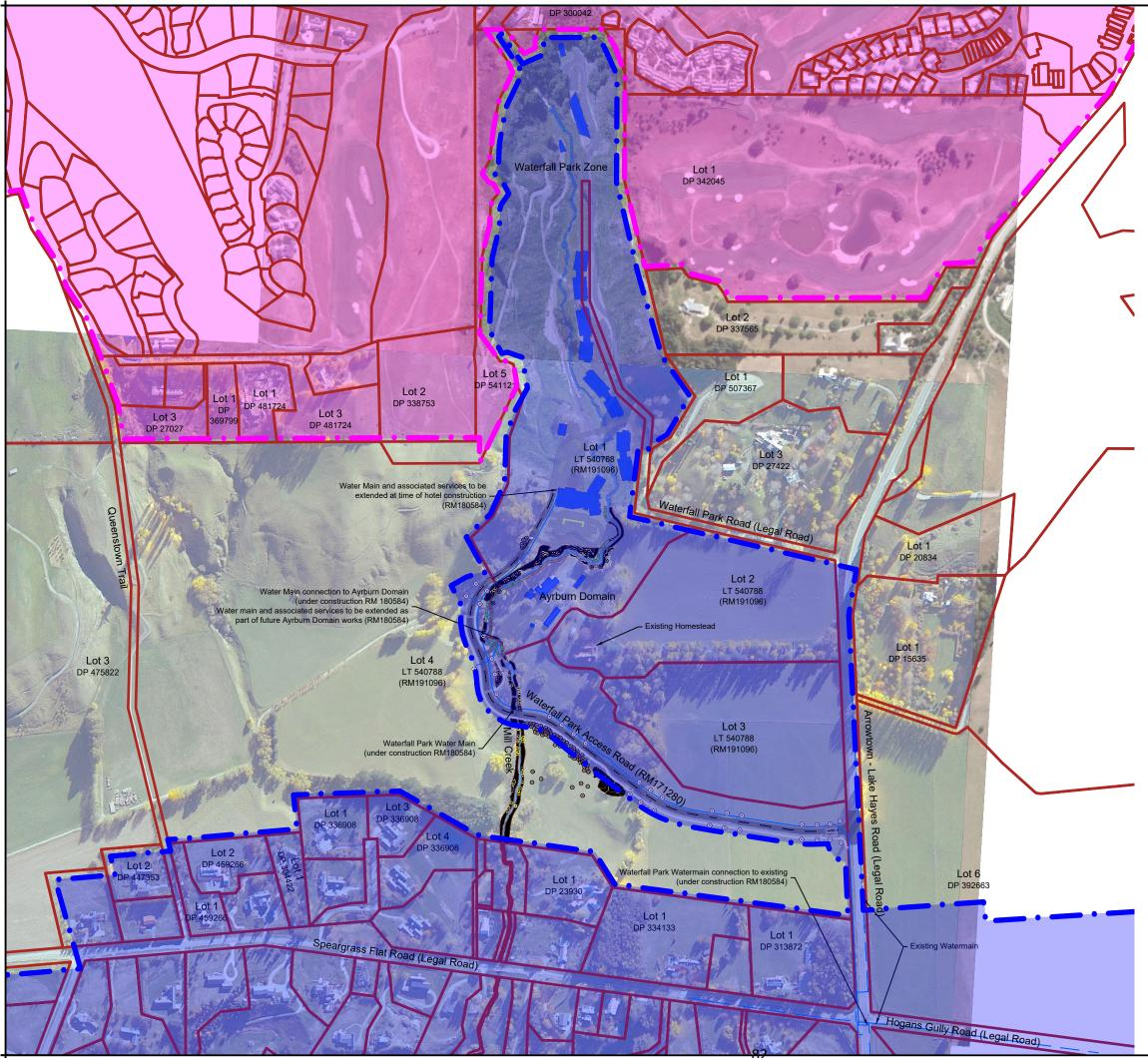


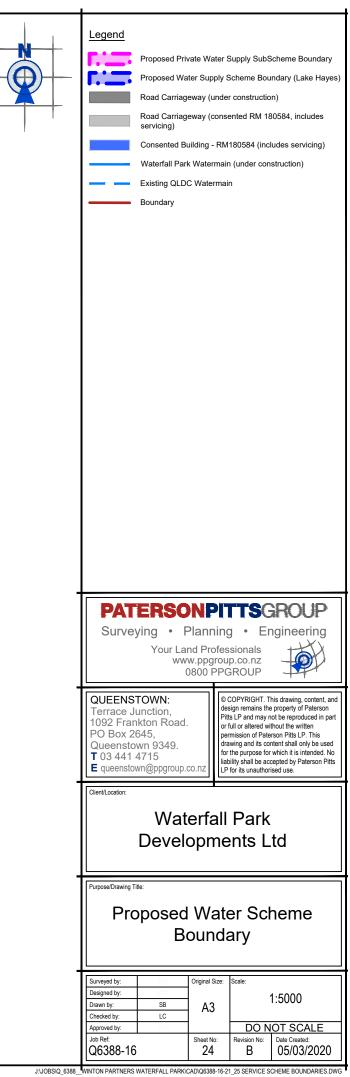


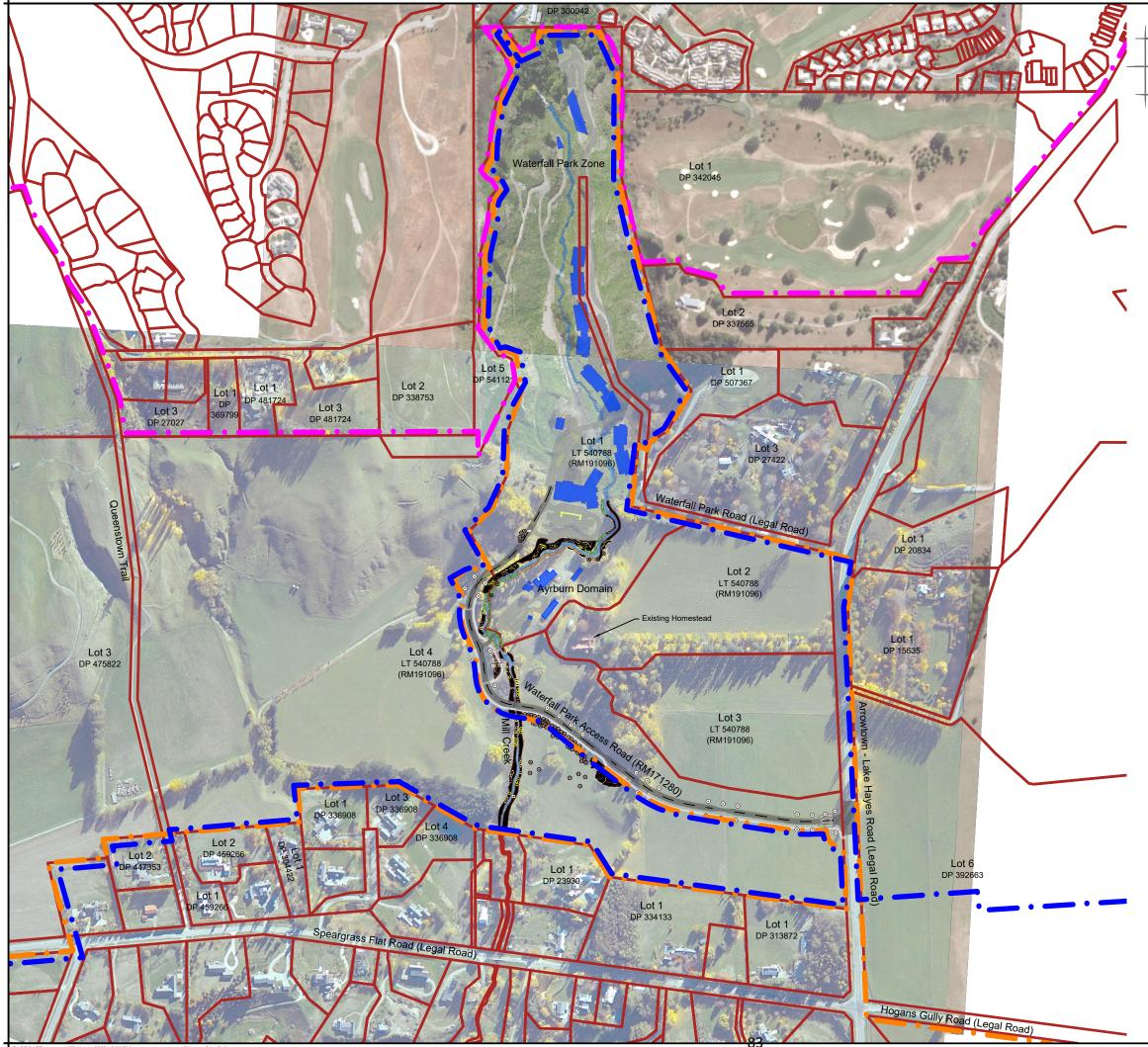
J:\JOBS\Q_6388_WINTON PARTNERS WATERFALL PARK\CAD\Q6388-16-21_25 SERVICE SCHEME BOUNDARIES.DWG













Proposed Private Water and Wastewater SubScheme Boundary Proposed Lake Hayes Scheme Boundary (Water) Proposed Lake Hayes Scheme Boundary (Wastewater) Road Carriageway (under construction) Road Carriageway (consented RM 180584, includes servicing) Consented Building - RM180584 (includes servicing) Boundary

PATERSONPITTSGROUP Surveying • Planning • Engineering Your Land Professionals www.ppgroup.co.nz 0800 PPGROUP		
QUEENSTOWN: Terrace Junction, 1092 Frankton Road. PO Box 2645, Queenstown 9349. T 03 441 4715 E queenstown@ppgroup.co	des Pitt or f per dra for liab	COPYRIGHT. This drawing, content, and sign remains the property of Paterson tts LP and may not be reproduced in part full or altered without the written mission of Paterson Pitts LP. This awing and its content shall only be used the purpose for which it is intended. No bility shall be accepted by Paterson Pitts ? for its unauthorised use.
ClientLocation: Waterfall Park Developments Ltd		
Purpose/Drawing Tille: Proposed Scheme Boundaries		
Surveyed by: Designed by: Drawn by: SB Checked by: LC Approved by: Job Ref: Q6388-16	Original Size: A3 Sheet No: 25	Scale: 1:5000 DO NOT SCALE Revision No: B Date Created: 05/03/2020

J: JOBSIQ_6388_WINTON PARTNERS WATERFALL PARKICADIQ6388-16-21_25 SERVICE SCHEME BOUNDARIES.DWG