Road/Area		Restriction
ARTHURS POINT RESIDENTIAL AREA		No parking off a roadway (signs)
	5A 5B 13B 15 115 117 19A 19B 23B 23B 27A 38	Zone signs - No Parking off a roadway in Arthurs Point

Road/Area	Restriction
RANKTON (SOUTH) RESIDENTIAL AREA	No parking off a roadway (signs)
Zone signs - No Parking off a roadway in Frankton	de signs - No Parking a roadway in Frankton

Road/Area	Restriction
CEMETERY ROAD (QUEENSTOWN)	No stopping (signs)



Road/Area	Restriction
CHELTENHAM ROAD	No stopping (lines)



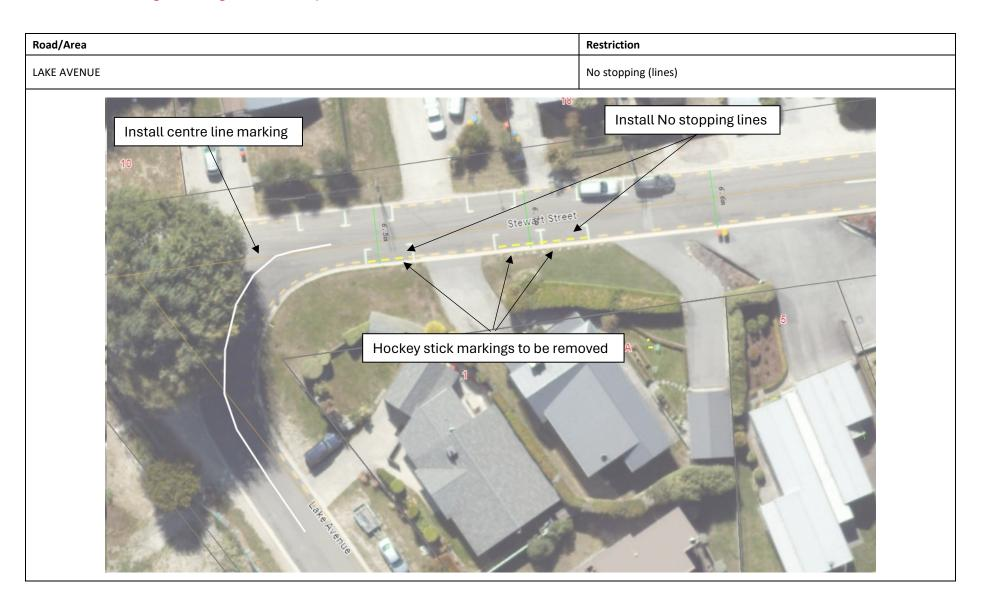
Attachment B – Designs relating to item description on Attachment A



Attachment B – Designs relating to item description on Attachment A

Road/Area		Restriction
ACK HANLEY DRIVE		No stopping (lines)
	Install No stopping lines  29	25 25 25 25 25 25 25 25 25 25 25 25 25 2


Attachment B – Designs relating to item description on Attachment A



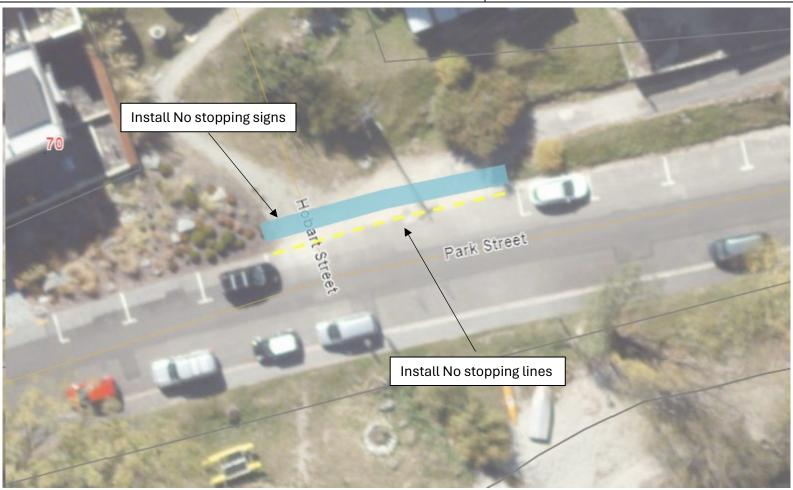
Attachment B – Designs relating to item description on Attachment A

Road/Area		Restriction
MAPLE COURT		No stopping (lines)
	25A  Install No stopping lines	

Road/Area	Restriction
PARK STREET (at BRISBANE STREET)	No stopping (signs and lines)



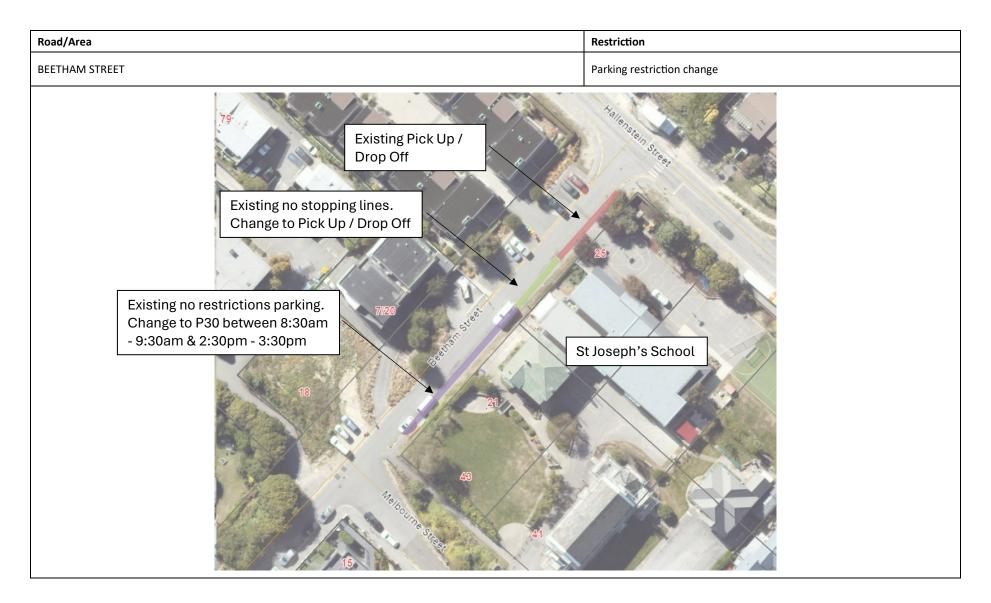
Road/Area	Restriction
PARK STREET (at HOBART STREET)	No stopping (signs and lines)



Attachment B – Designs relating to item description on Attachment A

Road/Area			Restriction
THOMPSON STREET			No stopping (lines)
	Install No stopping lines  4A	Classon, Street	Brunswick Street
	Thompson Street		40

Attachment B - Designs relating to item description on Attachment A




Road/Area	Restriction
BUCKINGHAM STREET	Parking restriction change



Attachment B – Designs relating to item description on Attachment A





Attachment B – Designs relating to item description on Attachment A

