Jackie Gillies

Architecture + Conservation + Archaeology

Associates

First Floor, 44 Beach Street PO BOX 213, Queenstown, 9348 (03) 409 0607 - Jackie@ackiegilies.co.riz

Frankton Mixed Use Zone





ASSESSMENT OF ARCHAEOLOGICAL VALUES FOR PLAN CHANGE

February 2011

Andrew Winter

Frankton Mixed Use Zone plan change An Assessment of Archaeological Values for Private Plan Change

(CT: OT18B/922)

Current Project Background

The subject site is currently owned by Shotover Property Investments Limited and is located on two parcels of land to the north of SH 6, between the Frankton Cemetery and the City Impact Church at the bottom of Hansen Road. There is an existing dwelling situated in the southeast corner of the larger parcel of land. Although mainly flat and grassy, the site is also partly bordered by mature trees, and the landscape slopes rapidly from the Frankton flats to the hills above the road and Lake Johnson. (See **Appendix A** and site context from the Frankton Mixed Special Zone Urban Design Assessment, by R. Skidmore)

The purpose of the plan change request is to re-zone approximately 2.08ha out of the approx 3.15ha total area. The site is currently zoned Low Density Residential, there have been commercial developments nearby.

The Plan Change provides for the creation of a zone which Rebecca Skidmore concludes in her Urban Design Assessment will include the following aspects:

- "Enabling establishment of a range of activities that are compatible with surrounding evolving environment;
- Recognising the State Highway as an important axis through the area;
- Respecting topography;
- Respecting the character and amenity of the historic cemetery;
- Capitalising on views to surrounding landscape features;
- Ensuring a cohesive and high amenity environment is created;
- Providing good connectivity."¹

This report was written after examination of proposed zoning and site plans produced by Clark Fortune McDonald & Associates and Walker Retail Architects. I have used the Topographical Site Survey by Paterson Pitts Patners Ltd to illustrate the positions of my site survey photographs (Fig 2, **Appendix D**).

¹ Skidmore, R. A. (2010) *Frankton Mixed Use Special Zone – Urban Design Assessment,* Urban Design Itd.

Brief

Part of the Plan Change documentation is the production of a report into the archaeological values of the site. In this context, 'archaeological value' is defined by the Historic Places Act 1993, being "A place in New Zealand that [...] was associated with human activity that occurred before 1900." All pre-1900 archaeological sites (whether recorded or unrecorded) are protected under the Historic Places Act.

The purpose of this report is to outline these archaeological values and how they have been shaped/affected by 20th and 21st century activity on the site.

Methodology

Research was primarily based at the Lakes District Museum archive, with additional material provided by newspaper archives "Papers Past" held by the National Library of New Zealand. Details regarding the Arrow Irrigation Water Race were accessed from the Dunedin National Archives office. A site visit was carried out and photographs taken. Aerial photographs and boundary data from the QLDC GiS system were also used.

Previous Archaeological Work and Historic Recognition

According to the NZAA database of archaeological sites and finds, there have been no recorded archaeological investigations on site. The nearest find is that of an adze and fragment of Moa bone on a property half a kilometre up SH 6 (See **Appendix F**)

The Frankton Cemetery is located immediately to the west of the site. This is listed as a category 2 protected feature in the QLDC District Plan. It is cited under feature no 47, map 33 as: Frankton Cemetery Walls and Gates, Frankton-Ladies Mile Highway.

Histories

Regional – Frankton

The earliest settlements in the Wakatipu Basin were of a pastoral and agricultural nature. Though these were quickly eclipsed in importance by the search for gold, the need for locally produced meat and vegetable crops led to the development of the land around the Lower Shotover under agricultural leases. When gold was discovered in the Shotover and the government sought to set up a permanent Camp in the area, it was the Frankton site (named for pastoralist W. G. Rees' wife, Frances) which was initially to be developed, as it had offered a more central location and more room for future expansion.² However, Queenstown then was the more developed of the two centres and consequently the government Camp was opened there in August **1863**.³

By the mid-1870s the land between Frankton Flats, Lake Johnson and the Shotover was being purchased and settled by families that would still be farming in the area at the close of the 20th century. The following purchases by them are by no means a complete record, given the historical material available. In **1875**, Robert Grant purchased sections 52-55 of Block II in this district.⁴ That he and his family lived nearby is confirmed by a newspaper report of **1893** detailing the charity that they showed to Jans Rasmussen, a neighbour, whose 'dwelling house at Tucker Beach' was destroyed by fire in July of this year.⁵ Descendents of the Grants still live at the Frankton end of Hansen Road. The Hansen family lived and farmed further up the hill, towards Lake Johnson, from the mid-1860s and, as with the Grants, their descendents still live on and own farmland around the small lake.

From **1875**, historical sources indicate that farmers were moving into the area and buying up land for agricultural purposes. It was at this time that the large-scale dredging operations began to the north at Tucker Beach and elsewhere up-stream. *The Otago Witness*, in **1888**, noted that '[gold] workings have been confined chiefly to the river, as the terraces were taken up under the agricultural lease regulations in the early days of the goldfields.'6

The rights of agriculturalists in the decade or so after the discovery of gold on the Shotover had to be jealously guarded against encroaching mining claims along the river. Public and Official opinion was often on the side of the miners, whose work brought the region prosperity. In **1888**, the writer of an *Otago Witness* article describes the fortunes of a sluicing claim which is '...sadly hampered by agricultural privileges.' The lands around Lake Johnson were singled out in another *Otago*

age 4

² Griffiths, G. J. (1971) King Wakatip, John McIndoe, Dunedin, page 86

³ Ibid.

⁴ Bruce Herald, Volume VIII, Issue 759, 10 December 1875, Page 6

Otago Witness , Issue 2057, 27 July 1893, Page 22

⁶ Otago Witness , Issue 1886, 13 January 1888, Page 12

Otago Witness, Issue 1886, 13 January 1888, Page 12

Witness article which this time called for a consensus between the miners and farmers of the area.8 This consensus, would see gold working on the river relegated to the big companies, with the farmers and small-scale miners working the land between the river and the lake.

The Frankton Cemetery's first inmate was interred in August 1863 after Thomas Ryan of Shotover, a miner, died 'of apoplexy' aged 39 years. There were 37 burials recorded in the subsequent 10 years. Considering the population density of the Wakatipu basin at the time, this is a significant number, especially as it wasn't the only cemetery in the area.

The Arrow Irrigation Scheme

The Arrow Irrigation Scheme was a product of the Great Depression era, with work on the water race organised and funded by the Public Works Department. From the time of its initial completion in **1930**, where it supplied irrigation water to 1659 ha of farmland¹⁰, there were also calls for its extension into nearby areas like Bendemeer. By the end of the 1930s the length of the Arrow Irrigation Scheme water race ran to around 27.6 miles and stretching as far as the outskirts of Queenstown, crossing rivers and traversing hills in the process. 11 Picture iv of **Appendix C** shows the route of the Irrigation race as it runs through the Shotover District. This plan shows the two main branches of the race, with one branch running south and east from Arrowtown towards Morven Ferry and the other branch running south and west towards the Shotover and Frankton. The quality of this source is unfortunately lacking quite significantly, as it is a photograph of a copy probably taken from a microfilm. I have therefore created an interpretation, based on this plan, of the significant section of the water race; this can be found in Figure 1, **Appendix D**.

Although initially a government scheme, the Arrow Irrigation race is now managed by a private company (the Arrow Irrigation Co. Ltd); this has been the case since about 1990 (See **Appendix B**, No. 3 – Instrument of Transfer of Easements in Gross for Irrigation Works).

⁸ Otago Witness, Issue 1620, 9 December 1882, Page 13

⁹ Information from the Lakes District Museum archives.

Southland Times, 26th March, 2005

¹¹ Information from a form kept by race-keepers for noting the flow of water in each branch, probably dated to c. 1938. (LDM Archive)

Local - The Land under assessment

The details in pictures i-iii of **Appendix C** show the historical shape of the sections concerned; Section 5, partly subdivided to accommodate the cemetery, in Block XXI Shotover SD and Section 120 in Block I Shotover SD. For the purposes of this report the history of these two sections will be outlined separately.

Pt. Section 5, Block XXI, Shotover Survey District

Picture iii of **Appendix C** shows that the land surrounding the Frankton Cemetery was surveyed off for an Agricultural Lease as early as **1868** for a Mr. William McKenzie. However, McKenzie's name doesn't appear significantly in the historical record after this. The first legal Certificate of Title for this section dates to **1875**. Using the information in this first certificate of title (up to 1998) can be used to create the following ownership timeline. I have interrupted the timeline with pertinent details regarding the history of the section's owners:

1875

August: CoT issued in the name of **Thomas Morrison**

October: Transfer to James King

Like William McKenzie, Thomas Morrison and James King do not appear in the historical record in any significant way after their brief mention as the first owners under Certificate of Title of Section 5, Block XXI, Shotover.

1886 Transfer from James King to William Birse

William Birse has more representation in the historical record. Although the CoT lists him as the owner of Section 5 from 1886 onwards, he was paying rates for an 8 acre section in Block XXI Shotover as early as 1884. The rates entry for this year doesn't, unfortunately, list the section number; however, by 1890 he was definitely paying rates on Section 5, Block XXI – listed in the rates books as comprising 8 acres.

Birse, like so many in the area, was a goldminer-cum-farmer and is noted for his mining work in the Lake Johnson area in a brief article from the *Otago Witness* of mid-January 1888, working at the time on a claim on Tucker Beach, to the north.¹³

- **1904** "William Birse...died on 10th Sept, 1904..." Land possibly held by Allan Stewart Birse and John Gray (his Will's Executors)
- 1923 Transmission to **John Gray** [?] AND Transfer from John Gray to **Allan**Stewart Birse

13

¹² Information from the Lakes District Museum archives. Rates Books

¹³ Otago Witness , Issue 1886, 13 January 1888, Page 12

- **1927** Transfer from Allan Stewart Birse to **Colin James MacNicol** of Skippers, Farmer and **Duncan Alfred MacNicol**
- **1930** Transfer to **Herbert Fletcher? Turner?** Of Frankton, Farmer
- 1930 1956 Transfer to Stanley Livingston Wilson
- 1957 Transfer to Peter Leslie Hansen
- 1967 Transfer to Russell Alan Henderson
- 1973 Transfer to Kanohi Farm Ltd
- 1977 Transfer to Edmond Revans Cook of Cromwell, Farmer
- **1984** Transfer to **Frances Mary Lange** of Invercargill, Speech Therapist.
- 1986 Transfer to Wakatipu Park Ltd. at Invercargill
- 1993 Transfer to Scotland Investments (1992) Ltd
- **1994** Transfer to **Jonty Ltd**
- 1998 New CoT Issued

The 20th century owners of Pt. Section 5, from the death of William Birse to the present day, appear to be either farmers (The MacNicols were farmers based in Skippers and are known today from the series of books written by Terri MacNicol about life in the remote Skippers area in the mid-20th century), or property speculators. 20th c. names associate this site firmly with the farming families of the Shotover/Lake Johnson area: the Birses, the Hansens and the Hendersons were all local families, who had farmed in the district from the 1860s onwards.

The Arrow Irrigation Scheme was constructed through this section sometime from the late 1920s, when the scheme was being lauded as early as 1926 for its potential to transform the district.¹⁴ The historical/material evidence will be discussed below under On Site Observations.

There is no indication from historical sources that any buildings, either dwellings or farm buildings, were built on the site until the late-20th century.

Section 120, Block I, Shotover Survey District

A detailed history of the ownership of Section 120 is problematic, as records (picture i, **Appendix C**) indicate that initially this area acted as a quarry reserve in the district. This was still the case as late as 1883, when Mr F. Evans, was permitted the right 'to use' section 120, so long as he undertook to destroy rabbits there; the right of

Jackie Gillies + Associates

¹⁴ Evening Post, Volume CXII, Issue 48, 25 August 1926, Page 8

ingress and egress 'for taking gravel and metal' was reserved.¹⁵ Mr. F. Evans may well be Frederick Evans, who died in Frankton in 1904. Evans was the manager of the Bullendale Mine up at Skippers who oversaw the installation of electricity there in the 1880s.¹⁶

Direct government ownership of this land continued up until **1991**, when the first Certificate of Tile was issued to Landcorp Management Services, a company incorporated as a state-owned enterprise in 1987 under the State-Owned Enterprises Act (1986).¹⁷

In **1998**, the land was subdivided into two lots, the bigger going on to become the site of the City Impact Church, the remainder being the smaller of the two sections under assessment here.

On Site Observations

The photographs taken during a visit to the site are outlined below. All of the site was walked and observed.

The photographs taken during the site visit are in **Appendix** E and marked on Figure 2 of **Appendix D**.

Pt Section 5 – Roadside boundaries and Flats

The majority of the site is taken up by the flat expanse of land to the north of SH 6 between the Cemetery and the 20th Century house. The northern boundary to this area is the Arrow Irrigation race.

Photograph 1: Shows the rear and eastern boundaries of the cemetery which

abut the property under assessment. Large trees shelter the eastern boundary. To the left of this picture can be seen the 20th century water race benched into the bottom toe of the hillside.

Photograph 2: This panoramic photograph taken facing south shows the broad

expanse of flat land at the base of the hill is surrounded on all

sides by mature trees or dense hedgerow.

The trees in the centre of this split picture shield the view of SH 6, which runs from left to right across the picture. The benching

http://www.legislation.govt.nz/act/public/1986/0124/latest/DLM97377.html?search=ts_act_state+owne_d_resel&sr=1 - Consulted 8th February, 2011.

¹⁵ Otago Daily Times, Issue 6799, 29 November 1883, Page 4

¹⁶ Otago Witness , Issue 1851, 30 March 1904, Page 61

¹⁷ State-Owned Enterprises Act 1986 -

of the Irrigation race into the toe of the hillside can again be see; this time to the right of the picture.

Photograph 3:

The house at the southeast corner of Pt Section 5 (at the Hansen Road junction) and its outbuildings are made of late-20th century material. There don't appear to be any historical or archaeological features associated with these buildings.

Pt Section 5 – The Arrow Irrigation Race and Hillside

The Arrow Irrigation race runs into this parcel of land at its northeastern boundary. It closely follows the 358m contour of the hillside to the north. (See the dashed orange line in fig. 2 of **Appendix D**). The line of the water race has been adopted as the line between the proposed Low Density Residential Zone and the Rural Zone above.

Photograph 4:

Looking approx. southwest, downhill towards the irrigation race, this is easily the clearest part of the hillside which mostly consists of scrub, hawthorn and evergreen shrubbery and trees.

Apart from an indication in this part of the hillside that some felling has taken place recently, there is no indication on the hillside above the water race of any modification, building or engineering haven taken place either recently or in the 19th century.

Photograph 5:

The majority of the hillside is covered in a tangle of bushes, shrubs and trees of various types. Visibility is consequently very poor indeed.

Photograph 6:

Part of the Arrow Irrigation race as it runs along the slope of the hillside. The race is still very much in use and ongoing maintenance is clear to see along much of this stretch. The black plastic lining to the race has been put in recently, going by the relatively unweathered appearance of the plastic, probably within the last 5 to 10 years.

Photograph 7:

For a short distance along the hillside the Arrow Irrigation race runs through a concrete culvert.

The water is channelled here into a ~1m wide culvert, running for about 50m along the hill. The culvert probably dates to the 1920s/30s, as there is no indication that the concrete has needed repair or patching up.

Section 120, Block I, Shotover Survey District (Lot 1, DP 26426)

The Land here is predominantly flat, in the shape of a small triangular section of land between the paper road separating it from Pt Section 5 to the west and Hansen Road to the east. The City Impact Church is to the north of this section, occupying the majority of the former Section 120.

Photograph 8:

Taken from the northwest corner of Lot 1, looking approximately southeast. The City Impact Church occupies the lot to the north; the grey car visible in the middle is parked on Hansen Road, which runs approx. north/south. The ground is mainly scrub and waste with no features. In all likelihood the ground was affected by the building of the City Impact Church, as it appears to have been levelled very recently.

Photograph 9:

Another view of the small Lot 1 part of the assessment area with Hansen Road running up to the north on the right-hand side of the photo and the mature hedgerow running up the side of the paper road to the left of the photograph. The Arrow Irrigation race doesn't encroach on this section, but can be seen passing behind the Impact Church to the rear of this photograph.

Discussion & Conclusion – The Archaeological Potential of the site

Historical and observational analysis of the land under assessment indicates that from the earliest times of settlement in the Frankton Flats area, this land has been under agricultural use, with no building or mining occurring in the 19th century. This agricultural use was augmented in the 1930s with the construction of the Arrow Irrigation water race.

The Arrow Irrigation water race reused a lot of existing races in the Shotover Basin. I have indicated a couple of these reused races in Figure 1 of Appendix D, which run between Tucker Beach and the north end of Lake Johnson. They are marked as subsidiary races of the Arrow water race on the original plans (Picture iv of **Appendix C**), but certainly date to the 19th century mining period. However, there don't appear to be any pre-1900 water races reused for the Arrow race down at the assessment area.

¹⁸ See Chas and Anne Recordon's April 2009 report to the NZHPT: *Lot 8 Hansen Road – Queenstown -* for and on behalf of John Edmonds & Associates.

Conclusion

These two parcels of land, Pt Section 5, Block XXI and Lot 1, DP 26426, have been owned or utilised since at least the late-1860s. However, there is no historical evidence to suggest that the land was used for anything but farming purposes, probably as land for grazing. The historical evidence also does not give any evidence of building on the site before the late 20th century. The visit to the site confirmed this, with no 19th century features observed either on the flats or on the hillside above the water race. The building at the eastern corner of Pt Section 5 is of late-20th century date. Any physical evidence on Lot 1, DP 26426, has been wiped out in recent years as the ground appears to have been levelled, probably at the same time that the City Impact Church was built.

Development on the site occurred in about 1930 with the construction of the Arrow Irrigation water race; the race was constructed into the toe of the hillside, a small part of its length being a concrete culvert. Physical evidence suggests that the water race is being continuously repaired, with plastic lining having been fitted to part of its length within the past 5 to 10 years. Although the Arrow Race is known to have reused some sections of 19th century water races, there is no evidence that this was the case anywhere in Pt Section 5.

The most visible 19th century features in the area belong to the adjacent Cemetery wall and gateway. Whilst these walls are not part of the land area under assessment they nevertheless may be affected by any future development. It is encouraging that proposed development leaves a generous margin along the southwest (cemetery) boundary.

In terms of the impact of these conclusions on HPA issues, it is my opinion that little or no archaeologically significant material is present on this land.

References

- Bruce Herald, Volume VIII, Issue 759, 10 December 1875
- Evening Post, Volume CXII, Issue 48, 25 August 1926
- Griffiths, G. J. (1971) King Wakatip, John McIndoe, Dunedin
- Otago Daily Times , Issue 6799, 29 November 1883
- Otago Witness, Issue 1620, 9 December 1882
- Otago Witness, Issue 1886, 13 January 1888
- Otago Witness, Issue 2057, 27 July 1893
- Otago Witness, Issue 1851, 30 March 1904
- Skidmore, R. A. (2010) Frankton Mixed Use Special Zone Urban Design Assessment, Urban Design Itd.
- Southland Times, 26th March, 2005

And

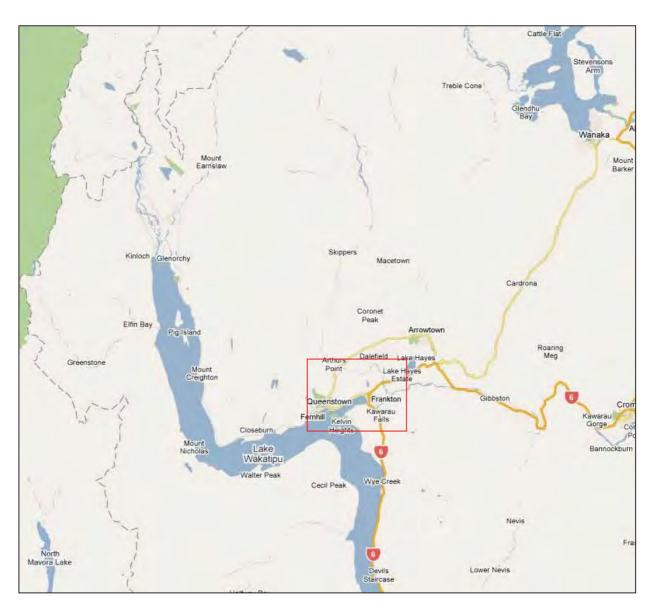
State-Owned Enterprises Act 1986 - http://www.legislation.govt.nz/act/public/1986/0124/latest/DLM97377.html?search=ts act state+owned resel&sr=1

Chas and Anne Recordon's April 2009 report to the NZHPT: *Lot 8 Hansen Road – Queenstown -* for and on behalf of John Edmonds & Associates.

Information from the Lakes District Museum archives. Rates Books and Arrow Irrigation Scheme information

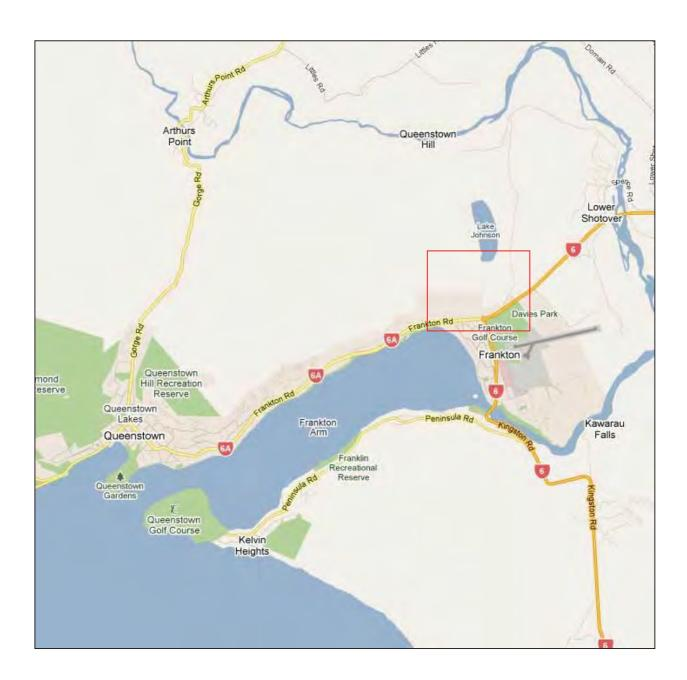
Archives New Zealand for access to copies of the original Arrow Irrigation Scheme plans.

Appendix A Location Maps



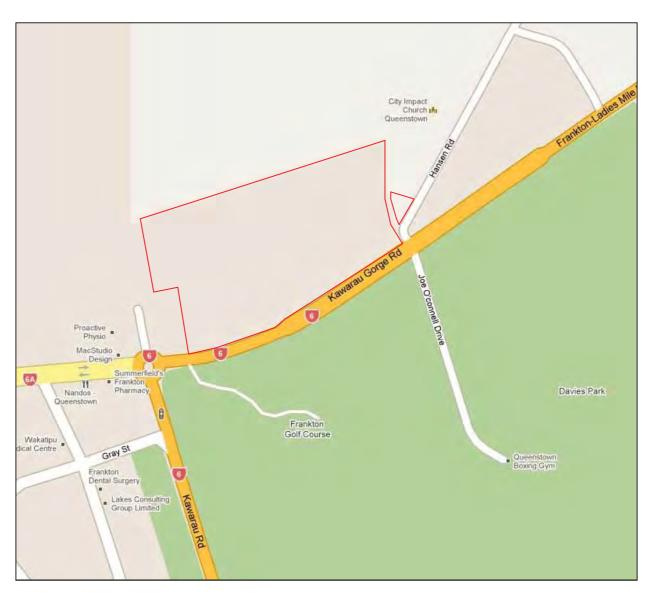
a. The Queenstown Lakes District. Frankton is to the northeast of Queenstown, at the end of the Frankton Arm of Lake Wakatipu.

Google Maps (2011)



b. The area of interest to this report, to the north of SH 6 and to the south of Lake Johnson.

Google Maps (2011)



c. The legal boundaries of the land under assessment have been marked here in red Google Maps (2011)

Appendix B Legal Descriptions

1. Current Title: OT18B/922. (1998)

2. Subdivision Plan: DP 26426 (1997)

3. Gazette Notice: 885723 (Easement for Arrow Irrigation Co.) (1995)

4. Cancelled Section 5 Title: OT21/176 (1875)



COMPUTER FREEHOLD REGISTER UNDER LAND TRANSFER ACT 1952

R.W. Muir Registrar-General of Land

Search Copy

Identifier OT18B/922
Land Registration District Otago

Date Issued 05 March 1998

Prior References

OT13D/246 OT21/176

Estate Fee Simple

Area 3.4022 hectares more or less

Legal Description Lot 1 Deposited Plan 26426 and Part

Section 5 Block XXI Shotover Survey

District

Proprietors

Shotover Property Investments Limited

Interests

Subject to Sections 241(2) & 242(1) and (2) Resource Management Act 1991 (affects DP 26426)

Lot 1 DP 26426 is subject to Part IV A Conservation Act 1987

Lot 1 DP 26426 is subject to Section 3 Petroleum Act 1937

Lot 1 DP 26426 is subject to Section 8 Atomic Energy Act 1945

Lot 1 DP 26426 is subject to Section 3 Geothermal Energy Act 1953

Lot 1 DP 26426 is subject to Section 6 Mining Act 1971

Lot 1 DP 26426 is subject to Section 8 Mining Act 1971

Lot 1 DP 26426 is subject to Section 5 Coal Mines Act 1979

Lot 1 DP 26426 is subject to Section 261 Coal Mines Act 1979

416858 Gazette Notice declaring State Highway No. 6 a limited access road - 21.1.1974 at 9.14 am

Fencing Covenant in Transfer 866485.1 - 4.10.1994 at 10.15 am (affects Lot 1 DP 26426)

885723 Transfer creating the following easements in gross - 30.6.1995 at 12.13 pm

Type Servient Tenement Easement Area Grantee Statutory Restriction

Convey water Part Section 5 Block D C Transfer Arrow Irrigation

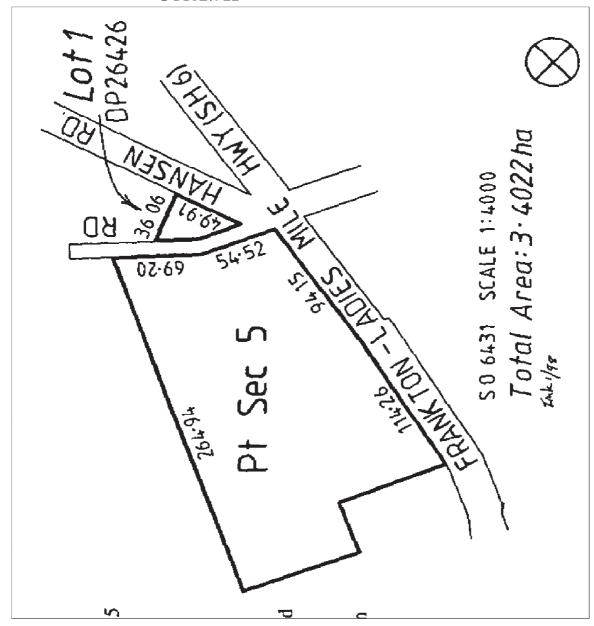
XXI SHOTOVER 885723 Company Limited

Survey District - herein

6971563.2 Mortgage to Southland Building Society - 2.8.2006 at 9:00 am

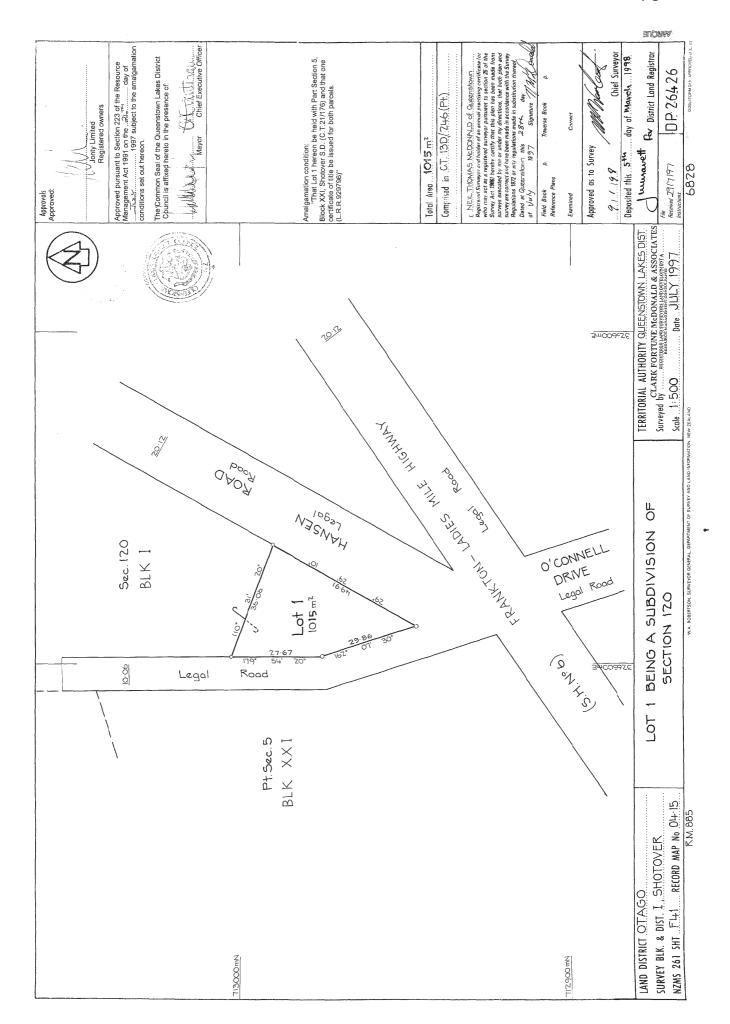
8477320.1 Mortgage to South Canterbury Finance Limited - 7.7.2010 at 2:21 pm

8546665.1 Variation of Mortgage 6971563.2 - 21.7.2010 at 9:46 am



S





Certificate of Non-Revocation of Power of Attorney 885723

, STEWART FRANCIS MAHON		
f Queenstown	in New Zealand, Company Director	r
ereby certify:		
. That by deed dated 9 June 199	4, JONTY LIMITED	
A at Auckland	in New Zealand.	
ppointed me lasattorney on the terms	and subject to the conditions set out in the said deed, whi	ch was deposited in the
and Registry Office at Dunedi	n.	
s Number 888373		
. That at the date hereof I have not re	eceived any notice or information of the revocation of the	nat appointment by the
leath of the said JONTY LIMITED)	
or otherwise.		
	•	
	.,	
ligned at Queenstown	this 28th day of JULY	19 95
		:
		•
·	X B-g. runk.	<u> </u>

<u>IN THE MATTER</u> of Section 4 of the Irrigation Schemes Act 1990

AND

IN THE MATTER of Arrow Irrigation Company Limited

INSTRUMENT OF TRANSFER OF EASEMENTS IN GROSS FOR IRRIGATION WORKS

1.0 RECITALS

- 1.1 The Arrow Irrigation Company, a duly incorporated company having its registered office at Winton (called "the Irrigation Company") has purchased the Irrigation Scheme pursuant to a Sale and Purchase Agreement between Malcolm Henry Robins, Grant William Stalker and Roger Francis Monk as agents for the Irrigation Company then yet to be incorporated and David Francis Caygill and Colin James Moyle on behalf of the Crown, dated 6th November 1989 and subsequently adopted by the Irrigation Company as the purchaser. The Irrigation Scheme (called "the Irrigation Scheme") is defined by notices in the New Zealand Gazette Order in Council dated 8th March 1926 Page 655.
- 1.2 The Minister of Agriculture (called "the Minister") had the right immediately before the date of the sale of the Irrigation Scheme to the Irrigation Company, pursuant to Section 223 of the Public Works Act
 1981 or the corresponding provisions of any former enactment relating to irrigation, to enter, use, occupy, carry out work on, store water on, or convey water over the owners' land and in the manner, detailed in this instrument, for the purposes of the Irrigation Scheme.
- 1.3 Section 4 of the Irrigation Schemes Act 1990 provides the statutory mechanism to transfer from the owners of the land to the Irrigation Company, the same easement rights as the Crown previously had over the owners' land, and the owners and the Irrigation Company have agreed to the transfer of these easement rights to the Irrigation Company.

2.0 GRANT OF EASEMENT

2.1 The owners of land detailed below respectively <u>TRANSFER AND GRANT</u> to the Irrigation Company as an easement in gross forever pursuant to Section 4 of the Irrigation Schemes Act 1990 the right to convey water as detailed below over the owners' land described below.

<u>OWNERS</u>	DESCRIPTION OF OWNERS' LAND	EASEMENT
Jonty Limited	Part Section 5 Block XXI Shotover	Right to Convey
	District containing 3.3007ha and	Water marked "DC"
	described in Certificate of Title 21/176	on attached
	(Otago Land Registry)	easement plan

Estate - Fee Simple
Subject to: Mortgage 872278/2

Which rights to convey water shall have attached to them the following rights, powers and obligations.

- 2.2 The Irrigation Company together with any person (as defined in Section 4 of the Acts Interpretation Act 1924) acting with the authority, or on the instructions, of the Irrigation Company and together with all tools, implements, machinery, vehicles, equipment and materials of whatsoever nature shall have the uninterrupted and unrestricted rights:
 - (a) To convey water unimpeded along the stipulated course on the landowners land on the plans <u>attached</u> and for this purpose to have the right to use, occupy and carry out and construct such works as the irrigation company considers necessary of desirable on the owners land along the stipulated course.
 - (b) To monitor and control its waterflows and the water source flows and to carry out viewing, surveillance and monitoring of its water supply works on the land.
 - (c) To enter the owners land and to have access across the owners land by the most practicable route.
 - (d) To generally do anything necessary or convenient for the full exercise of the rights under this instrument and to give full effect to the purposes of this instrument.
- 2.3 In exercising its rights and powers under this instrument, the Irrigation Company shall cause as little disruption and disturbance to the occupation and enjoyment by the owner of his land, as is reasonably possible and shall cause as little damage to the owners' land is as reasonably possible.

2.4 The owner shall not do anything which will prevent or interfere with the free passage of water along the stipulated course or prevent or interfere with the full use by the Irrigation Company of its rights created by the instrument.

1995

28 th DATED this day of JUNE SIGNED by the ARROW IRRIGATION) COMPANY LIMITED by the affixing of its common scal in the presence of: Director Secretary

SIGNED by JONTY LIMITED as TheLandowner by the affixing of its common Common seal in the presence of:

SIGNED by JONTY LIMITED by its Attorney STEWART FRANCIS MAHON in the presence of:

100 Goldand Gwenetown

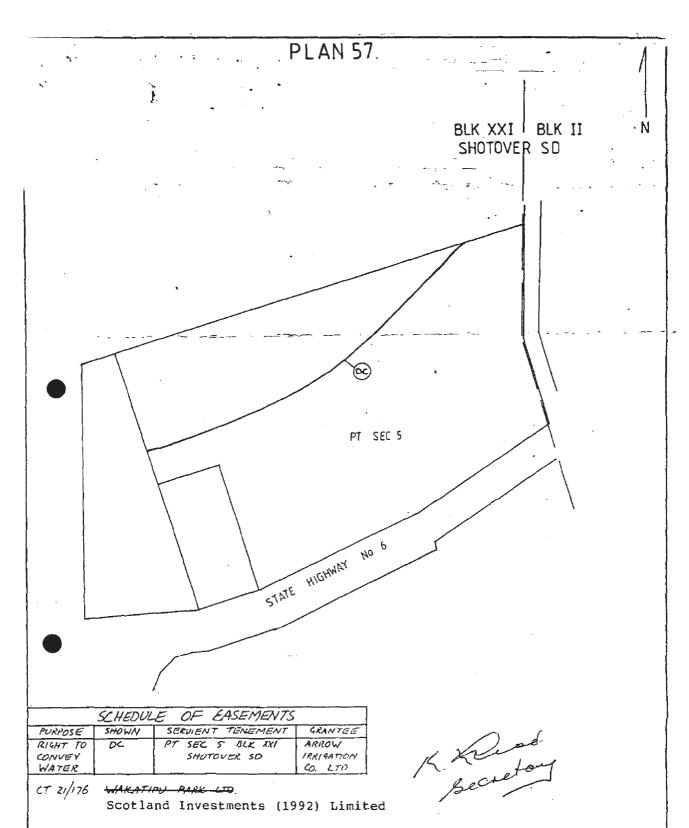


DIAGRAM OF IRRIGATION RIGHT PREPARED PURSUANT TO THE IRRIGATION SCHEMES ACT 1990.

Arrow Irrigation Co. Ltd.

Prepared By: Clark Fortune McDonald & Assoc's
9 Shotover Street Queenstown

Scale: 1: 2000 APPROX Date: Aug/99/ No: 57

INSTRUMENT OF TRANSFER OF EASEMENTS IN GROSS FOR IRRIGATION WORKS

Correct for the purposes of the Land Transfer

Act

Solicitor for the Tansferee

Particulars entered in the Register on the clate and at the time recorded below S NR 1

8

CHECKETTS McKAY LAWYERS WANAKA CENTRAL OTAGO

ARROW

Tol. 21 Folio. 11/0

image Quality due to Condition

Thomas Morrison of Granten in the Francisc of Chage and Colony of the bealand Heller is now sight of an Estate in fer simple subject invadices to such encountrances tand and under the server intified by Mericant under willen to indesed him in mat fines of land situated in the Historial of Mederer in the said Previous containing by adminiment eightel noise and beruhy five (25) feler time were or ten ling part of notion numbered for 151 blech hourty our (XXI) in the roup of the said holid bounded towards the Name west by brewn lands on thewand these mended and sweethers (1314) tintes browneds the East by a Board line there bounded and joing from (354) links and two hundred and sevenly one (24) links bowards the light East by a Road line four hundred and rich right (ske with and fac hundred and sich fight (611) tinhes rate by bandery House her hundred (200) tinhes and toward the Gentle West by Courtery Meseric agreement these hundred and eightly six (311) tuelis also by other part of said sestion from hundred and twenty seven (424) tinto as the same is definited on the plane drawn at the foot line of with all the rights and approximances therete belonging which said fine of land is find of the leading the bounds within all the fine of the said of the bounds within a the property of the said Citied deposited in the office of the Commission of Conver Lands at Constant originally granted the twenty fifth day of August 1614 and the hand of Vic Edwing to the said Thomas Microsine

Trusting school & have because refined my name and affined my sear this heady ighthe day of angust in theremon light hundred and secontly frie

Signed in the farmer of A16 11 71 6

the 25th day of august 15%

Bleck XXI Shetever District C . 35

Kishiel Land Highlan of the Wishind of Unique

Francis No 2146 Thomas Morrison to Sames King would at 2 volvek 11th Coleber 1545

To . E. M. . . Medigare ore 285 dames king to deplace hunter

Querana of Medigare Nº 395 produced Po September 184 at perches

Courses A 1634 Sames heary to William berse freedwell

EQUIVALENT METRIC AREA IS 3:300

21/178 Spellen Nove Birse and Some Spery come by of the Dill of Witiam Sperith Birse and observed Birse some of September 18 is some of September. Mos are hereby registered as proprietors of about mentioned land Parkenlars caked to april 1905 .1 10.00 Iransmission I rich to John Gray as summi 323081 Transfer to Intend 4" Voloter 1922 of 11. " Succession with I meeting to limited]" Iransfer of 44745 John Gray to Allian Alware 1-31 fm ys. Bush of Frankton Farmer produced 4th 62 1968 . Ordober 1928 at 11 of account Henderson & Frankton bompan Director and June Mangaret Surger Section Steam & Branch Branch & Branch Bonne Company & Colonia on Discovering De Colonia on Discovering De Colonia on Discovering Description of the Colonia of the Mortgage 64212 Allan Slewart Berse to The Bouthland Building and Investment Josely and Band Defent woodward 20th Mary 500 15 ac. THIS REPRODUCTION (ON A REDUCED SCALE) CERTIFIED TO BE A TRUE COPY OF THE ORIGINAL REGISTER FOR THE PURPOSES OF SECTION 215A LAND TRANSFER ACT 1952. Trainfil . Tyerex Ullain Atenset Worse to both fames, Jacmerl of The places Turner and Turner a Hond of accient of if exclusive tarm 410745 Transfer to Kanohi Farm Limited -20.9.1973 at 10.43 am wool to Herbert Fletcher A.I.R. DISCHARGED at 10.2000 . 410746 Tortgagents rson Lloyd No Kill Smarter Langer And State Higher Nominee: 10.45 a Transfer 17151100 Tentus Fletcher Timet to to the willen of immedia Tempora and Erabet Kingar 416858 Gazette Notice declaring No. 6 State Highway (Blenheim to Invercargill) fronting the Whortgage to 166,991 Starley Liverant William Fand Iselel Karel Wilson to Jean Isabelle & Shiland John Mc Phillips has blysleth cores, and Kathleen Very Townstein in Received within land to be a limited access road. Produced 21st January, 1974, at 9.14 a mg share produced & Actober asset wiser Jumsber 204258 Starley bringston Wilson and 487456 Transfer to Esmond Revans Cook Isabel Hazel Wilson to Peler seelie Hansen of of Cromwell, Farmer, Douglas Earl Reid Omakan farm hand and has Many Hensen his of Oamaru, Chartered Accountant and Wife finoduced 11th July 1957 at 1117 and John Maxwell Stirling Douglas of Camaru, Farmer - 7.11.1977 at 1.47 pm Mortgage 170645 Peter dettitalhamen an A.L. 516217 Mortgage to Australia and New Zealand Banking Group Limited - 17.5.1979 at 2.27 pm Many Hansen to Glago Christal 554492 Variation of Mortgage 410746 -Mostgage 170666 Peler Leslie Haman 20.5.1981 at 2.15 pm Lois many Hansen to Stanley Lingsto Wilson and Leabel Hazel Wilson produced 11th July 1957 at 11-230c

9290A

611124/2 Transfer to Frances Mary Lange of Invercargill Speech Therapist - 8.3.1984 at 12.25 pm

611124/3 Morte age to Solth and Sav 8.3.1984 at 12.25 property

A.L.R. 611124/4 Mortgage to Southland Savings Bank - 8.3.1984 at 12.25 pt

LSP 24/1/86

A.L.R.

655919/1 Transfer to Wakatipu Park Limited at Invercargill - 9/5.1986 at 10.25 am,

DISCHARGED

D.L.R.
655919/2 Mortgage & AM 998hk of New Zealand

- 9.5.1986 at 10.25 am and

706209 caveat by Colin Harold Leo Leuschke and Christophel Wfflegor McDonald entered

716144/ DISCHARGE OF MONIGORE And Christopker DALLES

Harold Leo Leuschke

A.L.R re 716144/2

781565/1 Transfer of Mortgage 716144/2 to Colin Harold Leo Leuschke and Christopher McGregor McDonald as tenants in common in equal shares ~ 19.6.1991 at 9.45am

781565 Discrigage of his share Christopher McGnegor McDonald in Mortgage 716144/2 to bounded in chain Trust -19.6.1901

793624 Transfer of Mortgage 781565/2 to Bank of New Zealand - 29.11.1991 at

10.14am

MA.L.R.

819681 Cawat by JAAn Lives Lane entered
4.12.1992 at 11.24

822102/3 Transfer to Scotland Investments (1992) Limited - 25.1.1993 at 9.52 am (caveator under Caveat 819681 consenting)

A.L.R.

854392 Transfer of a 1/2 share to Monad Leisuretime Limited - 29.4.1994 at 10.32am

872278/1 Transfer to Jonty Limited - 15.12.1994 at 9.38am

Jumanett

A.L.R.

872278/2 Mortgage to The National Bank of New Zealand Limited - 15.12.1994 at 9.38am

Jumarett A.L.R.

885723 Transfer being a grant of a right (in gross) to convey water over part of the within land marked 'D C' on the diagram annexed thereto together with incidental rights in favour of Arrow Irrigation Company Limited -

944384 CAVEAT BY DIANE HOLDINGS

LIMITED (LIMITED EFFECT)

4.3.1998 at 2.37

Afflannery for DLR

Over

21/176

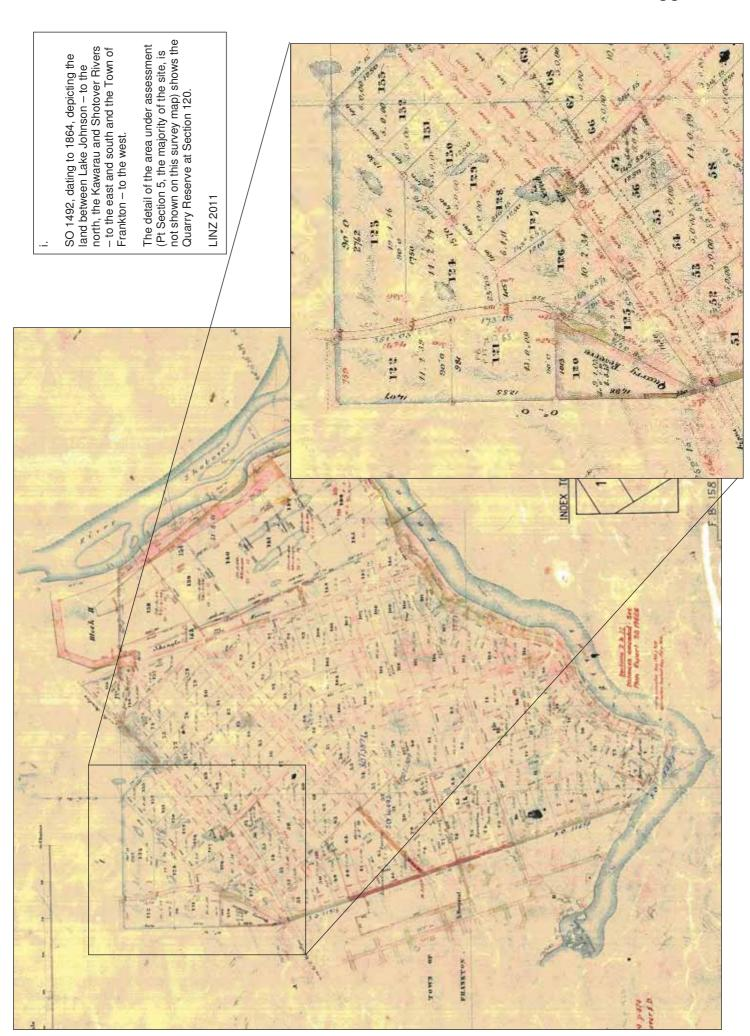
944451.2 CT 18B/922 issued - 5.3.1998 at 11.26

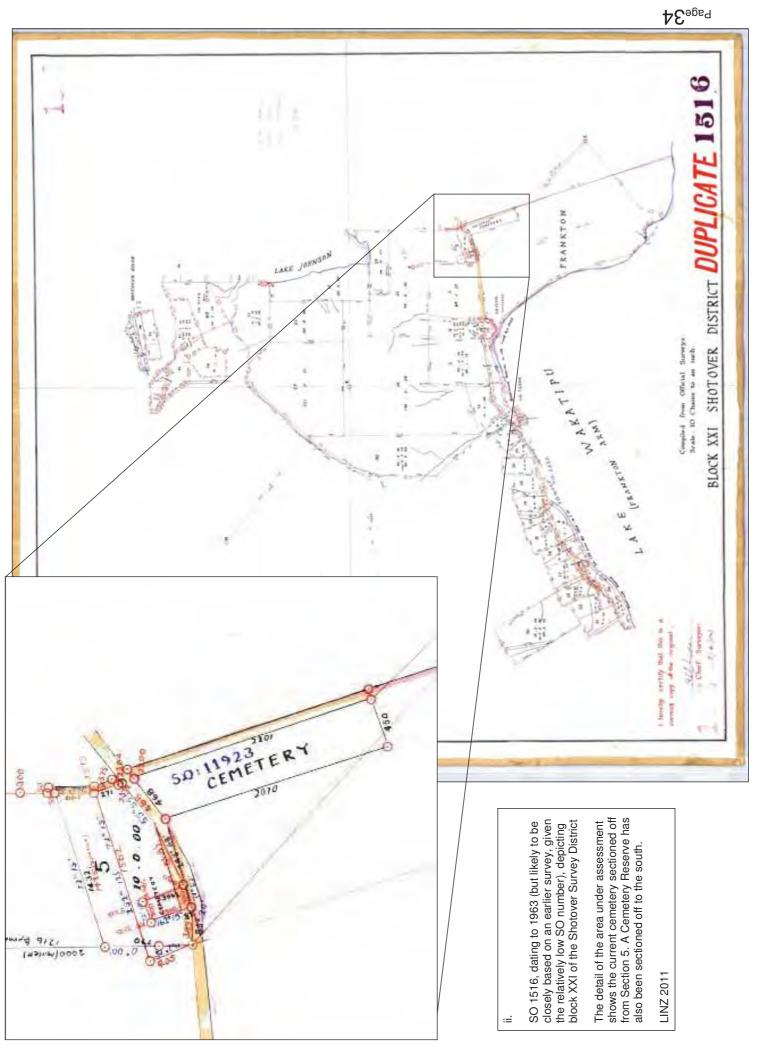
For DLR


CANCELLED DUPLICATE DESTROYED

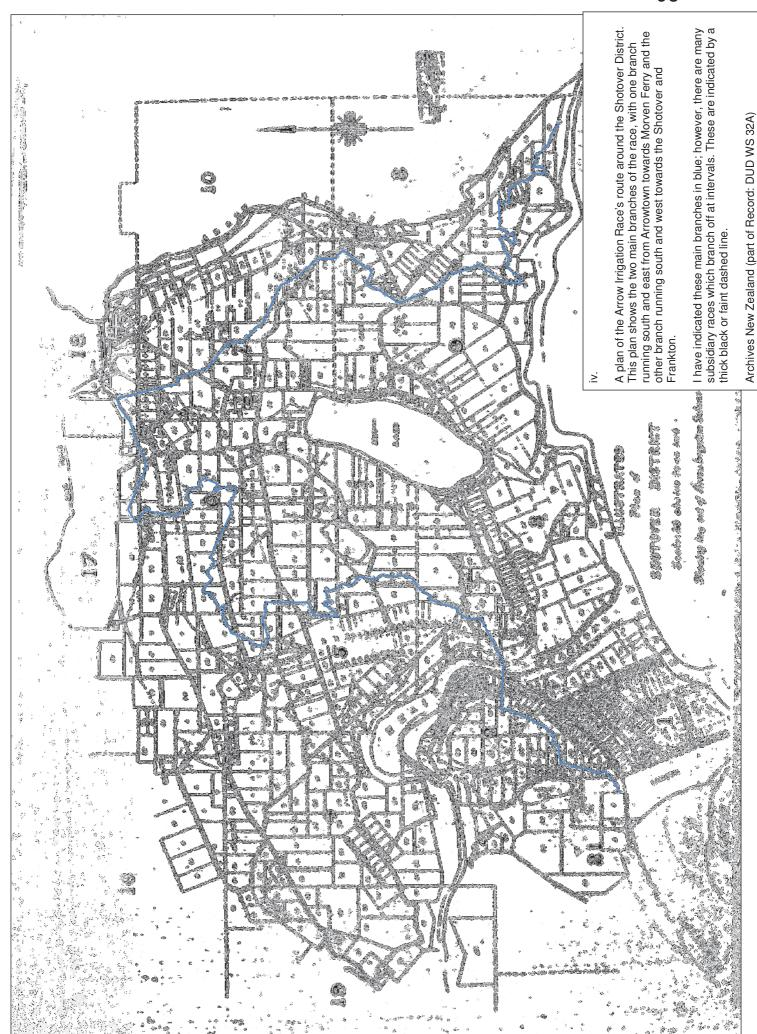


Appendix C
Historical Photographs, Maps, Surveys and Drawings



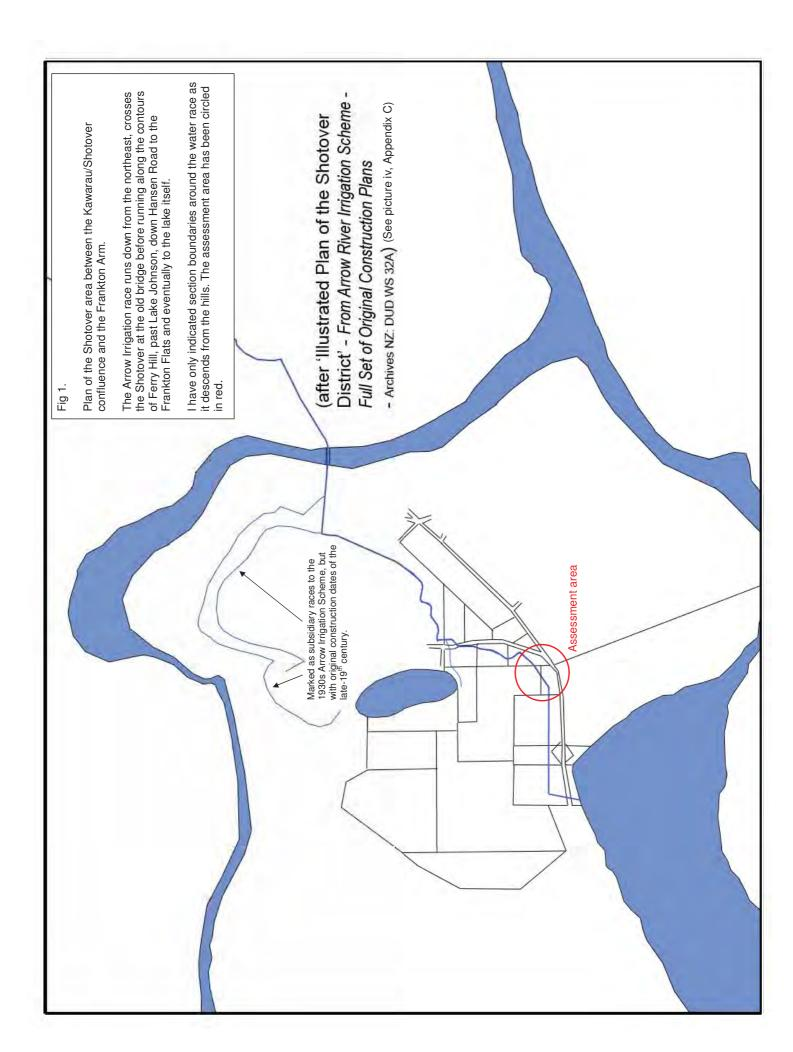









Appendix D
Archaeological Interpretation and Topographical Layout




Appendix E
Site Visit Photographs



Photograph 1:

Taken from the north of the Frankton Cemetery walls, looking east-by-southeast. The wall of the cemetery rounds around all four sides of the graveyard with a screen of mature trees to the east. The Arrow Irrigation water race is benched into the base of the hillside, can be seen to the left of this picture.









Taken with the centre of the photograph pointing approximately southeast, the broad expanse of flat land at the base of the hill is surrounded on all sides by mature trees or dense hedgerow.

The trees in the centre of this split picture shield the view of SH 6, which runs from left to right across the picture.






The house at the southeast corner of Pt Section 5 (at the Hansen Road junction) and its outbuildings are made of late-20th century material. There don't appear to be any historical or archaeological features associated with these buildings



Photograph 4:

Looking approx. southwest, downhill towards the irrigation race, this is easily the clearest part of the hillside which mostly consists of scrub, hawthorn and evergreen shrubbery and trees.

Apart from an indication in this part of the hillside that some felling has taken place recently, there is no indication on the hillside above the water race of any modification, building or engineering haven taken place either recently or in the 19th century.



The majority of the hillside is covered in a tangle of bushes, shrubs and trees of various types. Visibility is consequently very poor indeed.



Part of the Arrow Irrigation race as it runs along the slope of the hillside. The race is still very much in use and ongoing maintenance is clear to see along much of this stretch. The black plastic lining to the race has been put in recently, going by the relatively unweathered appearance of the plastic, probably within the last 5 to 10 years.




The culvert probably dates to the 19020s/30s, as there is no indication that the concrete has needed repair or patching up.

The water is channelled here into a ~1m wide culvert, running for about 50m along the hill.


For a short distance along the hillside the Arrow Irrigation race runs through a concrete culvert.

Photograph 7:



Photograph 8:

Taken from the northwest corner of Lot 1, looking approximately southeast. The City Impact Church occupies the lot to the north; the grey car visible in the middle is parked on Hansen Road, which runs approx. north/south. The ground is mainly scrub and waste with no features. In all likelihood the ground was greatly affected by the building of the City Impact Church, as it appears to have been levelled very recently.



Another view of the small Lot 1 part of the assessment area with Hansen Road running up to the north on the right-hand side of the photo and the mature hedgerow running up the side of the paper road to the left of the photograph. The Arrow Irrigation race doesn't encroach on this section, but can be seen passing behind the Impact Church to the rear of this photograph.

Appendix F NZAA Documents, nearby recorded archaeological sites



Site Record Form

NZAA SITE NUMBER: F41/442

SITE TYPE: Artefact find

SITE NAME(s):

DATE RECORDED:

SITE COORDINATES (NZTM) Easting: 1264320

Northing:

5007025

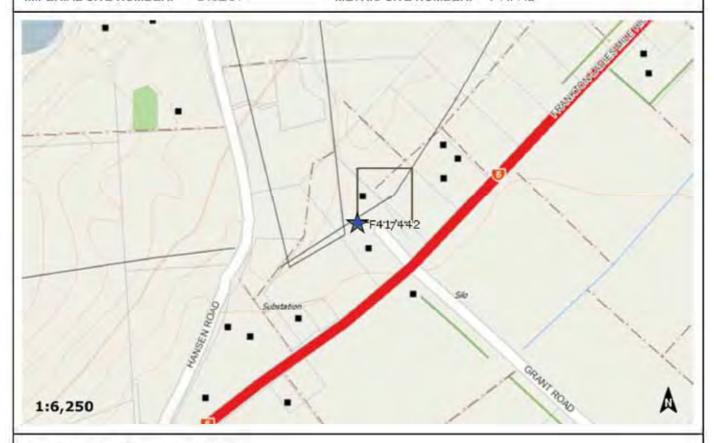
Source: CINZAS

IMPERIAL SITE NUMBER:

S132/84

METRIC SITE NUMBER:

F41/442



Finding aids to the location of the site

Residential section 128, on north side of SH6.

Brief description

Findsoot for adze and fragments of "moa bone",

Ballican System of the Manual L

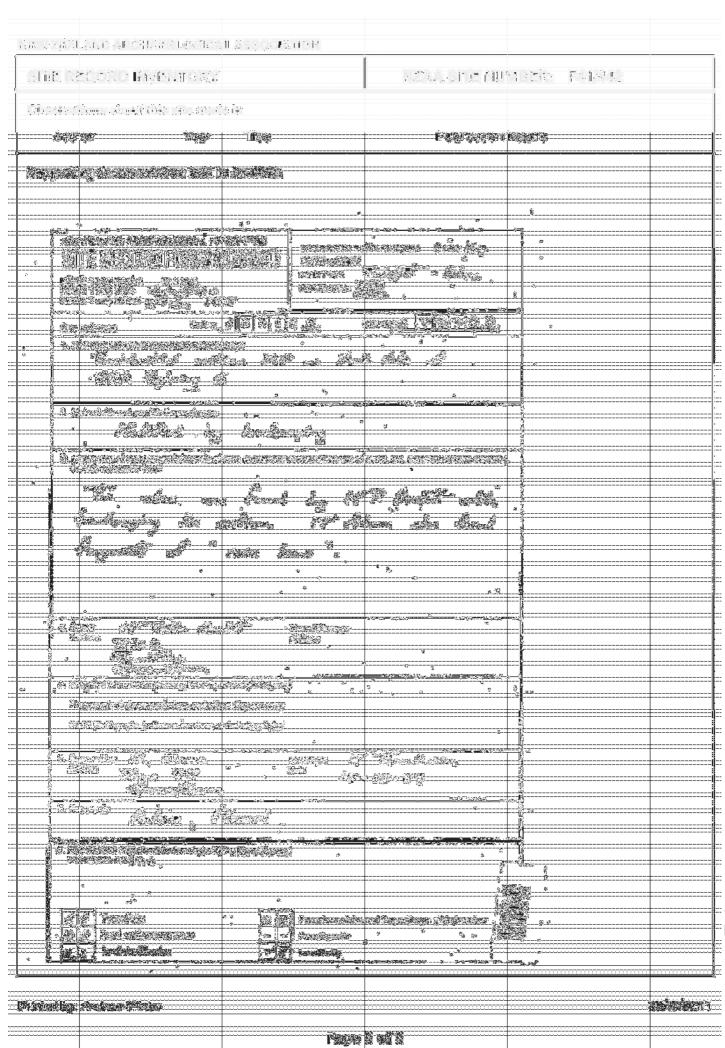
Persola instruction

ĸĸĸĸĸĸĸĸĸĸĸĸĸĸĸĸĸĸĸĸĸĸĸĸĸĸĸĸĸĸĸĸĸĸĸĸĸĸ	
SITE RECORD BUSIONS Bulgarayan:	nžalojne imuniceto (pinota)
West of Colors 2	

Ford English

Print of the contract of the op-

age **53**



Page 5^{4}