Before the Hearings Panel

Under	the Resource Management Act 1991
In the matter of	a variation to Chapter 21 Rural Zone of the Proposed Queenstown Lakes District Plan, to introduce Priority Area Landscape Schedules 21.22 and 21.23

Memorandum of counsel on behalf of Hansen Family Partnership (Submitter #142)

31 October 2023

Submitter's solicitors: Maree Baker-Galloway | Laura McLaughlan Anderson Lloyd Level 2, 13 Camp Street, Queenstown 9300 PO Box 201, Queenstown 9348

p + 64 3 450 0700 maree.baker-galloway@al.nz | laura.mclaughlan@al.nz anderson lloyd.

May it please the Panel

- 1 This memorandum of counsel is filed on behalf of Hansen Family Partnership (Submitter #142) (**Submitter**) in response to the oral request of the Panel dated 24 October 2023 requesting the Submitter provide copies of the Records of Title for its land at Hansen Road.
- 2 Council's Landscape Priority Area map appears to have been updated to show the correct number of allotments at Hansen Road. The following Records of Title are **attached** confirming the Submitter has an interest in 20 allotments within the Priority Area held across five Records of Title:
 - (a) Appendix 1 is a copy of Record of Title OT44/191, along with a GRIP map identifying the legal descriptions of the relevant allotments;
 - (b) Appendix 2 is a copy of Record of Title 898363, along with a GRIP map identifying the legal description of the relevant allotment;
 - Appendix 3 is a copy of Record of Title 860234, along with a GRIP map identifying the legal description of the relevant allotment;
 - (d) Appendix 4 is a copy of Record of Title 921157, along with a GRIP map identifying the legal descriptions of the relevant allotments;
 - (e) Appendix 5 is a copy of Record of Title 1076, along with a GRIP map identifying the legal description of the relevant allotment;
 - (f) Appendix 6 is a copy of Appendix 3 to the Submitters submission, showing the active and built building platforms and existing development at and around the Submitter's land within the ONF.

Dated this 31st day of October 2023

Marce Ban - Gallowy

Maree Baker-Galloway/Laura McLaughlan Counsel for Hansen Family Partnership

Appendix 1 - a copy of Record of Title OT44/191, along with a GRIP map identifying the legal descriptions of the relevant allotments



Search Copy



R.W. Muir Registrar-General of Land

Identifier	OT44/191
Land Registration District	Otago
Date Issued	21 April 1879

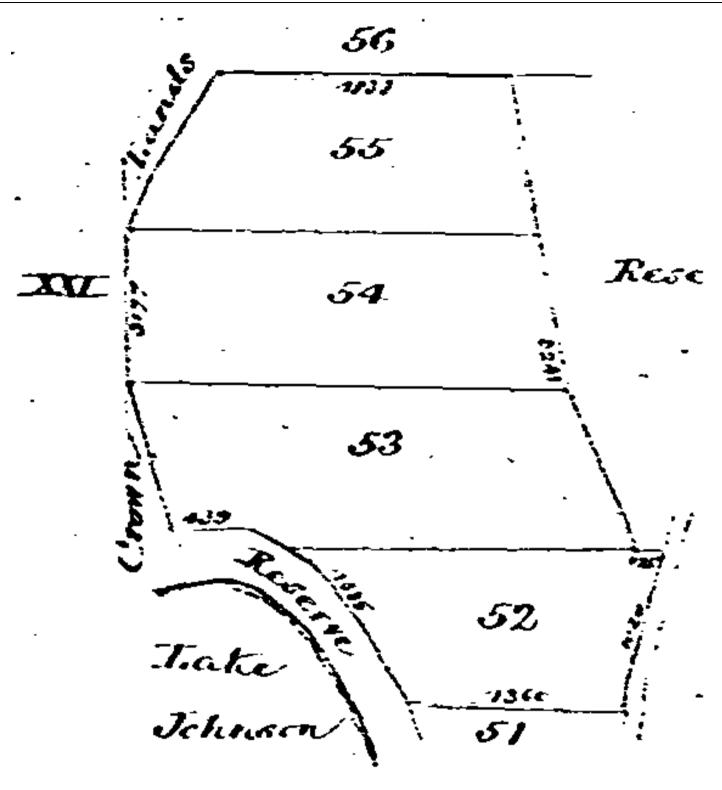
Prior References OT39/190

Estate	Fee Simple	
Area	39.4998 hectares more or less	
Legal Description	Section 52-55 Block II Shotover Survey	
	District	
Registered Owners		
Lynley Grace Hansen and Walter John Rutherford as to a 1/4 share		
Lynley Grace Hansen, Walter John Rutherford and Tarbert Trustees (2022) Limited as to a 1/4 share		
Lynley Grace Hansen, Walter John Rutherford and Tarbert Trustees (2022) Limited as to a 1/4 share		

Lynley Grace Hansen, Walter John Rutherford and Tarbert Trustees (2022) Limited as to a 1/4 share

Interests

Land Covenant in Covenant Instrument 11417590.12 - 10.5.2022 at 9:27 am Land Covenant in Covenant Instrument 11717383.8 - 23.6.2022 at 4:09 pm



	Section 55 Block II Shotover SD	
	Section 54 Block II Shotover SD	
	Section 53 Block II Shotover SD	
Man Prenared	Section 52 Blo	ck II Shotover SD
Map Prepared	А N ОТ44/191	DISCLAIMER: This map/plan is illustrative only and all information should be independently verified on site before taking any action. Whilst due care has been taken, Grip gives no warranty as to the accuracy and plan completeness of any information on this map/plan and accepts no liability for any error, omission or use of the information. SOURCES: Property: LINZ CC BY 4.0 Copyright © Grip Limited
1:6000 @ A4	25 October 2023	GRIP

Appendix 2 - a copy of Record of Title 898363, along with a GRIP map identifying the legal description of the relevant allotment



Search Copy





Identifier898363Land Registration DistrictOtagoDate Issued23 June 2022

Prior References 860236

Estate	Fee Simple	
Area	14.4674 hectares more or less	
Legal Description	Lot 5 Deposited Plan 538521	
Registered Owners		
Lynley Grace Hansen and Walter John Rutherford as to a 1/4 share		
Lynley Grace Hansen, Walter John Rutherford and Tarbert Trustees (2022) Limited as to a 1/4 share		
Lynley Grace Hansen, Walter John Rutherford and Tarbert Trustees (2022) Limited as to a 1/4 share		
Lynley Grace Hanser	n, Walter John Rutherford and Tarbert Trustees (2022) Limited as to a 1/4 share	

Interests

383282 Compensation Certificate pursuant to Section 17 Public Works Act 1948 - 17.3.1972 at 1.41 pm (affects part formerly Section 124 Block I Shotover Survey District in RT OT13A/897)

Subject to a right of way over part marked A and B and a right to convey water over part marked A, C, K and H all on DP 538521 created by Easement Instrument 11417590.6 - 10.5.2022 at 9:27 am

The easements created by Easement Instrument 11417590.6 are subject to Section 243 (a) Resource Management Act 1991

Subject to a right (in gross) to convey telecommunications over part marked H on DP 538521 in favour of Chorus New Zealand Limited created by Easement Instrument 11417590.7 - 10.5.2022 at 9:27 am

The easements created by Easement Instrument 11417590.7 are subject to Section 243 (a) Resource Management Act 1991

Subject to a right (in gross) to convey electricity over part marked A, C, D, K, H and L and to transform electicity over part marked D all on DP 538521 in favour of Aurora Energy Limited created by Easement Instrument 11417590.8 - 10.5.2022 at 9:27 am

The easements created by Easement Instrument 11417590.8 are subject to Section 243 (a) Resource Management Act 1991

Subject to a right (in gross) of way (pedestrian and cycle way) over part marked E, R, Q, P, O and N on DP 538521 in favour of Queenstown Lakes District Council created by Easement Instrument 11417590.9 - 10.5.2022 at 9:27 am

The easements created by Easement Instrument 11417590.9 are subject to Section 243 (a) Resource Management Act 1991

Subject to a right (in gross) to convey water over part marked E, T, Q, U, O, S, L and F on DP 538521 in favour of Arrow Irrigation Company Limited created by Easement Instrument 11417590.10 - 10.5.2022 at 9:27 am

The easements created by Easement Instrument 11417590.10 are subject to Section 243 (a) Resource Management Act 1991

Land Covenant in Covenant Instrument 11417590.11 - 10.5.2022 at 9:27 am

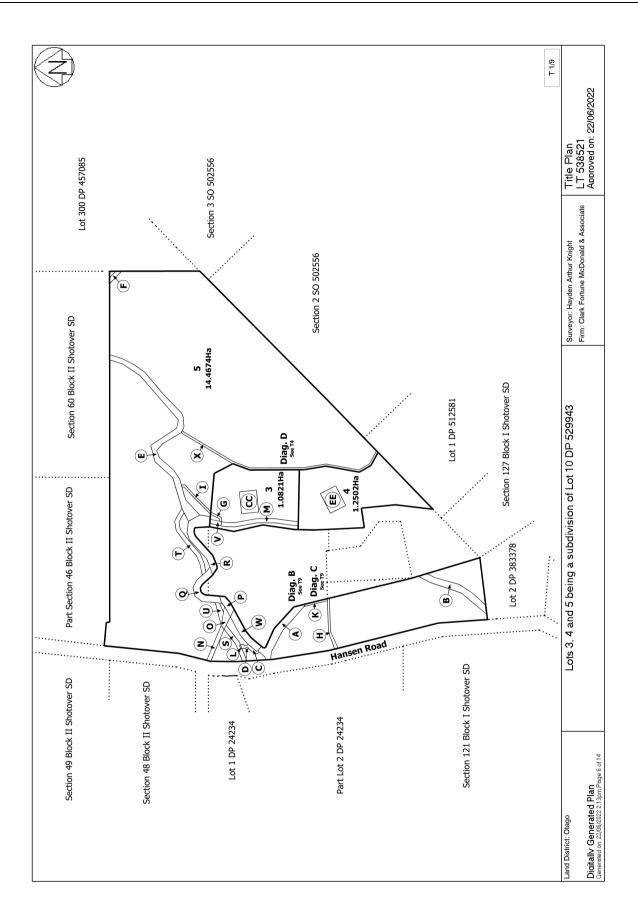
Land Covenant in Covenant Instrument 11417590.12 - 10.5.2022 at 9:27 am

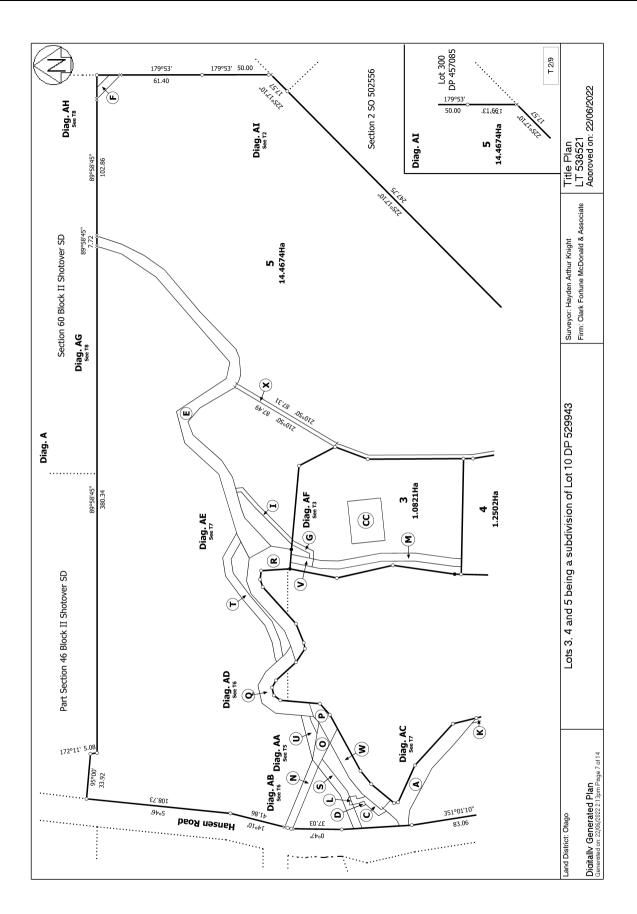
11717383.3 Consent Notice pursuant to Section 221 Resource Management Act 1991 - 23.6.2022 at 4:09 pm

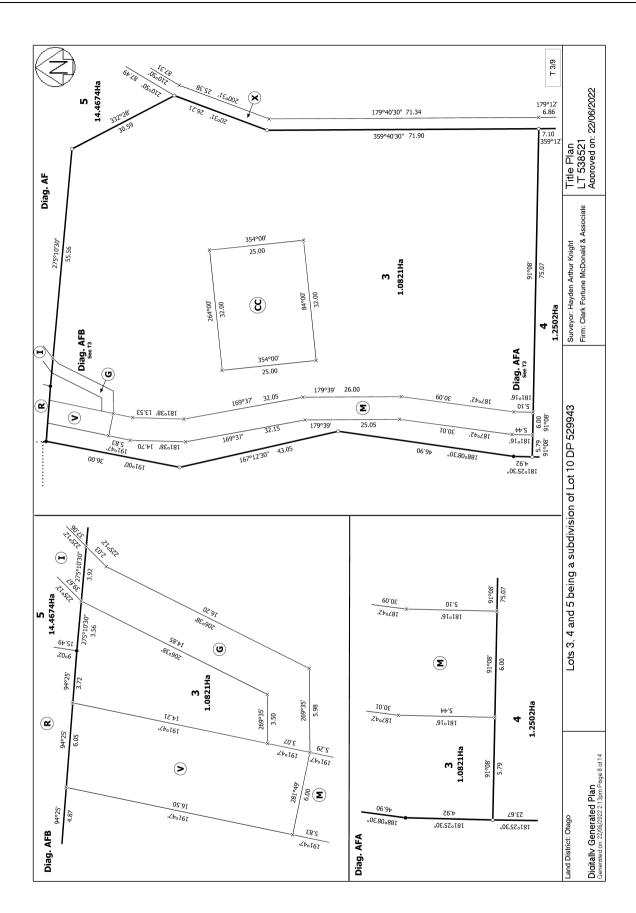
898363

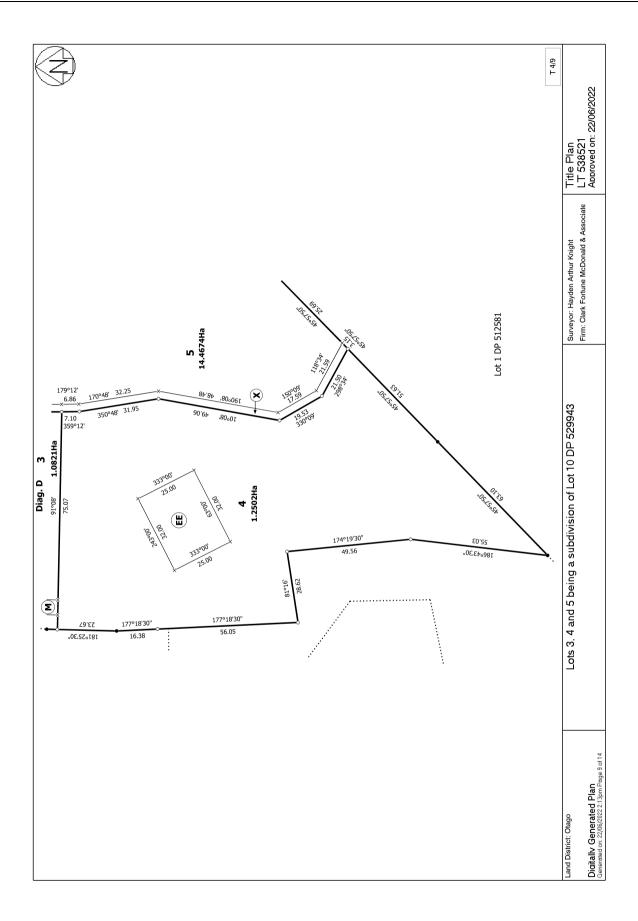
Subject to a right of way over part marked A, W, P, Q and R and a right to convey water over part marked A, W, P, Q, R and I all on DP 538521 created by Easement Instrument 11717383.4 - 23.6.2022 at 4:09 pm The easements created by Easement Instrument 11717383.4 are subject to Section 243 (a) Resource Management Act 1991 Subject to a right (in gross) to convey telecommunications over part marked A, W, P, Q and R on DP 538521 in favour of Chorus New Zealand Limited created by Easement Instrument 11717383.5 - 23.6.2022 at 4:09 pm The easements created by Easement Instrument 11717383.5 are subject to Section 243 (a) Resource Management Act 1991 Subject to a right (in gross) to convey water over part marked X on DP 538521 in favour of Arrow Irrigation Company Limited created by Easement Instrument 11717383.6 - 23.6.2022 at 4:09 pm The easements created by Easement Instrument 11717383.6 are subject to Section 243 (a) Resource Management Act 1991 Subject to a right (in gross) to convey electricity over part marked W, P, Q and R on DP 538521 in favour of Aurora Energy Limited created by Easement Instrument 11717383.7 - 23.6.2022 at 4:09 pm The easements created by Easement Instrument 11717383.7 are subject to Section 243 (a) Resource Management Act 1991 Limited created by Easement Instrument 11717383.7 are subject to Section 243 (a) Resource Management Act 1991 Land Covenant in Covenant Instrument 11717383.8 - 23.6.2022 at 4:09 pm

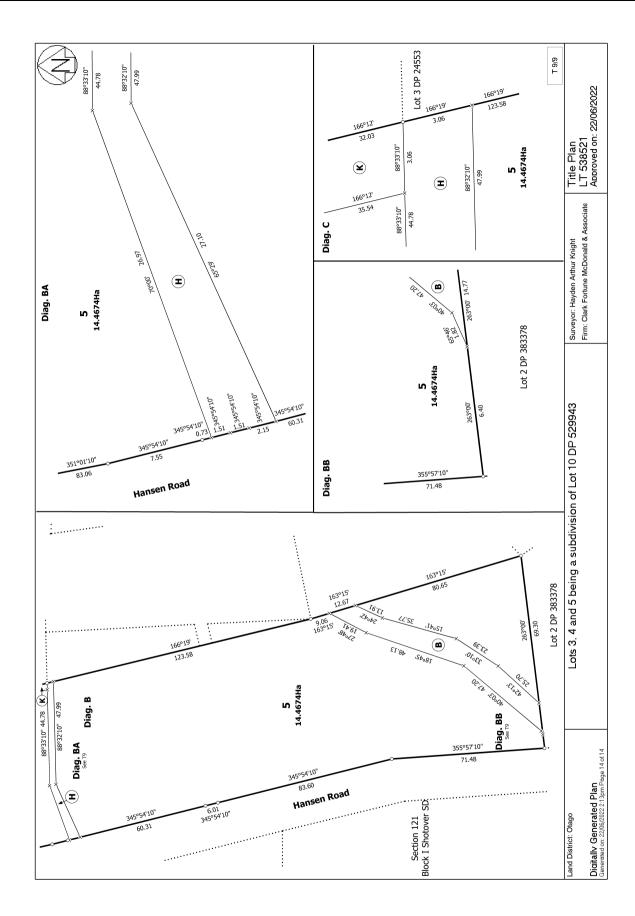
Land Covenant in Covenant Instrument 11717383.9 - 23.6.2022 at 4:09 pm

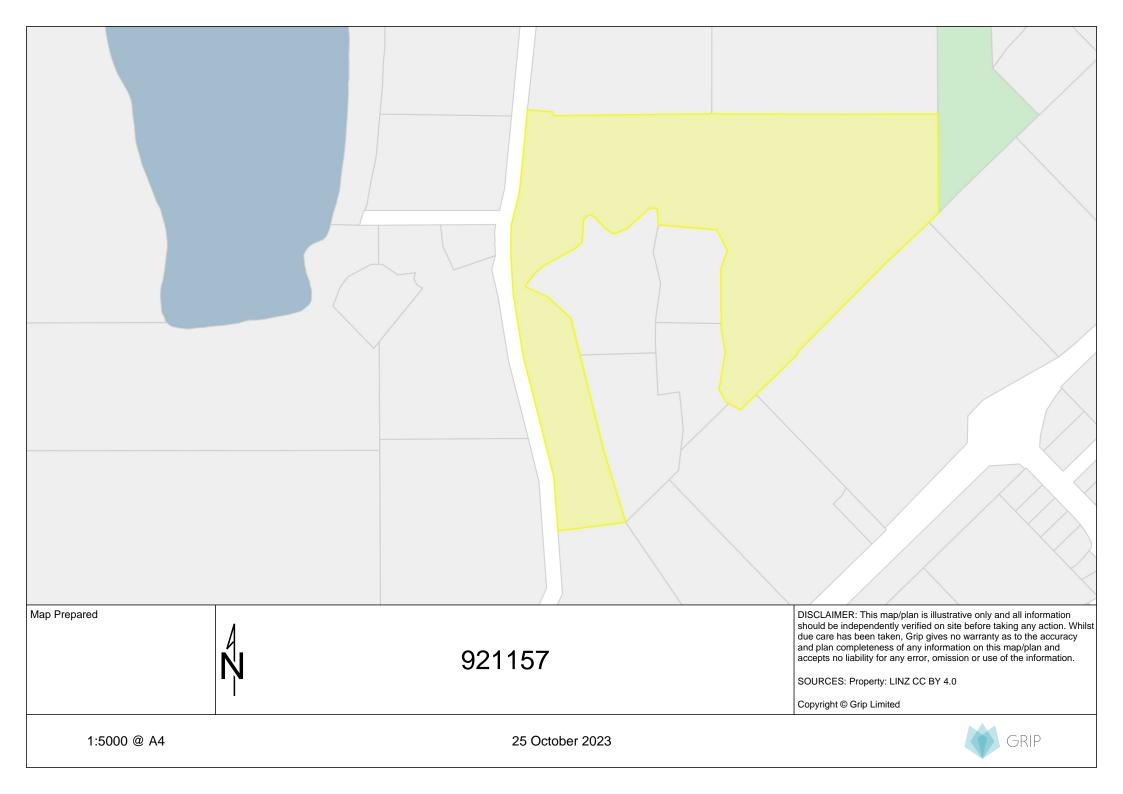












Appendix 3 - a copy of Record of Title 860234, along with a GRIP map identifying the legal description of the relevant allotment



Search Copy



R.W. Muir Registrar-General of Land

Identifier	860234
Land Registration District	Otago
Date Issued	10 May 2022

Prior References 49185

Estate	Fee Simple
Area	2.1833 hectares more or less
Legal Description	Lot 1 Deposited Plan 529943
Registered Owners	
Lynley Grace Hanser	n, Walter John Rutherford and Tarbert Trustees (2022) Limited

Interests

11417590.5 Consent Notice pursuant to Section 221 Resource Management Act 1991 - 10.5.2022 at 9:27 am

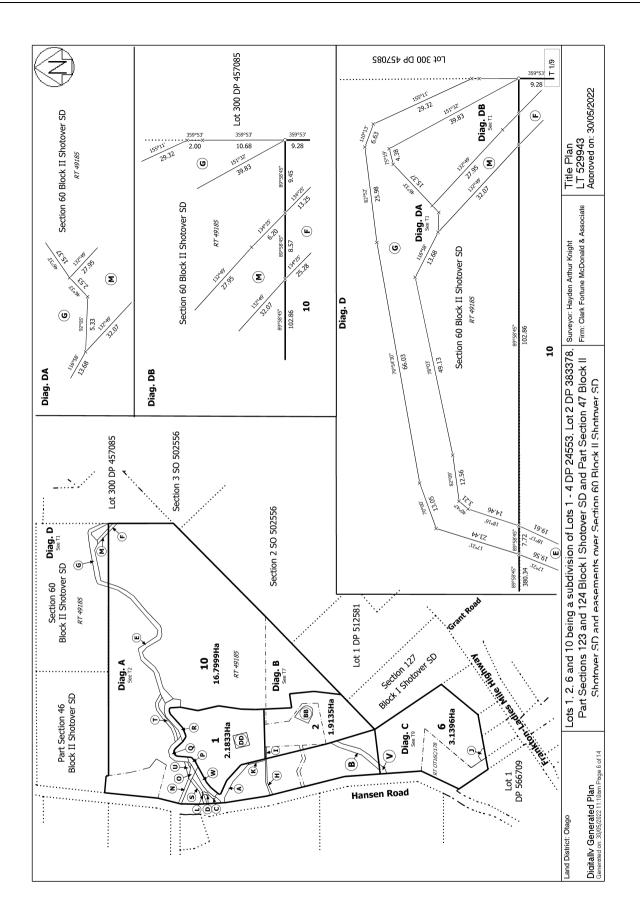
Appurtenant hereto is a right of way and a right to convey water created by Easement Instrument 11417590.6 - 10.5.2022 at 9:27 am

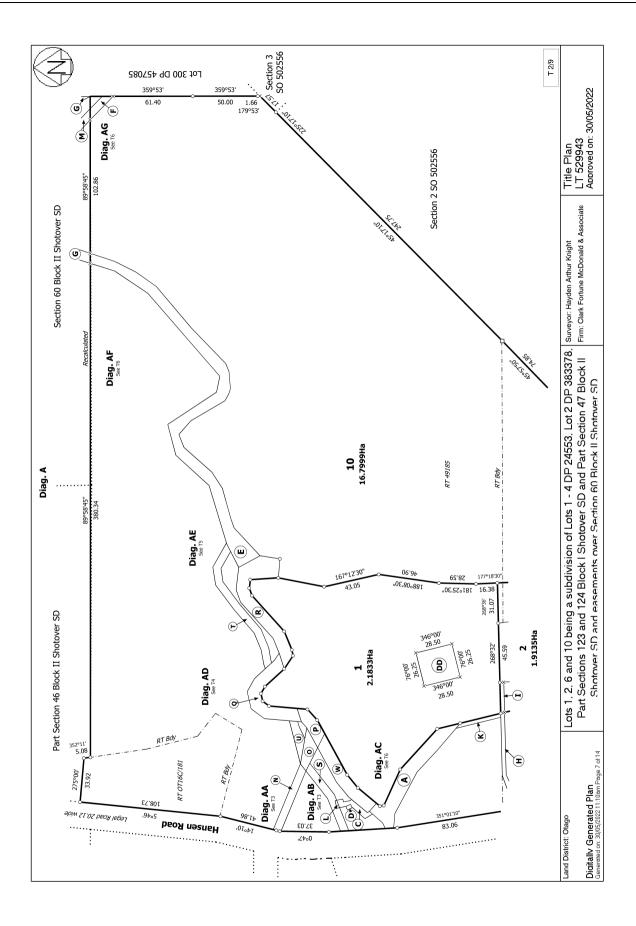
The easements created by Easement Instrument 11417590.6 are subject to Section 243 (a) Resource Management Act 1991

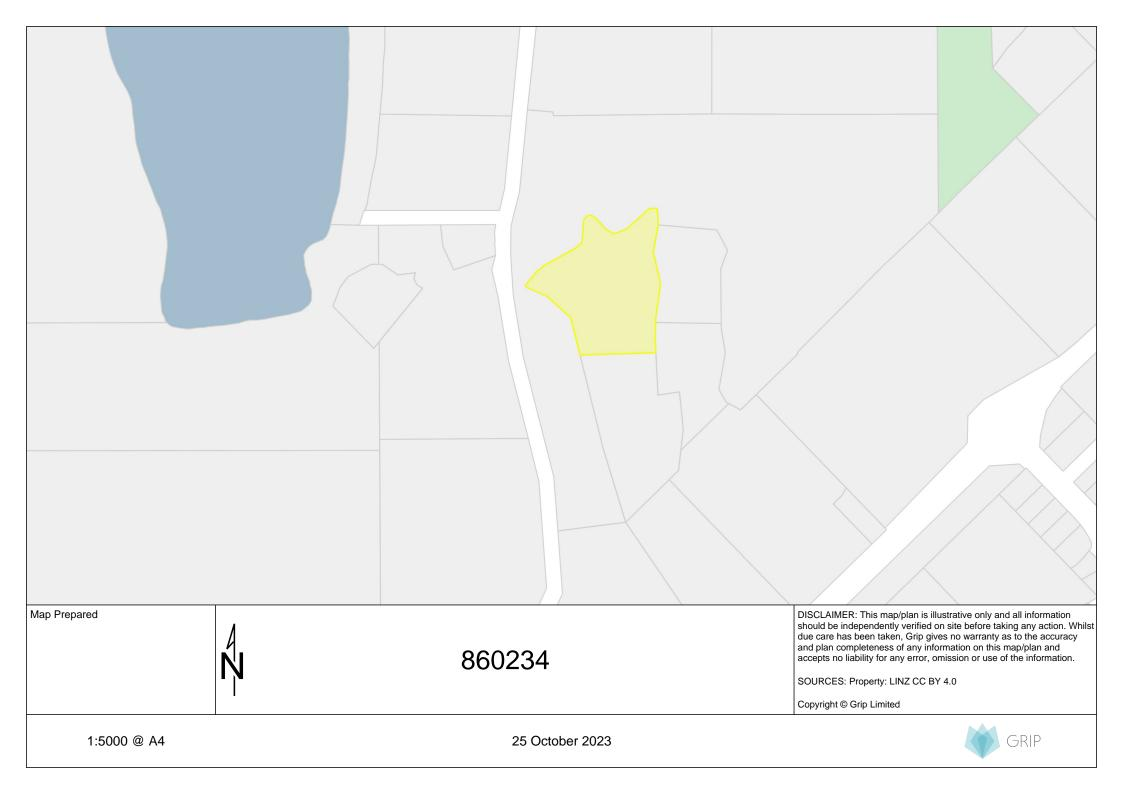
Land Covenant in Covenant Instrument 11417590.11 - 10.5.2022 at 9:27 am

Land Covenant in Covenant Instrument 11417590.12 - 10.5.2022 at 9:27 am

Land Covenant in Covenant Instrument 11717383.8 - 23.6.2022 at 4:09 pm







Appendix 4 - a copy of Record of Title 921157, along with a GRIP map identifying the legal descriptions of the relevant allotments



Search Copy



R.W. Muir Registrar-General of Land

Identifier	921157
Land Registration District	Otago
Date Issued	10 May 2022

Prior References 49185

Estate	Fee Simple	
Area	102.1932 hectares more or less	
Legal Description	Part Lot 2 Deposited Plan 24234 and Part	
	Section 46 Block II Shotover Survey	
	District and Section 43-45, 48-51, 60 Block	
	II Shotover Survey District and Part	
	Section 10 Block XXI Shotover Survey	
	District and Section 11, 23 Block XXI	
	Shotover Survey District	
Registered Owners		
Lynley Grace Hansen and Walter John Rutherford as to a 1/4 share		
Lynley Grace Hansen, Walter John Rutherford and Tarbert Trustees (2022) Limited as to a 1/4 share		
Lynley Grace Hanser	Lynley Grace Hansen, Walter John Rutherford and Tarbert Trustees (2022) Limited as to a 1/4 share	

Lynley Grace Hansen, Walter John Rutherford and Tarbert Trustees (2022) Limited as to a 1/4 share

Interests

Subject to Section 241 (2) Resource Management Act 1991 (see DP 24234)

Subject to a right (in gross) to convey water over part Lot 2 DP 24234 marked CZ on the diagram attached to Transfer 827625 in favour of Arrow Irrigation Company Limited created by Transfer 827625 - 14.4.1993 at 9:25 am

Subject to a right of way over part Lot 2 DP 24234 marked C and a right to convey water, electricity and telecommunications over part Lot 2 DP 24234 marked A and part Section 10 Block XXI Shotover Survey District marked B all on DP 300016 created by Easement Instrument 6925254.2 - 28.6.2006 at 9:00 am

The easements created by Easement Instrument 6925254.2 are subject to Section 243 (a) Resource Management Act 1991

Subject to a right (in gross) of way (pedestrian and cycle way) over part Section 60 Block II Shotover Survey District marked G on DP 529943 in favour of Queenstown Lakes District Council created by Easement Instrument 11417590.9 - 10.5.2022 at 9:27 am

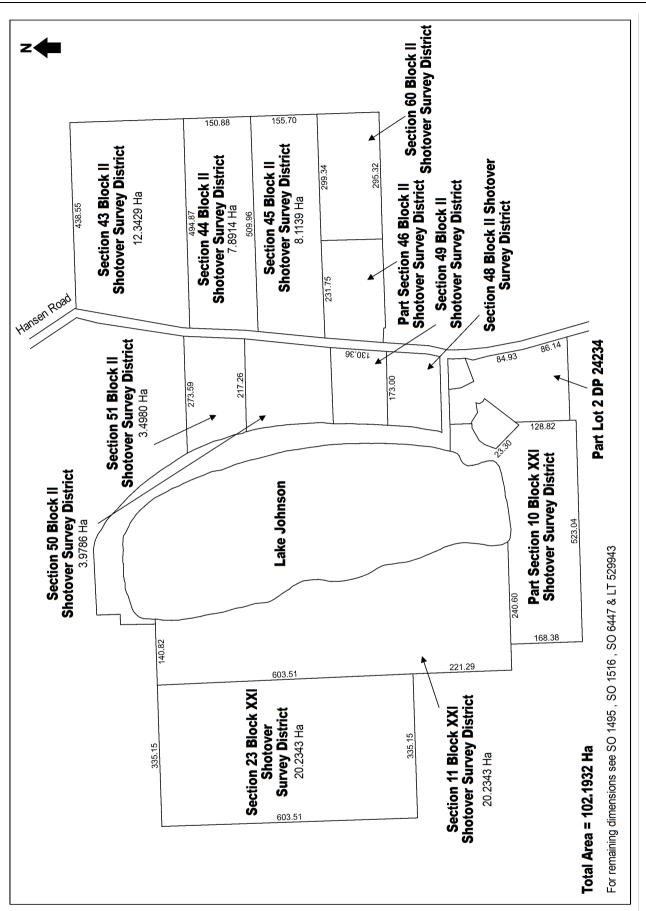
The easements created by Easement Instrument 11417590.9 are subject to Section 243 (a) Resource Management Act 1991

Subject to a right (in gross) to convey water over part part Section 60 Block II Shotover Survey District marked G and M on DP 529943 in favour of Arrow Irrigation Company Limited created by Easement Instrument 11417590.10 - 10.5.2022 at 9:27 am

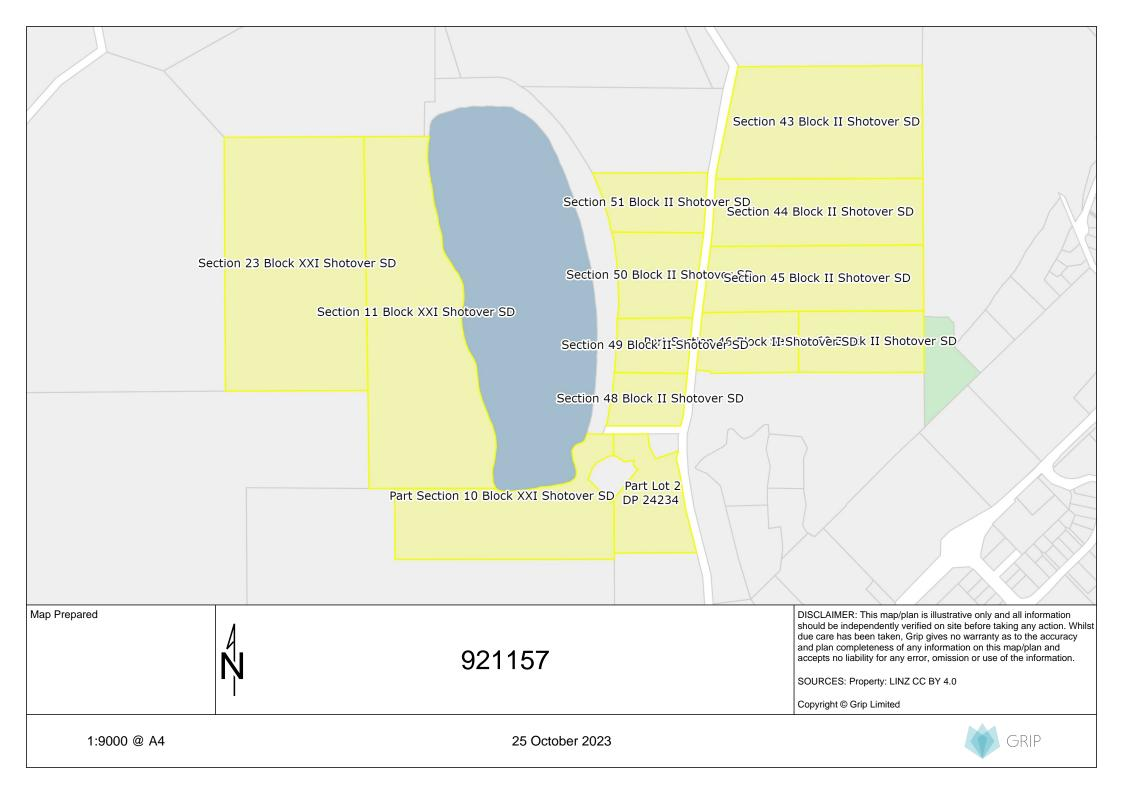
The easements created by Easement Instrument 11417590.10 are subject to Section 243 (a) Resource Management Act 1991

Land Covenant in Covenant Instrument 11417590.12 - 10.5.2022 at 9:27 am

Land Covenant in Covenant Instrument 11717383.8 - 23.6.2022 at 4:09 pm



Identifier



Appendix 5 - a copy of Record of Title 1076, along with a GRIP map identifying the legal description of the relevant allotment







Registrar-General of Land

Identifier	1076
Land Registration District	Otago
Date Issued	14 August 2002

Prior References OT16C/183

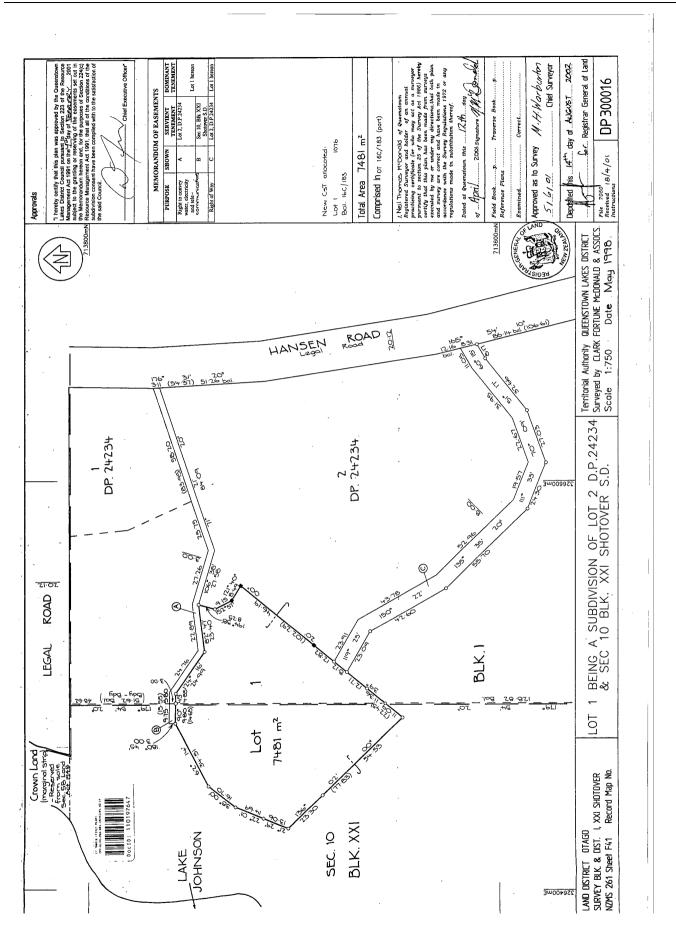
Estate	Fee Simple	
Area	7481 square metres more or less	
Legal Description	Lot 1 Deposited Plan 300016	
Registered Owners		
Lynley Grace Hansen and Walter John Rutherford as to a 1/4 share		
Lynley Grace Hansen, Walter John Rutherford and Tarbert Trustees (2022) Limited as to a 1/4 share		
Lynley Grace Hansen, Walter John Rutherford and Tarbert Trustees (2022) Limited as to a 1/4 share		
Lynley Grace Hansen, Walter John Rutherford and Tarbert Trustees (2022) Limited as to a 1/4 share		

Interests

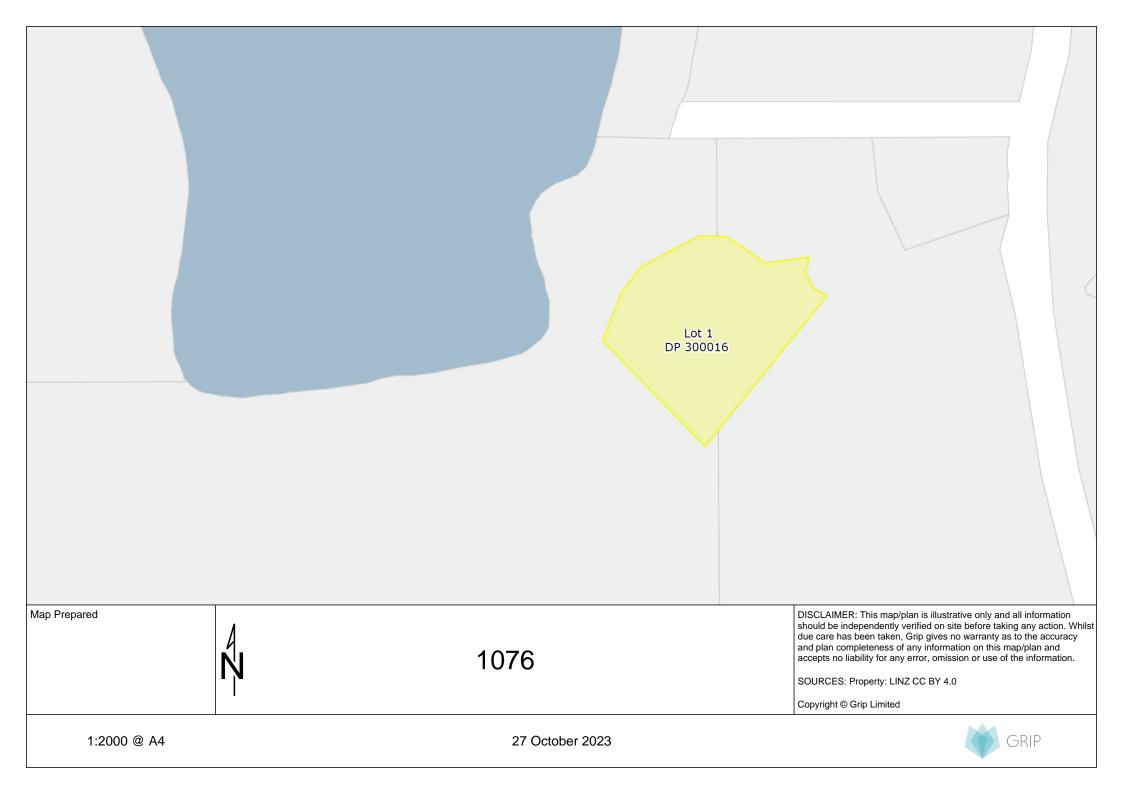
Appurtenant hereto is a right to convey water, electricity and telecommunications and a right of way created by Easement Instrument 6925254.2 - 28.6.2006 at 9:00 am

The easements created by Easement Instrument 6925254.2 are subject to Section 243 (a) Resource Management Act 1991 Land Covenant in Covenant Instrument 11417590.12 - 10.5.2022 at 9:27 am

Land Covenant in Covenant Instrument 11717383.8 - 23.6.2022 at 4:09 pm



1076



Appendix 6 - a copy of Appendix 3 to the Submitters submission, showing the active and built building platforms and existing development at and around the Submitter's land within the ONF.

