BEFORE THE HEARINGS PANEL FOR THE QUEENSTOWN LAKES PROPOSED DISTRICT PLAN

IN THE MATTER of the Resource Management Act 1991

AND

IN THE MATTER of Hearing Stream 09 – Resort Zones

REPLY OF VICTORIA SIAN JONES ON BEHALF OF QUEENSTOWN LAKES DISTRICT COUNCIL

41 JACKS POINT CHAPTER

24 February 2017



S J Scott Telephone: +64-3-968 4018 Facsimile: +64-3-379 5023 Email: sarah.scott@simpsongrierson.com PO Box 874 SOLICITORS CHRISTCHURCH 8140

TABLE OF CONTENTS

| 1. | | 2 |
|-----|---|----|
| 2. | FURTHER INFORMATION / CLARITY TO ASSIST THE PANEL | 4 |
| | GENERAL DRAFTING IMPROVEMENTS TO THE OBJECTIVES, POLICIES, RURING TO THE PLAN, AND CORRECTING FORMATTING ERRORS | |
| 4. | THE OPEN SPACE AREAS | 12 |
| 5. | THE HD(R)-G AND HD(R)-F ACTIVITY AREAS | 16 |
| 6. | THE VILLAGE ACTIVITY AREA | 19 |
| 7. | RESIDENTIAL AREA PROVISIONS | 20 |
| 8. | EDUCATION (E) ACTIVITY AREA | 22 |
| 9. | RESPONSE TO EVIDENCE | 22 |
| 10. | CONCLUSION | 24 |

Appendix 1 – Updated revised chapter 41

Appendix 2 – Updated revised chapter 27

Appendix 2 – Additional S32AA evaluation of the additional recommended changes Appendix 3 – Structure Plan for Information Purposes Only

1. INTRODUCTION

- 1.1 My name is Victoria (Vicki) Sian Jones. I prepared the section 42A report for the Jacks Point chapter of the Proposed District Plan (PDP). My qualifications and experience are listed in that s42A report dated 2 November 2016.
- **1.2** I have reviewed the evidence filed by other expert witnesses on behalf of submitters, attended part of the hearing held on the 14 17 February 2017 and have been provided with information from submitters and counsel at the hearing, including reports of what has taken place at the hearing each day when I was not in attendance.
- **1.3** This reply evidence covers the following issues:
 - (a) further information / clarification to assist the Hearing Panel (Panel) in relation to specific issues raised by the Panel and / or submitters during the hearing;
 - (b) general drafting improvements to the objectives, policies, and rules, and correction of formatting errors;
 - (c) amendments to the Structure Plan and the provisions in relation to the Open Space Areas;
 - (d) amendments to the Village Area provisions and a slight change to the area shown on the Structure Plan;
 - (e) amendments to the HD(R) and JP(R) area provisions;
 - (f) amendments to the HD(G) and HD(F) areas in line with the joint witness statement of the Landscape Architects; and
 - (g) an amendment to the Education (E) activity area shown on the Structure Plan.
- 1.4 Where I am recommending changes to the provisions as a consequence of the hearing of evidence and submissions, I have included these in my recommended chapter 41 in Appendix 1 (Revised Chapter) and also in chapter 27, Subdivision, in Appendix 2. The changes recommended in my evidence summary are also included in the Revised Chapters and you are referred to my summary of evidence (dated 13 February 2017) for the explanation behind those changes. I have attached a section 32AA (S 32AA)

evaluation in **Appendix 3** for any significant changes that are being recommended.

- **1.5** In this Reply:
 - If I refer to a provision number without any qualification, it is to the notified provision number and has not changed through my recommendations;
 - (b) if I refer to a 'redraft' provision number, I am referring to the s 42A recommended provision number; and
 - (c) if I refer to a 'reply' provision number, I am referring to the recommended provision number in Appendix 1 to this Reply
- **1.6** Attached as **Appendix 4** is an additional Structure Plan for information purposes only, providing the following additional information requested by the Panel:
 - (a) aerial photography;
 - (b) Lake Tewa;
 - (c) Jacks Point hill;
 - (d) the underlying cadastre that exists as of this date, noting that this is ever-changing; and
 - (e) GPS coordinates for the Homesites (shown on a separate page of Appendix 4).
- 1.7 I do not support this additional information being included on the Structure Plan that forms part of the chapter/ rules. However, if the Panel wished it could be included as a non-statutory plan for information purposes only (as a new Clause 41.8). In my opinion the statutory Structure Plan should only show those elements that rules and policies apply to. Even then, I would not support the inclusion of the underlying cadastre on such a Plan, as that is ever changing, and such updates would be entirely impractical on the sealed version of the district plan, which I understand the RMA still requires to be in hard copy.
- **1.8** I take this opportunity to also note in response to the various improvements to the Structure Plan that the Panel suggested during the course of the hearing that:

- regrettably, time constraints have prevented the inclusion of enlarged maps of certain areas (e.g. Homesites) in this reply evidence; and
- (b) a cross-reference to the primary rule (reply Rule 41.5.9) that needs to be considered in relation to development and subdivision being in accordance with the Structure Plan is now shown on the Structure Plan and a further general rule added (reply Rule 41.3.2.7).

2. FURTHER INFORMATION / CLARITY TO ASSIST THE PANEL

- 2.1 In this section I provide further information and clarification around various issues raised by the Panel during the hearing, with the express purpose of assisting it in its deliberations rather than to make any firm recommendations.
- **2.2** In this section I address:
 - (a) density issues and queries;
 - (b) the lux spill rule(s) applied to this zone and to others in the PDP;
 - (c) Design Guidelines at Jacks Point, and the PDP.

Density issues

S42A Report Density Calculations

2.3 The first sentence in paragraph 10 of my Evidence Summary dated 13 February 2017 (in relation to the density calculations) contains an error and should be amended as follows:

Compared to the notified PDP, my current recommendations will increase the estimated potential maximum residential and visitor accommodation yield by <u>220</u>219 units (from 5,221 to 5,441 units).

Density sought in Homestead Bay

2.4 The Panel requested an estimate of the additional yield/ development capacity that would be enabled by accepting the Jardine Family Trust and Remarkables Station Limited's (715) rezoning submission at Homestead Bay, where they seek to expand the notified Jacks Point zone and intensify use within the notified Open Space Residential (**OSR**) and the area sought to be rezoned.

2.5 This submission point is to be heard in the rezoning hearings, but to assist the Panel I have prepared an estimate as requested in Table 1 below. Approximately 541 further units would be enabled through rezoning of the additional area to Jacks Point Zone, in addition to the maximum 243 residential and visitor accommodation that are estimated to be enabled by the S42A version of the provisions (in the Homestead Bay portion of the zone). This is based on the net areas (ha) of the new Homestead Bay Residential activity areas sought in the submission (removing 30% for roading etc.) multiplied by the maximum density sought in the submission plus the increased total residential unit cap sought in the OSR area sought in the submission (which is proposed to increase from 12 to 41 units per hectare), together with one residence in the OSL as also sought in the submission.

| Activity Areas | Area(ha) | Net area (70% of gross) | Max under submission 715 (15 units/ ha in R(HB)) | Notified PDP | Difference |
|-------------------------|----------|----------------------------|---|--------------|------------|
| | | | | | |
| R(HB-SH)A | 4.35 | 3.05 | 46 | 0 | |
| R(HB-SH)B | 7.21 | 5.05 | 76 | 0 | |
| R(HB-SH)C | 2.4 | 1.68 | 25 | 0 | |
| R(HB-SH)D | 32.7 | 22.89 | 343 | 0 | |
| R(HB-SH)E | 3.48 | 2.44 | 37 | 0 | |
| FBA | | | 1 | 1 | |
| OSR (West) | 14.4 | 10.08 | 41 | 12 | |
| OSR (East) | 36.7 | 25.69 | 0 | 0 | |
| OSL | | | 1 | 0 | |
| OSH | | | 0 | 15 | |
| Village (S 42A version) | | | 215 | 215 | |
| Totals | | | 784 | 243 | 541 |

Table 1: Estimate of potential additional yield at Homestead Bay

2.6 I also note that the Farm Buildings and Craft Activity Area (FBA) is sought to be fully subsumed into the OSR and, as such, I understand the Panel's concerns about the unclear wording of Rule 41.4.9.16 will be further considered at the time it is determined whether the FBA remain at all. I also note that with regard to the Panel's other query regarding what 'low level' means in Rule 41.4.9.15, this wording will be considered as part of the mapping hearing when determining whether it is appropriate to increase the

allowable height to 7 m or whether it should remain at 4 m (hence the current reference to 'low scale').¹

The PDP vs ODP densities for the Jacks Point Residential Activity Area

2.7 I note that, at the hearing, Mr Brabant² sought that the ODP density rule (allowing 10-12 dwellings per gross hectare) should be retained for the Jacks Point residential areas in preference to the notified density rule (41.5.8). To assist the Panel in considering this matter, I note that, including the minor amendment recommended in the S42A report, the notified density rule (41.5.8) enables a gross density of 11.8 units per hectare and results in an estimated increase of 10 dwellings overall (resulting from the slight increase in average density and the addition of a further 2.2 ha of land to the Jacks Point residential area). I do not consider the increase in average density enabled by the PDP to be significant, as compared to the ODP.

The relationship between the permitted density and the minimum lot size in the Hanley Downs residential areas

- 2.8 Paragraph 21 of Mr John Darby's evidence dated 3 February 2017 and paragraph 21 of Mr Ferguson's supplementary evidence dated 15 February 2017 discuss the relationship and apparent inconsistency between the permitted density and the minimum lot size in the Hanley Downs residential areas and seem to suggest that the permitted density should be more closely aligned with the minimum lot size. In my opinion, the rationale for this is somewhat flawed.
- 2.9 Subdivision Rules 27.5.15 and 27.7.11.3 expressly provide for a breach of the minimum lot size in the R(HD) areas as a restricted discretionary activity whereas such a breach triggers a fully discretionary activity elsewhere in the Jacks Point area and is non-complying elsewhere in the PDP. The assessment matters included in the Chapter 27 right of reply version of the provisions and the policy recommended to be added to Chapter 27 through my S42A report support this. In this respect, the minimum lot size has simply been used as a somewhat crude and indirect way of triggering a design-based

¹ See the Memorandum of Counsel on behalf of QLDC Regarding Transfer of Submission Points to Rezoning Hearing, dated 22 December 2016.

² Submissions of Richard Brabant dated 17 February 2017 at paragraph 43.

restricted discretionary activity process but with every intention that well designed subdivision which includes sites less than 380m² in size will be acceptable. I have not made this amendment in the provisions simply because it is somewhat of a departure from the standard format but I do think it would be worth further consideration; particularly in respect of the way the 380m² is applied to the Hanley Downs residential areas.

2.10 I also note that Rule 27.5.5 specifies that any unit title of a completed multi-unit development is a controlled activity and reply Rules 27.7.13 and 27.7.3.14 clarify that infill subdivision in the Medium Density, Low Density, and High Density Residential Zones shall not be subject to the minimum lot size standards. While there is currently no rule confirming that this is also the case in respect of the Jacks Point Zone, the S42A report³ for the upcoming definitions hearing stream recommends the following change to the definition of 'site' but acknowledges that there is no scope for the change and that it would need to be undertaken via a Variation:

Except in relation to each description that in the case of land subdivided under the Unit Titles Act 1972, the cross lease system or stratum subdivision, 'site' must be deemed to be the whole of the land subject to the unit development, cross lease or stratum subdivision."

2.11 This would have the effect of exempting unit titles etc from having to meet the minimum lot size. If such a Variation were undertaken, this amendment would achieve the intent of the Jacks Point Zone, as reflected by the policies in chapters 41 and 27. If it is not, then I suggest that Rule 27.7.13 would need to be amended by including an exemption for Jacks Point, to improve the efficiency of the subdivision consent process. The exemption would be more efficient because it would remove the requirement that currently exists, for a restricted or fully discretionary activity consent to be obtained for a unit title subdivision in a medium density residential area of Jacks Point.

3 <u>http://www.qldc.govt.nz/assets/Uploads/Planning/District-Plan/Hearings-Page/Hearing-Stream-10/Section-42A-Reports-and-Council-Expert-Evidence/QLDC-10-Definitions-Section-42A-report.pdf</u>

5% site coverage across the Jacks Point Zone

- **2.12** Mr Brabant⁴ remains concerned that the PDP will undermine the 5% site coverage rule of the ODP (and 2.5% in the Homestead Bay portion) and the similarly phrased outcomes identified in the Jacks Point Stakeholders Deed.
- 2.13 I recommended in my S42A report not to reinstate the ODP 5% and 2.5% rules (12.2.5.2(vi)) in the PDP but to, instead, impose conventional (45% 55%) maximum building coverage rules in the residential and education areas (noting that such rules do not explicitly exist in the PDP), to retain the coverage rules in the Jacks Point village area, and impose a consistent rule in the Homestead Bay Village. I consider this to be more appropriate and more efficient from an enforcement perspective than the ODP rule.
- 2.14 In response to submissions I have estimated in **Table 2** below the maximum percentage of building coverage enabled by the notified PDP Structure Plan and this equates to 5.23% of the whole zone (assuming the 40-55% coverage rules in the residential areas as proposed in my S42A report and an assumption that buildings in the Homestead Bay, Homesites, FP-1, and FP-2 will be 1000m²).

| Coverage of built form in the whole zone | На |
|--|---------------|
| Area of Jacks Point Zone | 12,590,000.00 |
| Jacks Point res areas | 252,440.00 |
| Henley downs res areas | 106,960.00 |
| Homesites (@1000m2 footprint) | 36,000.00 |
| FP-1 (@1000m2 footprint) | 34,000.00 |
| FP-2 (@1000m2 footprint) | 8,000.00 |
| EIC | 66,200.00 |
| E | 22,500.00 |
| Village Jacks Point | 78,540.00 |
| Dwellings in HB beyond the village (@1000m2 footprint) | 28,000.00 |
| Village HB | 26,040.00 |
| Total building coverage | 658,680.00 |
| Total as a % of the zoned area | 5.23% |

Table 2: Maximum percentage of building coverage enabled in PDP

2.15 I note that the amendments now promoted by Jacks Point and those recommended in my Reply evidence would reduce this overall coverage considerably (by, for example, removing the EIC and the FP-1 and FP-2 areas).

⁴ Submissions of Richard Brabant dated 17 February 2017 at paragraphs 11 and 20.

Lighting

2.16 In response to a query from the Panel, I can confirm that the following rule exists in Chapter 41 of the PDP and that this is consistent with the wording of such rules that apply to other zones and is supplemented in Jacks Point by Rule 41.4.3.1 and reply Rule 41.5.22:

| 41.5.14 | Glare | | NC |
|---------|-----------|---|----|
| | 41.5.14.1 | All fixed lighting shall be directed away from adjacent roads and properties. | |
| | 41.5.14.2 | No activity shall result in a greater than 3.0 lux spill, horizontal and vertical, of light onto any property located outside of the Zone, measured at any point inside the boundary of the adjoining property. | |

The role of Guidelines in the Jacks Point Zone and how these will interface with the PDP

- 2.17 Further to the discussion the Panel had with Ms Scott in relation to the relationship between the various Guidelines that exist for different parts of the Jacks Point Zone, and the Jacks Point Zone provisions contained within the chapter, it is my understanding that the Council is comfortable that the guidelines being administered by the Design Review Board and that process be entirely non-statutory. It should sit outside the PDP and there is no need for any direction in the PDP that the non-statutory process needs to remain in force.
- **2.18** It is my view (which is consistent with the Council's opening legal submissions)⁵ that while such guidelines may be effective at achieving a particular design aesthetic, the revised Jacks Point chapter provides additional standards and design controls, where justified, to ensure that appropriate development will result, even in the unlikely event that the guidelines are amended or 'watered down', ineffectively administered, or are not required to be adhered to as part of future subdivisions. The existence of the non-statutory process is therefore not determinative of my recommendation that Guidelines not be mentioned in the Jacks Point chapter.

5 Legal Submissions for QLDC, Hearing Stream 9, dated 13 February 2017, at paragraphs 6.26-6.27.

3. GENERAL DRAFTING IMPROVEMENTS TO THE OBJECTIVES, POLICIES, RULES, STRUCTURE PLAN, AND CORRECTING FORMATTING ERRORS

- **3.1** The following general amendments/ comments are recommended in response to questions and comments made by the Panel:
 - (a) all the changes to the S42A version of Chapters 27 and 41 and the Structure Plan that I outlined in my Evidence Summary dated 13 February 2017 are included in the Revised Chapters in Appendices 1 and 2, except where they have since been superseded, as specifically outlined below;
 - (b) Rule 41.4.9 (Structure Plan) has been re-drafted as a standard (reply Standard 41.5.1). This is consistent with the drafting of the equivalent Resort Zone rule in the ODP and is appropriate in that the alternative option of listing all the activities as permitted would mean that, under the structure of this chapter, any activities that are not listed would default to permitted, pursuant to Rule 41.4.1, unless their status was further clarified elsewhere;
 - (c) the Structure Plan has been amended to include a reference to reply Standard 41.5.1 (notified Rule 41.4.9), which will make those provisions) that refer to compliance with the Structure Plan (i.e. Policy 41.2.1.1, Rule 41.5.4, Objective 27.3.13 and policies, and rules 27.5.6, 27.7.1, 27.7.4, and 27.7.11.1) clearer;
 - (d) the word "small" has been deleted from Policy 41.2.1.19 (which referred to a small local shopping centre) and the policy now refers to the Jacks Point village as "the" vibrant mixed use hub of the Zone rather than "a". The use of the word "a" could infer that is one of a number of hubs;
 - (e) the term "existing forestry" has been amended in Rule 41.4.11 to read "forestry existing as at the date of notification of this District Plan..." for added clarity;
 - (f) reply Rule 41.5.22 regarding noise mitigation has been added from chapter 36 and I concur with the reasoning for this as provided in Mr Ferguson's evidence⁶;
 - (g) reply rule 41.5.1.9 has been amended to remove the reference to mining as its inclusion conflicts with Rule 41.4.5, which determines

⁶ Paragraph 14.1, Evidence of Mr Ferguson, dated 3 February 2017.

that mining is a discretionary activity. I note that there is no scope in the submissions to limit discretionary mining only to the existing quarry (as was suggested may be more appropriate by the Panel), as mining of aggregate for use within the Zone is already a discretionary activity throughout the zone in the ODP;

- (h) rule 41.5.3.8 has been removed to avoid duplication with chapter 34 Wilding Trees, where these species are also listed and the same activity status applied;
- (i) Rule 41.5.13.2(I) - maximum building height has been amended to remove the reference in brackets to temporary film towers. I can confirm that filming activity is already appropriately managed through Chapter 35 and that, in my opinion, retaining reference to it in rule 41.5.13.2 is confusing and potentially inconsistent with chapter 35. Rather than specifying heights, chapter 35 manages the issue by virtue of the fact that the event is permitted unless it exceeds 50 people and thereafter consent is required in respect of the scale and possible amenity effects. I note for completeness that while reference to film towers in Rule 41.5.19 (Temporary and Permanent Storage of Vehicles) arguably conflicts with chapter 35, which allows temporary storage of anything for up to 3 months, I recommend retaining the more restrictive rule in the Jacks Point Zone. I also note that this rule exists in the ODP and so there is no scope to remove it in my view;
- Rule 41.5.17 (outside storage) has been amended in a very similar manner to that proposed in Mr Ferguson's supplementary evidence (20 February 2017) in order to ensure it only applies to nonresidential activity; and
- (k) Rule 41.6.2 has been amended to enable restricted discretionary resource consent applications within the Lodge Activity Area to be processed without public notification.
- **3.2** I now turn to particular questions raised by the Panel which have not resulted in an amendment to the attached provisions but which require a response.
- **3.3** I note for completeness that no amendments are recommended to better clarify reply rules 41.5.1.13 41.5.1.16 as these relate to the Homestead Bay Activity Areas and the wording will be further considered in light of the evidence in the mapping hearing.

3.4 The Panel suggested that Chapter 41 might be more legible if it were restructured such that all the policies and provisions relating to each Activity Area were grouped into separate sub-parts to the chapter much in the same way as the District Plan document is structured. In response, this has not been possible in the time available as it involves considerable work and would need to be undertaken consistently across all the special zones in the PDP. However, if the Panel decide that they are interested in pursuing this amended structure as a possible option then this can be undertaken on the Panel's behalf for its consideration.

4. THE OPEN SPACE AREAS

- **4.1** In this section I discuss the appropriateness of the structure plan and the provisions in relation to the open space areas.
- **4.2** In terms of specific queries raised by the Panel in relation to the open space areas, I can advise that:
 - (a) farm buildings in the Outstanding Natural Landscape (ONL) of the Rural Zone are a permitted activity subject to meeting strict criteria⁷ and restricted discretionary thereafter. As outlined below, I recommend replicating this and the associated policy for the OSL area of the Jacks Point Zone, which directly adjoins the Rural Zone to the north. Of relevance to the application of recommended rule 41.5.21, I note that the largest existing land parcel within the OSL is 332ha in area;
 - (b) recreational buildings are treated like any other building (other than farm buildings) in the recommended revised Rural chapter and are therefore a fully discretionary activity;
 - (c) in the operative Jacks Point Resort Zone, recreational buildings are a discretionary activity in the O/S area (i.e. the Peninsula Hill Landscape Protection Area (PHLPA) and the northernmost parts of the lakeshore and Highway Landscape Protection Areas (HLPA) and controlled in other open space areas provided they are no more than 4m in height; and

- 7
- Rules 21.5.18 and 21.5.19, Appendix 1: Right of Reply recommended revised rural chapter 03/06/16

- (d) both the notified PDP and the S42A version of the chapter are more lenient than the rules of the proposed Rural Zone in terms of recreational buildings and farm buildings.
- **4.3** In summary, I have recommended:
 - (a) amending Objective 41.2.1 to provide greater direction in relation to the protection of the part of the land which is an outstanding natural landscape in terms of section 6b of the RMA;
 - (b) amending policies 41.2.1.1 and 41.2.1.10 and adding various policies
 (reply Policies 41.2.1.30 41.2.1.33) to provide better policy direction in relation to:
 - the important contribution that the open spaces make to the amenity of the urban development areas within the zone;
 - (ii) ensuring farming activity does not affect residential amenity; and
 - (iii) protecting the PHLPA (which aligns with the ONL boundary in the Council's Structure Plan) from inappropriate subdivision and development;
 - (c) narrowing the activities allowed within the Open Space Landscape (OSL) Activity Area to align with those allowed by the O/S area in the ODP⁸ plus the addition of recreational trails and applying it generally to those areas where the O/S applies in the PDP. This addresses the concerns raised by the Panel in relation to the effects of enabling recreational buildings within the PHLPA (even if limited to a 4 m height), by:
 - making recreational activity beyond trail development and any associated buildings a fully discretionary activity (rules 41.5.1.10 and 41,7); and
 - (ii) achieving greater consistency between the provisions and those of the adjoining rural zoned land (in respect of farm buildings and all other buildings) albeit that the PHLPA rules impose more restrictions on the type of farming that can occur in the Rural zone (rules 41.4.3.5, 41.4.3.6, and 41.4.3.7);

- (d) replacing the remaining areas classified as OSL in the Structure Plan (being the remainder of the Highway Landscape Protection Area (HLPA), the remainder of the Lakeshore Landscape Protection Area (LSLPA) and Lot 12 DP 364700 (i.e. the land upon which the Open Space Community and Recreation Area (OSCRA) is sought) with Open Space Golf Activity Area (OSG). This effectively narrows the permitted uses to recreational activity and indigenous revegetation and making farming and farm buildings in those areas fully discretionary. This amendment, along with the vegetation mitigation requirements imposed in relation to the R(HD-SH) areas, will more effectively protect the amenity values of the adjoining residential areas;
- (e) replacing the farm building rules that relate to the OSL with the relevant rules (including the general permitted baseline-rule) from the recommended revised version of the Rural chapter (rule 41.4.1 and reply rule 41.5.21).
- (f) adding Homesites 35-56 to the Structure Plan;
- (g) amending the subdivision rules (rule 27.5.10) such that all subdivision is discretionary within the Homesites and in the Open Space Residential Amenity Landscape (**OSA**) and OSL Activity Areas) and any lots created for residential purposes in the OSG are discretionary unless they contain a Homesite. I note that the risk of a lot which contains a Homesite being further subdivided would be minimised by the fact it would be discretionary to subdivide the Homesite itself;
- (h) amending the Peninsula Hill Landscape Protection Area (PHLPA) boundary in the Structure Plan, which was aligned with the ONL boundary in the S42A report version of the Structure Plan, to follow the slightly revised ONL that Dr Read has recommended after undertaking a site visit at the request of the Panel. My understanding is that the location of ONLs on the planning maps is a matter for the rezoning hearings (if they have been challenged through submissions), and therefore they may need to be revisited in the relevant rezoning hearing. In my view however, it would be sensible that the ONL boundary on the planning map be changed to align with Dr Read's recommendations (and as now shown on the Structure Plan);
- retaining the Open Space Amenity Activity Area (OSA) which is shown bisecting areas R(HD)-A, R(HD)-C, and R(HD)-D in the S42A

report Structure Plan but widening this to 60m (centred on the creek) where it passes through R(HD)-A, R(HD)-C, and reducing to 20m centred on the creek, where it passes through R(HD)-D. These widths have been determined in consultation with Dr Read and Mr Compton-Moen and are shown accurately in the amended Structure Plan in Appendix 1. Furthermore, the risk of the OSA being somehow privatised or developed is further reduced by recommending that subdivision of the OSA becomes a discretionary activity (rule 27.5.10) as opposed to controlled as recommended in the Chapter 27 right of reply). In response to gueries from the Panel directed at various witnesses, the reason for recommending that the area be included as an OSA (as opposed to simply showing it as indicative but part of the adjacent residential activity areas) is that unless it is included as an OSA activity area then, other than potentially requiring the public access path, there are no other rules preventing it from being privatised and even built on as part of the subdivision of the residential activity areas within which the space is located;

- (j) removing the two areas of Lodge Activity Area that are shown as being within the Lakeshore Landscape Protection Area (LSLPA), noting that this is consistent with the S42A recommendations but was not reflected in the S42A Structure Plan; and
- (k) identifying the Lodge Activity Areas on the Structure Plan as L1 L3 so that it is clear and easily to identify what rules apply to them.
- 4.4 I remain of the opinion that Rule 41.5.4.2(a) (earthworks in relation to the Open Space, Homesite, Education, and Lodge Activity Areas), which requires a restricted discretionary resource consent for any road, track, or access that involves a cut of greater than 1m, is appropriate in the more sensitive areas. This is on the basis of Dr Read's view that 2.4 m (rule 41.5.5.2(iii)) is too permissive for such earthworks and that:
 - (a) although earthworks is able to be considered at the time of building and is a matter of discretion in the Lodge and Open Space Areas, it is only a matter of control in the, Education and Homesite Areas (and therefore is unable to be declined); and
 - (b) where tracks are proposed in the absence of building or subdivision, there would be no control on such earthworks if this rule is removed.

5. THE HD(R)-G AND HD(R)-F ACTIVITY AREAS

- **5.1** In this section I discuss the appropriateness of the Structure Plan and the provisions in relation to the notified HD(R)-G and HD(R)-F Activity Areas.
- 5.2 Firstly, I can confirm that development of the R(HD)-F Area as shown on the attached recommended revised Structure Plan (which generally aligns with R(HD)-F(a) in Mr Te Paa's Structure Plan dated 15 February 2017) at a net density of 10-15 units per ha is appropriate. This is in line with Dr Read's opinion (and Ms Pfluger's statement that she is comfortable with that) as outlined in the Joint Witness Statement dated 14 February 2017.
- **5.3** With regard to the balance of the notified HD(R)-G and HD(R)-F Activity Areas, having carefully considered the options of applying R(HD) to these areas with addition of rules requiring planting and the identification of building platforms; identifying Homesites within these areas; or creating a new Activity Area, I have recommended that a new Rural Living (**RL**) Activity Area is the most appropriate way of enabling appropriate development within these areas. For clarity, new the RL area comprises the areas that have previously been referred to during the hearing as F(HD)-Fb and R(HD)-G.
- **5.4** In **Table 3** below I summarise the key differences between the two existing Activity Areas that could possibly be applied, neither of which are a 'perfect fit', hence the recommendation of a new Area:

| Building platforms within the R(HD) | HS's within Tablelands/ OSG (as |
|---|---|
| | recommended in the Right of Reply) |
| Policies aimed at enabling sites smaller | Policies aimed at sensitive development |
| than 380m2; recognising the R(HD) can be | and revegetation |
| developed at a greater scale and intensity | |
| than elsewhere, and anticipates | |
| commercial, community, and visitor | |
| accommodation | |
| 2 dwellings per ha | 2 dwellings per ha |
| Controlled subdivision subject to providing | Discretionary subdivision (as per the |

Table 3: Key differences between R(HD) and Tablelands/Open Space Golf

| Building platforms within the R(HD) | HS's within Tablelands/ OSG (as |
|---|--|
| | recommended in the Right of Reply) |
| a comprehensive vegetation plan at the | right of reply) to create a site without a |
| time of subdivision (as proposed by Mr | homesite or to subdivide within the HS |
| Ferguson) | itself. |
| | |
| | No requirement for a comprehensive |
| | vegetation plan but site specific |
| | revegetation instead, which would be |
| | overly onerous on the G and F areas |
| Controlled subdivision subject to | HS's would need to be located in the |
| identifying building platforms on each site | Structure Plan |
| at the time of subdivision | |
| 8 m height | 5 m height |
| Must be reticulated | Need not necessarily be reticulated |
| Zoned wide reflectance rule | Additional maximum 30% reflectance |
| | rule |
| 1,000m ² footprint | 1,000m ² footprint |
| Building is permitted | Building is controlled (ROR version) |
| Recession plane and setback rules apply | No recession plane or setback rules but |
| (very permissive in a RR setting though) | control over bulk and location |
| No rules re fencing, pools, and tennis | Fencing, pools, and tennis courts rules |
| courts as it would not be in the tablelands - | would apply as it would be in the |
| policies would also not apply | tablelands - policies would also apply |
| Commercial , community, and visitor | Commercial, community, and visitor |
| accommodation are RDIS and anticipated | accommodation would be discretionary |
| to occur in a manner that protects/ | under recommended revised |
| enhances res amenity | provisions as not in accordance with the |
| | Structure Plan |
| Medium density development restricted | No more than 1 dwelling per Homesite. |
| discretionary activity (controlled activity as | |
| notified) and a minimum lot size of 380m ² | |

- **5.5** In terms of the specific rules that will apply to the Rural Living (**RL**) Activity Area, I have recommended:
 - (a) amending Policies 41.2.1.13 to acknowledge rural living will be provided for within a new RL Activity Area (which has been added to

the Structure Plan). I also acknowledge that reply Policy 27.2.1.9 relating to avoiding subdivision of building platforms also becomes relevant; and

- (b) amending the rules and Structure Plan to provide for sensitive rural living development through:
 - requiring a comprehensive vegetation plan to be provided at the time of subdivision;
 - (ii) requiring the identification of a building platform of no more than 1000m² at the time of subdivision;
 - (iii) rules that impose a 5 m height limit (reply Rule 41.5.13);
 - (iv) requiring all buildings to be located within an approved building platform (reply Rule 41.5.2.3);
 - (v) applying the Tablelands overlay to the areas; thereby requiring adherence to the fencing rules (reply Rule 41.5.8);
 - (vi) making all residential buildings located within the RL Activity Area a controlled activity (reply Rule 41.4.3.2);
 - (vii) enabling only residential activity within the RL Activity Area (reply Rule 41.5.1.3);
 - (viii) making the creation of lots for residential purposes that do not contain a building platform a non-complying activity by applying the notified Rule 27.7.12.1,⁹ which applies to subdivision in the rural lifestyle zones of the District Plan; and
 - (ix) making subdivision of land resulting in the division of a building platform a non-complying activity, by virtue of the fact that the existing Rule 27.5.15 (reply Rule 27.5.18) would apply.
- **5.6** I consider this better achieves the desired outcomes outlined in the joint witness statement of the Landscape Architects¹⁰ and will provide a more appropriate outcome.

I note for completeness that a rule is missing in the right of reply recommended revised chapter 27, in that notified Rule 27.4.2, which clarified that a breach of this and other standards was non-complying, has been deleted and not replaced. An equivalent rule has been reinstated in the recommended revised version.
 Joint Witness Statement of Dr Read and Ms Pfluger, dated 14 February 2017.

6. THE VILLAGE ACTIVITY AREA

- **6.1** In this section I discuss the appropriateness of the structure plan and the provisions in relation to the Village areas.
- 6.2 In summary, I have recommended:
 - increasing the area of land included within the notified Jacks Point
 Village area on the Structure Plan by a very minor amount to include
 the site (currently in the process of obtaining title as I understand it)
 containing the clubhouse and its associated car parking;
 - (b) amending reply Policy 41.2.1.19 and adding reply Policy 41.2.1.31 to provide clearer direction;
 - (C) amending the Comprehensive Development Plan (CDP) rule (reply Rule 41.4.7.1) to make the initial application for commercial, community, residential or visitor accommodation activity a controlled activity subject to the matters of control proposed in the S42A report and those proposed by Mr Ferguson. Any subsequent commercial, residential or visitor accommodation community, activity is recommended to be a restricted discretionary activity (reply Rule 41.4.7.2) if it is not in accordance with the initial CDP. This approach has the benefit of encouraging subsequent development to comply with the original approved CPD (as the application would be controlled rather than a restricted discretionary activity) and enables poor outcomes that are contrary to the initial CDP to be declined. I have applied this rule to both the Jacks Point and Homestead Bay Village Activity Areas on the basis that the same scope exists for both and the same rigorous assessment is justified in the V(HB) Area due to the scale of mixed use that can occur there and the importance of having a comprehensively determined spatial layout. While there is no scope to make all CDP a restricted discretionary activity, including the initial one, this would be my preference if scope existed as this provides the Council with the ability to decline a poorly designed initial CDP;
 - (d) amending the CDP rule to clarify that such a plan needs to cover the whole Activity Area within which the building(s) or activities being applied for sit (i.e. either the Jacks Point or Homestead Bay village areas);

- (e) amending the wording of reply Rules 41.5.13.2(a) and 41.5.13.2(b) regarding height in the villages to clarify that all buildings (not only commercial buildings) must comply with the maximum 3 storeys in the Jacks Point Village and 2 storeys in the Homestead Bay Village. This is on the basis that while the issue of encouraging higher floor to ceiling heights is not relevant for residential buildings, the other benefits of avoiding 4 storeys being squeezed into 12 m such as achieving more articulated roofscapes and facades and greater diversity in heights are considered to outweigh any reduced landuse efficiencies. The rule is also simpler and more certain than was recommended in the S42A version;
- (f) amending the Jacks Point Village (**JP(V)**) commercial caps to include an aggregate cap of 2.12 ha of a limited range of commercial activity, including space for carparking; maintaining the 200m² GFA cap on all individual commercial tenancies, including offices (noting that there is no scope to increase the limit for retail to 300m² or to allow for a supermarket despite evidence in support of this). I am comfortable dispensing of the need for the 9.9 ha aggregate commercial cap as Mr Heath is satisfied that, provided the 200m² cap is retained on offices and the other caps are imposed, then there is no risk of commercial uses expanding in a manner that causes him concern. While I accept the evidence of Mr Heath regarding the long term need to provide for a supermarket in this location, I do not consider there is scope to make this significant change to the provisions at this stage, and note this does not mean that provision cannot be made in the CDP layout for such a store to be included at a later stage; and
- (g) continuing to recommend the aggregate commercial cap (rule 41.5.10.4) as per the S42A version of the provisions for the Homestead Bay Village (**HB(V)**), albeit expressing it in hectares rather than GFA to be consistent with the Jacks Point Village. I note that no submitter provided evidence in opposition to this cap.

7. RESIDENTIAL AREA PROVISIONS

7.1 In this section I discuss the appropriateness of the structure plan and the provisions in relation to the HD(R), HD(R-SH), JP(R) and JP(R-SH) Activity Areas.

- 7.2 In summary, I have recommended:
 - (a) amending policies 41.2.1.13 and adding reply Policies 42.2.1.16, 42.2.1.36 and 42.2.1.37 (the latter being similar to those proposed by Mr Ferguson) to better articulate the rationale behind specifying a range of densities across and within each of the various residential areas; key reasons being to achieve a diversity of living accommodation in order to achieve a range of affordability, greater housing choice that appeals to a wider demographic, to avoid inefficient landuse by developers opting to undertake standard relatively large lot (e.g. 10/ ha) subdivision across entire areas; and to discourage homogeneity in subdivision design and in the consequent layout and form of dwellings;
 - (b) adding the need for CDPs to be submitted in relation to all commercial activities, residential, community activities, and visitor accommodation within R(HD)-E (reply Rule 41.4.7.5). This does not change the activity status but recognises that development will be of a medium to high density nature and that comprehensive planning at the outset is appropriate, particularly in the event that landuse precedes subdivision;
 - (c) adding the State Highway mitigation vegetation rule (reply Rule 41.4.12) as proposed by Mr Ferguson. This rule is generally consistent with the rules included in the Plan Change 44 decision. In my view the scope for this addition derives from those submissions that seek the reinstatement of the ODP open space areas, because the open spaces are being replaced by the R(HD-SH) areas in this location but the effects of this are mitigated by the planting rules;
 - (d) amending subdivision Rule 27.6.1 9 to require density to be shown at the time of subdivision, thereby triggering restricted discretionary status if the resultant density is higher than 1 unit per 380m²; and
 - (e) amending subdivision Rule 27.7.1 (Zone and Location Specific Standards) to require subdivision to be in accordance with a CDP in order to be deemed a controlled activity and, if it is not in accordance with a CDP then the subdivision becomes a restricted discretionary activity.
- **7.3** Regarding redraft Rule 41.5.16 (Building coverage), the Panel questioned the administrative difficulties arising from having a matter of discretion in relation

to "effects on... the character of an activity area". I have considered removing it, but I would prefer it be retained because limiting building coverage is a significant determinant in encouraging the development of a two storey character and treed environment with private open space as well as public spaces.

8. EDUCATION (E) ACTIVITY AREA

- 8.1 I have recommended increasing the area of land included within the notified E area to directly adjoin the Village Area, rather than have an open space strip between the two areas, to extend to the boundary of Maori Jack Road, and to slightly extend slightly to the west. This is shown on the Structure Plan.
- **8.2** To reaffirm, I do not recommend combining the Education and Jacks Point Village Activity Areas into a single enlarged Village Activity Area

9. RESPONSE TO EVIDENCE

9.1 In light of the extent of evidence that was presented on behalf of RCL (652) and the Jacks Point entities (referred to as Jacks Point Residential No. 2 et al in my S42A Report), for the assistance of the Panel, below I have summarised the extent to which that evidence has caused me to amend my recommendations.

RCL

- **9.2** I have carefully considered the evidence of Mr Wells, Mr Espie, Mr Trevathan, Mr White, and Mr Whiteman.
- **9.3** As a result, I have not changed my position on the reclassification of Lot 12 DP 364700 (the requested OSCRA) or in respect of the need to retain bulk and location standards for developments of a density less than 1/ 380m² or on sites greater than 380m². In respect of those standards the only one I recommend amending slightly, although not to the extent promoted by Mr Wells, is to clarify that only one internal setback of 4.5m and all others of 2m are required in the Hanley Downs residential areas, noting that the notified wording could be misconstrued as requiring 2 setbacks of 4.5m.

9.4 I consider this still provides adequate flexibility in design and discourages relatively large detached dwellings on small lots (e.g. 380m² - 450m²) and, conversely, encourages more dense typologies with connected garages/ accessory buildings or greater use of the medium density residential provisions, which provided it is required to be well executed through the restricted discretionary status, should result in higher quality development.

Jacks Point entities

- 9.5 I have carefully considered the evidence of Mr Ferguson, Mr Copeland, Mr Darby, Mr Te Paa, Mr Gousmett, Ms Pfluger, Mr Rider, Mr Thomson, and Mr Coburn. The following summary is limited to the key issues only.
- **9.6** The evidence has not caused me to change my position on the following matters, which is that:
 - (a) Homesites 58 and 59 within the notified FP-2 area are inappropriate;
 - (b) the whole of the area within the area identified as ONL through the joint witness statement dated 14 February 2017 and further determined by Dr Read following the hearing, should be classified as PHLPA;
 - (c) with the exception of R(HD)-F and R(HD)-G, the notified densities enabled in the Hanley Downs residential areas are appropriate; and
 - (d) the education area should remain as its own activity area and not be merged with the Jacks Point village.
- 9.7 I have changed my position, in that I now recommend:
 - (a) Homesites 36 to 56 within the notified FP-1 area are appropriate;
 - (b) the CDP required within the Village Area should be related to a consent for activities as well as buildings and that subsequent CDPs should be a restricted discretionary activity;
 - (c) a CDP should also be a requirement of development in the R(HD)-E area;
 - (d) subdivision should need to be in accordance with any approved CDP;
 - visitor accommodation in the Hanley Downs residential areas outside of R(HD)-E should be a full discretionary activity and it should remain a restricted discretionary activity in R(HD)-E;

- (f) the addition of R(HD-SH)-3 is appropriate in place of the notified EIC; and
- (g) a Rural Living Activity Area should replace the (HD)-Fb and R(HD)-G areas shown in the map tabled by Mr Te Paa presented at the hearing on 15 February 2017.

10. CONCLUSION

10.1 Overall, I consider that the revised chapter 41 as set out in **Appendix 1** (together with the revised chapter 27 as set out in **Appendix 2**) is the most appropriate way to meet the purpose of the RMA for the reasons variously set out above; the S 42A report; my evidence summary, and in the attached section 32AA evaluation.

Vicki Jones Consultant Planner 24 February 2017

APPENDIX 1 41 JACKS POINT ZONE

Key:

Recommend changes to notified chapter are shown in <u>red underlined text</u> for additions and red strike through text for deletions, Appendix 1 to Right of Reply dated 24 February 2017.

Recommend changes to notified chapter are shown in <u>underlined text</u> for additions and strike through text for deletions, Appendix 1 to s42A report, dated 17 January 2017.

41 Jacks Point Zone

41.1 Zone Purpose

The purpose of the Jacks Point Zone is to provide for residential, rural living, commercial, community and visitor accommodation in a high quality sustainable environment comprising residential areas, an education innovation campus, two mixed use villages, and a variety of recreation opportunities and community benefits including access to public open space and amenities.

The village areas and associated residential activities at Jacks Point will be sustainable in their nature, constituting mixed density development, best practice methods of waste disposal and longevity in their quality and built form. The preparation of development controls and non-regulatory design guidelines, in conjunction with provisions of the District Plan and other methods, will ensure provision for the social, economic and cultural wellbeing of the wider community, while also assisting in ecological enhancement and the seamless integration of the built and natural environment.

In addition, the zoning anticipates an 18-hole championship golf course, a luxury lodge, small-scale commercial activities, provision for community facilities, craft and winery activities, outdoor recreation and enhanced access to and enjoyment of Lake Wakatipu.

41.2 Objectives and Policies

41.2.1 Objective - Development of an integrated community, incorporating residential living activities, including well designed medium density housing opportunities, visitor accommodation, well designed community, and small-scale commercial activities, community activities, within a framework of open space and recreational amenities activities, while protecting the having appropriate regard for outstanding natural landscape, maintaining and enhancing public access, and having regard to visual amenity values of the open space areas., servicing, and public access issues.

Policies

- 41.2.1.1 Require building and activities to be located in accordance with Use a the Structure Plan (41.7) to establish the spatial layout of development within the zone and diversity of living and complementary activities in order to ensure that the following matters are takening into account:
 - Integration of activities and servicing;
 - The recognition and protection of ILandscape and amenity values;
 - Road, open space and trail networks;
 - Visibility from public places beyond the Jacks Point Zone State Highway 6 and Lake Wakatipu-

Queenstown Lakes District Council Proposed District Plan 2015, Right of Reply chapter 41, Appendix 1 41-1

Comment [MSOffice1]: Jacks Point Landowners (as defined in paragraph 9.6 of s42A report) (regarding commercially viable and appropriate scale and design)

Comment [MSOffice2]: Sally and Clive Geddes (540), Margaret Joan Williams (605), JPROA (765), Tim and Paula Williams (601), Alexander Schrantz (195), and Scope Resources (342).

Comment [MSOffice3]: RCL (632), Jacks Point Landowners, Margaret Joan Williams (605), Tim and Paula Williams (601).

Comment [MSOffice4]: Jacks Point Landowners, Sally and Clive Geddes (540), Tim and Paula Williams (601), Alexander Schrantz (195), Scope Resources (342), JPROA (765), Margaret Joan Williams (605).

Comment [MSOffice5]: Jacks Point Landowners, Sally and Clive Geddes (540), Tim and Paula Williams (601), Alexander Schrantz (195), and Scope Resources (342), Margaret Joan Williams (605).

Comment [MSOffice6]: Jacks Point Landowners, Sally and Clive Geddes (540), Tim and Paula Williams (601), Alexander Schrantz (195), Scope Resources (342), JPROA (765), Margaret Joan Williams (605).

Comment [MSOffice7]: Jacks Point Landowners, Sally and Clive Geddes (540), Tim and Paula Williams (601), Alexander Schrantz (195), and Scope Resources (342), Margaret Joan Williams (605).

Comment [MSOffice8]: Reverted back to the notified version as no scope to amend.

- 41.2.1.2 Ensure subdivision and development incorporates the roads, road connections, open space, access connections and trails design elements shown on the Structure Plan, namely roads, road connections, open space, access connections and trails.
- 41.2.1.3 Maintain and protect views into the site when viewed from the lake, and to maintain and protect views across the site to the mountain peaks beyond when viewed from public places beyond the Jacks Point Zone. the State Highway.
- 41.2.1.4 Ensure that residential development is not readily visible from the State Highway
- 41.2.1.5 Provide public access from the State Highway to the lake foreshore and to facilitate increased use and enjoyment of the margin and waters of Lake Wakatipu.
- 41.2.1.6 Provide for local biodiversity through:
 - The protection and enhancement of existing ecological values, in a holistic manner;
 - Reduction in grazing around wetland areas; and
 - The provision of links between grey shrublands, wetlands and the lakeshore escarpment, including indigenous vegetation links between Activity Areas where appropriate.
- 41.2.1.7 Ensure that development within the ecologically sensitive areas of the zone results in a net environmental gain.
- 41.2.1.8 Control the take-off and landing of aircraft within the zone.
- 41.2.1.9 Ensure that subdivision, development and ancillary activities within the Tablelands Landscape Protection Area maintain or enhance the character of the landscape.
- 41.2.1.10 Provide for farming and associated activities in the appropriate areas, while ensuring that development associated with those activities does not result in over domestication of the landscape and that residential amenity is not adversely affected.
- 41.2.1.11 Avoid all buildings in the Open Space Golf and Open Space Residential Amenity Activity Areas other than recreational buildings which are ancillary to an outdoor recreation activity that is occurring on the site and are of a low scale and design that is sympathetic to the landscape.
- 41.2.1.12 Enable mining activities in the Open Space Golf Activity Area only where the material extracted is to be used within the Jacks Point which contribute to the development of the Zone and only where the provided environmental effects are appropriately managed.
- 41.2.1.13 Provide a diversity of residential opportunities and housing typologies to suit a broad range of the community, including higher density housing in the villages, medium and low density housing in the residential areas, and <u>living accommodation</u>, including opportunities for farm and rural living at very low densities. density rural living within the Homesites and Rural Living Activity Area.
- 41.2.1.14 Recognise the Residential (Hanley Downs) Activity Area, and the Village Activity Area as being appropriate to accommodate residential development at a greater scale and intensity than elsewhere in the zone.
- 41.2.1.15 Enable medium density housing development within the established areas of Jacks Point where the scale and form of built development is appropriate to the character of the Activity Area
- 41.2.1.16 Enable a dominance of conventional low density residential development in the Residential - State Highway Activity Areas ((R(HD-SH) and (R(JP-SH)), while requiring that any conventional low density residential development in the Residential Activity Areas (((R(HD) and (R(JP)) be offset by higher density residential development and

Queenstown Lakes District Council Proposed District Plan 2015, Right of Reply chapter 41, Appendix1 41-2

Comment [MSOffice9]: Change in sentence order. Non substantive change.

Comment [MSOffice10]: Reverted back to the notified version as no scope to amend.

Comment [MSOffice11]: Non substantive for legibility only

Comment [MSOffice12]: Jacks Point Landowners, Sally and Clive Geddes (540), Alexander Schrantz (195), Scope Resources (342), and Tim and Paula Williams (601), Margaret Joan Williams (605), JPROA (765).

Comment [MSOffice13]: Jacks Point Landowners, Sally and Clive Geddes (540), Tim and Paula Williams (601), Margaret Joan Williams (605), JPROA (765).

Comment [MSOffice14]: Jacks Point Landowners, Sally and Clive Geddes (540), Alexander Schrantz (195), Scope Resources (342), and Tim and Paula Williams (601), Margaret Joan Williams (605), JPROA (765).

Comment [MSOffice15]:

Comment [MSOffice16]: RCL (632), Sally and Clive Geddes (540), Alexander Schrantz (195), Scope Resources (342), and Tim and Paula Williams (601), Margaret Joan Williams (605).

Comment [MSOffice17]: Jacks Point Landowners, Sally and Clive Geddes (540), Alexander Schrantz (195), Scope Resources (342), Tim and Paula Williams (601), Margaret Joan Williams (605), JPROA (765).

Comment [MSOffice18]: Sally and Clive Geddes (540), Alexander Schrantz (195), Scope Resources (342), and Tim and Paula Williams (601), Margaret Joan Williams (605).

Comment [MSOffice19]: RCL (632)

common open spaces in order to achieve efficient use of land and infrastructure, a range of typologies, and greater affordability.

- 41.2.1.17 Enable the development of education, business innovation and associated activities within the Education Innovation Campus and day care facilities within the Education Activity Area and encourage this to be laid out and designed in a manner that integrates with and contributes positively to the adjoining Jacks Point village and Open Space activity areas., subject to achieving a high standard of urban design.
- 41.2.1.18 Ensure the visual impacts of subdivision and development within the Residential State Highway and Education Innovation Campus Activity Areasere-is appropriately mitigated through landscaping and the provision of open space.
- 41.2.1.17 Provide for farming and rural living in the Farm Preserve Activity Area to enable continued rural land management together with providing a greater diversity of lot sizes that retains rural amenity and protects landscape values, while ensuring that:
 - within the Farm Preserve 1 Activity Area, subdivision and development incorporates mechanisms for the protection and management of open space and native vegetation.
 - within the Farm Preserve 2 Activity Area, buildings are not visible from Lake Wakatipu and State Highway 6.
- 41.2.1.19 **41.2.1.17** Enable the Jacks Point Village Activity Area to develop as a the vibrant mixed use hub for of the Jacks Point Zone, comprising a range of activities including high density and medium density residential housing, a small-local shopping centre that services the needs of Jacks Point residents and provides a small amount of destination shopping, office space, visitor accommodation, education facilities, community activities, healthcare, commercial recreation activity, and technology and innovation-based business.
- 41.2.1.20 41.2.1.18 Enable commercial activities along or near primary roads within the Residential (Hanley Downs) Activity Area, designed to primarily service the needs of the local Hanley Downs residents community, where they can locate along or near primary roads.
- 41.2.1.21 41.2.1.19 Enable commercial and community activities and visitor accommodation, provided residential amenity, health, and safety are protected or enhanced through:
 - Compatible hours of operation and noise;
 - A high standard of building design;
 - The location and provision of open space, buffers and setbacks;
 - Appropriate landscape mitigation;
 - The design of vehicle access and car parking; and
 - An appropriate scale of activity and form of building development.
- 41.2.1.22 41.2.1.20 Use residential development controls to protect privacy and amenity, provide access to sunlight, achieve design cohesion and to provide appropriate opportunities for outdoor living.
- 41.2.1.23 41.2.1.21 Provide for medium density and small lot housing subject to ensuring the scale and form of built development provides an appropriate standard of residential amenity and design.
- 41.2.1.24 41.2.1.22 Avoid industrial activities.
- 41.2.1.25 41.2.1.23 Provide for the development of lakeside activities in the Homestead Bay area, in a manner which complements and enhances amenity values.

Queenstown Lakes District Council Proposed District Plan 2015, Right of Reply chapter 41, Appendix1 41-3

Comment [SG20]: Further clarification as to the reasoning behind providing a lower threshold as well as an upper threshold, at the request of the Panel.

Comment [MSOffice21]: Otago Polytechnic (757), the Ministry of Education (524), Jacks Point Landowners, Sally and Clive Geddes (540), Tim and Paula Williams (601), Margaret Joan Williams (605), JPROA (765).

Comment [MSOffice22]: Sally and Clive Geddes (540), Alexander Schrantz (195), Scope Resources (342), Tim and Paula Williams (601), Margaret Joan Williams (605), JPROA (765).

Comment [MSOffice23]: Jacks Point Landowners, Sally and Clive Geddes (540), Alexander Schrantz (195), Scope Resources (342), Tim and Paula Williams (601), Margaret Joan Williams (605), JPROA (765).

Comment [MSOffice24]: Jacks Point Landowners, Sally and Clive Geddes (540), and Tim and Paula Williams (601), Margaret Joan Williams (605).

Comment [MSOffice25]: Improved certainty/ removal of ambiguity.

Comment [MSOffice26]: Jacks Point Landowners, Sally and Clive Geddes (540), and Tim and Paula Williams (601), Margaret Joan Williams (605).

Comment [MSOffice27]: Improved certainty/ removal of ambiguity.

Comment [MSOffice28]: Jacks Point Landowners, Sally and Clive Geddes (540), and Tim and Paula Williams (601). Margaret Joan Williams (605).

Comment [MSOffice29]: Jacks Point landowners, insofar as this will help to enable the commercial viability of the Jacks Point village

- 41.2.1.26 41.2.1.24 Ensure substantial native revegetation of the lake foreshore and open spaces within Homestead Bay and Home site activity areas within the Tablelands Landscape Protection Area.
- 41.2.1.27 41.2.1.25 Provide safe and efficient road access from State Highway 6.
- 41.2.1.26 Ensure provision of integrated servicing infrastructure, including roading and 41.2.1.28 vehicle access.
- 41.2.1.29 41.2.1.27 Ensure an adequate level of sewage disposal, water supply and refuse disposal services are provided which do not adversely affect water guality or quantity or other environmental values.
- 41.2.1.30 41.2.1.28 Ensure that the visual impacts of development within the Village and Education Activity Areas are avoided or appropriately mitigated through landscaping, building design, and the provision of open space, such that ones' appreciation of the broader landscape is not adversely affected.
- 41.2.1.29 Encourage high quality urban design throughout the villages by: 41.2.1.31
 - a. Requiring all subdivision and development to be in accordance with an approved Comprehensive Development Plan, which shall establish the layout of open space, built form, roading patterns, pedestrian and cycle access, and carparking; the landuses enabled with the buildings; the streetscape design; and design controls in relation to buildings and open space and an appropriate legal mechanism to ensure their implementation
 - b. requiring the street and block layouts and the bulk, location, and design of buildings to minimise the shading of public spaces and to avoid the creation of wind tunnels;
 - c. encouraging generous ground floor ceiling heights for commercial buildings that are relatively consistent with others in the village; and
 - d. encouraging the incorporation of parapets, corner features for landmark sites, and other design elements in order to achieve a positive design outcome by providing for a generous 3 storey building height in the Jacks Point village and generous 2 storey commercial development in the Homestead Bay village.
- 41.2.1.32 Recognise the important contribution that the open space areas that adjoin the residential and village areas make to the identity, character, amenity, and outlook for residents and visitors.
- Ensure subdivision and development complies with the Structure Plan in order to achieve 41.2.1.33 a diversity of residential opportunities and a range of complementary activities; recognition of landscape and amenity values; connected roads, open space, and trail networks; and the integration of activities and servicing.
- Avoid subdivision and development of the Peninsula Hill Landscape Protection Area that 41.2.1.34 does not protect, maintain, or enhance the outstanding natural character of the Area, while recognising that arable and pastoral farming of the area may necessitate the development of farm buildings within the Area.
- Ensure that subdivision and development adjacent to the Peninsula Hill Landscape 41 2 1 35 Protection Area will not degrade the landscape quality, character and visual amenity of the Peninsula Hill Landscape Protection Area
- Maintain or enhance the character and amenity values that exist in the established Jacks 41.2.1.36 Point Residential activity areas as at the date of notification of this District Plan, including the high standard of design and landscape elements incorporated into communal open space areas, transport corridors and private lots.
- Enable the subdivision layouts and building designs within the Hanley Downs and 41.2.1.37 Homestead Bay residential activity areas to differ from the Jacks Point residential areas

Comment [MSOffice30]: Non substantive for legibility only.

Comment [MSOffice31]: Improved certainty/ removal of ambiguity

Comment [MSOffice32]: Jacks Point andowners, Sally and Clive Geddes (540), and Tim and Paula Williams (601), Margaret Joan Williams (605)

Comment [MSOffice33]: Jacks Point Landowners, Sally and Clive Geddes (540), and Tim and Paula Williams (601), Margaret Joan Williams (605)

Comment [MSOffice34]: Jacks Point Landowners, Sally and Clive Geddes (540), Alexander Schrantz (195), Scope Resources (342), Tim and Paula Williams (601), Margaret Joan Williams (605), JPROA (765).

Comment [MSOffice35]: Jacks Point Landowners, Sally and Clive Geddes (540), Alexander Schrantz (195), Scope Resources (342), Tim and Paula Williams (601), Margaret Joan Williams (605), JPROA (765). To better support rule 41.4.7 regarding the requirement to provide a CPD

Comment [MSOffice36]: Jacks Point Residential No. 2 et al (762), Sally and Clive Geddes (540), Tim and Paula Williams (601), Margaret Joan Williams (605), and Jacks Point Landowners (as encouraging quality development will improve commercial viability and will help to achieve an quality outcome as encouraged through the ODP outline plan approval process).

Comment [MSOffice37]: Jacks Point Landowners, Sally and Clive Geddes (540). Tim and Paula Williams (601). Alexander Schrantz (195), Scope Resources (342), JPROA (765), Margaret Joan Williams (605)

Comment [MSOffice38]: Jacks Point Landowners, Sally and Clive Geddes (540), Tim and Paula Williams (601), Alexander Schrantz (195), Scope Resources (342), JPROA (765), Margaret Joan Williams (605).

Comment [MSOffice39]: Jacks Point Landowners, Sally and Clive Geddes (540), Tim and Paula Williams (601), Alexander Schrantz (195), Scope Resources (342), JPROA (765), Margaret Joan Williams (605)

Comment [MSOffice40]: Placeholde only; subject to those being accepted in the mapping hearing

Queenstown Lakes District Council Proposed District Plan 2015, Right of Reply chapter 41, Appendix1 41-4



providing that the unifying elements of the Structure Plan are adhered to such as the provisions of open space areas.

41.3 Other Provisions and Rules

41.3.1 District Wide

Attention is drawn to the following District Wide chapters. All provisions referred to are within Stage 1 of the Proposed District Plan, unless marked as Operative District Plan (ODP).

| 1 Introduction | 2 Definitions | 3 Strategic Direction |
|--|---|--|
| 4 Urban Development | 5 Tangata Whenua | 6 Landscapes |
| 24-Signs (18 Operative DP) | 25 -Earthworks (22 Operative DP) | 26 Historic Heritage |
| 27 Subdivision | 28 Natural Hazards | 29 T ransport (14 <u>Operative</u> <u>DP</u>) |
| 30 <u>Energy and Utilities and</u> Renewable Energy | 31 —Hazardous Substances (16 <u>Operative DP</u>) | 32 Protected Trees |
| 33 Indigenous Vegetation | 34 Wilding Exotic Trees | 35 Temporary Activities and Relocated Buildings |
| 36 Noise | 37 Designations | Planning Maps |

41.3.2 Clarification

Advice notes

- 41.3.2.1 References to the Structure Plan and to Activity Areas are references to the Jacks Point Zone Structure Plan and the Activity Areas identified on that Structure Plan.
- 41.3.2.2 Earthworks undertaken for the development of land associated with any subdivision shall be governed by Chapter 27: Subdivision and Development.
- 41.3.2.3 A permitted activity must comply with all the rules listed in the activity and standards tables, and any relevant district wide rules.
- 41.3.2.4 Where an activity does not comply with a rule or standard the activity status identified by the Non-Compliance Status column shall apply. Where an activity breaches more than one Standard, the most restrictive status shall apply to the Activity.

^{41.3.2.5} The following abbreviations are used within this Chapter.

| Р | Permitted | С | Controlled |
|----|--------------------------|----|---------------|
| RD | Restricted Discretionary | D | Discretionary |
| NC | Non Complying | PR | Prohibited |

General Rules

41.3.2.6 The existence of a farm building either permitted or approved by resource consent under rules 41.2.5.21 shall not be considered the permitted baseline for residential or other non-farming activity development within the Rural Zone.

Comment [MSOffice41]: Jacks Point Landowners, Sally and Clive Geddes (540), Tim and Paula Williams (601), JPROA (765), Margaret Joan Williams (605).

Comment [SG42]: Drafting only for consistency with the rest of the PDP

Comment [MSOffice43]: Consistenc y only with other chapters.

Comment [MSOffice44]: Jacks Point Landowners, Sally and Clive Geddes (540), Alexander Schrantz (195), Scope Resources (342), Tim and Paula Williams (601), Margaret Joan Williams (605), and JPROA (765).

Queenstown Lakes District Council Proposed District Plan 2015, Right of Reply chapter 41, Appendix1 41-5

Comment [MSOffice45]: Added for improved clarification. No substantive change.

41.3.2.7 Where provisions refer to the structure plan, this shall be taken to mean the Structure plan contained in Rule 41.7 and Standard 41.5.1 - Structure Plan

41.4 Rules – Activities

| Table 1 | Activities Located Within the Jacks Point Zone | Activity Status | |
|---------|--|--------------------|--|
| 41.4.1 | Activities that are not listed in this table and comply with all standards | Р | |
| 41.4.2 | Educational and Day Care Facilities | С | |
| | Educational and Day Care Facilities within the (E) and R(HD) Activity Areas. | | |
| | Control is reserved to all of the following: | | Comment [MSOffice46]: Jacks |
| | Location and external appearance of buildings. | | Point Residential No.2 Ltd et al (762). Non substantive and to improve legibility and consistency with other |
| | Setback from roads. | | chapters of the PDP. |
| | Setback from internal boundaries. | | |
| | Traffic generation, access and parking, including effects on the safety and efficiency of the State Highway 6 road network at any intersections with the Jacks Point Zone. | | Comment [MSOffice47]: Jacks Point |
| | Outdoor living space. | | Residential No. 2 (762), RCL (855), NZTA (719), Scope Resources (342), and the Jardine Family Trust and |
| | Street scene including landscaping. | | Remarkables Station Limited (715). |
| | Enhancement of ecological and natural values. | | |
| | • Provision for walkways, cycle ways and pedestrian linkages. | | Comment [MSOffice48]: Non |
| | Noise. | | substantive - typographical correction only |
| | Infrastructure and servicing, including traffic effects. | | |

Queenstown Lakes District Council Proposed District Plan 2015, Right of Reply chapter 41, Appendix1 41-6

| Table 1 | Activities | Located Within the Jacks Point Zone | Activity Status | | |
|---------|--------------|---|--|---|--|
| 41.4.3 | Buildings | | | | |
| | 41.4.3.1 | Building <u>s</u> (including the addition, alteration or construction of buildings) located within the Lodge Activity Areas (L). | G <u>RD</u> | | |
| | Control is r | reserved Discretion is restricted to all of the following: | | | Comment [MSOffice49]: Jacks Poir |
| | | • The external appearance of buildings with respect to the effect on visual and landscape values of the area. | | | Residential No.2 Ltd et al (762). Non substantive and to improve legibility and consistency with other chapters of the PDP. |
| | | Infrastructure and servicing. | | | |
| | | Associated earthworks and landscaping. | | | |
| | | Access and parking. | | | |
| | | Bulk and location. | | | |
| | | Exterior lighting. | | | |
| | | Any development controls and design guidelines. | | | Comment [MSOffice50]: QLDC |
| | 41.4.3.2 | Residential buildings located within the Homesite (HS) and <u>Rural Living (RL)</u> Activity Areas (HS Activity Areas), with <u>Council's control reserved to the matters listed above in Rule</u> 41.4.3.1 (Lodge Area) and, in addition: | С | | (383) Comment [MSOffice51]: Sally and Clive Geddes (540), Margaret Joan Williams (605), JPROA (765), Tim and Paula Williams (601), Alexander |
| | and adja | The protection and enhancement of Wetland areas within and adjacent to the site in the Homesite Activity Area. | | | Schrantz (195), and Scope Resources (342). |
| | | Any effects on the ability to implement and maintain the comprehensive vegetation plan required at the time of subdivision and to protect existing native vegetation in the Rural Living Activity Area | | | Comment [MSOffice52]: Jacks Poi |
| | 41.4.3.3 | Except in the Lake Shore Landscape Protection Area-as provided for in 41.4.34.5 and 41.4. 34.8, recreation buildings ancillary to outdoor recreation activity within the Open Space Golf- and Open Space Residential Amenity, and Open Space | H <mark>.4. 34.8</mark> , recreation buildings activity within the Open Space tial Amenity , and Open Space | | Landowners, Sally and Clive Geddes (540), Alexander Schrantz (195), Sco Resources (342), Tim and Paula Williams (601), Margaret Joan William (605), and JPROA (765), including ROR amendments |
| | | Landscape Activity Areas, with Council's control reserved to the matters listed in Rule 41.4.3.1 (Lodge) 3.4 (farm buildings). | | | Comment [MSOffice53]: Consister y only |
| | 41.4.3.4 | Except as provided for in (41.4.3.<u>5</u> and 41.4.3.64) below, farm buildings located within the FP-1 and FP-2 <u>Open Space</u> Landscape Activity Area. | e | | Comment [MSOffice54]: Jacks Po Landowners, Sally and Clive Geddes (540), Alexander Schrantz (195), Sco Resources (342), Tim and Paula Williams (601), Margaret Joan Willian |
| | | Control is reserved to all of the following: | | | (605), and JPROA (765), including ROR amendments. |
| | | The external appearance of buildings with respect to the offect on visual and landscape values of the area. | | | Comment [MSOffice55]: Jacks Po Landowners, Sally and Clive Geddes (540), Alexander Schrantz (195), Sco Paseures (242) Tim and Paula |
| | | Infrastructure and servicing. | | | Resources (342), Tim and Paula Williams (601), Margaret Joan Willian (605), and JPROA (765). |
| | | Associated earthworks and landscaping. | | | The provisions have been amended the consistent with the rural zone and, as such, farm buildings that meet the |
| | | Access and parking. | | \ | standard in 41.5.21 are now permittee |
| | | Bulk and location. | | | Comment [MSOffice56]: Jacks Po Residential No.2 Ltd et al (762). Non substantive and to improve legibility |

| Table 1 | Activities Located Within the Jacks Point Zone | Activity Status | |
|---------|---|---|----------------------------|
| | Extorior lighting. Visibility of the building from State Highway 6 and Wakatipu. | id Lako | |
| | 41.4.3.3 Except as provided for in (41.4.3.4) below, any residential the FP-2. Activity Area and any visitor accommodation a within the FP-1 or FP-2 Activity Areas. | Activity Landowners, Sally and Clive Gedd (540), Alexander Schrantz (195), S RD Resources (342), Tim and Paula Williams (601), Margaret Joan Wil | ddes Scope |
| | Discretion is restricted to all of the following: The matters listed in clause (41.4.3.2) above. The appropriateness of any mitigation and its imp the character of the landscape. | pact on | |
| | 41.4.3.5 Farm buildings and recreation buildings ancillary to o recreation activity within the Peninsula Hill Land Protection Area and Highway Landscape Protection Area. | hdscape a. | |
| | 41.4.3.6 Farm buildings within the Lake Shore Landscape Protection of the Open Space Landscape Activity Area. | Comment [MSOffice58]: The provisions have been amended to | |
| | 41.4.3.5 41.4.3.7 Any building within the Peninsula Hill Land Protection Area other than farm buildings (which are s instead to Standard 41.5.21), and recreation buildings ar to outdoor recreation activity within the Peninsul Landscape Protection Area , Lake Shore Land Protection Area or Highway Landscape Protection identified on the Structure Plan. | Indscape subject ancillary ula Hill ndscape n AreaDconsistent with the rural zone and, such, farm buildings that meet the standard in 41.5.21 are now perm and if not, they are restricted discretionary.Jacks Point Landowners, Sally and Clive Geddes (540), Alexander Schrantz (195), Scope Resources | d, as e nitted nd |
| | 41.4.3.6 Any building ether than farm buildings within the Lake Sho Landscape Protection Area other than farm buildings in the classified as Open Space Landscape Area (which are sub instead to Standard 41.5.21). | hat part | |
| | 41.4.3.7 Any building within the Highway Landscape Protection Are other than farm buildings in that part classified as Open Sp Landscape Area (which are subject instead to standard 41 and recreation buildings ancillary to outdoor recreation act enabled in that part classified as Open Space Golf Area w the Highway Landscape Protection Area. | Space 41.5.21) ctivity within Comment [MSOffice59]: Jacks Landowners, Sally and Clive Gedd (540), Alexander Schrantz (195), S Resources (342), Tim and Paula | ddes Scop |
| | 41.4.3.8 Any building within the Open Space Golf Activity Area outs the Highway and Lakeshore and Peninsula Hill Landscape Protection Areas other than recreation buildings ancillary to outdoor recreation activity within the Open Space Golf Act Area outside the Highway Lakeshore Landscape Protection Areas. | De De / to non complying stems from the submissions to reinstate the ODP provisions, which include Rule 12.2.3.5(vii) which makes any built not in accordance with the Structu | dings 5 iilding: |
| | 41.4.3.9 Within the BFA any boat ramp, jetty, breakwater or other buildings and associated parking and boat trailer parking.Discretion is restricted to all of the following: | | ddes Scop |
| | Effects on natural character.Effects on landscape and amenity values. | (605), and JPROA (765). Comment [MSOffice61]: Jacks Point Residential No.2 Ltd et al (7 Non substantive and to improve legibility and consistency with other | ks 762). |

| Table 1 | Activities Located Within the Jacks Point Zone | Activity Status | | |
|---------|---|----------------------|---|--|
| | | | | |
| | Effects on public access to and along the lake margin. | | | |
| | External appearance, colours and materials. | | | |
| | Location. | | | |
| | 41.4.3.10 Buildings within the Village Activity Areas, provided the application is accompanied by a Comprehensive Developme Plan or is in accordance with an approved Comprehensi | | | |
| | Development Plan, which is sufficiently detailed to enable the matters of control listed below to be fully considered. | <u>10</u> | | |
| | <u>Control is reserved to the following: The bulk, location an external appearance of buildings and associated carparkin including the creation of active frontages adjacent to rea- and public spaces.</u> | g. | | |
| | The layout and orientation of streets, lanes, open space and carparking and the provision of cycle and pedestric links. | | | |
| | Infrastructure and servicing including traffic generation at effects on the state highway arising from the density and rr of uses being proposed. | | | |
| | The adequate provision of storage and loading/ serviciting areas. | jā | | |
| | The density and location of residential activity. | | | |
| | Landscaping. | | | |
| | <u>41.4.3.10 Buildings within the Village Activity Area, which are not</u> accompanied by a Comprehensive Development Plan or are in accordance with an approved Comprehensive Development Plan. | <u>RD</u> | | |
| | Discretion is restricted to the matters listed above in Ru | le | | Comment [MSOffice62]: Jacks Point |
| 41.4.4 | Outdoor Swimming Pools and Tennis Courts | С | | Landowners, Sally and Clive Geddes (540), Tim and Paula Williams (601), |
| | 41.4.4.1 Any tennis court (including fencing) located within the smaller of the two Lodge Areas and any outdoor swimming pool (includin fencing) located within the Tablelands Landscape Protection Area (except spa pools less than 9m ² and located within any | | | Margaret Joan Williams (605) insofar as this rule is intended to retain the design control that exists in the ODP. |
| | Homesite or Lodge Activity Area) provided: | | | substantive for legibility only |
| | a. The tennis court surfaces are either dark green or grey colour; and | <u>in</u> | Landowners, Sally and Cliv (540), Margaret Joan Willia JPROA (765), Alexander S | Comment [MSOffice64]: Jacks Point Landowners, Sally and Clive Geddes (540), Margaret Joan Williams (605), JPROA (765), Alexander Schrantz (195), Scope Resources (342), and Tim |
| | b. <u>Any tennis court fencing is chain mesh or similar and grey</u> <u>colour'.</u> | <u>in</u> | | and Paula Williams (601). These submissions indirectly seek the reinstatement of RD status for tennis |
| | Control is reserved to all of the following: | | | courts rather than relaxation of the rules. The recommended provisions strengthen the notified PDP provisions. |
| | Associated earthworks and landscaping. | | | Comment [MSOffice65]: Jacks |
| | Colour. | | | Point Residential No.2 Ltd et al (762). Non substantive and to improve legibility and consistency with other chapters of the PDP. |

| Table 1 | Activities | Located Within the Jacks Point Zone | Activity Status | | | |
|---------|---|---|------------------------|--|---|--|
| | | | Clarce | | | |
| | | Fencing, including any glare resulting from the location and orientation of glass pool fencing. | | | Comment [MSOffice66]: Jacks Point | |
| | | any development controls and design guidelines. | | | Landowners, Sally and Clive Geddes (540), Alexander Schrantz (195), Scope Resources (342), Tim and Paula | |
| | <u>41.4.4.2</u> | Any tennis court (including fencing) located within the smaller of the two Lodge Areas and any outdoor swimming pool (including fencing) located within the Tablelands Landscape Protection | <u>RD</u> | | Williams (601), Margaret Joan Williams (605), JPROA (765). | |
| | | Area that does not comply with Rule 41.4.4.1(a) and 41.4.4.1 (b) and discretion is restricted to those matters listed in Rule | | | Comment [MSOffice67]: Non substantive for legibility only | |
| | 41.4.4.3 | 41.4.4.1. Except as provided for in (41.4.4.1 and 41.4.4.2) , any outdoor tennis court located within the Tablelands Landscape Protection <u>Area</u> Activity Area. | NC | | Comment [MSOffice68]: Jacks Point Landowners, Sally and Clive Geddes (540), Alexander Schrantz (195), Scope Resources (342), and Tim and Paula Williams (601), Margaret Joan Williams (605), JPROA (765). | |
| 41.4.5 | Mining | | חס | | Comment [MSOffice69]: Consequen | |
| 41.4.3 | Within any the Open Space Golf or Farm Preserve Activity Areas the mining of rock and aggregate and/or gravel, for use anywhere within the Jacks Point Zone | | <u>RD</u> | | tial amendment Comment [MSOffice70]: Non substantive for legibility only | |
| | Discretion is restricted to all of the following: | | | | | |
| | Dust. | | | | | |
| | Noise. | | | | | |
| | Traffic. | | | | | |
| | Hours of operation. | | | | | |
| | Effects on landscape and amonity values. | | | | Comment [MSOffice71]: Jacks Point Landowners, Sally and Clive Geddes | |
| 41.4.6 | Medium D | Medium Density Residential Development | | | (540), Alexander Schrantz (195), Scope Resources (342), Tim and Paula | |
| | 41.4.6.1 | Within the R(HD) A – E <u>, and R(HD-SH)-1</u> , and <u>R(HD-SH)-3</u> Activity Areas, any residential activity which results in either: | C-<u>RD</u> | | Williams (601), Margaret Joan Williams (605), and JPROA (765). | |
| | | a. three or more attached residential units; or | | | | |
| | | b. a density of more than one residential unit per 380 m ² of net site area. | | | | |
| | Control is reserved Discretion is restricted to all of the following: | | | | Comment [MSOffice72]: Jacks Point Residential No.2 Ltd et al (762). Non | |
| | | External appearance. | | | substantive and to improve legibility and consistency with other chapters of the PDP. | |
| | | Access and car parking. | | | | |
| | | Traffic generation effects, including effects on the safety and efficiency of the State Highway 6 road network at any intersections with the Jacks Point Zone. | | | Comment [MSOffice73]: Jacks Point | |
| | | Associated earthworks. | | | Residential No. 2 (762), RCL (855), NZTA (719), Scope Resources (342), and the Jardine Family Trust and | |
| | | Landscaping. | | | Remarkables Station Limited (715). | |
| | | • Effects on adjacent sites that are not part of the medium density residential development being applied for. | | | | |

| Table 1 | Activities Located Within the Jacks Point Zone | Activity Status | | |
|---------|---|--------------------|-----------------------|--|
| | Bulk and location. Legal mechanisms proposed in relation to building bulk and location. 41.4.6.2 Within the R(JP) 1 - 3 and R(JP-SH) 4 Activity Areas any residential activity which results in either: a. three or more attached residential units: or. b. a density of more than one residential unit per 380 m² of ne site area. Discretion is restricted to all of the following: External appearance. Residential amenity values. Access and car parking. Associated earthworks. | - | | Comment [MSOffice74]: RCL (632) nsofar as this is a consequential amendment to recommending MDR be exempt from internal setbacks and the elaxation of recession plane rules. |
| | Associated earthworks. Landscaping. Effects on adjacent sites that are not part of the medium density residential development being applied for. Bulk and location. Legal mechanisms proposed in relation to building bulk and location. 41.4.6.3 Except that this rule shall not apply to: a. A single residential unit on any site contained within a separate computer frechold register. | 1 | ii e r | Comment [MSOffice76]: RCL (632) nsofar as this is a consequential amendment to recommending MDR be exempt from internal setbacks and the elaxation of recession plane rules. |
| 41.4.7 | b. Residential units located on sites smaller than 550380 m created pursuant to subdivision rules 27.6.1 or 27.7.11.3. Commercial Activities, Community Activities and Visitor | | F e 2 s s | Comment [MSOffice77]: RCL (632). Non substantive. This exemption is unnecessary as Rule 11.4.6 would not be triggered for a single dwelling unless it is on a site smaller than 380m ² and that scenario is already exempt through 41.4.6.3.b) |
| | Accommodation 47.4.7.1 Commercial activities and community activities located within the EIC Activity Area, including the addition, alteration or construction of associated buildings. | e | Č | Comment [MSOffice78]: RCL (632), Jacks Point Landowners, Sally and Clive Geddes (540), and Tim and Paula Williams (601). |
| | Control is reserved to all of the following: Location, scale and external appearance of buildings. Setback from roads. Setback from internal boundaries. Traffic generation. | | | |

| Table 1 | Activities Located Within the Jacks Point Zone | Activity Status | |
|---------|---|--------------------|---|
| | | | |
| | Vehicle access, street layout and car parking. | | |
| | Street scene including landscaping. | | |
| | Enhancement of ecological and natural values. | | |
| | Provision for walkways, cycle ways and pedestrian linkages. | | |
| | Scale of the activity. | | |
| | • Noise. | | |
| | Hours of operation. | | |
| | State Highway Mitigation in the locations shown on the Structure Plan. | | Comment [MSOffice79]: Sally and |
| | Village Activity Area | | Clive Geddes (540), Scope Resources (342), Tim and Paula Williams (601), and Margaret Joan Williams (605). |
| | 41.4.7.1 Any commercial, community, residential or visitor accommodation | <u>C</u> | |
| | activity within the Jacks Point or Homestead Bay Village Activity Areas, including the addition, alteration or construction of | | |
| | associated buildings, provided the application is accompanied by a | | |
| | Comprehensive Development Plan or is in accordance with an approved Comprehensive Development Plan, which applies to the | | |
| | whole of the relevant Village Activity Area and is sufficiently detailed | | |
| | to enable the matters of control listed below to be fully considered. | | |
| | Control is reserved to the following: | | |
| | The layout and orientation of built form, open spaces, roading pattern, car parking, and pedestrian and cycle access. | | |
| | The bulk, location and external appearance of buildings and associated including the creation of active frontages adjacent to | | |
| | roads and public spaces. | | |
| | The density and location of any proposed residential activity. | | |
| | <u>The location of any proposed commercial and community</u> activity. | | |
| | Landscaping. | | |
| | <u>Streetscape design.</u> | | |
| | The formulation of design controls in relation to buildings, open | | |
| | space, and streetscapes and an appropriate legal mechanism to ensure their implementation. | | |
| | Infrastructure and servicing, including traffic generation and | | |
| | effects on the safety and efficiency of the State Highway 6 road network at any intersections with the Jacks Point Zone. | | Commont [MSOffice90], Joaks Deint |
| | | | Comment [MSOffice80]: Jacks Point Residential No. 2 (762), RCL (855), |
| | The adequate provision of storage and loading/ servicing areas. | | NZTA (719), Scope Resources (342), and the Jardine Family Trust and Remarkables Station Limited (715) |
| | 41.4.7.2 Any commercial, community, or visitor accommodation activity | <u>RD</u> | Comment [MSOffice81]: SG only - |
| | within the within the Jacks Point or Homestead Bay Village Activity Areas, including the addition, alteration or construction | | removed res as beyond |
| | Addition of construction of construction | | |

Queenstown Lakes District Council Proposed District Plan 2015, Right of Reply chapter 41, Appendix141-12

| Table 1 | Activities | Located Within the Jacks Point Zone | Activity Status | 1 | |
|---------|------------|--|--------------------|---|--|
| | | of associated buildings, which is undertaken in the absence of a resource consent having been granted under Rule 41.4.7.1 or which is not in accordance with a Comprehensive Development Plan approved as part of a resource consent under Rule 41.4.7.1. | | | |
| | 41.4.7.3 | The use and development of land within the JP(V) Activity Area having more than one resource consent in effect at any one time in respect to Rule 41.4.7.1 | RD | | Comment [MSOffice88]: Missing from earlier version |
| | | Discretion is restricted to the matters of control listed in 41.4.7.1 but only in relation to those aspects of the Comprehensive Development Plan proposal that differ from that already granted under Rule 41.4.7.1. | | | Comment [MSOffice82]: Jacks Point |
| | R(HD) and | d R(SH-HD) Activity Areas | RD | | Landowners, Sally and Clive Geddes (540), Tim and Paula Williams (601), Margaret Joan Williams (605) insofar as |
| | 41.4.7.4 | Commercial activities, <u>and</u> community activities and visitor accommodation, located within the R(HD)- <u>A-D</u> and R(SH-HD) <u>1-</u> <u>3</u> Activity Areas, including the addition, alteration or construction of associated buildings. | | | this rule is intended to retain the design control that exists in the ODP through the controlled status of the buildings and the requirement to lodge an Outline Development Plan. |
| | | Discretion is restricted to all of the <u>following</u>: matters listed in | | | Comment [MSOffice83]: Re- numbered. |
| | | clause 41.4.7.1 above. Location, scale and external appearance of buildings. | | | Comment [MSOffice84]: Jacks Point Residential No.2 Ltd et al (762). Non substantive and to improve legibility |
| | | Setback from roads. | | | and consistency with other chapters of the PDP. |
| | | Setback from internal boundaries. | | 1 | |
| | | Traffic generation, including traffic generation and effects on the safety and efficiency of the State Highway 6 road network at any intersections with the Jacks Point Zone. | | | Comment [MSOffice85]: Jacks Point |
| | | Vehicle access, street layout and car parking. | | | Residential No. 2 (762), RCL (855), NZTA (719), Scope Resources (342), and the Jardine Family Trust and |
| | | Street scene including landscaping. | | | Remarkables Station Limited (715) |
| | | Enhancement of ecological and natural values. | | | |
| | | • Provision for walkways, cycle ways and pedestrian linkages. | | | |
| | | Scale of the activity. | | | |
| | | <u>Noise.</u> | | | |
| | | Hours of operation. | | | |
| | | State Highway Mitigation in the locations shown on the Structure Plan. | | | Comment [MSOffice86]: Consequen |
| | 41.4.7.5 | Commercial activities, community activities, and visitor accommodation located within the R(HD)-E Activity Area, including the addition, alteration or construction of associated buildings, provided the application is accompanied by a Comprehensive Development Plan or is in accordance with an approved Comprehensive Development Plan, which applies to the whole R(HD)-E Activity Area and is sufficiently detailed to | <u>KU</u> | | tial amendment as a result of deleting 41.4.7.1 Comment [MSOffice87]: Re- numbered as a result of deleting notified rule 41.4.7.1. |

| Table 1 | Activities Located Within the Jacks Point Zone | | ctivity tatus | |
|---------|--|---|------------------|--|
| | enable the matters of discretion to be fully Discretion is restricted to the matters liste | | | |
| | above. | | | |
| | | | | |
| 41.4.8 | Sale of Liquor Premises licensed for the sale of liquor (including both licenses). | h off-licenses and on- | | |
| | Discretion is restricted to all of the following: | | | Comment [MSOffice89]: Jacks Point |
| | Location. | | | Residential No.2 Ltd et al (762). Non substantive and to improve legibility |
| | Scale of the activity. | | | and consistency with other chapters of the PDP. |
| | Residential amenity values. | | | |
| | Noise. | | | |
| | Hours of operation. | | | |
| | Car parking and vehicle generation. | | | |
| 41.4.9 | Structure Plan - Activities | Ð | | Comment [MSOffice90]: Rule has |
| | Any activity which is not provided for within the list which is not provided a specific activity status through <u>Rule 41.4 Table 1 - Activities located within the Jack</u> 41.5 Table 2 - Standards for Activities: | any other rule within <u>Se Point Zone or</u> Rule | | been moved to Table 41.5 Comment [MSOffice91]: RCL (632) |
| | 41.4.9.1 Residential Activities Area (R) – the use of to residential activities. | this area is restricted | | |
| | 41.4.9.2 Residential State Highway R(SH) the use restricted to residential activities and for the development from the State Highway. | e of this area is e mitigation of | | |
| | 41.4.9.3 Village Area (V) The use of this area is re and visitor accommodation activities includ theatres, conference, cultural and commun and administration activities ancillary to the small-scale commercial activities including innovation based business, health activitied | ding bars, restaurants, hity facilities and office a above activities, technology and | | |
| | activities, office and administration activities outdoor recreation facilities; and commerci- activities. | es, and indoor and | | Comment [MSOffice92]: Jacks Point Residential No. 2 (762) Comment [MSOffice93]: RCL (632) |
| | 41.4.9.4 Education Precinct (E) The use of this an Educational and Day Care Facilities. | ea is restricted to | | |
| | 41.4.9.5 Education Innovation Campus (EIC) – The restricted to technology based activities include and medical research, laboratories, training facilities, specialist health care and associated activities activities activities activities activities activities and associated activities acti | cluding commercial g, educational ated administrative, | | Comment [MSOffice94]: Sally and |
| | office, accommodation, retailing and recrea | ation facilities. | | Comment [MSOTICe94]: Sally and Clive Geddes (540), Scope Resources (342), Tim and Paula Williams (601), and Margaret Joan Williams (605). |

| Table 1 | Activities | Located Within the Jacks Point Zone | Activity Status | | |
|---------|------------|--|--------------------|--|---|
| | 41.4.9.6 | Lodge Activity Area (L) - the use of this area is restricted to visitor accommodation activities, restaurants and conference facilities. | | | |
| | 41.4.9.7 | Home Site Activity Area (HS) - the use of this area is restricted to residential activities with a maximum of one residential unit per HS Activity Area. | | | |
| | 41.4.9.8 | Farm Preserve (FP) – Activities in this area are limited to farming, farm buildings, fencing, trail formation, farm access tracks, recreation, mining, residential and visitor accommodation activities. | | | Comment [MSOffice95]: Jacks Point |
| | 41.4.9.9 | Wetland (W) Structures are restricted to those necessary to develop pedestrian access (e.g. boardwalks), fences, or other structures relating to the protection and enhancement of biodiversity and ecological values. | | | Landowners, Sally and Clive Geddes (540), Alexander Schrantz (195), Scope Resources (342), Tim and Paula Williams (601), Margaret Joan Williams (605), and JPROA (765). |
| | 41.4.9.10 | Open Space Golf (OSG) – the use of this area is restricted to indigenous revegetation and outdoor recreation activities, including the development and operation of golf courses, including associated earthworks, green keeping, driving range, administrative offices associated with golf mining, kales and | | | Comment [MSOffice96]: Improved clarity only. Comment [MSOffice97]: Removes |
| | 41.4.9.11 | commercial instruction. Open Space Landscape (OSL) – activities in this area are limiting to farming, together with farm buildings, fencing, trail formation, mining, farm access tracks and recreation activities. | | | inconsistency with Rule 42.4.5. Jacks Point Landowners, Sally and Clive Geddes (540), Alexander Schrantz (195), Scope Resources (342), Tim and Paula Williams (601), Margaret Joan Williams (605), and JPROA (765) as mining is at least restricted |
| | 41.4.9.12 | Open Space Residential Amenity (OSA) — the use of this area is restricted to recreation amenities, playgrounds, landscaping, pedestrian and cycle trails, lighting, stormwater retention and underground services. | | | discretionary in the ODP. Comment [MSOffice98]: Jacks Point Landowners, Sally and Clive Geddes (540), Alexander Schrantz (195), Scope |
| | 41.4.9.13 | Open Space - Horticultural (OSH) - the use of this area is restricted to horticultural activities and accessory buildings and activities, and residential activities. | | | Resources (342), Tim and Paula Williams (601), Margaret Joan Williams (605), and JPROA (765). Comment [MSOffice99]: Jacks Point Landowners, Sally and Clive Geddes |
| | 41.4.9.14 | Open Space - Foreshore (OSF) - the use of this area is restricted to the regeneration of native endemic species over 80% of the land area, and retention of open space. | | | (540), Alexander Schrantz (195), Scope Resources (342), Tim and Paula Williams (601), Margaret Joan Williams (605), and JPROA (765). |
| | 41.4.9.15 | Open Space Residential (OSR) the use of this area is restricted to 12 low level, low impact residential units set within a regenerating foreshore environment. | | | |
| | 41.4.9.16 | Farm Buildings and Craft Activity Area (FBA) – the use of this area is limited to the existing residence, farm buildings and buildings and activities associated with craft and farming related activities, retail sales of goods produced or reared on site, a farm stay and a bed and breakfast operation. | | | |
| | 41.4.9.17 | Boating Facilities Activity Area (BFA) - the use of this area is limited to a double boat ramp, jetty, a weather protection feature or breakwater, a boat shed and associated boat/trailer/car parking and public facilities, provided that all facilities are available for public use. | | | |

| Table 1 | Activities Located Within the Jacks Point Zone | Activity Status | |
|---------|---|--------------------|--|
| | Note: Buildings are also subject to Rule 41.4.3. | | |
| 41.4.10 | Factory Farming | NC | |
| 41.4.11 | Forestry Activities All forestry activities, excluding harvesting of existing forestry which existed | NC | |
| | as at the date of notification of this District Plan (31 August 2016). | | |
| 41.4.12 | State Highway Mitigation The design of the State Highway mitigation within the location shown on the Structure Plan. Control is reserved to the following: | <u>C</u> | |
| | The creation of a comprehensively designed landscape edge to the northern part of the zone; Mitigation of the visual impacts of potential buildings when viewed from State Highway 6 through earth contouring and vegetation (at maturity), within Activity Areas R(HD-SH) – 1 and R(HD-SH)-2 and RHD-SH) 3; | | |
| | <u>Maintaining views across the zone to the mountains located against the</u> western shores of Lake Wakatipu; | | |
| | <u>Appropriate plant species, height at planting and at maturity; and</u> <u>Provision for on-going maintenance and ownership.</u> | | |
| 41.4.13 | Mining Activities | NC | |
| | With the exception of the mining of rock and/or aggregate and/or gravel provided for by Rule 41.4.5. | | |
| 41.4.14 | Industrial Activities | NC | |
| 41.4.15 | Informal Airports | | |
| | 41.4.15.1 Informal Airports limited to the use of helicopters. | D | |
| | 41.4.15.2 The establishment and operation of all other Airport Activity or Aerodrome, including Informal Airports used by fixed wing aircraft. | NC | |
| 41.4.16 | Informal Airports for emergency landings, rescues, fire fighting and activities ancillary to farming activities. | P | |
| 41.4.17 | Landfill | NC | |
| 41.4.18 | Panelbeating, spraypainting, motor vehicle, repair of dismantling, fibreglassing, sheet metal work, bottle or scrap storage, motorbody building, fish or meat processing, or any activity requiring an Offensive Trade Licence under the Health Act 1956. | | |
| 41.4.19 | Fish or meat processing | PR | |
| 41.4.20 | Any activity requiring an Offensive Trade Licence under the Health Act 1956. | PR | |

Comment [MSOffice100]: Jacks Point Landowners, Sally and Clive Geddes (540), Alexander Schrantz (195), Scope Resources (342), Tim and Paula Williams (601), Margaret Joan Williams (605), and JPROA (765).

Comment [MSOffice101]: Improved for clarification only Comment [MSOffice102]: Jacks Point Landowners, Sally and Clive Geddes (540), Alexander Schrantz (195), Scope Resources (342), Tim and Paula Williams (601), Margaret Joan Williams (605), and JPROA (765). This rule is from the plan change 44

decision

Comment [MSOffice103]: Non substantive to avoid duplication with Rule 41.4.1 (permitted activities)

Comment [MSOffice104]: Separated out the three activities captured by Rule 41.4.17 into three separate rules. Non substantive change to improve legibility and make consistent with other chapters, such as the Town Centres. Comment [MSOffice105]: As above

Queenstown Lakes District Council Proposed District Plan 2015, Right of Reply chapter 41, Appendix141-16

Comment [MSOffice105]: As above

41.5 Rules - Standards

| Table 2 | Standards | for activities located in the Jacks Point Zone | Non- compliance Status | |
|---------|----------------------------|--|------------------------------|---|
| 41.5.1 | Any activity which is n | Plan - Activities y which is not provided for within the list of activities below or ot provided a specific activity status through any other rule 41.4 Table 1 - Activities located within the Jacks Point Zone | D | Comment [MSOffice107]: Rule has been moved from Table 41.4 and amended. All provisions in Table 2 have been renumbered accordingly |
| | | 5 Table 2 - Standards for Activities: Residential Activities Area (R) - Residential activities. | | Comment [MSOffice108]: RCL (632) |
| | 41.5.1.2 | Residential State Highway R(SH) - Residential activities and the mitigation of development from the State Highway. | | |
| | 41.5.1.3 | Rural Living (RL) - Residential activities | | Comment [MSOffice109]: Sally and Clive Geddes (540), Margaret Joan |
| | 41.5.1.4 | Village Area (V) - Residential and visitor accommodation activities including bars, restaurants, theatres, conference, cultural and community facilities and office and administration activities ancillary to the above activities, small-scale commercial activities including technology and innovation-based business, health activities, educational | | Williams (605), JPROA (765), Tim and Paula Williams (601), Alexander Schrantz (195), and Scope Resources (342). |
| | | activities, office and administration activities, and indoor and outdoor recreation facilities; and commercial recreation activities. | | Point Residential No. 2 (762) Comment [MSOffice111]: RCL (632) |
| | 41.5.1.5 | Education Precinct (E) - Educational and day care facilities. | | |
| | 41.5.1.6 | Lodge Activity Area (L) - Visitor accommodation activities, restaurants, and conference facilities. | | |
| | 41.5.1.7 | Homesite Activity Area (HS) - Residential activities with a maximum of one residential unit per HS Activity Area. | | |
| | 41.5.1.8 | Wetland (W) – Structures restricted to those necessary to develop pedestrian access (e.g. boardwalks), fences, or other structures relating to the protection and enhancement of biodiversity and ecological values. | | |
| | 41.5.1.9 | Open Space Golf (OSG) –Indigenous revegetation and outdoor recreation activities, including the development and operation of golf courses, including associated earthworks, green keeping, driving range, administrative offices associated with golf, sales, and commercial instruction. | | Comment [MSOffice112]: Improved clarity only. |
| | 41.5.1.10 | Open Space Landscape (OSL) – Pastoral and arable farming, endemic revegetation, and pedestrian and cycle trails. | | Point Landowners, Sally and Clive Geddes (540), Alexander Schrantz (195), Scope Resources (342), Tim and Paula Williams (601), Margaret Joan Williams (605), and JPROA (765). |
| | 41.5.1.11 | Open Space Residential Amenity (OSA) – Recreation amenities, playgrounds, landscaping, pedestrian and cycle trails, lighting, stormwater retention, and underground services. | | Comment [MSOffice114]: Jacks Point Landowners, Sally and Clive Geddes (540), Alexander Schrantz (195), Scope Resources (342), Tim and Paula Williams (601), Margaret Joan Williams (605), and JPROA (765). |
| | 41.5.1.12 | Open Space - Horticultural (OSH) - Horticultural activities and accessory buildings and activities, and residential | | |

Queenstown Lakes District Council Proposed District Plan 2015, Right of Reply chapter 41, Appendix141-17

| Table 2 | Standards | for activities located in the Jacks Point Zone | Non- compliance Status |] | | |
|---------|-------------------|---|------------------------------|---|---|--|
| | | activities. | | | | |
| | 41.5.1.13 | Open Space - Foreshore (OSF) - The regeneration of native endemic species over 80% of the land area, and retention of open space. | | | | |
| | 41.5.1.14 | Open Space - Residential (OSR) - Twelve residential units set within a regenerating foreshore environment. | | | | |
| | 41.5.1.15 | Farm Buildings and Craft Activity Area (FBA) - The existing residence, farm buildings and buildings and activities associated with craft and farming related activities, retail sales of goods produced or reared on site, a farm stay and a bed and breakfast operation. | | | Comment [MSOffice115]: The | |
| | 41.5.1.16 | Boating Facilities Activity Area (BFA) - A double boat ramp, jetty, a weather protection feature or breakwater, a boat shed and associated boat/trailer/car parking and public facilities, provided that all facilities are available for public use. | | | wording of these rules will be reconsidered in the mapping hearing in response to the submission from the Jardine Family Trust (715) | |
| | Note: Build | ings are also subject to Rule 41.4.3. | | | Comment [MSOffice116]: Jacks Point Landowners, Sally and Clive | |
| 41.5.2 | Standards | for Building | | | Geddes (540), Alexander Schrantz (195), Scope Resources (342), Tim and | |
| | Open Spac | ce Horticulture: | RD | | Paula Williams (601), Margaret Joan Williams (605), and JPROA (765). | |
| | 41.5.2.1 | Within the Open Space - Horticultural (OSH) Activity Area: | | | | |
| | | a. There shall be no more than 15 building platforms; | | | | |
| | | b. Those 15 building platforms referred to in (a) above are confined to 3 or 4 clusters; and | | | | |
| | | c. No building is to be erected prior to the horticultural activity being planted. | | | | |
| | Homesites | and Rural Living: | | | Comment [MSOffice117]: Sally and Clive Geddes (540), Margaret Joan | |
| | 41.5.2.2 | Within any Homesite Activity Area (HS Activity Area), buildings shall not exceed a total building footprint of 1,000m ² within that Activity Area. | RD | | Williams (605), JPROA (765), Tim and Paula Williams (601), Alexander Schrantz (195), and Scope Resources (342). | |
| | 41.5.2.3 | Within the Rural Living (RL) Activity Area, all buildings shall be located within an approved building platform. | <u>RD</u> | | | |
| | For ru restric | ules 41.5.1–2.1, and 41.5.–1–2.2, and 41.5.2.3 discretion is sted to all of the following: | | | Comment [MSOffice118]: Sally and Clive Geddes (540), Margaret Joan Williams (605), JPROA (765), Tim and | |
| | | external appearance of buildings with respect to the effect on al and landscape values of the area. | | | Paula Williams (601), Alexander Schrantz (195), and Scope Resources (342). | |
| | Asso | ociated earthworks and landscaping. | | | Comment [MSOffice119]: Jacks Point Residential No.2 Ltd et al (762). | |
| | Bulk | and location. | | | Non substantive and to improve legibility and consistency with other chapters of the PDP. | |
| | Visib | ility of the building from State Highway 6 and Lake Wakatipu. | | | | |
| | Conservati | on Dwollings in Farm Proserve 1: | RD | | | |

| Table 2 | Standards | s for activities located in the Jacks Point Zone | Non- compliance Status | | |
|---------|---------------------|--|------------------------------|---|--|
| | 41.5.1.3 | Within the FP-1 Activity Area no residential unit shall be constructed on any site which has not been created in accordance with Subdivision Rule 27.8.9.2 Jacks Point Conservation Lots. | | | |
| | Discr | etion is restricted to all of the following: | | | |
| | | The creation of open space. | | | |
| | | Creation of conservation benefits. | | | |
| | l | Effects on landscape and amonity values. | | | Comment [MSOffice120]: Jacks Point Landowners, Sally and Clive Geddes (540), Alexander Schrantz (195), Scope Resources (342), Tim and Paula Williams (601), Margaret Joan Williams (605), and JPROA (765). |
| | | | | | Comment [MSOffice121]: Jacks Point Landowners, Sally and Clive Geddes (540), Alexander Schrantz (195), Scope Resources (342), Tim and Paula Williams (601), Margaret Joan Williams (605), and JPROA (765). |
| | | | | | Consistent with reply version of Chapter 21. |
| 41.5.3 | Vegetatio | n | | | |
| | 41.5.3.1 | Within the Highway Landscape Protection Area (refer Structure Plan) the planting and/or growing of any tree shall not obscure views from the State Highway to the mountain peaks beyond the zone. | D | | |
| | 41.5.3.2 | Within the Peninsula Hill Landscape Protection Area (refer Structure Plan) the planting and/or cultivation of any tree or shrub shall be indigenous and characteristic of the Peninsula Hill escarpment (i.e. grey shrubland and tussock grassland on exposed sites and beech forest on sheltered sites). | D | | |
| | 41.5.3.3 | Within the Lakeshore Landscape Protection Area (refer Structure Plan) the planting and/or cultivation of any tree or shrub shall be indigenous and characteristic of the Lake Wakatipu foreshore (i.e. broadleaf forest, grey shrubland and tussock grassland plant communities). | D | | |
| | 41.5.3.4 | Within the Tablelands Landscape Protection Area (refer | | | Comment [MSOffice122]: Non |
| | | Structure Plan), there shall be no exotic vegetation planted and/or cultivated, with the exception of: | D | / | substantive for legibility only Comment [MSOffice123]: Note: this |
| | | a. grass species if local and characteristic of the area; and | | | has now been added to the Structure Plan, as it was on the legend in the notified version but missing from the |
| | | b. other vegetation if it is: | | | actual plan. |
| | | • less than 0.5 metres in height; and | | | |
| | | less than 20 square metres in area; and | | | |
| | | • within 10 metres of a building; and | | | |
| | | • intended for domestic consumption. | | | |

| Table 2 | Standards | s for activities located in the Jacks Point Zone | Non- | |
|---------|-----------|--|----------------------|--|
| | | | compliance Status | |
| | 41.5.3.5 | No buildings shall be erected within a Homesite Activity Area (HS Activity Area) unless and until an area as specified within this rule has been re-vegetated with native vegetation. The area required to be re-vegetated for the purposes of this rule shall be the greater of 3,000m ² or 20 per cent of the area of the lot or title within which the Homesite Activity Area is situated, whichever is greater. For the purposes of this rule no account shall be taken of any native vegetation existing at the date of application for subdivision consent to create the lot or title within which the Homesite Activity Area is located. | D | |
| | 41.5.3.6 | On any site within a Residential Jacks Point Activity Area there shall be no shrub and tree planting with less than at least 75% of all trees and shrubs planted shall be from the species identified on the Jacks Point plant list contained within Part 41.8. Percentages are in terms of overall plant numbers. | RD | Comment [MSOffice124]: Non substantive to improve legibility only |
| | | Discretion is restricted to the following: | | |
| | | a. any effects on nature conservation values. b. effects on landscape character and visual amenity | | |
| | 41.5.3.7 | b. <u>effects on landscape character and visual amenity</u> Within the OSR Activity Area, at least 50% of any site shall be planted in native vegetation, prior to building. | | Comment [MSOffice125]: Jacks Point Landowners, Sally and Clive Geddes (540), Tim and Paula Williams (601), and Margaret Joan Williams (605). |
| | | Discretion is restricted to any effects on nature conservation values. | RD | |
| | 41.5.3.8 | Anywhere within the zone, there shall be no planting and/or growing of the following tree species: | | |
| | | European larch (Larix decidua) | PR | |
| | | • Sycamore | | |
| | | Also refer to the District Wide Chapter 34 Wilding Exotic Trees. | | Comment [MSOffice126]: Removes |
| | 41.5.3.9 | Except as provided for in (41.5.<u>2.3</u>.6) above, any native <u>revegetation required to be planted undertaken</u> within this Zone shall: | RD | duplication with chapter 34 (Wilding Exotic Trees) |
| | | a. Include species appropriate to the ecosystems of the area being planted. b. <u>Aim to</u> Be capable of reaching 80% canopy closure for the ecosystem type being planted within five years of implementation. c. Have eradicated any invasive plant pests the time of planting. Ensure the ongoing eradication of all plant pests which might compete with the planting. d. Ensure the planting is appropriately protected from animal pests. e. Be maintained, with any plants that die or are diseased replaced. Maintain the planting on an ongoing basis; replacing dead or diseased plants | | |

| Table 2 | Standards | s for activities located in the Jacks Point Zone | Non- compliance Status | |
|---------|-----------|---|------------------------------|---|
| | | <u>as necessary to reach compliance with (b)</u> above. | | Comment [MSOffice127]: RCL (632). |
| | | iscretion is restricted to any effects on nature onservation values. | | (002). |
| 41.5.4 | Structure | Plan | D | - |
| | 41.5.4.1 | Development shall be undertaken in general accordance with the Structure Plan in Part 41.7. For the purposes of interpreting this rule, the following shall apply: a. A variance of up to 120m from the location and alignment | | |
| | | their intersections with State Highway 6, shall be acceptable. | | |
| | | b. Public Access Routes and Secondary Roads may be otherwise located and follow different alignments provided that any such alignment enables a similar journey. | | |
| | 41.5.4.2 | Development shall facilitate a road connection at each Key Road Connection shown on the Structure Plan to enable vehicular access to roads which connect with the Primary Roads, provided that a variance of up to 50m from the location of the connection shown on the Structure Plan shall be acceptable. | | |
| | 41.5.4.3 | The boundaries of Open Spaces Areas are shown indicatively with their and may be varied by up to 20m and the exact location and parameters to be established through the subdivision process. Development prior to such subdivision occurring, which would preclude the creation of these open spaces, shall be deemed to be contrary to this rule. | | Comment [MSOffice128]: RCL (632) |
| | 41.5.4.4 | Within any open space area created by subdivision, in accordance with (Rules 41.5.3<u>.4</u> and 27.<u>7.11.1</u>8.9.1) , there shall be no building. | | |
| 41.5.5 | Earthwork | ks (excluding earthworks associated with a subdivision) | RD | - |
| | 41.5.5.1 | Volume of Earthworks | | |
| | | The maximum total volume of earthworks (m ³) shall not exceed that specified in the table below. | | |
| | | The maximum total volume of earthworks shall be calculated per site, within one any consecutive 12 month period. | | Comment [SG129]: For improved clarity (that the intention is not that earthworks is only allowed in one single |
| | | b. Volume shall mean the sum of all earth that is moved within a site and includes any combination of cut and fill, removing fill off-site and replacing fill on site – refer Interpretive Diagrams 5 (a), (b) and (c) of the Earthworks Chapter of the Operative District Plan. | | 12 month period and is restricted discretionary thereafter). This was raised as a potential concern by the Panel |

| Table 2 | Standards for activities located in the Jacks Point Zone | | | Non- | | |
|---------|--|---|---|---|---|--|
| | | | | compliance Status | | |
| | | | | Status | | |
| | Activity Area | | Maximum Total Volume | | | |
| | Residential Activ | vity Areas | 500 m ³ | | | |
| | Village | Nity Aleas | 500 111 | | | |
| | Village Homeste | | | | | Comment [MSOffice130]: Jacks |
| | Open Space Ho | | | | | Point Residents No. 2 et al (762) |
| | Open Space Re Open Space Fo | | | | | |
| | | and Craft Activity Area | | | | |
| | Boating Facilitie | s Area | | | | |
| | Open Space La | | 1,000 m ³ | | | |
| | Farm Preserve | sidential Amenity | | | | Comment [MSOffice131]: Added clarity and consistency only |
| | Homesite | | | | | |
| | Rural Living | | | | | Comment [MSOffice132]: Sally and |
| | Village | | No maximum | | | Clive Geddes (540), Margaret Joan Williams (605), JPROA (765), Tim and |
| | Village Homeste Open Space Go | ead Bay | | | | Paula Williams (601), Alexander |
| | Education | | | | $\langle \rangle$ | Schrantz (195), and Scope Resources (342). |
| | Education Innov | ration Campus | | | | Comment [MSOffice133]: Jacks |
| | Lodge | | | | | Point Residents No. 2 et al (762) |
| | 41.5.5.2 Heig | | | Comment [MSOffice134]: Sally and Clive Geddes (540), Alexander Schrantz (195), Scope Resources (342), Tim and Paula Williams (601), | | |
| | | DSL, OSG, OSA, <mark>FP-1 and 2</mark> , <u>HS, E,</u> areas: | EIC and L Activity | | | Margaret Joan Williams (605). Comment [MSOffice135]: Non |
| | (i) (ii) | No road, track or access way sha cut or batter greater than 1 metre in vertically. All cuts and batters shall be laid b | height, measured ack such that their | | | substantive consequential amendment. Jacks Point Landowners, Sally and Clive Geddes (540), Alexander Schrantz (195), Scope Resources (342), Tim and Paula Williams (601), Margaret Joan Williams (605), and JPROA (765). |
| | (iii) | angle from the horizontal is no mor The maximum height of any fill s metres and, except in relation t | 2 | | Comment [MSOffice136]: Sally and Clive Geddes (540), Scope Resources (342), Tim and Paula Williams (601), and Margaret Joan Williams (605). | |
| | | accessways which shall comply w above, the maximum height of exceed 2.4 metres. | <u>/ith_41.5.<mark>5</mark>-4.2(a)(i)</u> | | | Comment [MSOffice137]: Wild |
| | b. A | Il other Activity Areas: | | | | Grass Partnership (567), Jacks Point Landowners, Sally and Clive Geddes (540), Alexander Schrantz (195), Scope |
| | (i) | The maximum height of any cut sl metres. | nall not exceed 2.4 | | | Resources (342), Tim and Paula Williams (601), Margaret Joan Williams (605), and JPROA (765). |
| | (ii) | The maximum height of any fill s metres. | hall not exceed 2 | | | |
| | (iii) | The vertical height of any cut of greater than the distance of the to toe of the fill from the site Interpretative Diagram 6 of the Ear the Operative District Plan), excep fill is retained, in which case it ma the boundary, if less or equal to 0.5 | p of the cut or the e boundary (see thworks Chapter of ot where the cut or y be located up to | | | |
| | 41.5.5.3 Fill | | | | | |

| Table 2 | Standards for activities located in the Jacks Point Zone | Non- compliance Status | |
|---------|--|------------------------------|--|
| | a. All fill for residential building platforms and associat retaining walls is to be in accordance with requirements of NZS 4404:2010 and/or NZS 4431:19 as appropriate. | the | |
| | 41.5.5.4 Environmental Protection Measures a. Any person carrying out earthworks shall implem sediment and erosion control measures to av sediment effects beyond the boundary of the site. b. Any person carrying out earthworks shall implement appropriate dust control measures to avoid nuisar effects of dust beyond the boundary of the site. c. Areas of exposed soil are to be vegetated / re-vegetate within 12 months from the completion of works. | oid ent ice | |
| | 41.5.5.5 Water bodies a. Earthworks within 7m of the bed of any water body sh not exceed 20m³ in total volume, except any man ma water body (e.g. Lake Tewa) within one any consecut 12 month period. b. Any material associated with earthworks activity shall be positioned within 7m of the bed of any water body where it may dam, divert or contaminate water. c. Earthworks shall not: cause artificial drainage of any groundwater aquifer cause temporary ponding of any surface water. 41.5.5.6 Cultural heritage and archaeological sites a. Earthworks shall not modify, damage or destroy a waahi tapu, waahi taonga or identified feature in Chap 26, or any archaeological site. | not or ; | Comment [MSOffice138]: Jacks Point Residents No. 2 et al (762) Comment [SG139]: For improved clarity (that the intention is not that earthworks is only allowed in one single 12 month period and is restricted discretionary thereafter). This was raised as a potential concern by the Panel |
| | Discretion is restricted to all of the following: The nature and scale of the earthworks Environmental protection measures Remedial works and revegetation The effects on landscape and visual amenity values The effects on land stability and flooding The effects on water bodies The effects on cultural and archaeological sites Noise | 5 | Comment [MSOffice140]: Jacks Point Residential No.2 Ltd et al (762). Non substantive and to improve legibility and consistency with other chapters of the PDP. |

| Table 2 | Standards fo | or activities located in the Jacks Point Zone | Non- compliance Status | | |
|----------|-------------------------------|---|------------------------------|----|--|
| 41.5.6 | Setbacks fro activity area | om roads and internal boundaries, <mark>zone boundaries, and boundaries b</mark> | RD | | Comment [MSOffice141]: Non substantive and only to improve logibility in that patiend Pule 41.5.5.1 |
| | | Buildings or structures shall be set back a minimum of 20m from the zone boundary, except this rule shall not apply to | | | legibility in that notified Rule 41.5.5.1 relates to a setback from the zone boundary |
| | 41.5.6.2 | the Boating Facilities (BFA) Activity Area. Buildings for all activities, except for buildings in the Village | | | Comment [MSOffice142]: Reflects recommended new rule 41.5.5.5 for improved legibility. Wild Grass Partnership (567). |
| | 4 | Activity Area or located on sites smaller than 550 380 m ² and created pursuant to subdivision Rules 27.6.1 and 27.7.11.3, | | | Comment [MSOffice143]: RCL (632) |
| | | shall be subject to the following minimum internal setback rules: a. Two setbacks of 4.5m, with all remaining setbacks of 2m; | | | Comment [MSOffice144]: RCL (632) Jacks Point Landowners, Sally and Clive Geddes (540), Tim and Paula Williams (601), Margaret Joan Williams (605). |
| | | Or | | | Comment [MSOffice145]: Non substantive change |
| | I | b. One setback of 6m, one setback of 3.5m and all other setbacks of 2m; <u>except that</u> | | `` | Comment [MSOffice146]: Jacks Point Landowners. Amended for improved clarity and to be consistent |
| | | c. In the Residential (Hanley Downs) Activity Areas, there shall be one internal setback of 4.5m with all remaining internal setbacks of 2m and a road set back of at least 3m, provided that any garage is set back at least 4.5m from the road boundary. | | | with the Jacks Point guidelines. |
| | | Except that: | | | Comment [MSOffice147]: Non substantive change - combining rules 41.5.6.2 and 41.5.6.5 to avoid conflicting rules which has arisen by having relaxed the minimum road |
| | a | a. Any building may encroach into a setback by up to 1m for an area no greater than 6m ² provided the component of the building infringing the setback has no windows or openings; | | | Setback from 4.5 m to 3.0 m Comment [MSOffice148]: RCL (632) |
| | | b. Accessory buildings for residential activities, including garages, may encroach into the setback where they are no more than 3.5m in height and where no windows or openings are orientated toward an internal boundary, <u>except that garages may not encroach into the road</u> | | | |
| | | setback in the Residential (Hanley Downs) Activity Area; | | | Comment [MSOffice149]: Conseque ntial amendment of combining rules |
| | (| c. No setbacks are required when buildings share a common wall at the boundary. | | | 41.5.6.2 and 41.5.6.5 for improved clarity. |
| | Discretion is | restricted to all of t he following: | | | Comment [MSOffice150]: Jacks |
| | | • Bulk, height and proximity of the building façade to the boundary. | | | Point Residential No.2 Ltd et al (762). Non substantive and to improve legibility and consistency with other chapters of the PDP. |
| | | The impact on neighbours' amenity values. | | | |
| | | Loss of daylight. Access to sunlight. | | | Commont INCOFF and 511, One and |
| 41.5.6.4 | 41.5.6.4 | Access to sumight. In the <u>all</u> Residential (Hanley Downs) Activity Areas: | | | Comment [MSOffice151]: Conseque ntial amendment of combining rules 41.5.6.2 and 41.5.6.5 for improved |
| | | a. For commorcial activitios, community activitios and visitor accommodation, buildings shall be set back at least 3 m from any road boundary. | | | clarity. |
| | I | b. For all other activities, except for residential activities on | | | |

| Table 2 | Standards for ac | tivities located in the Jacks Point Zone | Non- compliance Status | | |
|---------|-------------------------------------|--|------------------------------|---|--|
| | | tes smaller than 550 <u>380</u> m ² and created by subdivision <u>ursuant to Rule 27.7.11.3</u> , buildings shall be set back <u>at</u> <u>ast 3 m</u> 4.5m from any road boundary, <u>provided that</u> ny garage is set back at least 4.5 m from any road | | Comment [MSOffice152]: RCL (63 Jacks Point Landowners, Sally and Clive Geddes (540), Tim and Paula Williams (601), Margaret Joan William (605). | |
| | D C | bundary. | | Comment [MSOffice153]: RCL (63 | 2) |
| | Bulk, height | icted to all of the following: t. n residential amenity values. | | Comment [MSOffice154]: Jacks Point Residential No.2 Ltd et al (762). Non substantive and to improve legibility and consistency with other chapters of the PDP. | |
| | Loss of day | light. | | | |
| | | e most castern of the three areas of Lodge Activity Area | | Comment [MSOffice155]: Non substantive change of combining rules 41.5.6.2 and 41.5.6.5 for improved clarity. | |
| | struct | ted as L(3) on the Structure Plan, buildings and tures shall be set back a minimum of 10 m from the ity area boundary. | | Comment [MSOffice156]: Non substantive for added clarity only | |
| | Disc | retion is restricted to the following: | | Comment [MSOffice157]: Wild Grass Partnership (567). | |
| | pa | he external appearance of buildings and outdoor car arking areas with respect to the effects on visual and undscape values | | | |
| | bi ea | he effectiveness of mounding and planting at screening uildings and car parking and the shape and design of arthworks, including their relationship to existing undforms. | | Comment [MSOffice158]: Sally and | J |
| 41.5.7 | Access to the Sta | ate Highway | RD | Clive Geddes (540), Alexander Schrantz (195), Scope Resources (342), Tim and Paula Williams (601), | |
| | inters <u>in a t</u> | ss from State Highway 6 shall be only at the sections at Maori Jack Road, and Woolshed Road <u>and</u> <u>hird location as approved by RM160562</u> , as shown on structure Plan. | | and Margaret Joan Williams (605), Wi Grass Partnership (567). Matters of discretion were inadvertently omitted i the S42A version. | Williams (605), Wild 567). Matters of |
| | R(HE | nore than 500 residential units may be built within the b) and R(SH-HD) Activity Areas without the Woolshed Hintersection being completed and available for use. | | Comment [MSOffice159]: RCL (85 | 5) |
| | increa with s availa appro | scale of use of the Woolshed Road access shall not ase until an amended design for that road's intersection State Highway 6 has been upgraded, completed and able for use, except as provided for through the oval of a Traffic Management Plan by the NZ Transport acy (refer Advisory Note below) | | Comment [MSOffice160]: Jacks | |
| | | retion is restricted to the safe and efficient functioning of oad network. | | Point Residential No. 2 (762) | |
| | Advid | ce Notes: | | | |
| | <u>to th</u> Woo | 'Traffic Management Plan' is required to be submitted ne NZ Transport Agency from any person/s using Ished Road in relation to construction within the Jacks t Resort Zone. | | | |
| | | | | | |

| Table 2 | Standards for activities located in the Jacks Point Zone | Non- compliance Status | |
|---------|---|-----------------------------------|--|
| | ii. The upgrade of the intersection of Woolshed Road an State Highway 6 will require approval from the NZ Transpo Agency. | | Comment [MSOffice161]: Jacks Point Residential No. 2 (762) |
| 41.5.8 | Fencing | D | |
| | 41.5.8.1 There shall be no fences or walls within the boundary of any lot or title within the Tablelands Landscape Protection Area (refer Structure Plan) outside of any Homesite Activity Area (HS Activity Area) or approved building platform, except for fencing between stock managed areas and areas retired from stock and for the purpose of demarcating private land from land accessible to the public as a result of the creation of public walkways additional to those walkways identified as "Public Access Route" on the Structure Plan. Any such fencing shall be post and wire only. | [a | Comment [MSOffice162]: Non substantive for legibility only Comment [MSOffice163]: Sally and Clive Geddes (540), Margaret Joan Williams (605), JPROA (765), Tim and Paula Williams (601), Alexander Schrantz (195), and Scope Resources (342). Related to adding the RL Activity Area. |
| | 41.5.8.2 In the R(HD) and R(HD-SH) Activity Areas, except for sites smaller than 550 380m² and created by subdivision, solid fences located within a setback from a road shall be no higher than 1.2m 1.5m in height, except that a fence of up to 1.8m in height may be created within the road setback for a maximum of 1/2 of the length of the road boundary of the site and shall exceed no more than 50% of the frontage of the property. Advice Note: The remaining length of frontage may be fenced using visually transparent/ permeable material or planted if desired. | 10 | Comment [MSOffice164]: RCL (632) Jacks Point Landowners, Sally and Clive Geddes (540), Tim and Paula Williams (601), Margaret Joan Williams (605). Comment [MSOffice165]: RCL (632) |
| 41.5.9 | Density | RD | |
| | 41.5.9.1 The average density of residential units within each of the Residential Activity Areas shall be as follows: $R(JP) - 1$ $13.08 - 18.67$ per Ha $R(JP) - 2A$ $13.62 - 33.33$ per Ha $R(JP) - 2B$ $14.04 - 14.85$ 15 per Ha $R(JP) - 3$ 14.18 per Ha $R(JP-SH) - 1$ $49.9.64$ per Ha $R(JP-SH) - 2$ $9.8.85$ per Ha $R(JP-SH) - 3$ $54.85 - 26.61$ per Ha $R(JP-SH) - 4$ $5 - 12$ per Ha $R(HD-SH) - 1$ $12 - 22$ per Ha $R(HD-SH) - 2$ $2 - 10$ per Ha $R(HD) - A$ $17 - 26$ per Ha $R(HD) - B$ $17 - 26$ per Ha $R(HD) - D$ $17 - 26$ per Ha $R(HD) - F$ $2 - 10 - 15$ per Ha | | Comment [MSOffice167]: Jacks Point Residents No. 2 et al (856) |
| | R(HD) - G 2 - 10 per Ha RL 2 per Ha Density shall be calculated on the net area of land available for development and excludes land vested or held as reserve, open space public access routes or roading and excludes sites used for nor residential activities. Within the Residential Areas of Henley Downs, Henry David Area is to be developed or subdivided, compliance | e, n- <u>lif</u> | Comment [MSOffice168]: Sally and Clive Geddes (540), Alexander Schrantz (195), Scope Resources (342), Tim and Paula Williams (601), and Margaret Joan Williams (605). Comment [MSOffice169]: Sally and Clive Geddes (540), Alexander Schrantz (195), Scope Resources (342), Tim and Paula Williams (601), and Margaret Joan Williams (605). |

| Table 2 | Standards for activities located in the Jacks Point Zone | Non- compliance Status |] | |
|---------|--|------------------------------|---|--|
| | must be achieved within that part and measured cumulatively with any preceding subdivision or development which has occurred with that Activity Area. <u>Within the Jacks Point Residential Activity Areas, density shall be calculated and applied to the net area of land across the whole Activity Area, as defined in 41.5.98.1 above.</u> | | | Comment [MSOffice170]: Jacks |
| | 41.5.9.2 Except that this rule shall not apply to: a. A single residential unit on any site contained within a separate certificate of title. Discretion is restricted to all of the following: | | | Point Residents No. 2 et al (856). NB - it may be that for both the Hanley Downs and Jacks Point residential areas can be subject to this last sentence and the preceding one removed. It needs to be clear the average is calculated for each AA (1, 2, etc.) and not for all R(JP) areas collectively. |
| | Residential amenity values.Traffic, access, parking.Adequacy of infrastructure. | | | Comment [MSOffice171]: QLDC (383) Comment [MSOffice172]: Jacks Point Residential No.2 Ltd et al (762). Non substantive and to improve legibility and consistency with other |
| 41.5.10 | Scale of Commercial Activity 41.5.10.1 The maximum net floor area (as defined) for any single commercial activity (as defined in chapter 2) shall be 200m²/_F | D | - | Comment [MSOffice173]: Non |
| | except that this does not apply within the EIC Activity Area. 41.5.9.2 The maximum net floor area for any single retail activity within the EIC Activity Area shall be 200m ² . | D | | Substantive; for added clarity only Comment [MSOffice174]: Sally and Clive Geddes (540), Alexander Schrantz (195), Scope Resources (342), Tim and Paula Williams (601), |
| | 41.5.10.2 The total Hoer space gross floor area of all commercial activities, excluding associated car parking, in the R(HD) A to E Activity Areas shall not exceed 550m ² across all areas. | NC | | and Margaret Joan Williams (605). The Jacks Point Landowners submissions also relevant insofar as the recommendation not to create the EIC will assist the commercial viability of the Jacks Point village |
| | 41.5.10.3 The total gross area of land that can be developed for commercial activities within the V (JP) Activity Area shall not exceed 9.9-2.12 hectares. 41.5.10.4 The total gross area of land that can be developed for fleer | | | Comment [MSOffice175]: Sally and Clive Geddes (540), Alexander Schrantz (195), Scope Resources (342), Tim and Paula Williams (601), and Margaret Joan Williams (605). The Jacks Point Landowners submissions |
| | space of all commercial activities within the V (HB) Activity Area shall not exceed 2.1 hectares 28,000m ² .For the purpose of rules 41.5.10.3 and 41.5.10.4, commercial activities are as defined in Chapter 2 but excludes markets, showrooms, | | | also relevant insofar as the recommendation not to create the EIC will assist the commercial viability of the Jacks Point village Comment [MSOffice176]: Improved |
| | professional, commercial and administrative offices, service stations, and motor vehicle sales. Advice note: the definition includes the car parking associated with the commercial activity. | | | legibility only. Comment [MSOffice177]: Non substantive; for added clarity only |
| 41.5.11 | Building Colours | D | - | Comment [MSOffice178]: Non substantive, for improved legibility only. Jacks Point Landowners (regarding making the Jacks Point village compercially uipho) |
| | Any building shall result in: 41.5.11.1 At least 70% of the total painted or galvanised external surface of buildings (excluding roofs and windows) with a reflectance value of between 0 and 35% | | | commercially viable). Comment [MSOffice179]: For consistency with the way the limit is expressed in rule 41.5.9.3 above. Scope derives from the 21,500m ² allowable coverage area in the ODP |
| | 41.5.11.2 Roof colours with a light reflectance value of 20% or less, and in the range of browns, greys and black | | | |

| Table 2 | Standards f | for activities located in the Jacks Point Zone | | Non- compliance Status | | |
|---------|---------------|--|-----------------------------------|------------------------------|--------------|---|
| 41.5.12 | Residential | Units | | NC | | |
| | may be cons | , OSR, FBA and V(HB) Activity Areas, no resid structed until 80% of the freehold land within the C activity Area has been planted with native endemic | pen Space | | | |
| 41.5.13 | Building He | eight | | | | |
| | 41.5.13.1 | In the Lodge (L) Activity Area, the maximum heigh building shall be 5m. | nt of any | RD | | |
| | Council's dis | scretion is restricted to all of the following: | | | | Comment [MSOffice180]: Jacks |
| | | • Visual dominance. | | | | Point Residential No.2 Ltd et al (762). Non substantive and to improve legibility and consistency with other |
| | | External Appearance. | | | | chapters of the PDP. |
| | | • The scale and extent of the portions that ex | ceed 5m. | | | |
| | 41.5.13.2 | The maximum height of buildings shall be: | | NC | | |
| | | a. <u>Homestead Bay Village</u> (V- <u>HB</u>) Activity Areas- comprising no more than 2 storeys, where the floor is proposed for commercial activity | | | | Comment [MSOffice181]: Jacks Point landowners in that this restriction |
| | | b. <u>Jacks Point Village (V-JP) Activity Area and common more than 3 storeys</u>, where the ground floor proposed for commercial activity | mprising | | | will help assist with the commercial viability of the Jacks Point Village. Also, a separate rule is required as the two villages now have a different height limit |
| | | c. Farm buildings | <mark>10 8</mark> m | | | Comment [MSOffice182]: Jacks Point Residential No.2 Ltd et al (762), |
| | | d. Residential (R) Activity Areas | 8m | | | Jacks Point Landowners. Comment [MSOffice183]: Jacks |
| | | e. Farm Buildings and Craft (FBA) Activity Area | 8m | | | Point Residential No.2 Ltd et al (762) |
| | | f. Farm Preserve (FP-1) and (FP-2) Activity Area | is 8m | | / | Comment [MSOffice184]: Sally and Clive Geddes (540), Alexander Schrantz (195), Scope Resources |
| | | g. Education Precinct (E) and Education Campus (EIC) Activity Areas | Innovation 10m | | / | (342), Tim and Paula Williams (601), Margaret Joan Williams (605), and the Jacks Point Landowners |
| | | Dpen Space Golf (OSG) <u>and</u> Open Space (<u>OSL)</u> Activity Areas, <u>other than farm buildings</u> | | | | Comment [MSOffice185]: Sally and Clive Geddes (540), Alexander Schrantz (195), Scope Resources (420) Tim and Paule Willing (604) |
| | | i. Lodge (L) Activity Areas | 7.5m | | \backslash | (342), Tim and Paula Williams (601), Margaret Joan Williams (605), and the Jacks Point Landowners. |
| | | j. Homesite and Rural Living Activity Areas | 5m | NC | | Comment [MSOffice186]: Sally and |
| | | All other buildings and structures (excluding filming towers erected during an event and for than 7 days either side of an event). | | | | Clive Geddes (540), Alexander Schrantz (195), Scope Resources (342), Tim and Paula Williams (601), Margaret Joan Williams (605), and the Jacks Point Landowners. |
| | 41.5.13.3 | The maximum height for any building shall be me from ground level, measured at any point, to the h of the building immediately above that point, exce Homesite Activity Areas (HS Activity Areas), when maximum height shall be 5m above the datum lev specified for each Homesite, as follows: | ighest part pt in the e the | | | Comment [MSOffice187]: Sally and Clive Geddes (540), Margaret Joan Williams (605), JPROA (765), Tim and Paula Williams (601), Alexander Schrantz (195), and Scope Resources (342). Comment [MSOffice188]: Removes |
| | Homesite | Datum (masl) Homesite Datu | ım (masl) | | | duplication with chapter 35 (temporary activities) and potential inconsistency in interpretation. |

Queenstown Lakes District Council Proposed District Plan 2015, Right of Reply chapter 41, Appendix141-28

| Table 2 | Standards | for activities located | d in the Jacks Poin | t Zone | Non- compliance |] | |
|---------|----------------------------------|--|--|--|--------------------|---|--|
| | | | | | Status | | |
| | HS1 HS2 HS3 HS4 HS5 | 372.0 381.0 381.0 377.0 388.0 | HS19 HS20 HS21 HS22 HS23 | 372.0 377.2 372.5 374.0 371.5 | | | |
| | HS6 HS7 HS8 HS9 HS10 | 382.0 379.0 386.5 389.0 395.0 | HS23 HS24 HS25 HS26 HS27 HS28 | 372.4 373.0 378.1 388.0 392.6 | | | |
| | HS11 HS12 HS13 HS14 | 396.0 393.0 399.0 403.0 | HS29 HS30 HS31 HS32 | 385.5 395.9 393.7 384.8 | NC | | |
| | HS15 HS16 HS17 HS18 | 404.0 399.5 394.5 392.5 | HS33 HS34 HS35 HS36 | 385.8 399.0 405.0 400.3 | | | |
| | 41.5.13.4 | Within the R(HD) an | d R(HD-SH) Activity | Areas: | NG RD | | Comment [MSOffice194]: RCL (632) |
| | | | ne maximum height Activity Areas, excep | of buildings above, ot for: | | | |
| | | | than 550 <u>380</u> m ² crea | | | | Comment [MSOffice189]: RCL (632) Jacks Point Landowners, Sally and Clive Coddes (Fd). Tim and Paula |
| | | A medium de under Rule 41 | | elopment consented | | | Clive Geddes (540), Tim and Paula Williams (601), Margaret Joan Williams (605). |
| | | the following recess | sion line <u>s</u> inclined to mmencing at 2.5m a | III protrude through a wards the site at an bove ground level at oundary.<u>:</u> | | | |
| | | thern Boundary: 2.5m | | | | | |
| | | stern and Eastern Bouthern Boundaries: 2. | | | | | |
| | | ble end roofs may per more than one third of | <u>of the gable height.</u> ner may encroach b | recession plane by eyond the recession | | | |
| | | | han 1m in height a Phearest adjacent bo | and width measured oundary | | | |
| | | 0 | an 1m in depth mea the nearest adjacer | sured horizontally at ht boundary. | | | |
| | nor | ecession line restriction common walls share t do not extend beyon | ed at a boundary ar | nd parts of buildings | | | |
| | Advice Note recession pl | e: Refer to Definitions lanes. | s for detail of the inte | rpretation of | | | |

| Table 2 | Standards | for ac | ctivities located in the Jacks Point Zone | Non- compliance Status | |
|---------|---|------------------------------|---|------------------------------|--|
| | Privacy ef Access to | ffects. sunlig | icted to the following: aht and the impacts of shading. cess to views of significance. | | |
| | Visual dor | minano | ce and external appearance. | | Comment [MSOffice190]: RCL (631) and also for consistency with similar rules elsewhere in the PDP |
| | 41.5.13.5 | For: | | | |
| | | a. | Any non-residential activity consented under Rule 41.4.9. | | Comment [MSOffice191]: Sally and |
| | | a. | Any medium density residential housing development consented under Rule 41.4.6. | | Clive Geddes (540), Alexander Schrantz (195), Scope Resources (342), Tim and Paula Williams (601), Margaret Joan Williams (605), and the |
| | | b. | Sites smaller than <u>550</u> <u>380</u> m ² created by subdivision. | | Jacks Point Landowners. Comment [MSOffice192]: RCL (632) |
| | | heigł | naximum height of buildings may exceed the maximum ht stated in (a) above, up to a maximum of 3 storeys or (whichever is lesser). | | |
| | activity loca | ated wi | he height limit in Clause (a) above, for any commercial ithin the EIC Activity Area, consented under Rule num height of any building shall be 15m. | | Comment [MSOffice193]: Sally and Clive Geddes (540), Alexander |
| 41.5.14 | Glare | | | NC | Schrantz (195), Scope Resources (342), Tim and Paula Williams (601), |
| | | | xed lighting shall be directed away from adjacent roads properties. | | Margaret Joan Williams (605), and the Jacks Point Landowners (insofar as this will assist the commercial viability of the Jacks Point village). |
| | 41.5.14.2 | horiz outsi | activity shall result in a greater than 3.0 lux spill, contal and vertical, of light onto any property located ide of the Zone, measured at any point inside the adary of the adjoining property. | | |
| 41.5.15 | Servicing | | | | - |
| | 41.5.15.1 | the p and t | wellings shall connect to reticulated infrastructure for provision of a water supply, wastewater disposal, power telecommunications. Except this rule does not apply to lings located within Activity Areas FP 1 and FP 2. | NC | Comment [MSOffice195]: Sally and |
| | 41.5.15.2 | | ervices, with the exception of stormwater systems, shall eticulated underground. | NC | Clive Geddes (540), Alexander Schrantz (195), Scope Resources (342), Tim and Paula Williams (601), Margaret Joan Williams (605), and the Jacks Point Landowners. |
| 41.5.16 | Building C | overa | ge | | |
| | 41.5.16.1 | build | any site within the R(JP), R(JP-SH) and E Activity Areas, lings shall not exceed a maximum site coverage of ; <u>and</u> | RD | |
| | | <u>On a</u> build 50%. | any site within the R(HD) and R(HD-SH) Activity Areas, lings shall not exceed a maximum site coverage of | | |
| | | hous | opt, in relation to any medium density residential sing development consented under Rule 41.4.6 where a imum site coverage of 55% shall apply. | | |

| Table 2 | Standards f | for activities located in the Jacks Point Zone | Non- compliance Status | | |
|---------|-------------|---|------------------------------|---|--|
| | | Discretion is restricted to all of the following: | | | |
| | | • Urban design. | | | |
| | | Effects on amenity values for neighbours and the character of the Activity Area. | | | Comment [MSOffice196]: No |
| | 41.5.15.2 0 | n any site within the EIC, R(HD), R(HD-SH), buildings shall | | | substantive change - simply shifted the rule to below. |
| | - | not exceed a maximum building coverage of 50%, except: | | | Comment [MSOffice197]: Sally and Clive Geddes (540). |
| | | Residential activity consented under Rule 41.4.6 medium density residential housing, where a maximum site coverage of 70% shall apply; | | | Alexander Schrantz (195), Scope Resources (342), Tim and Paula Williams (601), Margaret Joan Williams (605), and the Jacks Point Landowners (insofar as this will assist the |
| | | b. Any non-residential activity consented under Rule 41.4.7 where a maximum site coverage of 70% shall apply; | | | commercial viability of the Jacks Point village). |
| | | c. This rule shall not apply to sites smaller than 550m ² created by subdivision. | | | Comment [MSOffice198]: Sally and Clive Geddes (540), Tim and Paula Williams (601), and Margaret Joan Williams (605) regarding coverage and |
| | | Except: a.b Residential activity in the R(JP), R(JP-SH), R(HD), and | | | difference in outcomes promoted in various portions (including Geddes' concerns re loss of the ODP 5% |
| | | R(HD-SH) Activity Areas consented under Rule 41.4.6 (medium density residential development) or under Rule 27.7.11.3 or 27.6.1 shall not exceed a maximum site coverage of 55%. | | | building coverage rule). |
| | | Discretion is restricted to all of the following: | | | |
| | | Urban design. | | | |
| | | • Effects on amenity values for neighbours; and, the character of the Activity Area. | | | |
| | | Stormwater management. | | | |
| | 41.5.16.2 | Within the <u>Jacks Point</u> Village Activity Areas <u>maximum</u> <u>building coverage</u> , calculated across the total Activity Area site coverage shall not exceed 60%. | RD | | Comment [SG199]: Sally and Clive |
| | | Discretion is restricted to the matters listed in <u>Rule</u> clause $(41.5.165.2 - 1)$ above. | | Geddes (540), T (601), Margaret, and the Jacks Po this reinstates th | Geddes (540), Tim and Paula Williams (601), Margaret Joan Williams (605), and the Jacks Point Landowners (as this reinstates the calculation technique/ rule from the ODP). |
| | 41.5.16.3 | Within the Village (Homestead Bay) Activity Area, <u>the</u> <u>maximum</u> building coverage, <u>calculated across the total</u> <u>Activity Area</u> shall not exceed <u>60%</u> a maximum of 21,500 m² . | NC <u>RD</u> | | |
| | | Discretion is restricted to the matters listed in Rule (41.5.1651) above. | | | Comment [MSOffice200]: Jardine Family Trust and Remarkables Station Limited (715), Sally and Clive Geddes (540), Tim and Paula Williams (601), and Margaret Joan Williams (605). |
| | | | I | | Comment [MSOffice201]: Non substantive and consequent change resulting from re-numbering |

| Table 2 | Standards for activities located in the Jacks Point Zone | Non- compliance Status | |
|---------|---|------------------------------|--|
| 41.5.17 | Outside storage and non-residential activities | NC | |
| | 41.5.17.1 In relation to non-residential activities, no goods, materials or equipment shall be stored outside a building, except for vehicles associated with the activity parked on the site overnight. | | Comment [MSOffice202]: Consisten t with other chapters of the District Plan this rule is aimed at ensuring avoiding adverse effects of non -residential activities and in particular, home occupations |
| | 41.5.17.2 All manufacturing, altering, repairing, dismantling or processing of any materials, goods or articles shall be carried out within a building except in relation to farming. | | |
| | Except within the Village Activity Areas, where outside storage and activities are permitted. | | |
| 41.5.18 | Location of Retail Activities | NC |] |
| | 41.5.18.1 Retail activities within the R(HD) Activity Areas shall be located within 120 metres of the Primary Road shown on the Structure Plan or within 120 metres of its final formed location. | | |
| 41.5.19 | Temporary and Permanent Storage of Vehicles | NC | |
| | Within the Tablelands Landscape Protection Area (refer Structure Plan), but excluding the Homesite and Lodge Activity Areas (HS) and (L) Activity Areas, there shall be no temporary or permanent siting of: | | Comment [MSOffice203]: Non substantive for legibility only |
| | • Motor vehicles, trailers, caravans, boats or similar objects; | | |
| | Storage containers, workshops, offices, sheds, huts or similar structures (other than public toilets and shelter); and | | |
| | Scaffolding or similar construction materials; | | |
| | Except for temporary filming towers erected during an event and for no more than 7 days either side of an event. | | |
| 41.5.20 | Wetlands | NC | |
| | There shall be no development, landscaping, and/or earthworks within 7 metres of any Wetland area identified on the Structure Plan, except to enable development of pedestrian access (including boardwalks), the erection of fences to control stock or other structures related to the protection of these areas, or to undertake ecological enhancement, including the removal of plant pests. | | Comment [MSOffice204]: Jacks |
| 41.5.21 | Farm buildings within the Open Space Landscape Activity Area | RD | Point Residential No.2 et al (762) Comment [SG205]: Sally and Clive |
| | The construction, replacement or extension of a farm building within the Open Space Landscape Activity Area where the following standards are not met: | | Geddes (540), Margaret Joan Williams (605), JPROA (765), Tim and Paula Williams (601), Alexander Schrantz (195), and Scope Resources (342). |
| | 41.5.21.1 <u>The landholding the farm building shall be located within is</u> <u>greater than 100 ha; and</u> | | |
| | 41.5.21.2 The density of all buildings on the landholding site, inclusive of the proposed building(s) does not exceed one farm building per 50 hectares on the site; and | | |
| | 41.5.21.3 If located within the Peninsula Hill Landscape Protection | | |

Queenstown Lakes District Council Proposed District Plan 2015, Right of Reply chapter 41, Appendix141-32

| Table 2 | Standards for activities located in the Jacks Point Zone | Non- compliance Status | |
|---------|--|------------------------------|--|
| | Area or the Lakeshore Landscape Protection Area, the farm building shall be less than 4m in height and the ground floor area shall be no greater than 100m ² ; and | | |
| | 41.5.21.4 If located elsewhere, the farm building shall be less than 5m in height and the ground floor area shall be no greater than 300m ² ; and | | |
| | 41.5.21.5 Farm buildings shall not protrude onto a skyline or above a terrace edge when viewed from adjoining sites, or formed roads within 2km of the location of the proposed building. | | |
| | Discretion is restricted to the extent to which the scale and location of the farm building is appropriate in terms of: | | |
| | <u>Rural amenity values.</u> | | |
| | Landscape character. | | |
| | • Privacy, outlook, and rural amenity from adjoining properties. | | |
| | <u>Visibility, including lighting.</u> | | |
| | • <u>Scale.</u> | | |
| | • Location. | | |
| | | | |
| 41.5.22 | State Highway Noise | RD | Comment [SG206]: As |
| | Any residential activities located within 80 m of the seal edge of State Highway 6, shall be designed and constructed to meet noise performance standards for noise from traffic on the State Highway that | | recommended in the chapter 36 - Noise reply, this has been relocated to Jacks Point zone chapter for consistency and structural reasons, as the other regidential departers will |
| | will not exceed 35dBA Leq(24 hour) in bedrooms and 40 dBA (Leq (24 | | the other residential chapters will contain noise rules associated with SH setbacks. This is outlined in Mr |
| | hour) for other habitable rooms in accordance with the satisfactory sound levels recommended by Australian and New Zealand Standard | | Ferguson's evidence dated 3 February 2017. |
| | AS/NZ2107:2000 Acoustics – Recommended design sound levels and reverberation times for building interiors. | | |
| | Discretion is restricted to health and residential amenity | | |
| | | | Comment [SG207]: Non substantive |

41.6 Non-Notificiation of Applications

- 41.6.1 Any application for resource consent for controlled activities shall not require the written consent of other persons and shall not be notified or limited-notified.
- 41.6.2 Any application for resource consent for the following restricted discretionary activities shall be considered without public notification but notice shall be served on those persons considered to be adversely affected if the written approval has not been obtained:
 - 41.6.2.1 Rule **41.4.3.3** Residential Units in the FP-2 Activity Area and Visitor Accommodation within FP 1 and FP 2 Activity Areas

Comment [MSOffice208]: Sally and Clive Geddes (540), Alexander Schrantz (195), Scope Resources (342), Tim and Paula Williams (601),

for legibility only

Margaret Joan Williams (605), and the Jacks Point Landowners. Comment [MSOffice209]: Conseque ntial amendment of removing FP-1 and FP-2

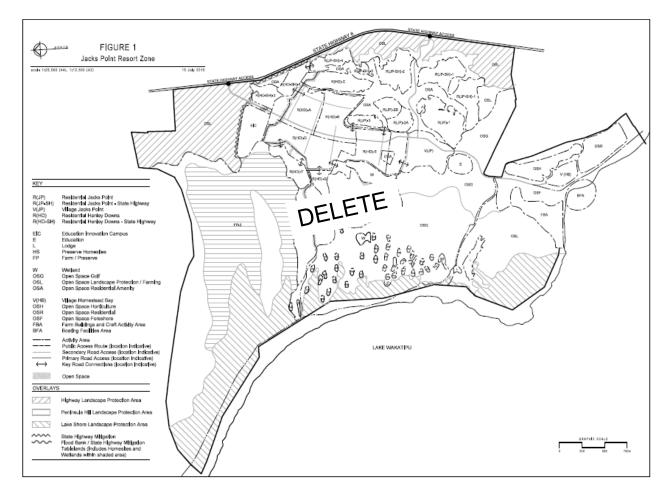
Queenstown Lakes District Council Proposed District Plan 2015, Right of Reply chapter 41, Appendix 141-33

- 41.6.2.2 Rule **41.4.7** Commercial activities, community and visitor accommodation
- 41.6.2.3 Rule **41.4.8** Sale of Liquor
- 41.6.2.4 Rule **41.5.56** Setbacks from Roads and Internal Boundaries
- 41.6.2.5 Rule **41.5.67** Access to the State Highway, only in respect of the New Zealand Transport Agency
- 41.6.2.6 Rule **41.4.3.1** Buildings (including the addition, alteration or construction of buildings) located within the Lodge Activity Areas (L).

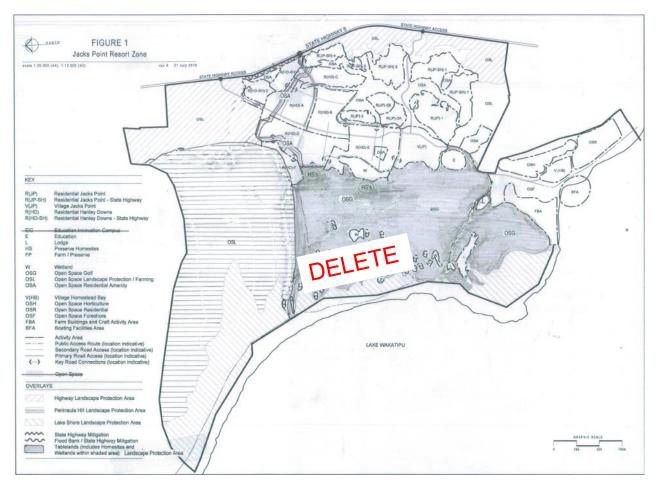
Comment [MSOffice210]: Considere d *ultra vires* for reasons outlined in the Council's legal submissions for Business Hearing Stream 8 dated 13 December 2016.

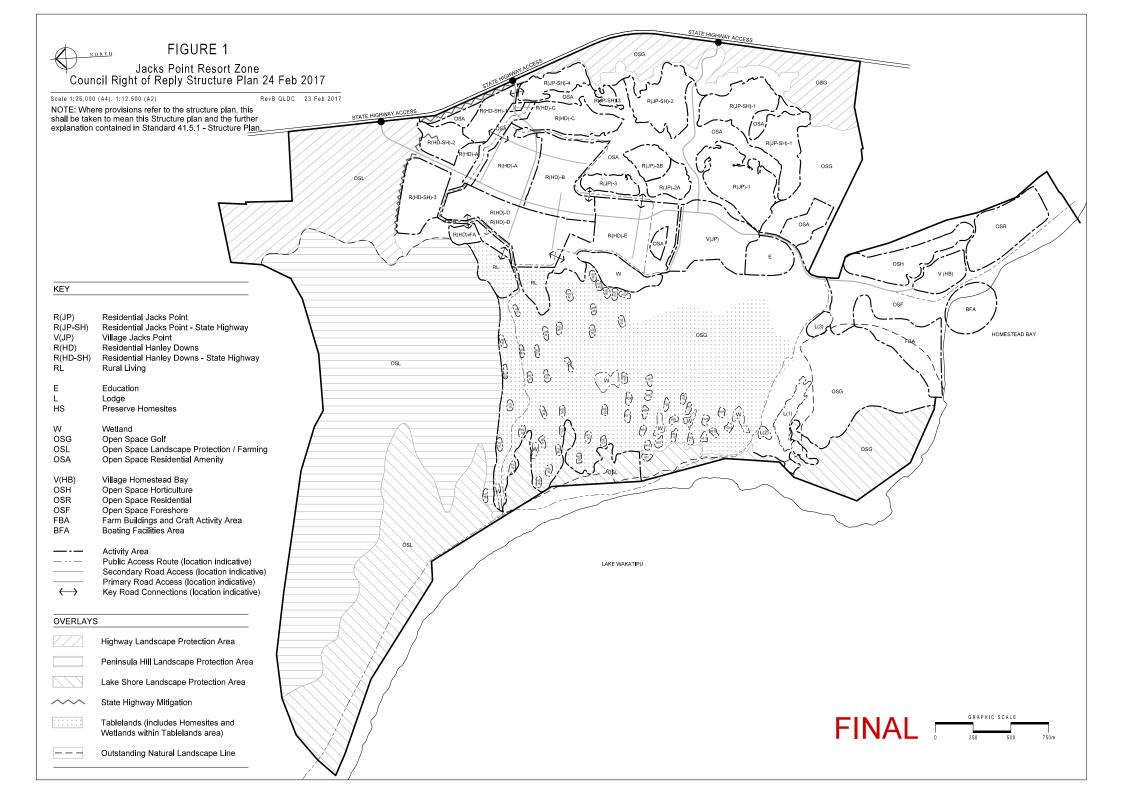
Comment [MSOffice211]: Wildgrass Partnership (567), Sally and Clive Geddes (540), Alexander Schrantz (195), Scope Resources (342), Tim and Paula Williams (601), Margaret Joan Williams (605), and the Jacks Point Landowners (insofar as this will assist the commercial viability of the Jacks Point village).

41.7 Structure Plan



Queenstown Lakes District Council Proposed District Plan 2015, Right of Reply chapter 41, Appendix141-35





41.8 Jacks Point Plant List

TREES

| Botanical Name | Common Name | Sun | Mid Sun | Shade | Moist | Dry | Sheltered | Exposed |
|--|---------------------------|-----|------------|-------|-------|-----|-----------|---------|
| Aristotelia serrata | Wineberry | х | ж | | x | × | | × |
| Carpodetus serratus | Putaputaweta / marbleleaf | х | ж | | x | | × | |
| Coprosma linariifolia | Mikimiki | × | × | | × | × | | × |
| Cordyline australis | Ti kouka / cabbage tree | × | × | | x | x | | × |
| Fuchsia excorticata | Kotukutuku / tree fuchsia | | х | | × | | × | |
| Elaeocarpus hookerianus | Pokaka | | ж | | x | | × | |
| Griselinia littoralis | Kapuka / broadleaf | × | х | | × | х | | × |
| Hoheria Iyallii | Mountain ribbonwood | × | | | × | | | × |
| Melicytus lanceolatus | Mahoe wao | × | х | | × | | × | |
| elicytus ramiflorus | Mahoe / whiteywood | × | x | | × | x | | × |
| Metrosideros umbellata | Southern rata | × | ж | | × | х | | × |
| Myrsine australis | Марои | х | x | × | x | x | | × |
| Nothofagus fusca | Red beech | х | х | | × | х | × | |
| Nothofagus solandri var. cliffortioides | Mountain beech | × | × | | x | × | × | |
| Pennantia corymbosa | Kaikomako | × | х | | x | х | | × |
| Pittosporum eugenioides | Tarata / lemonwood | × | х | | x | х | | × |
| Pittosporum tenuifolium | Kohuhu | × | × | | × | × | | × |
| Podocarpus hallii | Hall's Totara | × | × | | × | × | | × |
| Prumnopitys taxifolia | Matai | | × | × | × | × | × | |
| Pseudopanax crassifolius | Lancewood | × | × | | × | x | | × |
| Sophora microphylla | Kowhai | × | × | | × | × | × | |
| SHRUBS | | | | | | | | |
| Aristotelia fruticosa | Mountain wineberry | × | | | x | | | × |
| Carmichaelia petriei | NZ broom | х | х | х | × | | | × |
| Coprosma crassifolia | NZ Coprosma | х | х | | × | х | | × |
| Coprosma lucida | Shining Karamu | | × | × | × | × | | × |
| Coprosma propinqua | Mingimingi | × | | | × | × | | × |
| Coprosma rugosa | Needle-leaved Mt | × | × | | × | × | | × |
| Corokia cotoneaster | Korokia | × | × | | × | × | | × |
| Cyathodes juniperina | Mingimingi | × | × | | | × | | × |
| Discaria toumatou | Matagouri | × | | | × | x | | × |
| Dracophyllum longifolium | Inaka | x | × | | | x | | × |
| Dracophyllum uniflorum | Turpentine shrub | × | × | | × | | | × |
| Gaultheria antipoda | Tall snowberry | x | | x | x | x | × | |
| Hebe cupressoides | Cypress Hebe | x | | | | x | | × |
| Hebe odora | | × | | | × | | | × |
| Hebe rakaiensis | | × | | | × | × | | × |
| Hebe salicifolia | South Island Koromiko | × | | | × | | | × |
| Hebe subalpina | | × | | | × | × | | × |
| Leptospermum scoparium | Manuka | × | × | | × | × | | × |
| Melicytus alpinus | Porcupine shrub | × | × | | × | x | | × |
| / 1 | | | | | | | | |

Queenstown Lakes District Council Proposed District Plan 2015, Right of Reply chapter 41, Appendix 141-37

Comment [SG212]: Heading of table repeated on each page, for readability purposes.

| Botanical Name | Common Name | Sun | Mid Sun | Shade | Moist | Dry | Sheltered | Exposed |
|---------------------------------------|-----------------------|-----|------------|-------|-------|-----|-----------|---------|
| Myrsine divaricata | Weeping mapou | × | x | | x | × | | × |
| Olearia arborescens | Southern Tree Daisy | × | × | | × | × | | × |
| Olearia avicenniifolia | Tree Daisy | × | | | | × | | × |
| Olearia bullata | | × | | | × | × | | × |
| Olearia cymbifolia | | × | x | | x | × | | × |
| Olearia fragrantissima | | × | | | | x | × | |
| Olearia hectori | | × | | | × | × | | × |
| Olearia lineata | Tree Daisy | × | x | | x | x | | × |
| Olearia nummulariafolia | Tree Daisy | × | | | | × | | × |
| Olearia odorata | Tree Daisy | × | | | × | | × | |
| Ozothamnus sp. | Cottonwood | × | | | × | × | | × |
| Pimelea aridula | NZ daphne | × | | | × | × | | × |
| Pseudopanax colensoi var. ternatus | Mountain three finger | | × | × | × | × | | × |
| GRASSES | | | | | | | | |
| Aciphylla aurea | Golden speargrass | × | | | | × | | ж |
| Aciphylla glaucescens | Blue speargrass | × | | | | × | | × |
| Astelia fragrans | Bush lily | | × | × | × | | × | |
| Astelia nervosa | Mountain Astelia | | × | × | × | × | | ж |
| Carex coriacea | NZ swamp sedge | × | | | × | | | × |
| Carex maorica | Carex | × | × | | × | | | ж |
| Carex secta | Purei | × | x | | x | | | ж |
| Chionochloa conspicua | Bush tussock | × | x | | x | × | | ж |
| Chionochloa rigida | Narrow-leaved snow | × | | | × | × | | × |
| Chionochloa rubra | Red Tussock | × | | | × | × | | × |
| Cortaderia richardii | South Island Toeotoe | × | | | × | × | | × |
| Festuca novae zelandiae | Hard tussock | × | | | | × | | ж |
| Juncus distegus | Wiwi | | × | | × | | | × |
| Juncus gregiflorus | NZ soft rush | | × | | × | | | ж |
| Juncus sarophorus | Wiwi | × | x | | x | | | × |
| Phormium cookianum | Mountain flax | × | | | × | × | | × |
| Phormium tenax | Harakeke/swamp flax | × | | | x | × | | ж |
| Poa cita | Silver tussock | х | | | × | × | | × |
| Schefflera digitata | Seven finger | × | x | | x | × | × | |
| Schoenus pauciflorus | Bog rush | x | | | × | | × | |
| Typha orientalis | Raupo / bullrush | x | | | x | | | × |

Comment [SG212]: Heading of table repeated on each page, for readability purposes.

APPENDIX 2 27 SUBDIVISION AND DEVELOPMENT

Key:

Recommend changes recommended through the Jacks Point right of reply are shown in <u>blue double underlined text</u> for additions and blue strike through text for deletions, Appendix 1 to the Jacks Point right of reply, dated 24 January 2017

Recommend changes to notified chapter recommended through the chapter 41 (Jacks Point) s42A are shown in <u>double underlined text</u> for additions and strike through text for deletions, Appendix 1 to the Jacks Point section 42A report, dated 17 January 2017

<u>Red underlined</u> text for additions and strike through text for deletions (or relocated text), Appendix 1 to Nigel Bryce's Right of Reply, dated 26 August 2016

<u>Green underlined</u> text for additions and strike through text for deletions, dated 29 July 2016 (Additional Information)

Red text in comment bubbles for additions as at 19 July 2016, which updates referencing in response to the Panel's Minute dated 7 July 2016 concerning references to PDP provisions.

<u>Black underlined</u> text for additions and strike through text for deletions or relocated, Appendix 1 to Nigel Bryce's s42A report, dated 29 June 2016.

27 Subdivision and Development

27.1 Purpose

Subdivision and the resultant development enables the creation of new housing and land use opportunities, and is a key driver of the District's economy. The council will support subdivision that is well designed, is located in the appropriate locations anticipated by the District Plan with the appropriate capacity for servicing and integrated transportation.

All subdivision requires resource consent as a discretionary activity unless specified as a permitted activity. It is recognised that subdivisions will have a variable nature and scale with different issues to address. Good subdivision design, servicing and the management of natural hazards are underpinned by logic and a shared objective to create healthy, attractive and safe places.

Good subdivision creates neighbourhoods and places that people want to live or work within, and should also result in more environmentally responsive development that reduces car use, encourages walking and cycling, and maximises access to sunlight.

Good subdivision design will be encouraged by the use of the QLDC Land Development and Subdivision Code of Practice, and the QLDC Subdivision Design Guidelines 2015. The Subdivision Design Guidelines 2015 includes subdivision and urban design principles and outcomes that se are guiding principles to give effect to the objectives and policies of the Subdivision and Strategic Directions Chapters, in both designing and assessing subdivision proposals. Proposals at odds with these Comment [RC1]: Consequential amendment as a consequence of changes to rule framework.
 Comment [RC2]: Submission 383.47

documents are not likely to be consistent with the policies of the Subdivision and Strategic Directions chapters, and therefore, may not achieve the purpose of the RMA. <u>The purpose of the QLDC Land Development and Subdivision Code of Practice is to provide a best practice guideline for subdivision and development infrastructure in the District.</u>

Except where specific provisions are provided to assess subdivision, such as the Rural, Gibbston and Rural Lifestyle Zones, t-The subdivision chapter is the primary method to ensure that the District's neighbourhoods are quality environments that take into account the character of local places and communities.

Infrastructure upgrades necessary to support subdivision and future development are to be undertaken and paid for by subdividers and developers in accordance with the Council's 10 Year Plan Development Contributions Policy.

27.2 Objectives and Policies – district wide

27.2.1 Objective - Subdivision will <u>create enable</u> quality environments that ensure the District is a desirable place to live, visit, work and play.

Policies

- 27.2.1.1 Require subdivision infrastructure to be consistent with the QLDC Land Development and Subdivision Code of Practice constructed, and designed to an appropriate standard that and is fit for purpose, while recognising opportunities for innovative design.
- 27.2.1.2 Support <u>To enable</u> subdivision that is consistent with the QLDC Subdivision Design Guidelines <u>2015</u>, recognising that good subdivision design responds to the neighbourhood context and the opportunities and constraints of the application site.
- 27.2.1.3 Require that allotments are a suitable size and shape, and are able to be serviced and developed to the anticipated land use of the applicable zone.
- 27.2.1.4 Where <u>m</u>-Discourage non-compliance with minimum allotment sizes are not proposed to be achieved, however where minimum allotment sizes are not achieved consideration will be given to whether the extent to which any adverse effects are mitigated or compensated by achieving providing:
 - i. desirable urban design outcomes.
 - ii. greater efficiency in the development and use of the land resource.
 - iii. affordable or community housing.
- 27.2.1.5 The Council recognises that there is an expectation by future landowners that the effects and resources required of by anticipated land uses will have been resolved through the subdivision approval process.
- 27.2.1.6 Ensure the requirements of other relevant agencies are fully integrated into the subdivision development process.

Comment [RC3]: Officer suggested amendment given that Code of Practice refers specifically to 'subdivision infrastructure.'

Comment [RC4]: Submission 248.9, 567.16, FS1117.225, 806.170, 632.6, 806.171

Comment [RC5]: Submission 453.12

Comment [RC6]: Grammatical change as a consequence of submission 453.12

Comment [RC7]: Submission 453.13

- 27.2.1.7 Recognise there will be certain subdivision activities, such as boundary adjustments, that are undertaken only for ownership purposes and will not require the provision of services.
- 27.2.1.8 Avoid subdivision of a residential flat from a residential unit, except where it can be demonstrated that the subdivision will not result in an increase in the level of non-compliance with the standards of the underlying zone.
- 27.2.1.9 Avoid the subdivision of land resulting in the division of a residential building platform.

27.2.2 Objective - Subdivision design achieves benefits for the subdivider, future residents and the community.

Policies

- 27.2.2.1 Ensure subdivision design provides a high level of amenity for future residents by aligning roads and allotments to maximise sunlight access.
- 27.2.2.2 Ensure subdivision design maximises the opportunity for buildings to front the road.
- 27.2.2.3 Locate Oopen spaces and reserves are located in appropriate locations having regard to topography, accessibility, use and ease of maintenance, while ensuring these areas and are a practicable size for their intended use.
- 27.2.2.4 Subdivision <u>shall seek to provide for will have</u> good and integrated connections and accessibility to:

i. existing and planned areas of employment;

ii._community_activities and facilities;

iii. services;

iv. trails and trail connections;

v. public transport; and

vi. existing and planned adjoining neighbourhoods, both within and adjoining the subdivision area.

- 27.2.2.5 Subdivision design will provide for safe walking and cycling connections that reduce vehicle dependence within the subdivision.
- 27.2.2.5 Subdivision design will integrate neighbourhoods by creating and utilising connections that are easy and safe to use for pedestrians and cyclists and that reduce vehicle dependence within the subdivision.
- 27.2.2.6 Encourage innovative subdivision design that responds to the local context, climate, landforms and opportunities for views or shelter.

Comment [RC8]: Submission 632.44

Comment [RC10]: Submission 524.45

Comment [RC11]: Submission 671.5

and 625.13

Comment [RC9]: Grammatical change as a consequence of submission 632.44

- 27.2.2.7 Encourage informal surveillance of streets and the public realm for safety by requiring that the minority of allotments within a subdivision are fronting, or have primary access to, cul-de-sacs and private lanes.
- 27.2.2.8 Encourage Promote informal surveillance for safety by ensuring through overlooking of open spaces and transport corridors from are visible and overlooked by adjacent sites and dwellings and by effective lighting.
- 27.2.2.9 Manage subdivision within or near to electricity transmission corridors and electricity sub-transmission lines to facilitate good amenity and urban design outcomes, while minimising avoiding potential adverse effects (including reverse sensitivity effects) on the National Grid and electricity sub-transmission lines transmission network.
- 27.2.3 Objective Recognise t The potential of small scale and infill subdivision be recognised and provided for while acknowledging that the opportunities to undertake comprehensive their design are limited limitations.

Policies

- 27.2.3.1 Acknowledge that small scale subdivision, (for example subdivision involving the creation of fewer than four allotments), and infill subdivision where the subdivision involves established buildings, might have limited opportunities to give effect to policies 27.2.2.4, 27.2.2.6<u>5</u> and 27.2.2.8<u>7</u>.
- 27.2.3.2 While acknowledging potential limitations, encourage small scale and infill subdivision to:
 - Ensure lots are shaped and sized to allow adequate sunlight to living and outdoor spaces, and provide adequate on-site amenity and privacy;
 - ii. Where possible, locate lots so that they over-look and front road and open spaces;
 - iii. Where possible, a<u>A</u>void the creation of multiple rear sites, <u>unless</u> except where this is not practicable;
 - iv. Where buildings are constructed with the intent of a future subdivision, encourage site and development design to maintain, create and enhance positive visual coherence of the development with the surrounding neighbourhood;
 - v. Identify and create opportunities for connections to services and facilities in the neighbourhood.
- 27.2.4 Objective Identify, incorporate and enhance nNatural features, indigenous biodiversity and heritage values are identified, incorporated and enhanced within subdivision design.

Policies

| [| Comment [RC12]: Submission 632.59 |
|----------|---|
| | |
| [| Comment [RC13]: Dowd for Aurora (635) |
| | · |
| | Comment [RC14]: A MacLeod for Transpower |
| | Comment [RC15]: Dowd for Aurora (635) |
| \sim 1 | (635) |
| ، ر ۲ | () |
| | Comment [RC16]: Submission 805.64, 635.37, 719.134 |

Comment [RC17]: Grammatical change as a consequence of submission 632.60

Comment [RC18]: Submission 453

Comment [RC19]: Officer suggested amendment to remove any ambiguity around the term 'natural features'.

Comment [RC20]: Grammatical change to read more like an outcome statement, and submission 806.180.

Queenstown Lakes District Council Proposed District Plan 2015

- 27.2.4.1 Enhance biodiversity, riparian and amenity values by incorporating existing and planned waterways and vegetation into the design of subdivision, transport corridors and open spaces.
- 27.2.4.2 Ensure that subdivision and changes to the use of land that result from subdivision do not reduce the values of heritage items and protected features scheduled or identified in the District Plan.
- 27.2.4.3 The Council will support subdivision design that includes the joint use of stormwater and flood management networks with open spaces and pedestrian/cycling transport corridors and recreational opportunities where these opportunities arise.
- 27.2.4.3 Encourage Provide for the protection of heritage and archaeological sites, and avoid the unacceptable loss of archaeological sites and heritage items in the first instance, and where effects on these features cannot be reasonably avoided, effects shall be mitigated to an extent that is proportionate to the level of significance of the feature.
- 27.2.4.4 Ensure opportunity for the input of the applicable agencies where the subdivision and resultant development could modify or destroy any archaeological sites.
- 27.2.4.6 Encourage subdivision design to protect and incorporate archaeological sites or cultural features, recognising these features can contribute to and create a sense of place. Where applicable, have regard to Maori culture and traditions in relation to ancestral lands, water, sites, wahi tapu and other taonga.
- 27.2.4.7 Encourage initiatives to protect and enhance landscape, vegetation and indigenous biodiversity by having regard to:
 - i. Whether any landscape features or vegetation are of a sufficient value that they should be retained and the proposed means of protection;
 - ii. Where a reserve is to be set aside to provide protection to vegetation and landscape features, whether the value of the land so reserved should be off-set against the development contribution to be paid for open space and recreation purposes.
- 27.2.4.6 Ensure that new subdivisions and developments recognises, incorporates and where appropriate adopt suitable measures to enhances existing established protected indigenous vegetation.

For the purposes of this policy, the adoption of suitable measures to enhance existing established protected indigenous vegetation may include, but not be limited to protective fencing, destocking, removal of existing wilding species and invasive weeds or active ecological restoration with indigenous tree and shrub species common to the area. Comment [RC21]: Resiting of notified Policy 27.2.4.3 to redrafted Policy 27.2.5.13

Comment [RC22]: Officer suggested amendment to better align policy with RMA provisions

| Comment [I and 806 | RC23]: Submissions 632 |
|-----------------------------|--|
| Comment [] 27.2.4.6, now | RC24]: Notified Policy redrafted Policy 27.2.4.5. |

Comment [RC25]: Notified Policy 27.2.4.7, now redrafted Policy 27.2.4.6.

Comment [RC26]: Proposed New Policy 27.2.4.7

Queenstown Lakes District Council Proposed District Plan 2015

27.2.5 Objective - Require <u>i-Infrastructure</u> and services are provided to <u>new</u> lots <u>subdivisions</u> and developments. in <u>anticipation</u> of the likely effects of land use activities on those lots and within overall developments.

Policies

Transport, Access and Roads

27.2.5.1 Integrate subdivision roading with the existing road networks in an a safe and efficient manner that reflects expected potential traffic levels and the provision for safe and convenient walking and cycling.

> For the purposes of this policy, reference to 'potential traffic levels' refers to those traffic levels anticipated by the zoning of the District Plan.

- 27.2.5.2 Ensure safe and efficient pedestrian, cycle and vehicular access is provided to all lots created by subdivision and to all developments.
- 27.2.5.3 Provide <u>linkages to public transport networks</u>, trail, walking, <u>and cycling</u> <u>networks</u> and <u>public transport linkages</u>, where useful linkages can be developed.
- 27.2.5.4 The design of subdivision and roading networks to recognise <u>To ensure</u> the physical and visual effects of subdivision and roading are minimised by <u>utilising existing</u> topographical features. to ensure the physical and visual effects of subdivision and roading are minimised.
- 27.2.5.5 Ensure appropriate design and amenity associated with roading, vehicle access ways, trails and trail connections, walkways and cycle ways within subdivisions are provided for by having regard to:
 - i. The location, alignment, gradients and pattern of roading, vehicle parking, service lanes, access to lots, trails, walkways and cycle ways, and their safety and efficiency.
 - ii. The number, location, provision and gradients of access ways and crossings from roads to lots for vehicles, cycles and pedestrians, and their safety and efficiency.
 - iii. The standard of construction and formation of roads, private access ways, vehicle crossings, service lanes, walkways, cycle ways and trails.
 - iv. The provision and vesting of corner splays or rounding at road intersections.
 - v. The provision for and standard of street lighting, having particular regard to the siting and location, the provision for public safety and to the avoidance of upward light spill on the night sky.

Comment [RC34]: Submission 632.53

- vi. The provision of appropriate tree planting within roads.
- vii. Any requirements for widening, formation or upgrading of existing roads.

Queenstown Lakes District Council Proposed District Plan 2015

Comment [RC29]: Submission 719.134

Comment [RC30]: Officer suggested amendment given that Code of Practice is based on 'potential' demand not expected.

Comment [RC28]: Submission 635.35

Comment [RC31]: Submission 798.49

Comment [RC32]: Submission 632.47

Comment [RC33]: Submission 671.5 and 625.13

ays,

289.18

- viii. Any provisions relating to access for future subdivision on adjoining land.
- ix. The provision of public transport routes <u>and improved linkages to</u> <u>public transport routes</u> and bus shelters.

Water supply, stormwater, wastewater

27.2.5.6 All new lots shall be provided with connections to a reticulated water supply, stormwater disposal and/or sewage treatment and disposal system, where such systems are available or should be provided for.

Water

- 27.2.5.7 Ensure water supplies are of a sufficient capacity, including fire fighting requirements, and of a potable standard, for the anticipated land uses on each lot or development.
- 27.2.5.8 Encourage the efficient and sustainable use of potable water by acknowledging that the Council's reticulated potable water supply may be restricted to provide primarily for households' living and sanitation needs and that water supply for activities such as irrigation and gardening may be expected to be obtained from other sources.
- 27.2.5.9 Encourage initiatives to reduce water demand and water use, such as roof rain water capture and use and greywater recycling.
- 27.2.5.10 Ensure appropriate water supply, design and installation by having regard to:
 - i. The availability, quantity, quality and security of the supply of water to the lots being created;
 - ii. Water supplies for fire fighting purposes;
 - iii. The standard of water supply systems installed in subdivisions, and the adequacy of existing supply systems outside the subdivision;
 - iv. Any initiatives proposed to reduce water demand and water use.
- 27.2.5.11 Ensure that the provision of any necessary additional infrastructure for water supply, stormwater disposal and/or sewage treatment and disposal and the upgrading of existing infrastructure is undertaken and paid for by subdividers and developers in accordance with the Council's 10 Year Plan Development Contributions Policy.

Stormwater

- 27.2.5.12 Ensure appropriate stormwater design and management by having regard to:
 - Recognise and encourage v Viable alternative design for stormwater management that minimises run-off and recognises stormwater as a resource through re-use in open space and landscape areas;
 - ii. The capacity of existing and proposed stormwater systems;

Queenstown Lakes District Council Proposed District Plan 2015

Comment [RC37]: Officer suggested amendment to improve policy.

Comment [RC36]: Submission 798.50

- iii. The method, design and construction of the stormwater collection, reticulation and disposal systems, including connections to public reticulated stormwater systems;
- iv. The location, scale and construction of stormwater infrastructure;
- v. The effectiveness of any methods proposed for the collection, reticulation and disposal of stormwater run-off, including opportunities to maintain and enhance water quality through, including the control of water-borne contaminants, litter and sediments, and the control of peak flow.
- 27.2.5.13 The Council will support subdivision design that includes the joint use of stormwater and flood management networks with open spaces and pedestrian/cycling transport corridors and recreational opportunities where these opportunities arise, provided maintenance and operation requirements are acceptable to Council if the assets are to be vested.

For the purpose of this policy, term 'acceptable to Council' means that any system shall be appropriate from a Council maintenance and operation perspective and shall be fit for purpose once vested. Where land is to be vested as reserve, Council will ensure that the open space area is of a sufficient size, gradient and surface to be useful, and can be maintained at a reasonable cost to the Council.

Wastewater

27.2.5.14 Treating and dispose ing of sewage is provided for in a manner that:

i. is consistent with <u>m Maintains</u> ing public health; and

- ii. <u>a-Avoids</u> or mitigates adverse effects on the environment in the first instance; and
- iii. Where effects on the environment cannot be reasonably avoided, effects shall be minimised to an extent that is proportionate to the level of significance of the effects.
- 27.2.5.15 Ensure appropriate sewage treatment and disposal by having regard to:
 - i. The method of sewage treatment and disposal;
 - ii. The capacity of, and impacts on, the existing reticulated sewage treatment and disposal system;
 - iii. The location, capacity, construction and environmental effects of the proposed sewage treatment and disposal system.
- 27.2.5.16 Ensure that the design and provision of any necessary infrastructure at the time of subdivision takes into account the requirements of future development on land in the vicinity.

Comment [RC38]: Submission 632 49

Comment [RC39]: Resiting of existing Policy 27.2.4.3

Comment [RC40]: Officer suggested amendment

Comment [RC41]: Submission 632.50

Energy Supply and Telecommunications

- 27.2.5.17 To ensure adequate provision is made for the supply and installation of reticulated energy, including street lighting, and communication facilities for the anticipated land uses while:
 - i. Providing flexibility to cater for advances in telecommunication and computer media technology, particularly in remote locations;
 - ii. Ensure the method of reticulation is appropriate for the visual amenity and landscape values of the area by generally requiring services are underground and in the context of rural environments where this may not be practicable, infrastructure is sited in a manner that does not adversely impact upon visual amenity and landscape values of the receiving environment;
 - iii. Have regard to the design, location and direction of lighting to avoid upward light spill, recognising the night sky as an element that contributes to the District's sense of place;
 - iv. Generally require connections to electricity supply and telecommunications systems to the boundary of the net area of the lot, other than lots for access, roads, utilities and reserves. Where the subdivision provides for a residential building platform the proposed connections to electricity supply and telecommunications systems shall be established to the residential building platform.

Easements

- 27.2.5.18 Ensure that services, shared access and public access is identified and managed by the appropriate easement provisions.
- 27.2.5.19 Ensure that easements are of an appropriate size, location and length for the intended use of <u>both the land and easement</u>.

27.2.6 **Objective - Cost of services to be met by subdividers.**

Policies

- 27.2.6.1 In accordance with Council's 10 Year Plan Development Contributions <u>Policy</u>, <u>R</u> require subdividers and developers to meet the costs of the provision of new services or the extension or upgrading of existing services (including head works), that are attributable to the effects of the subdivision or development, including where applicable:
 - i. roading, walkways and cycling trails;
 - ii. water supply;
 - iii. sewage collection, treatment and disposal;
 - iv. stormwater collection, treatment and disposal;
 - v. trade waste disposal;

Queenstown Lakes District Council Proposed District Plan 2015

Comment [RC42]: Officer suggested amendment

27-9

- vi. provision of energy;
- vii. provision of telecommunications and computer media;
- viii. provision of reserves and reserve improvements.
- 27.2.6.2 Contributions will be in accordance with Council's 10 Year Plan Development Contributions Policy.

27.2.7 **Objective - Create esplanades where opportunities arise.**

Policies

27.2.7.1 Create esplanades reserves or strips where opportunities exist, particularly where the subdivision would provide nature conservation, natural character, natural hazard mitigation, infrastructural or recreational benefits <u>is of large-scale or has an impact on the District's landscape</u>. In particular, Council will encourage esplanades where they:

- i. are important for public access or recreation, would link with existing or planned trails, walkways or cycleways, or would create an opportunity for public access;
- ii. have high actual or potential value with regard to the maintenance of indigenous biodiversity;
- iii. comprise significant indigenous vegetation or significant habitats of indigenous fauna;
- iv. are considered to comprise an integral part of an outstanding natural feature or landscape;
- v. would benefit from protection, in order to safeguard the life supporting capacity of the adjacent lake and river;
- vi. would not put an inappropriate burden on Council, in terms of future maintenance costs or issues relating to natural hazards affecting the land.
- 27.2.7.2 Avoid reducing the width of esplanade reserves or strips, or the waiving of the requirement to provide an esplanade reserve or strip, except where the following apply:
 - i. safe public access and recreational use is already possible and can be maintained for the future;
 - ii. it can be demonstrated that a full width esplanade reserve or strip is not required to maintain the natural functioning of adjoining rivers or lakes;
 - iii. a reduced width in certain locations can be offset by an increase in width in other locations or areas, which would result in a positive public benefit in terms of access and recreation.

Comment [RC43]: Consequential amendment as a result of amendment in Policy 27.2.6.1

Comment [RC44]: Submission 632.55

- 27.2.7.2 27.2.7.3 To use opportunities through the subdivision process to improve the level of protection for the natural character and nature conservation values of lakes and rivers, as provided for in Section 230 of the Resource Management Act 1991.
- 27.2.8 Objective Facilitate b Boundary adjustments, cross-lease and unit title subdivision are provided for. , and where appropriate, provide exemptions from the requirement of esplanade reserves.

Policies

27.2.8.1 Enable minor cross-lease and unit title subdivision of existing units without the need to obtain resource consent where there is no potential for adverse effects associated with the change in boundary location.

For clarity this policy does not provide for the subdivision of approved residential building platforms located within the Rural and Rural Lifestyle Zones.

- 27.2.8.2 Ensure boundary adjustment, cross-lease and unit title subdivisions are appropriate with regard to:
 - i. The location of the proposed boundaries;
 - In rural areas, the location of boundaries with regard to approved residential building platforms, existing buildings, and vegetation patterns and existing or proposed accesses;
 - iii. Boundary treatment;
 - iv. The location of existing or proposed accesses and Eeasements for access and services.
- 27.2.8.3 Provide for unit title, strata title or cross lease subdivision of existing approved buildings where land use consent is approved for a multi unit commercial or residential development, including visitor accommodation development and the unit title, strata-title or cross lease subdivision is undertaken in accordance with the approved land use consent.

27.3 Location-specific objectives and policies

In addition to the district wide objectives and policies in Part 27.2, the following objectives and policies relate to subdivision in specific locations.

27.3.1 Objective - Peninsula Bay, Ensure effective public access is provided throughout the Peninsula Bay land.

Policies

27.3.1.1 Ensure that before any subdivision or development occurs within the Peninsula Bay Low Density Residential Zone, a subdivision consent has been approved confirming easements for the purposes of public access through the Open Space Zone.

Comment [RC45]: Grammatical change to read more like an outcome statement

Comment [RC46]: Submission 383.48

Comment [RC47]: Submission 719.140

Comment [RC48]: Relocated from Notified Section 27.7 (page 15)

Comment [RC49]: Relocated from Notified Objective 27.7.1 (page 15)

Comment [RC50]: Relocated from Notified Policy 27.7.1.1 (page 15)

Queenstown Lakes District Council Proposed District Plan 2015

SUBDIVISION and DEVELOPMENT 27 Within the Peninsula Bay site, to ensure that public access is established 27.3.1.2 through the vesting of reserves and establishment of easements prior to any further subdivision. Comment [RC51]: Relocated from Notified Policy 27.7.1.2 (page 15) 27.3.1.3 Ensure that easements for the purposes of public access are of an appropriate size, location and length to provide a high quality recreation resource, with excellent linkages, and opportunities for different community groups. Comment [RC52]: Relocated from Notified Policy 27.7.1.3 (page 15) 27.3.2 Objective - Kirimoko, Wanaka – To create a liveable urban environment that achieves best practice in urban design: the protection and incorporation of landscape and environmental features into the design of the area; and high quality built form. Comment [RC53]: Relocated from ied Objective 27.7.2 (page 16) Policies 27.3.2.1 Protect the landscape quality and visual amenity of the Kirimoko Block and preserve sightlines to local natural landforms. Comment [RC54]: Relocated from Notified Policya 27.7.2.1 (page 16) 27.3.2.2 Protect the natural topography of the Kirimoko Block and incorporate existing environmental features into the design of the site. Comment [RC55]: Relocated from Notified Policy 27.7.2.2 (page 16) Ensure that urban development of the site is restricted to lower areas and 27.3.2.3 areas of concealed topography, such as gullies (all zoned Low Density Residential) and that visually sensitive areas such as the spurs are left undeveloped (building line restriction area). Comment [RC56]: Relocated from Notified Policy 27.7.2.3 (page 16) 27.3.2.4 Ensure the provision of open space and community facilities that are suitable for the whole community and that are located in safe and accessible areas. Comment [RC57]: Relocated from Notified Policy 27.7.2.4 (page 16) Develop an interconnected network of streets, footpaths, walkways and 27.3.2.5 open space linkages that facilitate a safe, attractive and pleasant walking, cycling and driving environment. Comment [RC58]: Relocated from Notified Policy 27.7.2.5 (page 16) Provide for road and walkway linkages to neighbouring developments. 27.3.2.6 Comment [RC59]: Relocated from Notified Policy 27.7.2.6 (page 16) 27.3.2.7 Ensure that all roads are designed and located to minimise the need for extensive cut and fill and to protect the natural topographical layout and features of the site. Comment [RC60]: Relocated from Notified Policy 27.7.2.7 (page 16) 27.3.2.8 Minimise disturbance of existing native plant remnants and enhance areas of native vegetation by providing linkages to other open space areas and to areas of ecological value. Comment [RC61]: Relocated from Notified Policy 27.7.2.8 (page 16) Design for stormwater management that minimises run-off and recognises 27.3.2.9 stormwater as a resource through re-use in open space and landscape areas. Comment [RC62]: Relocated from Notified Policy 27.7.2.9 (page 16) 27.3.2.10 Require the roading network within the Kirimoko Block to be planted with appropriate trees to create a green living environment appropriate to the areas. Comment [RC63]: Relocated from Notified Policy 27.7.2.10 (page 16)

27-12

27.3.3 Objective - Large Lot Residential Zone between Studholme Road and Meadowstone Drive - Ensure protection of I Landscape and amenity values in recognition of the zone's low density character and transition with rural areas <u>be recognised and protected.</u>

Policies

- 27.3.3.1 Have regard to the impact of development on landscape values of the neighbouring rural areas and features of these areas, with regard to minimising the prominence of housing on ridgelines overlooking the Wanaka township.
- 27.3.3.2 Subdivision and development within land <u>located on the northern side of</u> <u>Studholme Road identified as 'Urban Landscape Protection' by the</u> 'Wanaka Structure Plan 2007' shall have regard to the adverse effects of development and associated earthworks on slopes, ridges and skylines.
- 27.3.4 Objective Bob's Cove Rural Residential Zone (excluding sub-zone) - Recognise t The special character of the Bob's Cove Rural Residential Zone is recognised and provided for.

Policies

- 27.3.4.1 Have regard to the need to provide for street lighting in the proposed subdivision. If street lighting is required in the proposed subdivision to satisfy the Council's standards, then i In order to maintain the rural character of the zone, the all street lighting shall be low in height from the ground, of reduced lux spill and directed downwards to avoid adverse effects on the night sky.
- 27.3.5 Objective Ferry Hill Rural Residential Sub Zone Maintain and enhance <u>The</u> visual amenity values and landscape character within and around the Ferry Hill Rural Residential Sub Zone <u>to be</u> maintained and enhanced.

Policies

- 27.3.5.1 Enable subdivision which provides for appropriate, integrated and orderly development in accordance with the Concept Development Plan for the Ferry Hill Rural Residential sub-zone located in Chapter 22 (at part 22.7.2) and in accordance with the Concept Development Plan set out in part 27.14.
- 27.3.6 Objective Makarora Rural Lifestyle Zone The avoidance or mitigation of the effects of natural hazards are avoided or mitigated and the maintenance and enhancement of landscape character, visual amenity and nature conservation values are maintained or enhanced.

Policies

Natural Hazards

27.3.6.1 Particular regard shall be had to the avoidance or mitigation of natural hazards identified on the Council's hazard register associated with the

Queenstown Lakes District Council Proposed District Plan 2015

27-13

Comment [RC64]: Grammatical change to read more like an outcome statement

Comment [RC65]: Relocated from Notified Objective 27.7.4 (page 17)

Comment [RC66]: Relocated from Notified Policy 27.7.4.1 (page 17)

Comment [RC67]: Relocated from Notified Policy 27.7.4.2 (page 17)

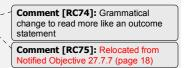
Comment [RC68]: Grammatical change to read more like an outcome statement Comment [RC69]: Relocated from Notified Objective 27.7.5 (page 17)

Comment [RC70]: Relocated from Notified Policy 27.7.5.1 (page 17)

Comment [RC71]: Grammatical change to read more like an outcome statement

Comment [RC72]: Relocated from Notified Objective 27.7.6 (page 17)

Comment [RC73]: Consequential amendment as a result of new Location Specific Rules under 27.7 and the relocation of Policy 27.7.6.1 into the rules under 27.7.



location of a building platform and future anticipated land uses within the building platform.

27.3.6.2 The Council shall be satisfied as to whether consultation has been undertaken with the Otago Regional Council with regard to any matters associated with defences against water, and in particular taken the opportunity to reconcile any potential issues associated with flood defence works encouraged by the Otago Regional Council, and the District Plan's objectives, policies and servicing standards for subdivision in the Makarora Rural Lifestyle Zone.

Landscape Values, Rural Character

- 27.3.6.3 In recognition of the landscape values within the Makarora Rural Lifestyle Zone, regard shall be had to the potential merits with the concentration or clustering of built form to areas with high potential to absorb development while retaining areas that are more sensitive in their natural state.
- 27.3.6.4 In considering the appropriateness of the form and density of development, including the identification of building platforms in the Makarora Rural Lifestyle Zone the following matters shall be taken into account:
 - i. The extent to which the location and size of proposed building platforms either detracts from or has the potential to enhance landscape values and rural character;
 - whether and to what extent there is the opportunity for the aggregation of built development to utilise common access ways including pedestrian linkages, services and commonly-held open space (i.e. open space held in one title whether jointly or otherwise);
 - iii. whether and to what extent development is concentrated/clustered in areas with a high potential to absorb development while retaining areas that are more sensitive in their natural state.
- 27.3.7 Objective Wyuna Station Rural Lifestyle Zone To provide for a deferred rural lifestyle zone on the terrace to the east of, and immediately adjoining, the Glenorchy Township.

Policies

- 27.3.7.1 Prohibit or defer development of the zone until such a time that:
 - i. the zone can be serviced by a reticulated wastewater disposal scheme within the property that services both the township and proposed zone. This may include the provision of land within the zone for such purpose; or
 - ii. the zone can be serviced by a reticulated wastewater disposal scheme located outside of the zone that has capacity to service both the township and proposed zone; or
 - iii. the zone can be serviced by an on-site (individual or communal) wastewater disposal scheme no sooner than two years from the zone

Comment [RC76]: Relocated from Notified Policy 27.7.7.1 (page 18)

Comment [RC77]: Relocated from Notified Policy 27.7.7.2 (page 18)

Comment [RC78]: Relocated from Notified Policy 27.7.3 (page 18)

Comment [RC79]: Relocated from Notified Policy 27.7.7.4 (page 18)

Comment [RC80]: Relocated from Notified Objective 27.7.8 (page 19)

becoming operative on the condition that should a reticulated scheme referred to above become available and have capacity within the next three years then all lots within the zone shall be required to connect to that reticulated scheme.

27.3.8 Objective - Wyuna Station Rural Lifestyle Zone - Subject to Objective 27.7.7 27.3.7 to enable rural living development is enabled in a way that maintains the visual amenity values that are experienced from the Glenorchy Township, Oban Street and the Glenorchy-Paradise Road.

Policies

- 27.3.8.1 The subdivision design, identification of building platforms and associated mitigation measures shall ensure that built form and associated activities within the zone are reasonably inconspicuous when viewed from Glenorchy Township, Oban Street or the Glenorchy-Paradise Road. Measures to achieve this include:
 - i. Prohibiting development over the sensitive areas of the zone via building restriction areas;
 - ii. Appropriately locating buildings within the zone, including restrictions on future building bulk;
 - iii. Using excavation of the eastern part of the terrace to form appropriate building platforms;
 - iv. Using naturalistic mounding of the western part of the terrace to assist visual screening of development;
 - v. Using native vegetation to assist visual screening of development;
 - vi. The maximum height of buildings shall be 4.5m above ground level prior to any subdivision development.
- 27.3.8.2 Maintain and enhance the indigenous vegetation and ecosystems within the building restriction areas of the zone and to suitably and comprehensively maintain these areas into the future. As a minimum, this shall include:
 - i. Methods to remove or kill existing wilding exotic trees and weed species from the lower banks of the zone area and to conduct this eradication annually;
 - Methods to exclude and/or suitably manage pests within the zone in order to foster growth of indigenous vegetation within the zone, on an ongoing basis;
 - iii. A programme or list of maintenance work to be carried out on a year to year basis on order to bring about the goals set out above.

Comment [RC81]: Relocated from Notified Policy 27.7.8.1 (page 19)

Comment [RC82]: Grammatical change to read more like an outcome statement

Comment [RC83]: Relocated from Notified Objective 27.7.9 (page 19)

Comment [RC84]: Relocated from Notified Policy 27.7.9.1 (page 19)

Comment [RC85]: Relocated from Notified Policy 27.7.9.2 (page 19 and 27-20)

27.3.9 Objective - Industrial B Zone

Policies

i. Reserved for Stage 2 of the District Plan Review.

27.3.10 **Objective - Industrial B Zone**

Policies

i. Reserved for Stage 2 of the District Plan Review.

27.3.11 Objective - Industrial B Zone

Policies

- i. Reserved for Stage 2 of the District Plan Review.
- 27.3.12 Objective Industrial B Zone

Policies

- i. Reserved for Stage 2 of the District Plan Review.
- 27.3.13 Objective Jacks Point Zone Subdivision shall have regard to identified location specific opportunities and constraints <u>identified</u> within the Jacks Point Structure Plan located within Chapter 41.

Policies

- 27.3.13.1 Ensure that subdivision and development achieves the objectives and policies located within Chapter 41.
- 27.3.13.2 Enable subdivision which provides for appropriate, integrated and orderly development in accordance with the Jacks Point Structure Plan located within Chapter 41.
- 27.3.13.3 The extent to which the subdivision achieves the matters of control listed under Rule 27.7.1 Rule 27.7.4 and as they relate to the Jacks Point Structure Plan located within Chapter 41.
- 27.3.13.4 Enable the creation of lots which breach the minimum lot size standard within the Hanley Downs Residential Activity Area of the Jacks Point Zone provided appropriate design controls are established to ensure a high quality urban design outcome and that effects on adjacent sites are avoided or minimised.
- 27.3.13.5 Ensure that, where the minimum lot size standard is breached within either the Hanley Downs or Jacks Point Residential Activity Areas of the Jacks Point Zone, legally enforceable design controls are imposed on the title in relation to bulk and location and other design matters aimed at achieving a high quality urban design outcome and avoiding or minimising effects on adjacent sites.
- 27.3.14 Objective Waterfall Park Subdivision shall provide for a range of visitor, residential and recreational facilities, sympathetic to the

Comment [RC86]: Relocated from Notified Objective 27.7.14 (page 20)

Comment [RC87]: Relocated from Notified Policy 27.7.14.1 (page 20)

Comment [MSOffice88]: RCL (632)

Comment [MSOffice89]: Jacks Point Landowners, Sally and Clive Geddes (540), Margaret Joans Williams (605), and Tim and Paula Williams (601).

Comment [RC90]: Consequential amendment as a consequence of Redrafted Location Specific Rules under 27.7.1

natural setting have regard to identified location specific opportunities and constraints.

Policies

- 27.3.14.1 Enable subdivision which provides for appropriate, integrated and orderly development in accordance with the Waterfall Park Structure Plan located within Chapter 42.
- 27.3.14.2 The extent to which the subdivision achieves the matters of control listed under Rule 27.7.1 and as they relate to the Waterfall Park Structure Plan located within Chapter 42.
- 27.3.15 Objective Millbrook Subdivision shall provide for resort development while having particular regard to landscape, heritage, ecological, water and air quality values.

Policies

- 27.3.15.1 Enable subdivision which provides for appropriate, integrated and orderly development in accordance with the Millbrook Structure Plan located within Chapter 43.
- 27.3.15.2 The extent to which the subdivision achieves the matters of control listed under Rule 27.6.1 and as they relate to the Millbrook Structure Plan located within Chapter 43.

27.4 Other Provisions and Rules

27.4.1 District Wide

The rules of the zone the proposed subdivision is located within are applicable. Attention is drawn to the following District Wide chapters. All provisions referred to are within Stage 1 of the Proposed District Plan, unless marked as Operative District Plan (ODP).

| 1 Introduction | 2 Definitions | 3 Strategic Direction |
|--|--|-----------------------------------|
| 4 Urban Development | 5 Tangata Whenua | 6 Landscapes |
| 24 Signs (18 O <u>perative</u> DP) | 25 Earthworks (22 O <u>perative</u> DP) | 26 Historic Heritage |
| 28 Natural Hazards | 29 Transport (14 O <u>perative</u> DP) | 30 Utilities and Renewable Energy |
| 31 Hazardous Substances (16 O <u>perative-DP</u>) | 32 Protected Trees | 33 Indigenous Vegetation |
| 34 Wilding Exotic Trees | 35 Temporary Activities and Relocated Buildings | 36 Noise |
| 37 Designations | Planning Maps | |

Comment [RC91]: Relocated from Notified Objective 27.7.17 (page 22)

Comment [RC92]: Relocated from Notified Policy. 27.7.17.1 (page 22)

Comment [RC93]: Consequential amendment as a result of Redrafted Location Specific Rules under 27.7.1.

Comment [RC94]: Relocated from Notified Objective 27.7.19 (page 23)

Comment [RC95]: Relocated from Notified Policy. 27.7.19.1 (page 23)

Comment [RC96]: Consequential amendment as a consequence of integrating notified 27.7.20.1 (page 27-23) into Redrafted Location Specific Rules under 27.7 (page 27-25/26)

Comment [RC97]: Submissions 636.11, 643.16, 688.10, 693.16, 693.17, 702.13

Comment [RC98]: Relocated from Notified Rule 27.3.1 (page 9)

27.4.2 Earthworks associated with subdivision

- 27.4.2.1 Earthworks undertaken for the development of land associated with any subdivision shall not require a separate resource consent under the rules of the District Wide Earthworks Chapter, but be shall be considered against the matters of control or discretion of the District Wide Earthworks Chapter as part of any subdivision activity and in particular Rule 15.2.20.
- 27.4.3 Zones exempt from the Proposed District Plan and subdivision chapter
- 27.4.3.1 The following zones are not subject to this part of the Proposed District Plan: stage 1 (at the date of notification: 26 August 2015) and the subdivision chapter shall not apply to the following:
 - a Frankton Flats A Zone
 - b Frankton Flats B Zone
 - c Remarkables Park Zone
 - d Mount Cardrona Station Zone
 - e Three Parks Zone
 - f Kingston Village Special Zone
 - g Open Space Zone

Subdivision in the above zones is subject to the relevant provisions of Chapter 15 of the Queenstown Lakes Operative District Plan 2009.

- 27.4.3.2 In addition, all the Special Zones within Chapter 12 of the operative District Plan, except as identified below, are excluded from the proposed District Plan subdivision chapter:
 - a Jacks Point
 - b Waterfall Park
 - c Millbrook

27.5 Rules – Subdivision

27.5.1 <u>All subdivision requires resource consent unless specified as a permitted</u> <u>activity.</u> The abbreviations <u>set out below</u> are used in the following tables. <u>Any activity which is not permitted (P) or prohibited (PR) requires resource</u> consent.

| <u>P</u> | Permitted | <u>C</u> | Controlled |
|-----------|-----------------------------|----------|---------------|
| <u>RD</u> | Restricted Discretionary | <u>D</u> | Discretionary |

Comment [RC99]: John Young for Remarkables Park Limited and Queenstown Park Limited

Comment [RC100]: John Young for Remarkables Park Limited and Queenstown Park Limited

Comment [RC101]: Consequential clarification provision related to the recommended changes to the rules and activity status.

| n Complying | <u>PR</u> | Prohibited | | | |
|--|--|---|--|--|--|
| | | | | | |
| Boundary Adjustmo | ents | Activity status | | | |
| alteration to the size outline, the convers addition of an acc accessory buildings other provisions of th resource consent. | | Comment [RC103]: Submissions 632.4, 636.11, 643.16, 688.10, 693.16, 702.13 | | | |
| are two or more end of the purpose of a the existing lots, provide the existing lots and approved to exist the exi | existing new lin n adju vided: the Ru the k on; ntial b as par Chara parate e resu nent fo media ich the the pro- s and ses; nent; | g lots which each have separate ots may be created by subdivision istment of the boundaries between ural, Gibbston Character and Rural ouilding platform is retained in its uilding platform shall be identified t of a boundary adjustment within incter and Rural Lifestyle Zones; ely saleable lots are created; itant lots comply with the minimum r the zone (where applicable); and tely adjoining each other. | C | | 370.8 Comment [RC104]: Submissions 806.176, 806.190, 532.34, 534.35, FS1157.59, 535.35, 762.3, 763.15, 767.17 and 719.140 |
| | An adjustment to exalteration to the size outline, the converse addition of an accessory buildings other provisions of the resource consent. In order to adhere to be issued under sector For boundary adjusts are two or more exactly for the purpose of a the existing lots, provided (i) In the case of the Lifestyle Zonest approved location (ii) No new resident and approved a Rural, Gibbston (iii) No additional sector (iv) The areas of the lot size requirered (v) Lots must be im The matters over wh The location of relationship to existing building proposed access Boundary treatme (v) Easements for | Boundary Adjustments An adjustment to existing alteration to the size of thoutline, the conversion faddition of an accessor accessory buildings proviother provisions of the Distresource consent. In order to adhere to this resource consent. (i) In the case of the Rule (ii) No new residential be and approved as par Rural, Gibbston Chara (iii) No additional separated (iv) The areas of the resule lot size requirement for (v) Lots must be immedia The matters over which the second of the prove existing buildings and proposed accesses; Boundary treatment; Boundary treatment; <th>Boundary Adjustments An adjustment to existing cross-lease or unit title due to an alteration to the size of the lot by alterations to the building outline, the conversion from cross-lease to unit title, the addition of an accessory building, or the relocation of accessory buildings providing the activity complies with all other provisions of the District Plan or has obtained <u>a land use</u> resource consent. In order to adhere to this rule a bertificate of compliance must be issued under section 223(1)(b) of the Act. For boundary adjustment subdivision activities where there are two or more existing lots which each have separate Certificates of Title, new lots may be created by subdivision for the purpose of an adjustment of the boundaries between the existing lots, provided: (i) In the case of the Rural, Gibbston Character and Rural Lifestyle Zones the building platform is retained in its approved location; (ii) No new residential building platform shall be identified and approved as part of a boundary adjustment within Rural, Gibbston Character and Rural Lifestyle Zones; (iii) No additional separately saleable lots are created; (iv) The areas of the resultant lots comply with the minimum lot size requirement for the zone (where applicable); and (v) Lots must be immediately adjoining each other. The matters over which the Council reserves control are: • The location of the proposed boundaries, including their relationship to approved residential building platforms, oxisting buildings and vegetation patterns and existing or propeed accessee; • Boundary treatment;</th> <th>Boundary Adjustments Activity status An adjustment to existing cross-lease or unit title due to an alteration to the size of the lot by alterations to the building outline, the conversion from cross-lease to unit title, the addition of an accessory building, or the relocation of accessory buildings providing the activity complies with all other provisions of the District Plan or has obtained a land use resource consent. P In order to adhere to this rule a bertificate of compliance must be issued under section 223(1)(b) of the Act. C For boundary adjustment subdivision activities where there are two or more existing lots which each have separate Certificates of Title, new lots may be created by subdivision for the purpose of an adjustment of the boundaries between the existing lots, provided: C (i) In the case of the Rural, Gibbston Character and Rural Lifestyle Zones the building platform shall be identified and approved location; Silies and the approved as part of a boundary adjustment within Rural, Gibbston Character and Rural Lifestyle Zones; (iii) No additional separately saleable lots are created; (iv) The areas of the resultant lots comply with the minimum lot size requirement for the zone (where applicable); and (v) Lots must be immediately adjoining each other. The matters over which the Council reserves control are: • The location of the proposed boundaries; including platforms, existing buildings and vegetation patterns and existing or proposed accesses; Boundary treatment; • Boundary treatment; • Basements for existing and proposed access and<th>Boundary Adjustments Activity status An adjustment to existing cross-lease or unit title due to an alteration to the size of the lot by alterations to the building outline, the conversion from cross-lease to unit title, the addition of an accessory building, or the relocation of accessory buildings providing the activity complies with all other provisions of the District Plan or has obtained a land use resource consent. E In order to adhere to this rule a certificate of compliance must be issued under section 223(1)(b) of the Act. Image: Certificates of Title, new lots may be created by subdivision for the purpose of an adjustment of the boundaries between the existing lots, provided: Image: Certificate of compliance must be issued under section 223(1)(b) of the Act. (i) In the case of the Rural, Gibbston Character and Rural Lifestyle Zones the building platform is retained in its approved location; Image: Certificate of the Rural Lifestyle Zones; (ii) No new residential building platform shall be identified and approved as part of a boundary adjustment within Rural, Gibbston Character and Rural Lifestyle Zones; Image: Certificates of the resultant lots comply with the minimum lot size requirement for the zone (where applicable); and (v) Lots must be immediately adjoining each other. Image: Certificates or existing or proposed accesses; • The location of the proposed boundaries; -including their relationship to approved residential building platforms; existing buildings and vegetation patterns and existing or proposed accesses; • Boundary treatment; • Boundary treatment;</th></th> | Boundary Adjustments An adjustment to existing cross-lease or unit title due to an alteration to the size of the lot by alterations to the building outline, the conversion from cross-lease to unit title, the addition of an accessory building, or the relocation of accessory buildings providing the activity complies with all other provisions of the District Plan or has obtained <u>a land use</u> resource consent. In order to adhere to this rule a bertificate of compliance must be issued under section 223(1)(b) of the Act. For boundary adjustment subdivision activities where there are two or more existing lots which each have separate Certificates of Title, new lots may be created by subdivision for the purpose of an adjustment of the boundaries between the existing lots, provided: (i) In the case of the Rural, Gibbston Character and Rural Lifestyle Zones the building platform is retained in its approved location; (ii) No new residential building platform shall be identified and approved as part of a boundary adjustment within Rural, Gibbston Character and Rural Lifestyle Zones; (iii) No additional separately saleable lots are created; (iv) The areas of the resultant lots comply with the minimum lot size requirement for the zone (where applicable); and (v) Lots must be immediately adjoining each other. The matters over which the Council reserves control are: • The location of the proposed boundaries, including their relationship to approved residential building platforms, oxisting buildings and vegetation patterns and existing or propeed accessee; • Boundary treatment; | Boundary Adjustments Activity status An adjustment to existing cross-lease or unit title due to an alteration to the size of the lot by alterations to the building outline, the conversion from cross-lease to unit title, the addition of an accessory building, or the relocation of accessory buildings providing the activity complies with all other provisions of the District Plan or has obtained a land use resource consent. P In order to adhere to this rule a bertificate of compliance must be issued under section 223(1)(b) of the Act. C For boundary adjustment subdivision activities where there are two or more existing lots which each have separate Certificates of Title, new lots may be created by subdivision for the purpose of an adjustment of the boundaries between the existing lots, provided: C (i) In the case of the Rural, Gibbston Character and Rural Lifestyle Zones the building platform shall be identified and approved location; Silies and the approved as part of a boundary adjustment within Rural, Gibbston Character and Rural Lifestyle Zones; (iii) No additional separately saleable lots are created; (iv) The areas of the resultant lots comply with the minimum lot size requirement for the zone (where applicable); and (v) Lots must be immediately adjoining each other. The matters over which the Council reserves control are: • The location of the proposed boundaries; including platforms, existing buildings and vegetation patterns and existing or proposed accesses; Boundary treatment; • Boundary treatment; • Basements for existing and proposed access and <th>Boundary Adjustments Activity status An adjustment to existing cross-lease or unit title due to an alteration to the size of the lot by alterations to the building outline, the conversion from cross-lease to unit title, the addition of an accessory building, or the relocation of accessory buildings providing the activity complies with all other provisions of the District Plan or has obtained a land use resource consent. E In order to adhere to this rule a certificate of compliance must be issued under section 223(1)(b) of the Act. Image: Certificates of Title, new lots may be created by subdivision for the purpose of an adjustment of the boundaries between the existing lots, provided: Image: Certificate of compliance must be issued under section 223(1)(b) of the Act. (i) In the case of the Rural, Gibbston Character and Rural Lifestyle Zones the building platform is retained in its approved location; Image: Certificate of the Rural Lifestyle Zones; (ii) No new residential building platform shall be identified and approved as part of a boundary adjustment within Rural, Gibbston Character and Rural Lifestyle Zones; Image: Certificates of the resultant lots comply with the minimum lot size requirement for the zone (where applicable); and (v) Lots must be immediately adjoining each other. Image: Certificates or existing or proposed accesses; • The location of the proposed boundaries; -including their relationship to approved residential building platforms; existing buildings and vegetation patterns and existing or proposed accesses; • Boundary treatment; • Boundary treatment;</th> | Boundary Adjustments Activity status An adjustment to existing cross-lease or unit title due to an alteration to the size of the lot by alterations to the building outline, the conversion from cross-lease to unit title, the addition of an accessory building, or the relocation of accessory buildings providing the activity complies with all other provisions of the District Plan or has obtained a land use resource consent. E In order to adhere to this rule a certificate of compliance must be issued under section 223(1)(b) of the Act. Image: Certificates of Title, new lots may be created by subdivision for the purpose of an adjustment of the boundaries between the existing lots, provided: Image: Certificate of compliance must be issued under section 223(1)(b) of the Act. (i) In the case of the Rural, Gibbston Character and Rural Lifestyle Zones the building platform is retained in its approved location; Image: Certificate of the Rural Lifestyle Zones; (ii) No new residential building platform shall be identified and approved as part of a boundary adjustment within Rural, Gibbston Character and Rural Lifestyle Zones; Image: Certificates of the resultant lots comply with the minimum lot size requirement for the zone (where applicable); and (v) Lots must be immediately adjoining each other. Image: Certificates or existing or proposed accesses; • The location of the proposed boundaries; -including their relationship to approved residential building platforms; existing buildings and vegetation patterns and existing or proposed accesses; • Boundary treatment; • Boundary treatment; |

| Βοι | undary Adjustments | Activity status | |
|--|---|--------------------|---|
| bou any the whe sep sub betv (i) (iii) | boundary adjustments within Arrowtown's urban growth andary and on involving any site that contains a heritage or a other protected item or schedule in the District Plan and in case of Arrowtown within the urban growth boundary ere there are two or more existing lots which each have parate Certificates of Title, new lots may be created by odivision for the purpose of an adjustment of the boundaries ween the existing lots, provided: No additional separately saleable lots are created. The areas of the resultant lots comply with the minimum lot size requirement for the zone. e matters over which the Council reserves control are: The impact of the proposed subdivision on the heritage values of the protected item; In situations where lots are being amalgamated within the Medium Density Residential Zone and Low Density Residential Zone, the extent to which future development will The maintainenance of the historic character of the Arrowtown Residential Historic Management Zone; The location of the proposed accesses; Boundary treatment; Easements for access and services. | RD | Comment [RC105]: Submissions 672.23 and 688.19 |

| | Unit Title, Strata Title or Cross Lease Subdivision | Activity status |
|--------|---|-----------------|
| 27.5.5 | Where land use consent is approved for a multi unit commercial or residential development, including visitor accommodation development and a unit title, strata-title or cross lease subdivision is undertaken in accordance with the approved land use consent, provided: <u>i</u> All buildings must be in accordance with an approved land use resource consent; <u>ii.</u> All areas to be set aside for the exclusive use of each building or unit must be shown on the survey plan, in addition to any areas to be used for common access or parking or other such purpose. <u>iii.</u> All service connections and on-site infrastructure must be located within the boundary of the site they serve or have access provided by an appropriate legal mechanism. | C |
| | The matters over which the Council reserves control are: the effect of the site design, size, shape, gradient and location, including existing buildings, manoeuvring areas and outdoor living spaces; the effects of infrastructure provision; For the purposes of clarity, this rule does not apply to fee simple subdivision of land where the intent is to subdivide a lot containing an approved land use consent for the above identified activities. | |

| | Subdivision Activities – District Wide | Activity status | |
|------------------------------------|--|--------------------|--|
| 27.5.5 <u>27.5.6</u> | All urban subdivision activities, unless otherwise stated, contained within urban areas identified within the District's Urban Growth Boundaries and including the following zones: | <u>RD</u> | Comment [RC106]: Ferguson for Darby Planning LP et al |
| | Low Density Residential Zones; Medium Density Residential Zones; High Density Residential Zones; Town Centre Zones; | | |

| 5. Arrowtown Residential Historic Management Zone; | |
|--|--|
| 6. Large Lot Residential Zones; | |
| 7. Local Shopping Centres; | |
| 8. <u>Business Mixed Use Zones;</u> | |
| 9. Queenstown Airport Mixed Use Zone. | |
| Discretion is restricted to all of the following: | |
| Lot sizes, averages and dimensions in respect of internal roading design and provision, relating to access and service easements for future subdivision on adjoining land; including whether the lot is of sufficient size and dimensions to effectively fulfil the intended purpose of the land use where Council would apply its discretion to the following situations; (i) any requirement for widening, formation or unpredicted and the set of the land use where council would apply its discretion. | |
| (i) any requirement for widening, formation or upgrading of existing roads; and | |
| (ii) any provisions relating to access and service easements for future subdivision on adjoining land, which may necessitate changes to lot size and dimensions. | |
| <u>The extent to which the sSubdivision design and layout of</u> <u>Lots achieves the subdivision and urban design principles</u> <u>and outcomes set out in QLDC Subdivision Design</u> <u>Guidelines;</u> | Comment [RC107]: Submissions 370.6, 177.10 |
| Property access and roading; | |
| Esplanade provision; | |
| • On site measures to address the risk of Natural and other hazards on land within the subdivision; | |
| Fire fighting water supply; | |
| Water supply; | |
| Stormwater design and disposal; | |
| Sewage treatment and disposal; | |
| Energy supply and telecommunications; | |
| Open space and recreation; and | |
| <u>Ecological and natural values;</u> | |
| <u>Historic Heritage;</u> | |
| • Easements; and | |
| | |

| | <u>Bird strike and navigational safety.</u> | | |
|-------------------|---|----|--|
| | For the avoidance of doubt, where a site is governed by a structure plan, spatial layout plan, or concept development plan that is identified in the District Plan and, where relevant, a comprehensive development plan approved pursuant to Rule 41.4.7 subdivision activities shall be assessed in accordance with Rule 27.7.1. | | Comment [MSOffice108]: <u>Jacks</u> Point Landowners, Sally and Clive Geddes (540), Tim and Paula Williams (601), Margaret Joan Williams (605), |
| 27.5.6 | All subdivision activities in the District's Rural Residential | RD | and JPROA (765). |
| <u>27.5.7</u> | and Rural Lifestyle Zones | | |
| | Discretion is restricted to all of the following: | | |
| | In the Rural Lifestyle Zone the location of building platforms; | | |
| | Lot sizes, averages and dimensions in respect of internal roading design and provision, relating to access and service easements for future subdivision on adjoining land;, including whether the lot is of sufficient size and dimensions to effectively fulfil the intended purpose of the land use where Council would apply its discretion to access and; | | |
| | (i) any requirement for widening, formation or upgrading of existing and proposed roads; and | | |
| | <u>(ii) any provisions relating to access and service</u> easements for future subdivision on adjoining land, which may necessitate changes to lot size and dimensions. | | |
| | Subdivision design and lot layout; including: | | |
| | - <u>the extent to which the design maintains and enhances</u> rural living character, landscape values and visual amenity; | | |
| | - <u>the extent to which the location of building platforms</u> could adversely affect adjoining non residential land uses; | | |
| | <u>orientation of lots to optimise solar gain for buildings and</u> <u>developments;</u> | | |
| | - <u>the effects of potential development within the</u> subdivision on views from surrounding properties; | | |
| | <u>In the case of the Makarora Rural Lifestyle Zone, the</u> <u>concentration or clustering of built form to areas with</u> <u>high potential to absorb development, while retaining</u> <u>areas which are more sensitive in their natural state;</u> | | |
| | <u>In the Rural Residential Zone at the north end of Lake</u> <u>Hayes, whether and to what extent there is an</u> | | |

| | | | _ |
|-------------------|--|----|--|
| | opportunity to protect and restore wetland areas in order to assist in reducing the volume of nutrients entering Mill | | |
| | Greek and Lake Hayes; | | |
| | Property access and roading: | | |
| | Esplanade provision; | | |
| | On site measures to address the risk of Natural and other hazards on land within the subdivision; | | |
| | Fire fighting water supply; | | |
| | Water supply; | | |
| | • Stormwater disposal; | | |
| | Sewage treatment and disposal; | | |
| | Energy supply and telecommunications; | | |
| | Open space and recreation; and | | |
| | <u>Ecological and natural values;</u> | | |
| | Historic Heritage | | |
| | Easements; and | | |
| | | | |
| | <u>Bird strike and navigational safety.</u> | | |
| 27.5.7 | Subdivision of land in any zone within the National Grid | RD | Comment [RC109]: Submission 635.42 and further submission |
| <u>27.5.8</u> | Subdivision Corridor where all allotments identify a building | | FS1301.12 and 805.95 |
| | platform for the principal building and any dwelling to be | | |
| | located outside of the National Grid Yard. | | |
| | Discretion is restricted to all of the following: | | |
| | a) Whether the allotments are intended to be used for | | |
| | residential or commercial activity and whether there is | | |
| | merit with identifying a building platform to ensure future | | |
| | buildings are located outside the National Grid Yard. | | |
| | a) Impacts on the operation, maintenance, upgrade and | | |
| | development of the National Grid. | | |
| | b) The ability of future development to comply with | | |
| | NZECP34:2001. | | |
| | c) Technical details of the characteristics and risks on and | | |
| | from the National Grid infrastructure. | | |
| | c) The ability of the applicant to provide a complying building | | |
| | | | |

| | platform. | | |
|------------------------------|---|----------|---|
| | c) The location, design and use of any proposed building | | |
| | platform as it relates to the National Grid transmission | | |
| | line. | | |
| | e) The risk of electrical hazards affecting public or individual | | |
| | safety, and the risk of property damage. | | |
| | f) Whether the subdivision would result in the planting of | | |
| | trees or shrubs in the vicinity of the National Grid | | |
| | transmission lines and the potential for effects on the | | |
| | operation and security of the national Grid Transmission | | |
| | Lines. | | |
| 27.5.9 | Subdivision of land in any zone within 32 metres of the centre | RD | |
| | line of Electricity Sub-Transmission Lines identified on the | | |
| | planning maps. | | |
| | Discretion is restricted to all of the following: | | |
| | a) Impacts on the operation, maintenance, upgrade and | | |
| | development of Electricity Sub-Transmission Lines. | | |
| | b) The ability of future development to comply with | | |
| | NZECP34:2001; | | |
| | c) Effects on public health and safety; | | |
| 27.5.8 | All subdivision activities in the Rural General and Gibbston | D | |
| 27.5.8 27.5.10 | Character Zones and in the Open Space Landscape, Open | U | |
| | Space Residential Amenity, and Homesite Activity Areas of | | |
| | the Jacks Point Zone, with the exception of unit title, strata- title or cross lease subdivision undertaken in accordance with | | Point Landowners, Sally and Clive |
| | Rule 27.5.5. | | Geddes (540), Alexander Schrantz (195), Scope Resources (342), Tim and |
| 27.5.9 | The subdivision of land containing a heritage or any other | D | Paula Williams (601), Margaret Joan Williams (605), and JPROA (765). |
| | protected item and scheduled in the District Plan. This rule | <u>Ч</u> | Comment [RC111]: Relocated from Notified Rule 27.5.1.4 (page 13) |
| <u>27.5.11</u> | does not apply to boundary adjustments under Rule 27.4.2. | | |
| 27.5.10 | The subdivision of land identified on the planning maps as a | D | |
| | Heritage Landscape. | | Notified Rule 27.5.1.5 (page 13) |
| <u>27.5.12</u> | | | |
| 27.5.11 | The subdivision of a site containing a known archaeological | D | Comment [RC113]: Relocated from |
| 27.5.13 | site, whether identified and scheduled in the District Plan or not. | | Notified Rule 27.5.1.6 (page 13) |
| | | | |
| 27.5.12 | Subdivision that would alter, or create a new boundary within | D | Comment [RC114]: Relocated from Notified Rule 27.5.1.7(page 13) |
| | a Significant Natural Area scheduled in the District Plan. | | |
| | | | 1 |

| 27.5.14 | | | | |
|--------------------------------------|---|-----------|----------|---|
| <u>21.3.14</u> | | | | |
| 27.5.13 | Within the Jacks Point Zone, subdivision that does not comply with the standards in Part 27.56 and location specific | D | | Comment [RC116]: Relocated from Notified Rule 27.4.2(a) (page 10) |
| <u>27.5.15</u> | standards in part 27.8 <u>7, excepteluding-that the creation of lots</u> less than 380m ² minimum let in size within the R(HD) Activity Area shall be assessed as a restricted discretionary activity under Rule 27.7.11.3. | | | Comment [MSOffice115]: <u>Non</u> substantive to improve legibility only |
| 27.5.14 | Subdivision that does not comply with the standards in Part 27.6 5 and location specific standards in part 27.8 with the | NC | | Comment [RC118]: Relocated from Notified Rule 27.4.2(a) (page 10) |
| <u>27.5.16</u> | exception of the Jacks Point Zone, which is assessed pursuant to Rule 27.5.15. | | á I | Comment [RC117]: Consequential amendments as a consequence of Redrafted Rule 27.6, which specifically ists non-complying activities |
| 27.5.15 27.5.17 | The further subdivision of an allotment that has previously been used to calculate the minimum average densities for subdivision in the Rural Lifestyle Zone and Rural Residential Zone. | NC | | Comment [RC119]: Relocated from Notified Rule 27.4.2(b) (page 10) |
| 27.5.15 27.5.18 | The subdivision of land resulting in the division of a building platform. | NC | | Comment [RC120]: Relocated from Notified Rule 27.4.2(c) (page 10) |
| 27.5.16 <u>27.5.19</u> | The subdivision of a residential flat from <u>a</u> the residential unit it is ancillary to, except where this is permitted in the Low Density Residential Zone. | NC | י] | Comment [RC122]: Relocated from Notified Rule 27.4.2(d) (page 10) Comment [RC121]: Submission 453.24 |
| 27.5.17 <u>27.5.20</u> | A subdivision under the Unit Titles Act where the building is not completed (meaning the applicable code of compliance certificate has not been issued), or building consent or land use consent has not been granted for the buildings. | NC | | Comment [RC123]: Relocated from Notified Rule 27.4.2(e) (page 10) |
| 27.5.18 <u>27.5.21</u> | Any subdivision of land in any zone within the National Grid Subdivision Corridor, which does not comply with matter of discretion (a) under Rule 27.5.8. | NC | | Comment [RC124]: Submission 805.95 |
| 27.5.18 <u>27.5.22</u> | A Unit Titles Act subdivision lodged concurrently with an application for building consent, or land use resource consent. | D | | Comment [RC125]: Relocated from Notified Rule 27.4.2(f) (page 10) |
| <u>27.5.23</u> | Subdivision that does not comply with the standards related to servicing and infrastructure under Rule 27.7.15 | <u>NC</u> | | |
| <u>27.5.24</u> | Subdivision that does not comply with the standards related to building platforms; the dimensions of site; lots created for access; subdivision associated with residential development on sites less than 450m ² in the Low Density Residential Zone; and subdivision associated with infill development under Rules 27.7.12, 27.7.13, and 27.7.14 | <u>NC</u> | | Comment [MSOffice126]: Notified Rule 27.4.2, which clarified that a preach of these standards was non- complying, is missing in the right of reply recommended revised chapter 27 |
| | | | <u>i</u> | and needs to be re-instated as this is considered to be an unintended / formatting error. |

- 27.4.1 All subdivision activities are discretionary activities, except otherwise stated:
- 27.4.2 The following shall be non-complying activities:
 - a Subdivision that does not comply with the standards in Part 27.5 and location specific standards in part 27.8. Except within the following zone where any non-compliance shall be a discretionary activity.
 - i. Jacks Point Zone
 - b The further subdivision of an allotment that has previously been used to calculate the minimum average densities for subdivision in the Rural Lifestyle Zone and Rural Residential Zone.
 - c The subdivision of a building platform.
 - d The subdivision of a residential flat from the residential unit it is ancillary to, except where this is permitted in the Low Density Residential Zone.
 - e A subdivision under the Unit Titles Act where the building is not completed (meaning the applicable code of compliance certificate has not been issued), or building consent or land use consent has not been granted for the buildings.
 - f For avoidance of doubt, a Unit Titles Act subdivision lodged concurrently with an application for building consent, or land use resource consent shall be a discretionary activity.

27.4.3 The following shall be Restricted Discretionary activities:

a Subdivision undertaken in accordance with a structure plan or spatial layout plan that is identified in the District Plan. Discretion is restricted to the matters specified in the Location Specific Objectives, Policies and Provisions in Part 27.7.

27.6 Rules - Standards for Subdivision Activities

27.6.1 No lots to be created by subdivision, including balance lots, shall have a net site area or where specified, average, less than the minimum specified.

| Zone | Minimum Lot Area |
|-----------------------------|------------------|
| Town Centres | No minimum |
| Local Shopping Centre | No minimum |
| Business Mixed Use | 200m² |

Comment [RC127]: Relocated into redrafted Rule 25.5, as per Submissions 632.4, 636.11, 643.16, 688.10, 693.16, 702.13

Comment [RC128]: Rule changed to controlled status and relocated to Redrafted.Rule 27.7 (page 27-25 below)

As per those submitters seeking a controlled activity status where subdivision is undertaken in accordance with a structure plan.

Comment [RC129]: Relocated from Notified Rule 27.5.1 (page 11)

| Zone | | Minimum Lot Area | |
|----------------------|--|--|---|
| Airport Mixed Use | | No minimum | |
| Industrial | Industrial A | 200m ² | - |
| | Industrial B | 1000m ² | - |
| | | Except that the minimum lot size shall be 200m ² where the subdivision is part of a complying combined land use/ subdivision consent application or where each lot to be created, and the original lot, all contain at least one business unit. | |
| Residential | High Density | 450m ² | of Stage 1 Zones |
| | Medium Density | 250m ² | |
| | Low Density | 450m ² | - |
| | | Within the Queenstown Airport Air Noise Boundary and Outer Control Boundary | |
| | | <u>600m²</u> | Comment [RC131]: Submission 433.99 |
| | Queenstown Heights Sub Zone | 1500m² | (433.55 |
| | Arrowtown Residential Historic Management | 800m² | • |
| | Large Lot Residential | 4000m ² | • |
| | Residential | 2000m ² in the following locations: | |
| | | Between Studholme Road and Meadowstone Drive | |
| Township | Makarora | 1000m ² | • |
| | Kingston | 800m² | |
| | Glenorchy | 800m² | |
| | Lake Hawea | 800m² | |
| | Luggate | 800m ² | |
| | Kinloch | 800m² | |
| | Albert Town | 600m ² | |
| | Riverside Stage 6 Subzone A | 50 55% of lots will be developed to a minimum area of 400m ² | |

| Zone | | Minimum Lot Area | |
|----------------------|--|--|---|
| | | Average lot size: 600m ² | |
| | | Maximum lot size: 800m ² | |
| | Riverside Stage 6 Subzone B | Average lot size: 800m ² (minimum 700m ² , maximum 1000m ²) | |
| | Riverside Stage 6 Subzone C | Minimum 1,000m ² , maximum 2000m ² | Comment [RC132]: Outside of scope of Stage 1 Zones |
| Rural | Rural. | No minimum | |
| | Gibbston Character. | | |
| | Hydro Generation. | | |
| Rural Lifestyle | Rural Lifestyle | One hectare providing the average lot size is not less than 2 hectares. | |
| | | For the purpose of calculating any average, any allotment greater than 4 hectares, including the balance, is deemed to be 4 hectares. | |
| | Rural Lifestyle at Makarora. | No minimum, providing the average lot size is not less than 2 hectares. | |
| | Rural Lifestyle Deferred A and B. | No minimum, but each of the two parts of the zone identified on the planning map shall contain no more than two allotments. | |
| | Rural Lifestyle Buffer. | The land in this zone shall be held in a single allotment | |
| Rural Residential | Rural Residential | 4000m ² | |
| | Rural Residential Bob's Cove sub-zone | No minimum, providing the total lots to be created, inclusive of the entire area within the zone shall have an average of 4000m ² | |
| | Rural Residential Ferry Hill Subzone | 4000m ² with no more than 17 lots created for residential activity | |

| 7 | | Minimum I of Anno | T | |
|----------------|-------------------------------|---|-----------|--|
| Zone | | Minimum Lot Area | | |
| | Rural | 4000m ² provided that the total lots to be created by | Ì | |
| | Residential | subdivision, including balance lots, shall not be less | | |
| | Zone at the | than an 8,000m ² lot average. | | |
| | north of Lake | | | |
| | <u>Hayes</u> | L | * | Comment [RC133]: Submission 26.3 |
| Jacks Point | Residential | 380m² | | |
| | Activity Areas | | | |
| | FP 1 Activity | 4000m ² | | |
| | Area | Average 2ha | | Comment [MSOffice135]: Sally and |
| | | | | Clive Geddes (540), Tim and Paula Williams (601), Alexander Schrantz |
| | FP-2 Activity | 2 hoctaros | | (195), Scope Resources (342), Margaret Joans Williams (605), the |
| | Area | Average 40ha | | Jacks Point Landowners, and JPROA |
| | All other | Subdivision shall comply with the overage density | <u>``</u> | (765). |
| | Activity Areas | Subdivision shall comply with the average density requirements set out in Rule 41.5.9.8. | | Comment [MSOffice136]: Sally and Clive Geddes (540), Tim and Paula |
| | | | | Williams (601), Alexander Schrantz (195), Scope Resources (342), and |
| | | To enable this to be assessed, all subdivision | · ``` | Margaret Joans Williams (605). |
| | | applications shall identify all lots that are intended to | Ì, | Comment [RC134]: Submission |
| | | be developed as medium density residential | | 762.4 |
| | | development (pursuant to rule 41.4.6) and provide | | |
| | | an overall maximum residential unit yield for the | | |
| | | subdivision. | | Comment [MSOffice137]: <u>Sally and</u> Clive Geddes (540). Tim and Paula |
| | Durol Living | No minimum provided the let overege achieved | | Williams (601), Alexander Schrantz |
| | Rural Living (RL) Activity | No minimum, provided the lot average achieved over the whole RL Activity Area is at least 4.000m ² | | (195), Scope Resources (342), and Margaret Joans Williams (605). |
| | Area | | | Comment [MSOffice138]: <u>Sally and</u> |
| | <u></u> | | | Clive Geddes (540), Tim and Paula Williams (601), Alexander Schrantz |
| Millbrook | | No minimum | | (195), Scope Resources (342), and Margaret Joans Williams (605). |
| Waterfall Park | | No minimum | | |
| | | | | |

27.7 Rules – Zone and Location Specific Standards

| | Zone Specific Standards | Activity status | |
|--------|--|-----------------|--|
| 27.7.1 | Except subdivision of the Open Space Activity Areas of the Jacks Point Zone, sSubdivision undertaken in accordance with a structure plan, spatial layout plan, or concept development plan that is identified in the District Plan and in accordance with a comprehensive development plan approved pursuant to Rule 41.4.7 Control is restricted to all of the following: • The extent to which the subdivision is consistent with the relevant location specific objectives and policies in part | C | Comment [MSOffice139]: Jacks Point Landowners, Sally and Clive Geddes (540), Alexander Schrantz (195), Scope Resources (342), Tim and Paula Williams (601), Margaret. Joan Williams (605), and JPROA (765). Comment [MSOffice140]: Jacks Point Landowners, Sally and Clive Geddes (540), Tim and Paula Williams (601), Margaret Joan Williams (605), and JPROA (765). |

| Zo | one Specific Standards | Activity status | |
|----------|---|-----------------|---|
| | <u>27.3;</u> | | |
| • | Lot sizes, averages, and dimensions; | | |
| • | Subdivision design, lot configuration, roading patterns (including footpaths and walkways) in accordance with the applicable structure plan or spatial layout plan; | | |
| • | The extent to which the subdivision design achieves the subdivision and urban design outcomes set out in QLDC Subdivision Design Guidelines; | | |
| • | Property access and roading; | | |
| • | Landscaping and vegetation; | | |
| • | Heritage , where applicable ; | | |
| • | Esplanade provision; | | |
| • | Natural and other hazards; | | |
| • | Fire fighting water supply; | | |
| • | Water supply; | | |
| • | Stormwater design and disposal; | | |
| • | Sewage treatment and disposal; | | |
| • | Energy supply and telecommunications; | | |
| • | Open space and reserves; | | |
| • | Easements; and | | |
| • | Ecological and natural values | | |
| • | Opportunities for enhancement of ecological and natural values; | | |
| • | <u>Provision for internal walkways, cycle ways and</u> pedestrian linkages; | | |
| - | <u>The nature, scale and adequacy of environmental</u> protection measures associated with earthworks. | | Comment [RC14 points 456.30, 632 FS1097.638 |
| 27 wi | addition to those matters of control listed under Rule 7.7.1 when assessing any subdivision in accordance ith the principal roading layout depicted in the Kirimoko rructure plan shown in part 27.14, the following Iditional matters of control shall be had regard to: | С | |

| Z | one Specific Standards | Activity status | |
|--------------|--|--------------------|--|
| • | Consistency with the Kirimoko Structure Plan; | | |
| • | Subdivision design and roading layout; | | |
| • | The provision and location of walkways and the green network; | | |
| • | The protection of native species as identified on the structure plan as green network. | | Comment [RC142]: Relocate Notified Rule 27.7.3.1 (page 27 |
| • | Any earthworks required to create any <u>road, vehicle</u> accesses, of building platforms <u>or modify the natural</u> landform; | | Comment [RC143]: Submiss |
| • | The design of the subdivision including lot configuration and roading patterns and design (including footpaths and walkways); | | 656.2 |
| | | | 656.2 |
| • | | | |
| | The protection of native species as identified on the structure plan as green network. | | Comment [RC145]: Relocate Notified Rule 27.7.3.1 (page 27 |
| 2' w p | n addition to those matters of control listed under Rule 7.7.1 when assessing any subdivision in accordance with the Ferry Hill Concept Development Plan shown in art 22.7.2, the following additional matters of control hall be had regard to: | С | |
| • | <u>Consistency with the Ferry Hill Concept Development</u> Plan; and | | |
| • | The number, location and design of access points; | | |
| • | The subdivision design has had regard to m Minimising the number of accesses to roads; | | |
| • | The location and design of on-site vehicular access avoids or mitigates adverse effects on the landscape and visual amenity values by following the natural form of the land to minimise earthworks, providing common driveways and by ensuring that appropriate landscape treatment is an integral component when constructing such access; | | |
| • | The extent to which plantings with a predominance of indigenous species enhances the naturalness of the escarpment within Lots 18 and 19 (as shown on the | | |

| | Zone Specific Standards | Activity status | |
|--------|---|-----------------|---|
| | Concept Development Plan for the Ferry Hill Rural Residential sub-zone); The extent to which the species, location, density, and | | |
| | The extent to which the species, location, density, and maturity of the planting is such that residential development in the Ferry Hill Rural Residential sub-zone will be successfully screened from views obtained when travelling along Tucker Beach Road. | | Comment [RC148]: Relocated from Notified Policy 27.7.6.1 (page 16) |
| 27.7.4 | In addition to those matters of control listed under Rule 27.7.1 when assessing any subdivision in accordance with the Jacks Point Zone Structure Plan identified in 41.7, the following additional matters of control shall be had regard to: | С | |
| | Consistency with the Jacks Point Zone Structure Plan | | |
| | Traffic generation effects, including the effects on the safety and efficiency of the State Highway 6 road network at any intersections with the Jacks Point Zone. | | |
| | The diversity of residential lot sizes and the location of lots identified for medium density residential development, relative to open space and primary roads, and existing or practical future public transport routes | | |
| | With regard to any subdivision within the Rural Living (RL) Activity Area | | |
| | <u>The location of residential building platforms on each</u> <u>lot</u> | | |
| | - Landscape values | | |
| | - Effects on the distinctive rocky outcrops | | |
| | - Minimising disturbance to native vegetation | | Comment [MSOffice149]: Sally and Clive Geddes (540), Alexander Schrantz (195), Scope Resources |
| | The provision of public access routes, primary, secondary and key road connections. | | (342), Tim and Paula Williams (601), Margaret Joan Williams (605), and the Jacks Point Landowners |
| | Within the R(HD) Activity Areas, the extent to which the structure plan provides for the following matters: | | |
| | The development and suitability of public transport routes, pedestrian and cycle trail connections within and beyond the Activity Area. | | |
| | Mitigation measures to ensure that no building will be highly visible from State Highway 6 or Lake Wakatipu. | | |

| Zone Specific Standards | Activity status |
|---|-----------------|
| Road and street designs. | |
| The location and suitability of proposed open spaces. | |
| Management responses to remove wilding trees. | |
| Within the R(HD-SH) Activity Areas, the visual effects of subdivision and future development on landscape and amenity values as viewed from State Highway 6. | |
| Within the R(HD) Activity Area, the creation of sites sized between 380m² and 550m², without limiting any other matters of control that apply to subdivision for that site, particular regard shall be had to the following matters and whether they shall be given effect to by imposing appropriate legal mechanism of controls over: | |
| Building setbacks from boundaries. | |
| Location and heights of garages and other accessory buildings. | |
| Height limitations for parts of buildings, including recession plane requirements. | |
| Window locations. | |
| Building coverage. | |
| Roadside fence heights. | |
| Within the OS Activity Areas shown on the Jacks Point Zone Structure Plan, measures to provide for the establishment and management of open space, including native vegetation. | |
| Within the R(HD) A - E Activity Areas, ensure cul-de- sacs are straight (+/- 15 degrees). | |
| In the Hanley Downs areas where subdivision of land within any Residential Activity Area results in allotments less than 550m² in area: | |
| The extent to which such sites are configured: | |
| with good street frontage. | |
| to enable sunlight to existing and future residential units. | |
| To achieve an appropriate level of privacy | |

| | Zone Specific Standards | Activity status | |
|----------|---|--------------------|---|
| | between homes. | | |
| | The extent to which parking, access and landscaping are configured in a manner which: | | |
| | minimises the dominance of driveways at the street edge. | | |
| | provides for efficient use of the land. | | |
| | maximises pedestrian and vehicular safety. | | |
| | addresses nuisance effects such as from vehicle lights. | | |
| | | | |
| | public and private spaces are clearly demarcated, and ownership and management arrangements are proposed to appropriately manage spaces in common ownership. | | |
| | Whether design parameters are required to be secured through an appropriate legal mechanism. These are height, building mass, window sizes and locations, building setbacks, fence heights, locations and transparency, building materials and landscaping. | | Comment [RC150]: Relocated from Notified Rule 27.7.14.2 (page 20) |
| 27.7.5 | Peninsula Bay | | |
| 27.7.5.1 | Subdivision or development within the Low Density Residential Zone at Peninsula Bay which is consistent with an Outline Development Master Plan that has been lodged with and approved by the Council. | q | Comment [RC151]: Consequential amendment as a consequence of Location Specific Rules under Redrafted Rule 27.7.1 |
| | The matters over which the Council reserves control are: | | |
| | The matters of control listed under Rule 27.7.1; and | | |
| | Landscape and visual effects | | |
| 27.7.6 | Subdivision or development within the Low Density Residential Zone at Peninsula Bay which is inconsistent with an Outline Development Master Plan that has been lodged with and approved by the Council. | N <u>C</u> | Comment [RC152]: Relocated from Notified Rule 27.8.2.1 (page 24) |
| 27.7.7 | Kirimoko | | |
| 27.7.7.1 | i. Any subdivision that does not comply with the principal roading layout and reserve network depicted in the Kirimoko Structure Plan shown in Part 27. 13 15 (including | N <mark>C</mark> | Comment [RC153]: Relocated from Notified Rule 27.8.3.1 to 27.8.3.3 (page 24) |

| | Zo | ne Sp | pecific Standards | Activity status | |
|----------|------|------------|--|--------------------|---|
| | | | creation of additional roads, and/or the creation of ess ways for more than 2 properties). | | - |
| | ii. | lot e | v subdivision of land zoned Rural proposed to create a entirely within the Rural Zone, to be held in a separate tificate of title. | | |
| | iii. | DP3 | v subdivision of land described as Lots 3 to 7 and Lot 9 300734, and Lot 1 DP 304817 (and any title derived refrom) that creates more than one lot that has uded in its legal boundary land zoned Rural General. | | |
| 27.7.8 | Во | b's C | ove Rural Residential sub-zone | | - |
| 27.7.8.1 | Act | ivities | s that do not meet the following standards: | NC | - Comment [RC154]: Relocated from |
| | i. | Bou Cov | undary Planting – Rural Residential sub-zone at Bobs /e: | | Notified Rule 27.8.5.1 and 27.8.5.2 (page 24/25) |
| | | a. | Within the Rural Residential sub-zone at Bobs Cove, where the 15 metre building Restriction Area adjoins a development area, it shall be planted in indigenous tree and shrub species common to the area, at a density of one plant per square metre; and | | |
| | | b. | Where a building is proposed within 50 metres of the Glenorchy-Queenstown Road, such indigenous planting shall be established to a height of 2 metres and shall have survived for at least 18 months prior to any residential buildings being erected. | | |
| | ii | | evelopment Areas and Undomesticated Areas within ne Rural Residential sub-zone at Bob's Cove: | | |
| | | а | Within the Rural Residential sub-zone at Bob's Cove, at least 75% of the zone shall be set aside as undomesticated area, and shown on the Subdivision Plan as such, and given effect to by consent notice registered against the title of the lots created, to the benefit of all lot holders and the Council. | | |
| | | b | At least 50% of the 'undomesticated area' shall be retained, established, and maintained in indigenous vegetation with a closed canopy such that this area has total indigenous litter cover. This rule shall be given effect to by consent notice registered against the title of the lot created, to the benefit of the lot | | |

| | Zone S | pecific Standards | Activity status |
|----------|--------------------------|---|-----------------|
| | | holder and the Council. | |
| | С | The remainder of the area shall be deemed to be the 'development area' and shall be shown on the Subdivision Plan as such, and given effect to by consent notice registered against the title of the lots created, to the benefit of all holders and the Council. | |
| | d | The landscaping and maintenance of the undomesticated area shall be detailed in a landscaping plan that is provided as part of any subdivision application. This Landscaping Plan shall identify the proposed species and shall provide details of the proposed maintenance programme to ensure a survival rate of at least 90% within the first 5 years; and | |
| | e | This area shall be established and maintained in indigenous vegetation by the subdividing owner and subsequent owners of any individual allotment on a continuing basis. Such areas shall be shown on the Subdivision Plan and given effect to by consent notice registered against the title of the lots. | |
| | f | Any lot created that adjoins the boundary with the Queenstown-Glenorchy Road shall include a 15 metre wide building restriction area, and such building restriction area shall be given effect to by consent notice registered against the title of the lot created, to the benefit of the lot holder and the Council. | |
| 27.7.9 | Ferry H | ill Rural Residential sub-zone | |
| 27.7.9.1 | that is in the Co | odivision of the Ferry Hill Rural Residential sub-zone nconsistent with the subdivision design as identified in ncept Development Plan for the Ferry Hill Rural ntial sub-zone. | N <u>C</u> |
| 27.7.9.2 | Activitie | s that do not meet the following standards: | NC |
| | Dev sub Pur owr | tention of Lots 18 and 19 as shown on the Concept velopment Plan for the Ferry Hill Rural Residential p-zone which shall be retained for Landscape Amenity rposes and shall be held in undivided shares by the ners of Lots 1-8 and Lots 11-15 as shown on the ncept Development Plan. | |
| | ii. Any | y application for subdivision consent shall: | |
| | а | Provide for the creation of the landscape | |

m age

| Zor | ne Spe | ecific Standards | Activity status |
|------|--------------------------------|--|--------------------|
| | | allotments(s) referred to in rule 27.8.6.2 above; | |
| | | Be accompanied by details of the legal entity responsible for the future maintenance and administration of the allotments referred to in rule 27.6.9.2(i) 27.7.9.2(i) above; | |
| | | Be accompanied by a Landscape Plan that shows the species, number, and location of all plantings to be established, and shall include details of the proposed timeframes for all such plantings and a maintenance programme. The landscape Plan shall ensure: | |
| | i | That the escarpment within Lots 18 and 19 as shown on the Concept Development Plan for the Ferry Hill Rural Residential sub-zone is planted with a predominance of indigenous species in a manner that enhances naturalness; and | |
| | i | i. That residential development is subject to screening along Tucker Beach Road, | |
| 111. | witl De sut | Intings at the foot of, on, and above the escarpment hin Lots 18 and 19 as shown on the Concept velopment Plan for the Ferry Hill Rural Residential p-zone shall include indigenous trees, shrubs, and sock grasses. | |
| iv. | | ntings elsewhere may include maple as well as igenous species. | |
| V. | teri cor wa title | e on-going maintenance of plantings established in ms of rule 27.8.6.3 above shall be subject to a ndition of resource consent, and given effect to by y of consent notice that is to be registered on the e and deemed to be a covenant pursuant to section 1(4) of the Act. | |
| vi. | res out De sut not | y subdivision shall be subject to a condition of ource consent that no buildings shall be located side the building platforms shown on the Concept velopment Plan for the Ferry Hill Rural Residential o-zone. The condition shall be subject to a consent tice that is registered on the title and deemed to be a venant pursuant to section 221(4) of the Act. | |
| vii. | sub | y subdivision of Lots 1 and 2DP 26910 shall be oject to a condition of resource consent that no idential units shall be located and no subdivision | |

| | Zone Specific Standards | Activity status | | |
|-----------|--|----------------------------------|--|--|
| | shall occur on those parts of Lots 1 and 2 DP 269 zoned Rural General and identified on the plann maps as a building restriction area. The condition s be subject to a consent notice that is to be registe and deemed to be a covenant pursuant to sec 221(4) of the Act. | ing nall red | | |
| 27.7.10 | Ladies Mile | | | |
| 27.7.10.1 | i. Subdivision of land situated south of State Highwa ("Ladies Mile") and southwest of Lake Hayes tha zoned Low Density Residential or Rural Residential shown on the Planning Maps and that does not m the following standards: | as | | |
| | a The landscaping of roads and public places is important aspect of property access a subdivision design. No subdivision consent s be granted without consideration of appropri landscaping of roads and public places sho on the plan of subdivision. | and nall ate | | |
| | b No separate residential lot shall be creat unless provision is made for pedestrian acc from that lot to public open spaces a recreation areas within the land subject to application for subdivision consent and to pu open spaces and rural areas adjoining the la subject to the application for subdivision consent. | ess and the plic and | | |
| 27.7.11 | Jacks Point | | | |
| 27.7.11.1 | Subdivision Activity failing to comply with the Jacks Postructure Plan located within Chapter 41.7. For the purpos of interpreting this rule, the following shall apply: | | | |
| | a A variance of up to 120m from the location and alignm shown on the Structure Plan of the Primary Road, and the intersection with State Highway 6, shall be acceptable; | | | |
| | b Public Access Routes and Secondary Roads may otherwise located and follow different alignments provid that any such alignment enables a similar journey; | | | |
| | c Subdivision shall facilitate a road connection at each Road Connection shown on the Structure Plan to ena vehicular access to roads which connect with the Prim Roads, provided that a variance of up to 50m from location of the connection shown on the Structure F | ble ary the | | |

| | Zone Specific Standards | Activity status | |
|-----------|--|--------------------|---|
| | shall be acceptable; | | |
| | d <u>The boundaries of Open Spaces Activity Areas are</u> <u>indicative and may be varied by up to 20 m</u> Open Spaces are shown indicatively , with their exact location and parameters to be established through the subdivision process. | | (Comment [MSOffice157]: RCL (632)) |
| 27.7.11.2 | Subdivision failing to comply with standards for the Jacks Point Zone Conservation Lots | + RD | Comment [MSOffice158]: Sally and Clive Geddes (540), Alexander Schrantz (195), Scope Resources (342), Margaret Joans Williams (605), |
| | i. Within the Farm Preserve 1 (FP-1) Activity Area, any subdivision shall: | , | the Jacks Point Landowners, and Tim and Paula Williams (601). Comment [RC159]: Submission |
| | a) Provide for the creation and management of open space, which may include native re-vegetation, within the "open space" areas shown on the Structure Plan, through the following: | | 762.7 |
| | ii. The creation of a separate lot that can be transforrod into the ownership of the body responsible for the management of the open space land within the zone; or | | |
| | iii. Hold within private ownership and protected by way of a covenant registered on the relevant title protecting that part of the site from any future building development. | | Comment [MSOffice160]: Sally and |
| | | | Clive Geddes (540), Alexander Schrantz (195), Scope Resources (342), and Tim and Paula Williams (601). |
| 27.7.11.3 | Subdivision that failsing to comply with the 380m ² minimum lot size for subdivision within the Hanley Downs Residential Activity Areas of the Jacks Point Zone.part of the Jacks Point Zone. | <u>RD</u> | Comment [MSOffice161]: Non |
| | For Rules 27.7.11.2 and 27.7.11.3 discretion is restricted to all of the following: | | substantive; amended wording for improved legibility and consistency |
| | Subdivision design; | | |
| | Traffic generation, <u>including effects on the safety and</u> <u>efficiency of the State Highway 6 road network at any</u> <u>intersections with the Jacks Point Zone</u> ; | | Comment [MSOffice162]: <u>Jacks</u> Point Residential No. 2 (762), RCL |
| | • Access; and | | (855), NZTA (719), Scope Resources (342), and the Jardine Family Trust and Remarkables Station Limited (715) |
| | Landscape and visual effects: and | | |
| | <u>The design controls proposed to be secured through appropriate legal mechanisms, including in relation to building bulk and location, roadside fencing, window</u> | | |

| | Zone Specific Standards | Activity status | |
|-----------|---|-----------------|---|
| | heights and locations, effects on the amenity of adjacent sites, and landscaping. | | Comment [MSOffice163]: Sally and Clive Geddes (540), and Tim and Paula |
| | • The visibility of future development from State Highway 6 and Lake Wakatipu. | | Williams (601), Margaret Joan Williams (605), and Jacks Point Landowners. |
| | Traffic ₇ access. | | |
| | • Maintenance or enhancement of nature conservation values. | | |
| | • <u>The diversity of lot sizes and the location of medium</u> <u>density residential development sites.</u> | | |
| | • Creation of open space and infrastructure, in a location and of a size and form that is appropriate to the proposed lot sizes and resultant residential density being enabled by the subdivision. | | Comment [MSOffice164]: Sally and |
| | | | Clive Geddes (540), and Tim and Paula Williams (601), Margaret Joan Williams |
| 27.7.11.4 | Every allotment created within the RL Activity Area for the purposes of containing residential activity shall: | <u>NC</u> | (605), and Jacks Point Landowners. |
| | i) Identify one building platform of not less than 70m ² in area and not greater than 1000m ² in area and this shall be registered on the relevant Computer Register; and | | is consistent with the equivalent rule (27.7.12.1) that relates to the rural and rural lifestyle zones. |
| | ii) Provide a landscape and ecological management strategy for the whole Activity Area, which shall: provide for at least 1.6 hectares (being an average of 25% per lot) of native revegetation; and | | |
| | be designed to be comprehensively applied across the activity areas and building on existing vegetation communities within the area; and | | |
| | be co-ordinated with vehicle access and the location of building platforms. | | |
| 27.7.11.5 | Within the Open Space Golf Activity Area, any Design Guidelines relating to the Preserve shall be given effect to by consent notice registered against the title of the lots created, to the benefit of all lot holders and the Council | <u>RD</u> | |
| | Discretion is restricted to the effects of building, lighting, earthworks, and landscaping on landscape and amenity values | | |
| 27.7.11.6 | Every allotment created within the Open Space Golf Activity Area for the purposes of containing residential activity shall | D | |

| | Zone Specific Stan | dards | Activity status | | |
|----------------------|---|---|---|---|---|
| | contain at least one | Homesite Activity. | | ' | Comment [MSOffice166]: <u>Sally and</u> <u>Clive Geddes (540), Alexander</u> Schrantz (195), Scope Resources |
| | | f the Millbrook Resort Zone that is e Mill Brook Resort Zone Structure Plan ' | D | | (342), Tim and Paula Williams (601), Margaret Joan Williams (605), and the Jacks Point Landowners Comment [RC167]: New Redrafted rule added as there does not appear to be any rule governing non-compliance |
| | | | | | with Millbrook Resort Zone structure plan. |
| co | the following zones, intaining residential a an 70m ² in area and Rural Zone. | ' | Comment [MSOffice168]: Inote that notified 27.7.4.2, which refers to 27.7.12 – 27.7.14, was inadvertently removed from the reply version of this chapter. I have reinstated it at 27.5.24 above. | | |
| | Gibbston Character | 7000 | | | |
| b | GIDDSION CHARACTER | zone. | | | |
| С | Rural Lifestyle Zone | | | ' | Comment [RC169]: Relocated from Notified Rule 27.5.1.1 (page 12) |
| uti | ne dimensions of site ilities, reserves or roa llowing dimensions: | | Comment [RC170]: Relocated from | | |
| Zone | | Minimum Dimension (m = metres) | | | Notified Rule 27.5.1.2 (page 13) |
| | | · · · · | | | |
| Residential | Medium Density | 12m x 12m | | | |
| | Large Lot Urban | 30m x 30m | | | |
| | Township and All others | 15m x 15m | | | |
| Rural Residential | Rural Residential (inclusive of sub- | 30m x 30m | | | |

27.7.12.3 Lots created for access, utilities, roads and reserves shall have no minimum size. Comment [RC171]: Relocated from Notified Rule 27.5.1.3 (page 13) 27.5.1.4 The subdivision of land containing a heritage or any other protected item and scheduled in the District Plan shall be a Discretionary activity. 27.5.1.5 The subdivision of land identified on the planning maps as a Heritage Landscape. 27.5.1.6 The subdivision of a site containing a known archaeological site, whether identified and scheduled in the District Plan or not, shall be a discretionary activity. 27.5.1.7 Subdivision that would alter, or create a new boundary within a Significant Natural Area scheduled in the District Plan shall be a Discretionary activity.

Comment [RC172]: Transferred into Redrafted Rule Table 27.5.

zones)

27-42

27.7.13 Subdivision associated with infill development

a The specified minimum allotment size in Rule 27.56.1, and minimum dimensions in Rule 27.5.1.2 27.7.12.2 shall not apply in the High Density Residential Zone, Medium Density Residential Zone and Low Density Residential Zone where each allotment to be created, and the original allotment, all contain at least one established residential unit (established meaning a Building Code of Compliance Certificate has been issued or alternatively where a Building Code of Completed to not less than the installation of the roof).

27.7.14 Subdivision associated with residential development on sites less than 450m² in the Low Density Residential Zone

- 27.7.14.1 In the Low Density Residential Zone, the specified minimum allotment size in Rule 27.5.6.1 shall not apply in cases where the residential units are not established, providing;
 - a A certificate of compliance is issued for a residential unit(s) or,
 - b A resource consent has been granted for a residential unit(s).

In addition to any other relevant matters, prior to certification under S224(c), pursuant to s221 of the Act, the consent holder shall register on the certificate of title on the computer freehold register of the applicable allotments:

- c That the construction of any residential unit shall be undertaken in accordance with the applicable certificate of compliance or resource consent (applies to the additional undeveloped lot to be created).
- d The maximum building height shall be 5.5m (applies to the additional undeveloped lot to be created).
- e There shall be not more than one residential unit per lot (applies to all lots).
- 27.7.14.2 Rule 27.7.14.1 shall not apply to the Low Density Residential Zone within the Queenstown Airport Air Noise Boundary and Outer Control Boundary.

27.7.15 Standards related to servicing and infrastructure

Water

27.7.15.1 All lots, other than lots for access, roads, utilities and reserves except where irrigation is required, shall be provided with a connection to a reticulated water supply laid to the boundary of the net area of the lot, as follows:

To a Council or community owned and operated reticulated water supply:

a All Residential, Industrial, Business, Town Centre Corner Shopping Centre, and Airport Mixed Use Zone.

Queenstown Lakes District Council Proposed District Plan 2015

Comment [RC174]: Submission 370.7, 453.4, 453.5, 166.11, 169.9, 389.1, and 389.1

Comment [RC173]: Relocated from Notified Rule 27.5.2 (page 13)

Comment [RC175]: Relocated from Notified Rule 27.5.3 (page 13)

Comment [RC176]: D White for Paterson Pitts Limited

Comment [RC177]: Relocated from Notified Rule 27.5.3.1 (page 14)

Comment [RC178]: Submission 433.97 and 433.98

Comment [RC179]: Relocated from Notified Rule 27.5.4 (page 14)

- b Township Zones at Lake Hawea, Albert Town, Luggate, Glenorchy and Kingston.
- <u>b</u> Rural-Residential Zones at Wanaka, Lake Hawea, Albert Town, Luggate and Lake Hayes.

dc Resort Zone, Millbrook and Waterfall Park.

- 27.7.15.2 Where any reticulation for any of the above water supplies crosses private land, it shall be accessible by way of easement to the nearest point of supply.
- 27.7.15.3 Where no communal owned and operated water supply exists, all lots other than lots for access, roads, utilities and reserves, shall be provided with a potable water supply of at least 1000 litres per day per lot.
- 27.7.15.4 Telecommunication reticulation to all allotments in new subdivisions (other than lots for access, roads, utilities and reserves).

27.8 Rules - Exemptions

- 27.8.1 The following activities are permitted and shall not require resource consent.
- 27.8.1.1 An adjustment to existing cross lease or unit title due to an alteration to the size of the lot by alterations to the building outline, the conversion from cross-lease to unit title, the addition of an accessory building, or the relocation of accessory buildings providing the activity complies with all other provisions of the District Plan or has obtained resource consent.
- 27.8.1.1 The following activities shall not be considered for the provision of Esplanade reserves or strips:
 - a Activities that qualify as exempt under rules (27.8.1 6.1.1) above.
 - b Where a proposed subdivision arises solely due to land being acquired or a lot being created for a road designation, utility or reserve, then section 230 of the Act shall not apply.
- 27.7 Location-specific objectives and policies and provisions methods

In addition to the district wide objectives and policies in Part 27.2, the following objectives and policies relate to subdivision in specific locations.

27.7.1 Objective - Peninsula Bay, Ensure effective public access is provided throughout the Peninsula Bay land.

Policies

27.7.1.1 Ensure that before any subdivision or development occurs within the Peninsula Bay Low Density Residential Zone, a subdivision consent has been approved confirming easements for the purposes of public access through the Open Space Zone.

Queenstown Lakes District Council Proposed District Plan 2015

Comment [RC180]: Outside of scope of Stage 1 Zones, therefore recommended for deletion by section 42a officer

Comment [RC181]: Relocated from Notified Rule 27.5.4.1 (page 14)

Comment [RC182]: Relocated from Notified Rule 27.5.4.2 (page 14)

Comment [RC183]: Relocated from Notified Rule 27.5.4.3 (page 14)

Comment [RC184]: Submission 179.13, 191.11, 781.12.

Comment [RC185]: Transferred into Redrafted Rule Table 27.5 (Rule 27.5.2)

Comment [RC186]: Consequential amendment

Comment [RC187]: Relocated from Notified Rule 27.6.1.2 (page 15)

Comment [RC188]: Relocated to renumbered 27.3 – Location specific objectives and policies

- 27.7.1.2 Within the Peninsula Bay site, to ensure that public access is established through the vesting of reserves and establishment of easements prior to any further subdivision.
- 27.7.1.3 Ensure that easements for the purposes of public access are of an appropriate size, location and length to provide a high quality recreation resource, with excellent linkages, and opportunities for different community groups.

In addition to the above, refer: Open Space Zone Objective 2, Part 20 of the Operative District Plan.

27.7.2 Objective - Kirimoko, Wanaka – To create a liveable urban environment that achieves best practice in urban design; the protection and incorporation of landscape and environmental features into the design of the area; and high quality built form.

Policies

- 27.7.2.1 Protect the landscape quality and visual amenity of the Kirimoko Block and preserve sightlines to local natural landforms.
- 27.7.2.2 Protect the natural topography of the Kirimoko Block and incorporate existing environmental features into the design of the site.
- 27.7.2.3 Ensure that urban development of the site is restricted to lower areas and areas of concealed topography, such as gullies (all zoned Low Density Residential) and that visually sensitive areas such as the spurs are left undeveloped (building line restriction area).
- 27.7.2.4 Ensure the provision of open space and community facilities that are suitable for the whole community and that are located in safe and accessible areas.
- 27.7.2.5 Develop an interconnected network of streets, footpaths, walkways and open space linkages that facilitate a safe, attractive and pleasant walking, cycling and driving environment.
- 27.7.2.6 Provide for road and walkway linkages to neighbouring developments.
- 27.7.2.7 Ensure that all roads are designed and located to minimise the need for extensive cut and fill and to protect the natural topographical layout and features of the site.
- 27.7.2.8 Minimise Avoid disturbance of existing native plant remnants and enhance areas of native vegetation by providing linkages to other open space areas and to areas of ecological value.
- 27.7.2.9 Design for stormwater management that minimises run-off and recognises stormwater as a resource through re-use in open space and landscape areas.

Comment [RC189]: Relocated to Renumbered Objective 27.3.1 and Policies 27.3.1.1 to 27.3.1.3

Comment [RC190]: Validity issues with referring to the Operative District Plan in the PDP

- 27.7.2.10 Require the roading network within the Kirimoko Block to be planted with appropriate trees to create a green living environment appropriate to the areas.
- 27.7.3 Kirimoko Structure Plan Matters of Discretion for Restricted Discretionary Activities
- 27.7.3.1 In order to achieve Objective 27.7.2 and policies 27.7.2.1 to 27.7.2.10, when assessing any subdivision in accordance with the principal roading layout depicted in the Kirimoko Structure plan shown in part 27.13, in accordance with rule 27.8.2, particular regard shall be had to the following:
 - Any earthworks required to create any vehicle accesses of building platforms;
 - ii. The design of the subdivision including lot configuration and roading patterns;
 - iii. Creation and planting of road reserves;
 - iv. The provision and location of walkways and the green network as illustrated on the Structure Plan for the Kirimoko Block in part 27.13;
 - v. The protection of native species as identified on the structure plan as green network;
- 27.7.4 Objective Large Lot Residential Zone between Studholme Road and Meadowstone Drive - Ensure protection of landscape and amenity values in recognition of the zone's low density character and transition with rural areas be recognised and protected.

Policies

- 27.7.4.1 Have regard to the impact of development on landscape values of the neighbouring rural areas and features of these areas, with regard to minimising the prominence of housing on ridgelines overlooking the Wanaka township.
- 27.7.4.2 Subdivision and development within land identified as 'Urban Landscape Protection' by the 'Wanaka Structure Plan 2007' shall have regard to the adverse effects of development and associated earthworks on slopes, ridges and skylines.
- 27.7.5 Objective Bob's Cove Rural Residential Zone (excluding sub-zone) – Recognise the special character of the Bob's Cove Rural Residential Zone is recognised and provided for.

Policies

27.7.5.1 Have regard to the need to provide for street lighting in the proposed subdivision. If street lighting is required in the proposed subdivision to satisfy the Council's standards, then in order to maintain the rural character of the zone, the street lighting shall be low in height from the ground, of reduced lux spill and directed downwards to avoid adverse effects on the night sky.

27-46

Comment [RC191]: Relocated to Renumbered Objective 27.3.2 and Policies 27.3.2.1 to 27.3.2.10 (redrafted page 10).

Comment [RC192]: Transferred into Zone Specific Rule Table 27.7 as matters of control under redrafted Rule 27.7.2 (redrafted page 27).

Comment [RC193]: Relocated to Renumbered Objective 27.3.3 and Policies 27.3.3.1 to 27.3.3.12 (redrafted page 11).

Comment [RC194]: Relocated to Renumbered Objective 27.3.4 and Policy 27.3.4.1 (redrafted page 11).

27.7.6 Objective - Ferry Hill Rural Residential Sub Zone – Maintain and enhance visual amenity values and landscape character within and around the Ferry Hill Rural Residential Sub Zone.

Policies

- 27.7.6.1 At the time of considering a subdivision application, the following matters shall be had particular regard to:
 - vi. The subdivision design has had regard to minimising the number of accesses to roads;
 - vii. the location and design of on-site vehicular access avoids or mitigates adverse effects on the landscape and visual amenity values by following the natural form of the land to minimise earthworks, providing common driveways and by ensuring that appropriate landscape treatment is an integral component when constructing such access;
 - viii. The extent to which plantings with a predominance of indigenous species enhances the naturalness of the escarpment within Lots 18 and 19 as shown on the Concept Development Plan for the Ferry Hill Rural Residential sub-zone;
 - ix. The extent to which the species, location, density, and maturity of the planting is such that residential development in the Ferry Hill Rural Residential sub zone will be successfully screened from views obtained when travelling along Tucker Beach Road.
- 27.7.7 Objective Makarora Rural Lifestyle Zone The avoidance or mitigation of the effects of natural hazards and the maintenance and enhancement of landscape character, visual amenity and nature conservation values are maintained or enhanced.

Policies

Natural Hazards

- 27.7.7.1 Particular regard shall be had to the avoidance or mitigation of natural hazards identified on the Council's hazard register associated with the location of a building platform and future anticipated land uses within the building platform.
- 27.7.7.2 The Council shall be satisfied as to whether consultation has been undertaken with the Otago Regional Council with regard to any matters associated with defences against water, and in particular taken the opportunity to reconcile any potential issues associated with flood defence works encouraged by the Otago Regional Council, and the District Plan's objectives, policies and servicing standards for subdivision in the Makarora Rural Lifestyle Zone.

Landscape Values, Rural Character

Queenstown Lakes District Council Proposed District Plan 2015

27.7.7.3 In recognition of the landscape values within the Makarora Rural Lifestyle Zone, regard shall be had to the potential merits with the concentration or **Comment [RC195]:** Relocated to Renumbered Objective 27.3.5 (redrafted page 11).

Comment [RC196]: Transferred into Zone Specific Rule Table as matters of control under Redrafted Rule 27.7 (Rule 27.7.3)

clustering of built form to areas with high potential to absorb development while retaining areas that are more sensitive in their natural state.

- 27.7.7.4 In considering the appropriateness of the form and density of development, including the identification of building platforms in the Makarora Rural Lifestyle Zone the following matters shall be taken into account:
 - i. The extent to which the location and size of proposed building platforms either detracts from or has the potential to enhance landscape values and rural character;
 - ii. whether and to what extent there is the opportunity for the aggregation of built development to utilise common access ways including pedestrian linkages, services and commonly-held open space (i.e. open space held in one title whether jointly or otherwise);
 - iii. whether and to what extent development is concentrated/clustered in areas with a high potential to absorb development while retaining areas that are more sensitive in their natural state.
- 27.7.8 Objective Wyuna Station Rural Lifestyle Zone To provide for a deferred rural lifestyle zone on the terrace to the east of, and immediately adjoining, the Glenorchy Township.

Policies

- 27.7.8.1 Prohibit or defer development of the zone until such a time that:
 - i. the zone can be serviced by a reticulated wastewater disposal scheme within the property that services both the township and proposed zone. This may include the provision of land within the zone for such purpose; or
 - ii. the zone can be serviced by a reticulated wastewater disposal scheme located outside of the zone that has capacity to service both the township and proposed zone; or
 - iii. the zone can be serviced by an on site (individual or communal) wastewater disposal scheme no sooner than two years from the zone becoming operative on the condition that should a reticulated scheme referred to above become available and have capacity within the next three years then all lots within the zone shall be required to connect to that reticulated scheme.
- 27.7.9 Objective Wyuna Station Rural Lifestyle Zone Subject to Objective 27.7.7, to enable rural living development is enabled in a way that maintains the visual amenity values that are experienced from the Glenorchy Township, Oban Street and the Glenorchy-Paradise Road.

Policies

27.7.9.1 The subdivision design, identification of building platforms and associated mitigation measures shall ensure that built form and associated activities within the zone are reasonably inconspicuous when viewed from **Comment [RC197]:** Relocated to Renumbered Objective 27.3.6 and Policies 27.3.6.1 to 27.3.6.4 (redrafted page 11 and 12).

Comment [RC198]: Relocated to Renumbered Objective 27.3.7 and Policy 27.3.7.1 (redrafted page 12).

Glenorchy Township, Oban Street or the Glenorchy-Paradise Road. Measures to achieve this include:

- i. Prohibiting development over the sensitive areas of the zone via building restriction areas;
- ii. Appropriately locating buildings within the zone, including restrictions on future building bulk;
- iii. Using excavation of the eastern part of the terrace to form appropriate building platforms;
- iv. Using naturalistic mounding of the western part of the terrace to assist visual screening of development;
- v. Using native vegetation to assist visual screening of development;
- vi. The maximum height of buildings shall be 4.5m above ground level prior to any subdivision development.
- 27.7.9.2 Maintain and enhance the indigenous vegetation and ecosystems within the building restriction areas of the zone and to suitably and comprehensively maintain these areas into the future. As a minimum, this shall include:
 - i. Methods to remove or kill existing wilding exotic trees and weed species from the lower banks of the zone area and to conduct this eradication annually;
 - ii. Methods to exclude and/or suitably manage pests within the zone in order to foster growth of indigenous vegetation within the zone, on an ongoing basis;
 - iii. A programme or list of maintenance work to be carried out on a year to year basis on order to bring about the goals set out above.

27.7.10 Objective - Industrial B Zone

Policies

i. Reserved for Stage 2 of the District Plan Review.

27.7.11 Objective - Industrial B Zone

Policies

i. Reserved for Stage 2 of the District Plan Review.

27.7.12 Objective - Industrial B Zone

Policies

i. Reserved for Stage 2 of the District Plan Review.

27.7.13 Objective - Industrial B Zone

Policies

Comment [RC199]: Relocated to Renumbered Objective 27.3.8 and Policies 27.3.8.1 to 27.3.8.2 (redrafted page 12 and 13).

27-49

- i. Reserved for Stage 2 of the District Plan Review.
- 27.7.14 Objective Jacks Point Zone Subdivision shall have regard to identified location specific opportunities and constraints.

Policies

- 27.7.14.1 Ensure that subdivision and development achieves the objectives and policies located within Chapter 41.
- 27.7.14.2 The extent to which the subdivision achieves the matters of control listed under Rule 27.6.1 and as they relate to the Jacks Point Structure Plan located within Chapter 41.
 - i. Consistency with the Jacks Point Zone Structure Plan identified in 41.7, including the provision of public access routes, primary, secondary and key road connections.
 - ii. Lot sizes, averages and dimensions.
 - iii. Subdivision design.
 - iv. Property access.
 - v. Esplanade provision.
 - vi. Natural hazards.
 - vii. Fire fighting water supply.
 - viii. Water supply.
 - ix. Stormwater disposal.
 - x. Sewage treatment and disposal.
 - xi. Energy supply and telecommunications.
 - xii. Open space and recreation.
 - xiii. Easements.
 - xiv. The nature, scale and adequacy of environmental protection measures associated with earthworks.
- 27.7.14.3 In addition to above (provision 27.7.14.1) within the R(HD) Activity Areas, have particular regard to the following matters:
 - i. The development and suitability of public transport routes, pedestrian and cycle trail connections within and beyond the Activity Area.
 - ii. Mitigation measures to ensure that no building will be highly visible from State Highway 6 or Lake Wakatipu.
 - iii. Road and street designs.
 - iv. The location and suitability of proposed open spaces.

Comment [RC200]: Relocated to Renumbered Objective 27.3.13 and Policy 27.3.13.1 (redrafted page 14).

Comment [RC201]: Transferred into Rule Table under Rule 27.7 and specifically redrafted Rule 27.7.1 and 27.7.4.

- v. Commitments to remove wilding trees.
- 27.7.14.4 Within the R(HD-SH) Activity Areas, the visual effects of subdivision and future development on landscape and amenity values as viewed from State Highway 6.
- 27.7.14.5 Within the R(HD) Activity Area, the creation of sites sized between 380m² and 550m², without limiting any other matters of discretion that apply to subdivision for that site, particular regard shall be had to the following matters and whether they shall be given effect to by imposing appropriate legal mechanism of controls over:
 - i. Building setbacks from boundaries.
 - ii. Location and heights of garages and other accessory buildings.
 - iii. Height limitations for parts of buildings, including recession plane requirements.
 - iv. Window locations.
 - v. Building coverage.
 - vi. Roadside fence heights.
- 27.7.14.6 Within the OS Activity Areas shown on the Jacks Point Zone Structure Plan, measures to provide for the establishment and management of open space, including native vegetation.
- 27.7.14.7 Within the R(HD) A E Activity Areas, ensure cul-de-sacs are straight (+/-15 degrees).
- 27.7.14.8 In the Hanley Downs areas where subdivision of land within any Residential Activity Area results in allotments less than 550m² in area:
 - a The extent to which such sites are configured:
 - i. with good street frontage.
 - ii. to enable sunlight to existing and future residential units.
 - iii. To achieve an appropriate level of privacy between homes.
 - b The extent to which parking, access and landscaping are configured in a manner which:
 - i. minimises the dominance of driveways at the street edge.
 - ii. provides for efficient use of the land.
 - iii. maximises pedestrian and vehicular safety.
 - iv. addresses nuisance effects such as from vehicle lights.
 - c The extent to which subdivision design satisfies:

- i. public and private spaces are clearly demarcated, and ownership and management arrangements are proposed to appropriately manage spaces in common ownership.
- ii. Whether design parameters are required to be secured through an appropriate legal mechanism. These are height, building mass, window sizes and locations, building setbacks, fence heights, locations and transparency, building materials and landscaping.

27.7.17 Objective – Waterfall Park - Subdivision shall provide for a range of visitor, residential and recreational facilities, sympathetic to the natural setting have regard to identified location specific opportunities and constraints.

Policies

- 27.7.17.1 Enable subdivision which provides for appropriate, integrated and orderly development in accordance with the Waterfall Park Structure Plan located within Chapter 42.
- 27.7.18 Waterfall Park Structure Plan Matters of for Restricted Discretionary Activities
- 27.7.18.1 The District Wide objectives and policies in Part 27.2, with discretion restricted to:
 - i. Allotment sizes and configuration.
 - ii. Property access.
 - iii. Landscaping and vegetation.
 - iv. Heritage.
 - v. Infrastructure and servicing (including stormwater design).
 - vi. Natural and other hazards.
 - vii. Open space or reserves.
 - viii. Earthworks.
 - ix. Easements.
 - x. Opportunities for enhancement of ecological and natural values.
 - xi. Provision for internal walkways, cycle ways and pedestrian linkages.

27.7.19 Objective – Millbrook - Subdivision shall provide for resort development while having particular regard to landscape, heritage, ecological, water and air quality values.

Policies

27.7.19.1 Enable subdivision which provides for appropriate, integrated and orderly development in accordance with the Millbrook Structure Plan located within Chapter 43.

Queenstown Lakes District Council Proposed District Plan 2015

27-52

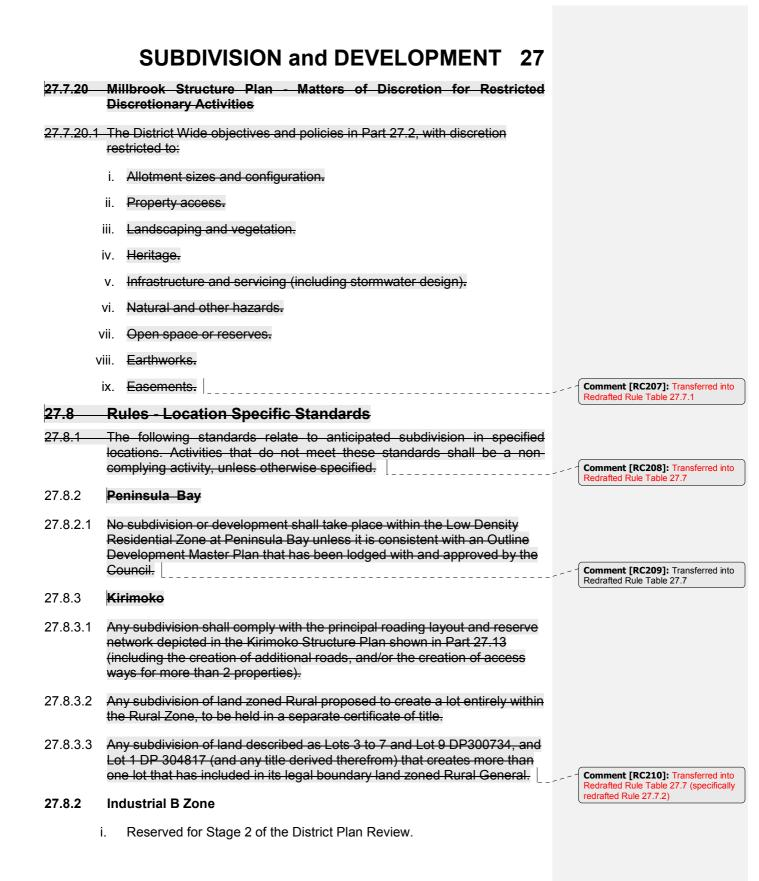
Comment [RC202]: Transferred into Rule Table under Rule 27.7 and specifically redrafted Rule 27.7.4.

Comment [RC203]: Relocated to Renumbered Objective 27.3.14 and Policy 27.3.14.1 (redrafted page 14).

Comment [RC204]: Transferred into Rule Table 27.6.1

Comment [RC205]: Transferred into Redrafted Rule Table 27.6.1

Comment [RC206]: Relocated to Renumbered Objective 27.3.15 and Policy 27.3.15.1 (redrafted page 14).



27-53

27.8.5 Bob's Cove Rural Residential sub-zone

- 27.8.5.1 Boundary Planting Rural Residential sub-zone at Bobs Cove:
 - c. Within the Rural Residential sub-zone at Bobs Cove, where the 15 metre building Restriction Area adjoins a development area, it shall be planted in indigenous tree and shrub species common to the area, at a density of one plant per square metre; and
 - d. Where a building is proposed within 50 metres of the Glenorchy-Queenstown Road, such indigenous planting shall be established to a height of 2 metres and shall have survived for at least 18 months prior to any residential buildings being erected.
- 27.8.5.2 Development Areas and Undomesticated Areas within the Rural Residential sub-zone at Bob's Cove:
 - a Within the Rural Residential sub-zone at Bob's Cove, at least 75% of the zone shall be set aside as undomesticated area, and shown on the Subdivision Plan as such, and given effect to by consent notice registered against the title of the lots created, to the benefit of all lot holders and the Council.
 - b At least 50% of the 'undomesticated area' shall be retained, established, and maintained in indigenous vegetation with a closed canopy such that this area has total indigenous litter cover. This rule shall be given effect to by consent notice registered against the title of the lot created, to the benefit of the lot holder and the Council.
 - c The remainder of the area shall be deemed to be the 'development area' and shall be shown on the Subdivision Plan as such, and given effect to by consent notice registered against the title of the lots created, to the benefit of all holders and the Council.
 - d The landscaping and maintenance of the undomesticated area shall be detailed in a landscaping plan that is provided as part of any subdivision application. This Landscaping Plan shall identify the proposed species and shall provide details of the proposed maintenance programme to ensure a survival rate of at least 90% within the first 5 years; and
 - e This area shall be established and maintained in indigenous vegetation by the subdividing owner and subsequent owners of any individual allotment on a continuing basis. Such areas shall be shown on the Subdivision Plan and given effect to by consent notice registered against the title of the lots.
 - f Any lot created that adjoins the boundary with the Queenstown Glenorchy Road shall include a 15 metre wide building restriction area, and such building restriction area shall be given effect to by consent notice registered against the title of the lot created, to the benefit of the lot holder and the Council.

Comment [RC211]: Transferred into Redrafted Rule Table 27.7 (specifically redrafted Rule 27.7.8)

Queenstown Lakes District Council Proposed District Plan 2015

27.8.6 Ferry Hill Rural Residential sub-zone

- 27.8.6.1 Notwithstanding any other rules, any subdivision of the Ferry Hill Rural Residential sub-zone shall be in accordance with the subdivision design as identified in the Concept Development Plan for the Ferry Hill Rural Residential sub-zone.
- 27.8.6.2 Lots 18 and 19 as shown on the Concept Development Plan for the Ferry Hill Rural Residential sub-zone shall be retained for Landscape Amenity Purposes and shall be held in undivided shares by the owners of Lots 1-8 and Lots 11-15 as shown on the Concept Development Plan.
- 27.8.6.3 Any application for subdivision consent shall:
 - a Provide for the creation of the landscape allotments(s) referred to in rule 27.8.6.2 above;
 - b Be accompanied by details of the legal entity responsible for the future maintenance and administration of the allotments referred to in rule 27.8.6.2 above;
 - c Be accompanied by a Landscape Plan that shows the species, number, and location of all plantings to be established, and shall include details of the proposed timeframes for all such plantings and a maintenance programme. The landscape Plan shall ensure:
 - That the escarpment within Lots 18 and 19 as shown on the Concept Development Plan for the Ferry Hill Rural Residential sub-zone is planted with a predominance of indigenous species in a manner that enhances naturalness; and
 - ii. That residential development is subject to screening along Tucker Beach Road,
- 27.8.6.4 Plantings at the foot of, on, and above the escarpment within Lots 18 and 19 as shown on the Concept Development Plan for the Ferry Hill Rural Residential sub-zone shall include indigenous trees, shrubs, and tussock grasses.
- 27.8.6.5 Plantings elsewhere may include maple as well as indigenous species.
- 27.8.6.6 The on-going maintenance of plantings established in terms of rule 27.8.6.3 above shall be subject to a condition of resource consent, and given effect to by way of consent notice that is to be registered on the title and deemed to be a covenant pursuant to section 221(4) of the Act.
- 27.8.6.7 Any subdivision shall be subject to a condition of resource consent that no buildings shall be located outside the building platforms shown on the Concept Development Plan for the Ferry Hill Rural Residential sub-zone. The condition shall be subject to a consent notice that is registered on the title and deemed to be a covenant pursuant to section 221(4) of the Act.
- 27.8.6.8 Any subdivision of Lots 1 and 2DP 26910 shall be subject to a condition of resource consent that no residential units shall be located and no subdivision shall occur on those parts of Lots 1 and 2 DP 26910 zoned

Rural General and identified on the planning maps as a building restriction area. The condition shall be subject to a consent notice that is to be registered and deemed to be a covenant pursuant to section 221(4) of the Act.

27.8.7 Ladies Mile

- 27.8.7.1 This Rule shall only apply to subdivision of land situated south of State Highway 6 ("Ladies Mile") and southwest of Lake Hayes that is zoned Low Density Residential or Rural Residential as shown on the Planning Maps.
 - a The landscaping of roads and public places is an important aspect of property access and subdivision design. No subdivision consent shall be granted without consideration of appropriate landscaping of roads and public places shown on the plan of subdivision.
 - b No separate residential lot shall be created unless provision is made for pedestrian access from that lot to public open spaces and recreation areas within the land subject to the application for subdivision consent and to public open spaces and rural areas adjoining the land subject to the application for subdivision consent.

27.8.3 Riverside Stage 6 - Albert Town

i. Reserved for Stage 2 of the District Plan Review.

27.8.9 Jacks Point

27.8.9.1 Jacks Point Structure Plan – Subdivision failing to comply with this rule shall be a discretionary activity.

In the Jacks Point Zone, subdivision shall be in general accordance with the Structure Plan located within Chapter 41.7. For the purposes of interpreting this rule, the following shall apply:

- a. A variance of up to 120m from the location and alignment shown on the Structure Plan of the Primary Road, and their intersection with State Highway 6, shall be acceptable;
- b Public Access Routes and Secondary Roads may be otherwise located and follow different alignments provided that any such alignment enables a similar journey;
- c Subdivision shall facilitate a road connection at each Key Road Connection shown on the Structure Plan to enable vehicular access to roads which connect with the Primary Roads, provided that a variance of up to 50m from the location of the connection shown on the Structure Plan shall be acceptable;
- d Open Spaces are shown indicatively, with their exact location and parameters to be established through the subdivision process.
- 27.8.9.2 Jacks Point Zone Conservation Lots Subdivision failing to comply with rule shall be a restricted discretionary activity.

Comment [RC212]: Transferred into Redrafted Rule Table 27.7 (specifically redrafted Rule 27.7.9)

Comment [RC213]: Transferred into Redrafted Rule Table 27.7 (specifically redrafted Rule 27.7.10)

Within the Farm Preserve 1 (FP-1) Activity Area, any subdivision shall:

- a. Provide for the creation and management of open space, which may include native re-vegetation, within the "open space" areas shown on the Structure Plan, through the following:
 - (i) The creation of a separate lot that can be transferred into the ownership of the body responsible for the management of the open space land within the zone; or
 - (ii) Held within private ownership and protected by way of a covenant registered on the relevant title protecting that part of the site from any future building development.

Discretion is restricted to all of the following:

- i. The visibility of future development from State Highway 6 and Lake Wakatipu.
- ii. Traffic, access.
- iii. Maintenance or enhancement of nature conservation values.
- iv. Creation of open space and infrastructure.

Comment [RC214]: Transferred into Redrafted Rule Table 27.7 (specifically redrafted Rule 27.7.11)

27.9 Assessment Matters for Resource Consents

27.9.1 Controlled Activity Boundary Adjustments

In considering whether or not to impose conditions in respect to boundary adjustments under Rules 27.5.3 and 27.5.4, the Council shall have regard to, but not be limited by, the following assessment criteria:

| 27.5.3 Assessment Matters (Boundary Adjustments) | | | | | |
|---|--|--|--|--|--|
| The location of the proposed boundaries, including their relationship to approved residential building platforms, existing buildings and vegetation patterns and existing or proposed accesses; | | | | | |
| The site design, size, shape, gradient and location, including existing buildings, manoeuvring areas and outdoor living spaces: (i) is able to accommodate development in accordance with the relevant district-wide and zone rules; | | | | | |
| (ii) the potential effects the safety of pedestrians and cyclists and other users of the space or access; | | | | | |
| Whether any landscape features or vegetation, including mature forest, on the site are of a sufficient amenity value that they should | | | | | |

| 27.5.3 Assessment Matters (Boundary Adjustments) |
|--|
| be retained and the proposed means for their protection; |
| Refer Policies 27.2.1.7, 27.2.3.2, 27.2.5.10, 27.2.5.12, 27.2.5.15 and 27.2.8.2. |

| 27.5.4 Assessment Matters (Boundary Adjustments involving | | | | | |
|--|--|--|--|--|--|
| Heritage Items and within Arrowtown's urban growth boundary) | | | | | |
| <u>The location of the proposed boundaries, including their</u> relationship to existing buildings and vegetation patterns and existing or proposed accesses; | | | | | |
| <u>The site design, size, shape, gradient and location, including</u> existing buildings, manoeuvring areas and outdoor living spaces: | | | | | |
| (i) is able to accommodate development in accordance with the relevant district-wide and zone rules; | | | | | |
| (ii) the potential effects on the safety of pedestrians and cyclists and other users of the space or access; | | | | | |
| Whether any landscape features or vegetation, including mature trees, on the site are of a sufficient amenity value that they should be retained and the proposed means for their protection; | | | | | |
| The effect of subdivision on any places of heritage value including existing buildings, archaeological sites and any areas of cultural significance. | | | | | |
| Where lots are being amalgamated within the Medium Density <u>Residential Zone and Low Density Residential Zone, the extent to</u> <u>which future development will effect the historic character of the</u> <u>Arrowtown Residential Historic Management Zone;</u> | | | | | |
| • <u>Refer Policies 27.2.1.7, 27.2.3.2, 27.2.4.2, 27.2.4.5, 27.2.5.10, 27.2.5.12, 27.2.5.15 and 27.2.8.2.</u> | | | | | |

27.9.2 Controlled Unit Title Subdivision Activities

In considering whether or not to impose conditions in respect to unit title, strata-title or cross lease subdivision under Rules 27.5.5, the Council shall have regard to, but not be limited by, the following assessment criteria:

27.5.5 Assessment Matters (Unit Title, Strata Title and Cross Lease Subdivision)

| 27.5.5 Assessment Matters (Unit Title, Strata Title and Cross Lease | | |
|--|--|--|
| Subdivision) | | |
| | | |
| <u>Compliance with an approved resource consent;</u> | | |
| <u>The location of the proposed boundaries, including their</u> relationship to existing buildings existing or proposed accesses; | | |
| <u>The site design, size, shape, gradient and location, including</u> existing buildings, manoeuvring areas and outdoor living spaces: | | |
| (i) is able to accommodate development in accordance with the relevant district-wide and zone rules; | | |
| (ii) the potential effects the safety of pedestrians and cyclists and other users of the space or access; | | |
| <u>The effects of infrastructure provision;</u> | | |
| <u>Refer Policies 27.2.1.7, 27.2.3.1, 27.2.3.2, 27.2.5.10, 27.2.5.12, 27.2.5.15 and 27.2.8.3.</u> | | |

27.9.3 Restricted Discretionary Activity Subdivision Activities

In considering whether or not to grant consent or impose conditions in respect to boundary adjustments under Rules 27.5.6, 27.5.7, 27.5.8 and 27.5.9, the Council shall have regard to, but not be limited by, the following assessment criteria:

| <u>27</u> | 27.5.6 Assessment Matters (Urban Subdivision Activities) | | | | |
|-----------|---|--|--|--|--|
| i | . Lot sizes and dimensions in respect of widening, formation or | | | | |
| | upgrading of existing and proposed roads and any provisions relating to access for future subdivision on adjoining land. | | | | |
| ii | . <u>Consistency with the principles and outcomes of the QLDC</u> <u>Subdivision Design Guidelines;</u> | | | | |
| iii | . Whether any landscape features or vegetation, including mature forest, on the site are of a sufficient amenity value that they should be retained and the proposed means for their protection; | | | | |
| iv | <u>The effect of subdivision on any places of heritage value including</u> <u>existing buildings, archaeological sites and any areas of cultural</u> <u>significance;</u> | | | | |
| v | The location, alignment, gradients and pattern of roading, service lanes, pedestrian accessways and cycle ways, their safety and efficiency; | | | | |
| vi | The extent to which the provision for open space and recreation is consistent with the objectives and policies of the District Plan | | | | |

| : | 27.5.6 Assessment Matters (Urban Subdivision Activities) |
|---|--|
| | relating to the provision, diversity and environmental effects of open spaces and recreational facilities; |
| | vii. <u>The purposes for the creation of esplanade reserves or strips set out</u> in section 229 and section 237 of the Act; |
| , | viii. <u>The provision of services in accordance with Council's Code of</u> <u>Practice for Subdivision;</u> |
| | ix. The extent to which the safe and efficient operation of aircraft may be compromised by subdivision and its ancillary activities that encourage the congregation of birds within aircraft flight paths. |
| | x. Easements for existing and proposed access and services. |
| | xi. <u>Refer Policies 27.2.1.1, 27.2.1.2, 27.2.1.3, 27.2.3.2, 27.2.4.5,</u> 27.2.4.6, 27.2.5.5, 27.2.5.6, 27.2.5.10, 27.2.5.12, 27.2.5.15, 27.2.5.17 and 27.2.7.1. |

| 27.5.7 Assessment Matters (Rural Residential and Rural Lifestyle | | | | | |
|--|--|--|--|--|--|
| Subdivision Activities) | | | | | |
| | | | | | |
| <u>The extent to which the design maintains and enhances rural living</u> character, landscape values and visual amenity; | | | | | |
| <u>The extent to which the location of building platforms could</u> adversely affect adjoining non residential land uses; | | | | | |
| Orientation of lots to optimise solar gain for buildings and developments; | | | | | |
| • Lot sizes and dimensions in respect of widening, formation or upgrading of existing and proposed roads and any provisions relating to access for future subdivision on adjoining land. | | | | | |
| Whether any landscape features or vegetation, including mature forest, on the site are of a sufficient amenity value that they should be retained and the proposed means for their protection; | | | | | |
| <u>The effect of subdivision on any places of heritage value including existing buildings, archaeological sites and any areas of cultural significance;</u> | | | | | |
| • The location, alignment, gradients and pattern of roading, service lanes, pedestrian accessways and cycle ways, their safety and efficiency; | | | | | |
| The extent to which the provision for open space and recreation is consistent with the objectives and policies of the District Plan relating to the provision, diversity and environmental effects of open spaces and recreational facilities; | | | | | |

| 27.5.7 Assessment Matters (Rural Residential and Rural Lifestyle Subdivision Activities) | |
|--|-----------------|
| <u>The purposes for the creation of esplanade reserves or strips set</u> out in section 229 and section 237 of the Act; | |
| <u>The provision of services in accordance with Council's Code of</u> <u>Practice for Subdivision;</u> | |
| In the case of the Makarora Rural Lifestyle Zone, the concentration or clustering of built form to areas with high potential to absorb development, while retaining areas which are more sensitive in their natural state; | |
| In the Rural Residential Zone at the north end of Lake Hayes, the protection and restoration of wetland areas; | |
| Easements for existing and proposed access and services; | |
| | Comme New Ze |
| • Refer Policies 27.2.1.2, 27.2.4.5, 27.2.4.6, 27.2.5.4, 27.2.5.5, 27.2.5.10, 27.2.5.12, 27.2.5.15, 27.2.5.17 and 27.2.7.1. | .5 20 |

Comment [RC215]: A MacLeod for New Zealand Fire Service

27.9.4 Restricted Discretionary Activity - Subdivision Activities with National Grid Subdivision Corridor and Electricity Sub-Transmission Lines

In considering whether or not to grant consent or impose conditions in respect to subdivision activities under Rules 27.5.8 and 27.5.9, the Council shall have regard to, but not be limited by, the following assessment criteria:

| 27.5.8 Assessment Matters (National Grid Subdivision Corridor) | | | |
|---|--|--|--|
| Whether the allotments are intended to be used for residential or commercial activity; | | | |
| • <u>The need to identify a building platform to ensure future buildings</u> are located outside the National Grid Yard; | | | |
| • The ability of future development to comply with NZECP34:2001; | | | |
| <u>The location and planting of vegetation;</u> | | | |
| • Ensure the operation, maintenance and upgrade of the National | | | |
| Grid is not restricted; | | | |
| <u>Refer Policy 27.2.2.9.</u> | | | |

| 27.5.9 Assessment Matters (Electricity Sub-Transmission Lines) |
|--|
| Whether the allotments are intended to be used for residential or commercial activity; |
| <u>The need to provide restricted areas to limit activities to outside the Electricity Sub-Transmission Lines;</u> |
| Ensure the operation, maintenance and upgrade of the Electricity |
| Sub-Transmission Lines is not restricted; |
| <u>The ability of future development to comply with NZECP34:2001;.</u> |
| <u>The location and planting of vegetation;</u> |
| <u>Refer Policy 27.2.2.9.</u> |

27.9.5 Controlled Subdivision Activities – Structure Plan spatial layout plan, or concept development plan

In considering whether or not to impose conditions in respect to subdivision activities undertaken in accordance with a structure plan, spatial layout plan, or concept development plan under Rules 27.7.1, 27.7.2, 27.7.3, 27.7.4, the Council shall have regard to, but not be limited by, the following assessment criteria:

| 27.7.1 Assessment Matters | | | |
|---|--|--|--|
| <u>Consistency with the relevant location specific objectives and policies in part 27.3;</u> | | | |
| <u>Consistency with the relevant structure plan, spatial layout plan or concept development plan;</u> | | | |
| <u>The assessment criteria identified under Rule 27.7.1.</u> | | | |
| | | | |

| 27.7.2 Assessment Matters | | |
|---|---|--|
| <u>The assessment criteria identified under Rule 27.7.1.</u> | | |
| Any earthworks required to create any road, vehicle accesses, of building platforms or modify the natural landform; | ' | Comment [RC216]: Submission 656.2 |
| The design of the subdivision including lot configuration and roading patterns and design (including footpaths and walkways); | ' | Comment [RC217]: Submission 656.2 |
| <u>Creation and planting of road reserves</u> | | |
| • The provision and location of walkways and the green network as illustrated on the Structure Plan for the Kirimoko Block in part 27.13; | | |
| <u>The protection of native species as identified on the structure plan as green network.</u> | ' | Comment [RC218]: Relocated from Notified Rule 27.7.3.1 (page 27-16) |
| • <u>Refer Policies 27.3.2.1 to 27.3.2.10.</u> | | |

| <u>27.</u> | .7.3 Assessment Matters | |
|------------|--|------------------------------------|
| | <u>The assessment criteria identified under Rule 27.7.1;</u> | |
| | <u>Minimising the number of accesses to roads;</u> | |
| | The location and design of on-site vehicular access avoids or mitigates adverse effects on the landscape and visual amenity values by following the natural form of the land to minimise earthworks, providing common driveways and by ensuring that appropriate landscape treatment is an integral component when constructing such access; | |
| | • The extent to which plantings with a predominance of indigenous species enhances the naturalness of the escarpment within Lots 18 and 19 (as shown on the Concept Development Plan for the Ferry Hill Rural Residential sub-zone); | |
| | • The extent to which the species, location, density, and maturity of the planting is such that residential development in the Ferry Hill Rural Residential sub-zone will be successfully screened from views obtained when travelling along Tucker Beach Road. | Comment [RC219]: Relocated from |
| | <u>Refer Policy 27.3.5.1.</u> | Notified Policy 27.7.6.1 (page 16) |

| 27.7.4 Assessment Matters |
|---|
| The assessment criteria identified under Rule 27.7.1. |

Queenstown Lakes District Council Proposed District Plan 2015

| 27.7.4 Assessment Matters | 1 |
|---|---|
| The provision of public access routes, primary, secondary and key road connections. | Y |
| Within the R(HD) Activity Areas of the Jacks Point Zone, the extent to which the structure plan provides for the following matters: | Comment [MSOffice220]: <u>Non</u> <u>substantive change for legibility only</u> |
| The development and suitability of public transport routes, pedestrian and cycle trail connections within and beyond the <u>Activity Area.</u> | |
| Mitigation measures to ensure that no building will be highly visible from State Highway 6 or Lake Wakatipu. | Y |
| - Road and street designs. | |
| - The location and suitability of proposed open spaces. | |
| - Management responses to remove wilding trees. | |
| Within the R(HD-SH) Activity Areas of the Jacks Point Zone, the visual effects of subdivision and future development on landscape and amenity values as viewed from State Highway 6. | |
| Within the R(HD) Activity Area of the Jacks Point Zone, the creation of sites sized between 380m² and 550m², without limiting any other matters of control that apply to subdivision for that site, particular regard shall be had to the following matters and whether they shall be given effect to by imposing appropriate legal mechanism of controls over: | Icegibility Comment [MSOffice223]: Non substantive change for legibility only |
| - Building setbacks from boundaries. | |
| Location and heights of garages and other accessory buildings. | Y |
| Height limitations for parts of buildings, including recession plane requirements. | 2 |
| - <u>Window locations.</u> | |
| - Building coverage. | |
| - Roadside fence heights. | |
| Within the OS Open Space Activity Areas shown on of the Jacks Point Zone Structure Plan, measures to provide for the establishment and management of open space, including native | Comment [MSOffice224]: Non substantive change for legibility only |
| vegetation. | Comment [MSOffice225]: Improved legibility |
| Within the R(HD) A - E Activity Areas of the Jacks Point Zone, ensure cul-de-sacs are straight (+/- 15 degrees). | Comment [MSOffice226]: Improved legibility and consistency with the wording of other assessment matters. |
| In the Residential Activity Areas of the Jacks Point Zone where subdivision of land within any results in allotments less than 380m² | Comment [MSOffice227]: Subdivisio n in the R9JP) areas is full discretionary so clarified that this assessment matter does not |

| 27.7.4 Assessment Matters |] |
|---|---|
| | |
| in area: | |
| - <u>Those matters listed for consideration in relation to the</u> creation of sites sized between 380m ² and 550m ² sites in the R(HD) Activity Area of the Jacks Point Zone, plus | Comment [MSOffice228]: Sally and Clive Geddes (540), and Tim and Paula |
| - The extent to which such sites are configured: | Williams (601), Margaret Joan Williams (605), and Jacks Point Landowners. |
| with good street frontage. | |
| to enable sunlight to existing and future residential units. | |
| <u>To achieve an appropriate level of privacy between</u> <u>homes.</u> | |
| <u>The extent to which parking, access and landscaping are</u> configured in a manner which: | |
| minimises the dominance of driveways at the street edge. | |
| provides for efficient use of the land. | |
| <u>maximises pedestrian and vehicular safety.</u> | |
| <u>addresses nuisance effects such as from vehicle lights.</u> | |
| - The extent to which subdivision design satisfies: | |
| public and private spaces are clearly demarcated, and ownership and management arrangements are proposed to appropriately manage spaces in common ownership. | |
| Whether design parameters are required to be secured through an appropriate legal mechanism. These are height, building mass, window sizes and locations, building setbacks, fence heights, locations and transparency, building materials and landscaping. | Comment [RC229]: Relocated from |
| • <u>Refer Policies 27.3.13.1 to 27.3.13.3.</u> | Notified Rule 27.7.14.2 (page 20) |

| 27.7.5.1 Assessment Matters |
|--|
| Orientation of lots to optimise solar gain for buildings and developments; |
| Consistency with the principles and outcomes of the QLDC Subdivision Design Guidelines; |
| Whether any landscape features or vegetation, on the site are of a sufficient amenity value that they should be retained and the proposed means of protection; |
| • The location, alignment, gradients and pattern of roading, service lanes, pedestrian accessways and cycle ways, their safety and |

| 27.7.5.1 Assessment Matters |
|---|
| efficiency; |
| The purposes for the creation of esplanade reserves or strips set out in section 229 and section 237 of the Act; |
| <u>The provision of services in accordance with Council's Code of</u> <u>Practice for Subdivision;</u> |
| • Refer Policies 27.3.1.1 to 27.3.1.3. |

| 27.7.11.2 Assessment Matters |
|--|
| • The assessment criteria identified under Rules 27.7.1 and 27.7.4. |
| <u>The visibility of future development from State Highway 6 and Lake</u> Wakatipu. |
| The number, location and design of access points |
| Maintenance or enhancement of nature conservation values. |
| <u>Creation of open space and infrastructure</u> |

27.9 27.10 Rules - Non-notification of Applications

- 27.9.1 <u>27.10.1</u> Except where as specified in Rule 27.9.<u>10.</u>2, applications for resource consent for the following activities shall not require the written consent of other persons and shall not be notified or limited-notified;
 - e <u>Controlled Activity</u> Boundary adjustments.
 - f All <u>controlled and</u> restricted discretionary and discretionary <u>activities</u>, except within the Rural Zone.
- 27.9.2 <u>27.10.2</u> Rule 27.910.1 does not apply to the following. The provisions of the RMA <u>Act</u> apply in determining whether an application needs to be processed on a notified basis.

Where the application site or activity:

- a. Adjoins or has access onto a State highway;
- b. Contains an archaeological site or any item listed under the Heritage New Zealand Pouhere Taonga Act 2014;
- c. Requires the Council to undertake statutory consultation with iwi;

- d. Is in the Makarora Rural Lifestyle Zone and within an area subject to any natural hazards including erosion, flooding and inundation, landslip, rockfall, alluvion, avulsion or subsidence.
- e. Prior to any application for subdivision within 32m of the centreline of the Frankton – Cromwell A 110kV high voltage transmission line traversing the Shotover Country Special Zone being processed on a non-notified basis the written approval as an affected party is required from Transpower New Zealand Limited;
- f. Discretionary activities within the Jacks Point Zone.

27.10 27.11 Rules - General provisions

27.10 27.11 State Highways

27.10.1 27.11.1 Attention is drawn to the need to obtain a Section 93 notice consent from the Minister of Transport NZ Transport Agency for all subdivisions with access onto state highways that are declared Limited Access Roads (LAR). Refer to the Designations Chapter of the District Plan for sections of state highways that are LAR. Where a subdivision will change the use, intensity or location of the access onto the state highway, subdividers should consult with the New Zealand Transport Agency.

27.8.6 Esplanades

27.8.6.1 The opportunities for the creation of esplanades are outlined in objective and policies 27.2.7 5. Unless otherwise stated, section 230 of the RMA applies to the standards and process for esplanades.

27.11 27.12 Natural Hazards

The Natural Hazards Chapter of the District Plan sets a policy framework to address land uses and natural hazards throughout the District. All subdivision is able to be assessed against a natural hazard through the provisions of section 106 of the <u>Act</u><u>RMA</u>. In addition, in some locations natural hazards have been identified and specific provisions apply.

27.12 27.13 Development and Financial Contributions

The Local Government Act 2002 provides the Council with an avenue to recover growth related capital expenditure from subdivision and development through development contributions. The Council forms a development contribution policy as part of its 10 Year Plan and actively imposes development contributions via this process.

The Council acknowledges that Millbrook Country Club has already paid financial contributions for water and sewerage for demand up to a peak of 5000 people. The 5000 people is made up of hotel guests, day staff, visitors and residents. Should demand exceed this then further development contributions will be levied under the Local Government Act 2002.

| Comment [RC230]: Submis 719.144 | ssion |
|---------------------------------|-------|
| | |
| | |
| | |

Comment [RC231]: Submission 809.24

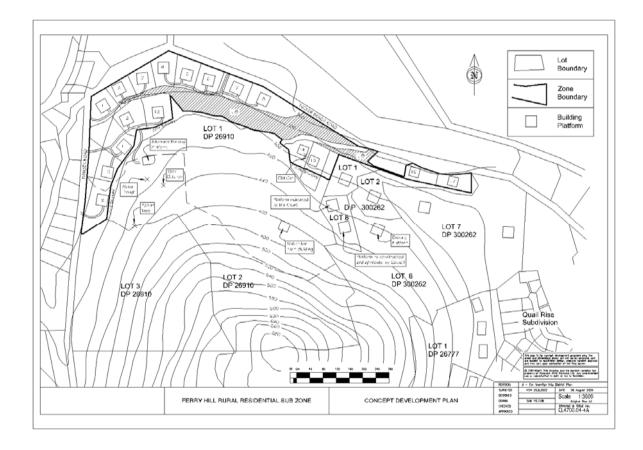
Comment [RC232]: Submission 806.193

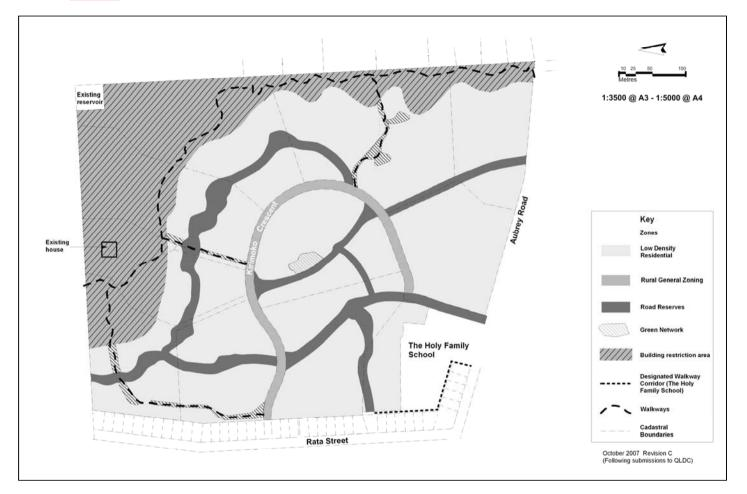
Comment [RC233]: Submission 453.9



27.13.1 <u>27.14.1</u>

Ferry Hill Rural Residential Subzone





27.13.2 27.14.2 Kirimoko Structure Plan

APPENDIX 3 SECTION 32AA EVALUATION

Appendix 3

SECTION 32AA EVALUATION IN RELATION TO CHAPTER 41 (JACKS POINT)

Note: Where significant changes to the notified provisions are recommended in my reply evidence, the relevant provisions from the recommended revised chapter attached to the Council's right of reply are listed below.

Due to the extent of amendments to the provisions, the amended provisions have been grouped under issue-based headings and a single section 32AA evaluation completed for each collective group of amendments. Also, rather than insert the amended provisions into this document, the provision numbers are listed under each heading and you should consult the revised chapter for a full understanding of the changes proposed. This section 32AA evaluation should be read alongside further analysis in the Right of Reply evidence dated 24 February 2017.

The section 32AA evaluation for each set of inter-related provisions that are now being recommended in the Reply Evidence then follows in a separate table underneath each set of provisions.

1. Recommended amendments to provide most appropriately for the protection of landscape and visual amenity values of the Zone

- Objective 41.2.1
- Policies 41.2.1.1, 41.2.1.9, 41.2.1.11, 41.2.1.30, 41.2.1.32, 41.2.1.34, and 41.2.1.35 (policy 41.2.1.17 is deleted) and Rule 41.4.3.2 (buildings in Homesites)
- Rule 41.4.3.8 (buildings in the OSG Activity Area)
- Rule 41.4.4.1 (tennis courts and pools in the Tablelands
- Rule 41.4.12 (State Highway mitigation)
- Rules 41.5.1.3 and 41.5.1.10 (Structure Plan Activities)
- Rule 41.5.2.2 and 41.5.2.3 (buildings to be located within Homesites and building platforms and to be of limited scale)
- Rule 41.5.8.1 (fencing rules applying to the RL Area as well as Homesites)
- Rule 41.5.9.1 (density in the R(HD)-F and RL Activity Areas)
- Rules 27.5.10 and 27.7.1 (discretionary subdivision in the Open Space Landscape, Open Space Residential Amenity, and Homesite Activity Areas)
- Rule 41.5.21(standards in relation to farm buildings in the OSL Activity Area)
- Rule 41.6 (buildings in the Lodge Activity Area to be non-notified)
- Rule 41.7 (Structure Plan) and General Rule 41.3.2.7
- Rule 27.6.1 (lot sizes in the RL Activity Area)
- Rule 27.7.4 (additional controls in relation to subdivision of the RL Activity Area)

- Rule 27.7.11.4 (standards in relation to subdivision of the RL Activity Area)
- Rules 27.7.11.5 and 27.7.11.6 (standards in relation to subdivision of the OSG Activity Area)

| Costs | Benefits | Effectiveness & Efficiency |
|-------|---|----------------------------|
| | not adversely affect the landscape while still providing certainty that applications will not be notified. | |
| | Continuing to enable tennis courts and pools without undue cost and process. This will provide a high level of amenity for residents/ visitors and lower consenting costs, while still protecting landscape values. | |
| | • Enabling some residential development of the notified FP-1 and R(HD-G) and R(HD-F) areas in a manner that, taking all tangible and intangible costs and benefits into account, will maximise the efficient use of that land. | |
| | • Will potentially enable a very small amount of development in the FP-2 area (recommended to be OSL in the revised Structure Plan), subject to a rigorous and potentially notified (discretionary) resource consent process. | |
| | • Utilises existing Activity Area classifications/ avoids the establishment of new FP areas and the highly complex conservation lot rules; thus resulting in administrative efficiencies. | |

2. Recommended amendments to provide most appropriately for non-residential (including commercial, retail, education) activity in the Zone

- Objective 41.2.1
- Policies 41.2.1.19, 41.2.1.20, and 41.2.1.31
- Rule 41.4.2 (education and daycare facilities)
- Rules 41.4.7.1 41.4.7.3 (activities, buildings, and the need for a Comprehensive Development Plan in the Village Activity Area)

- Rules 41.4.7.4 Rule 41.4.7.6 (commercial and community activities in the R(HD), commercial, community, and visitor accommodation in the R(HD)-E, and the need for a Comprehensive Development Plan in the R(HD)-E Activity Area)
- Rule 41.5.10 (scale of commercial activity)
- Rule 41.5.13.2 (Height in the Village Activity Area)
- Rule 27.7.1 (subdivision as controlled in Jacks Point if in accordance with the Structure Plan and any approved Comprehensive Development Plan)
- Rule 27.7.4 (subdivision in Jacks Point additional matters of control)
- Rule 41.7 (Structure Plan) and General Rule 41.3.2.7

| Costs | Benefits | Effectiveness & Efficiency |
|--|---|---|
| Costs The controlled status of all buildings in the Village Area will result in some duplication of the private DRB process and therefore impose added costs on those applicants. The very large amount of development enabled in the village areas and the uncertainty regarding the mix that will result, even with the recommended caps, makes it difficult to predict whether servicing constraints may limit the scale or mix of activity in these areas. There is still the possibility that a school or some tertiary education facility may develop somewhere other than in the E Activity Area, through the designation process and that education will not necessarily occur adjacent to the village. The caps on commercial | Benefits Will provide support through Objective 41.2.1 to impose conditions of a consent in relation to the scale, type, location, and mix of uses approved and/ or the servicing/ physical works required to facilitate the development. Will provide more assurance that the layout and overall development of the (V(JP) and V(HB)) and E Activity Areas will result in a high quality urban design outcome. Will avoid the potential creation of a 3rd centre of employment land and retail/ commercial activity within the JPZ (i.e. the EIC), which, as notified; would be disconnected from the Jacks Point Village; located on the edge of the zone; and not necessarily on a primary road. The caps on the amount of retail activity and removal of | Effectiveness & Efficiency The amended provisions will: be most effective at achieving recommended redraft Objective 41.2.1 in relation to creating an integrated community; be most effective at achieving district wide reply Objectives 3.2.1.1, 3.2.1.4, 3.2.1.5, 3.2.3.1, 3.2.4.7, 3.2.6.3, 3.2.6.4, and 4.2.1 in relation to Queenstown and Wanaka Town Centres being the hubs of the District; providing for the benefits of tourism; developing innovative and diverse enterprises; developing desirable urban areas with a high quality open space (including access to the natural environment) and community facilities; delivering quality design resulting in safe and healthy community; and integrated landuse and infrastructure planning; |
| The caps on commercial development within the villages still allow a significant amount of commercial activity in excess of that required by the local Jacks Point resident and visitor population and there are still likely to be adverse retail distributional effects if it were developed up to the caps. | The caps on the amount of retail activity and removal of the EIC will avoid any possibility that the whole of either village could become commercial, which if it were to happen, would be out of scale with the resident community. Will specifically enable technology and innovation-based business in the Village Activity Area in lieu | |

3. Recommended amendments to provide most appropriately for residential activity in the Zone

- Policies 41.2.1.13, 41.2.1.16, 41.2.1.33, 41.2.1.36, and 41.2.1.37
- Rule 41.4.6 (medium density residential development) and the application of this to the new R(HD)-3 Area

- Rule 41.4.7.4 (restricted discretionary commercial and community activities in R(HD) other than R(HD)-E). As amended visitor accommodation becomes full discretionary in this activity area other than in R(HD)-E.
- Rules 41.4.7.5 and 41.4.7.6 (restricted discretionary commercial, community, and visitor accommodation in the R(HD)-E) and a requirement to provide a Comprehensive Development Plan
- Rule 41.5.22 (State Highway Noise)
- Rule 27.7.1 (subdivision as controlled in Jacks Point if in accordance with the Structure Plan and any approved Comprehensive Development Plan)
- Rule 27.7.4 (subdivision in Jacks Point additional matters of control)
- Rule 27.7.11.3 (subdivision under 380m² lot size in Jacks Point)

| Costs | Benefits | Effectiveness & Efficiency |
|--|--|--|
| to provide noise attenuation will increase construction costs for those owners/ developers and therefore affect affordability, | restricting building location, etc. will avoid the need for individual resource consents at the landuse stage. | be most effective at achieving the purpose of the RMA and, in particular, the social and economic wellbeing of the wider Queenstown community, |
| | • Lowering the threshold to 380m ² means that most developments on sites larger than this will be able to be undertaken without the need for consent and without the preceding subdivision having to include detailed covenants relating to landuse design parameters. | and sections 7(b), 7(c), and 7(f), in relation to the efficient use of resources, amenity, and environmental quality; and be efficient in that the provisions will seek to minimise consenting requirements while ensuring effects are able to be considered and to avoid the |
| | • Reducing the reliance on covenants in the context of LDR developments is more transparent as the public can rely simply on the District Plan to understand the constraints on the site. | need to establish duplicate design review processes outside the RMA (where they do not already exist). |
| | In relation to MDR developments, the expanded matters of discretion will enable bulk and location and other design parameters, effects on adjacent sites, and the enforceability of the legal mechanisms proposed to be considered, conditions imposed, or consent declined if appropriate. | |
| | • The restricted discretionary activity status of MDR will provide the Council with greater control and the ability to decline poor layouts, etc. | |
| | Will enable more efficient landuse in R(HD) by reducing the road setback, clarifying the internal setback rule, and enabling higher fences while ensuring the streetscape quality is not dominated by garage doors or solid fencing by requiring garages to be set back and through specific fence design rules. | |

| Costs | Benefits | Effectiveness & Efficiency |
|-------|--|----------------------------|
| | • The amended R(HD) recession plane rules are more effects-based (as they relate to the orientation of the site), will encourage 2 storey development, and enable more efficient landuse while still protecting neighbours' amenity. | |
| | • Greater consistency (and therefore administrative efficiency) with the residential chapters in regard to the recession plane rule and between the R(JP) and R(HD) areas of the Jacks Point Zone in regard to building coverage. | |
| | • Coverage, coupled with the increased height allowance for MDR and relaxed recession plane rules will result in more 2 storey development; a more consistent character across the zone that enables and encourages private/ on site plantings (including trees) even on smaller sites. | |
| | • Requiring a Comprehensive Development Plan in the R(HD)-E area will result in better quality urban layout in recognition that this area will be a medium to high density area with the potential for visitor accommodation and other non-residential activity | |

4. Recommended amendments to provide most appropriately for servicing/ the infrastructural needs of the Zone

- Objective 41.2.1 (reference to servicing has been deleted)
- Rules 41.4.2 (education), 41.4.7.1 (village), and 41.4.7.4 and 41.4.7.5 (non-residential uses in the R(HD) areas) in that control/ discretion over the effects on the State Highway has been made more explicit
- Rule 27.7.4 (matters of control in relation to subdivision in Jacks Point to include control over the effects on the State Highway)

• Rule 27.7.11.3 (matters of discretion in relation to subdivision in R(HD) that breaches the minimum lot size to include control over the effects on the State Highway)

| | Costs | Benefits | Effectiveness & Efficiency |
|---|--|---|---|
| • | The requirement to consider | Will ensure the issue of | The amended provisions will: |
| | all restricted discretionary activity and non-complying development against the objective (which requires regard to be add to servicing) and the specific control over servicing and infrastructure in relation to development within the V and E Activity Areas may add additional cost and uncertainty to consenting. | servicing can be considered. Note: the matter of servicing and infrastructure is not acknowledged in the notified objective and while Policy 41.2.26 seeks to ensure integrated infrastructure, there are no rules to implement this other than in relation to the state highway access. | be most effective at achieving recommended revised Objective 41.2.1 in relation to requiring appropriate regard for servicing; be most effective at achieving district wide reply Objectives 3.2.2.1, 3.2.6.4, 4.2.1, 4.2.3, and 4.2.4 in |
| • | There is a risk that in the absence of good traffic information, deleting the trigger rule for upgrading Woolshed Road (41.5.6.2) could result in Maori Jack Road and the newly approved primary road (RM160562) becoming congested. | Will enable conditions to be imposed to ensure appropriate servicing in the Village and Education Activity Areas, where development is likely to precede subdivision and where it is difficult to accurately determine the demand that development of those areas will put on the system. Will avoid having to apply for a specific consent pursuant to Rule 41.5.6.1 for additional accesses off the new primary road (RM160562). This will avoid duplication with the process of obtaining approval for such accesses from NZTA under the Government Roading Powers Act 1989 (ss 88-98) ,which is required regardless due to the 'limited access' status of this section of highway. Will avoid complications in administering Rule 41.5.6. That rule requires that once 500 dwellings have been constructed within the R(HD) areas, consent is needed if the Woolshed Road intersection has not yet been upgraded. However, with the creation of the new (third) primary | relation to ensuring compact and logical urban development within the urban growth boundary whereby the cost of infrastructure is managed; delivering quality subdivision which results in safe and healthy communities; ensuring integrated landuse and infrastructure planning; and ensuring the efficient provision and operation of infrastructure; be most effective at achieving the purpose of the RMA and, in particular, the social and economic wellbeing of the wider Queenstown community, and sections 7(b) and 7(f), in relation to the efficient use of resources and environmental quality; and be more efficient in that it a) removes the presumption (and resource consent requirements) that a further access will be required at a certain level of development when it is now known that the figure is incorrect; and b) will minimise duplication between the RMA and Government Roading Powers Act 1989 approval processes. |

| Costs | Benefits | Effectiveness & Efficiency |
|-------|---|----------------------------|
| | road such an upgrade may not be necessary or, indeed, desirable/ acceptable at all to NZTA; which would make the consent process unnecessary and inefficient. | |
| | It avoids the inclusion of a now arbitrary and inefficient trigger for upgrading the Woolshed Road intersection due to the recent approval of the new primary road. | |
| | It will retain the Woolshed Road intersection as a future key connection in order to provide a safeguard that it can potentially be developed if necessary. | |

APPENDIX 4

STRUCTURE PLAN FOR INFORMATION PURPOSES ONLY



Proposed Homesites 37-56
 Sealed Road Access (indicative only)
 Gravel Road Access (indicative only)
 Farm Tracks (indicative only)

Gate Location



FOR INFORMATION



Level 1, Steamer Wharf, Lower Beach Street PO Box 1164, Queenstown 9348 Tel +64 3 450 2200 Fax +64 3 441 1451 info@darbypartners.co.nz www.darbypartners.co.nz SCALE: 1:10,000 (A1); 1:20,000 (A3)

NOTES: Disclaimer:

Every precaution has been taken to establish the accuracy of the Information set out here. Prospective purchasers should not confine thems to the properly information set out here and should make their own independent enquifies to satisfy themselves on all respects plot to enter an agreement to buy. Jacks Polint Management Limited, Datry Patrines Limited nor any with acced any reports limit of any errors, inaccuracies or misstatements contained herein, should any details prove to be incomplete or incorrect. REVISION: NO DESCRIPTION - For Information Only

DATE DRAWN REVIEWED APPROVED 23.02.17 HF



JACKS POINT ZONE COUNCIL RIGHT OF REPLY STRUCTURE PLAN - LOCATION MAP





drawing no:



| Lot | Homesite (m ²) | NZGD49: Mount Nicholas | NZTM |
|--------|----------------------------|-------------------------|---------------------------|
| Lot 37 | 2,756 m ² | Y=707650.72,X=325809.57 | Y=5001275.68,X=1263538.53 |
| Lot 38 | 2,688 m ² | Y=707568.60,X=326063.22 | Y=5001208.06,X=1263796.69 |
| Lot 39 | 2,469 m ² | Y=707587.54,X=326287.46 | Y=5001239.75,X=1264019.71 |
| Lot 40 | 2,820 m ² | Y=707592.52,X=326489.58 | Y=5001256.24,X=1264221.41 |
| Lot 41 | 2,394 m ² | Y=707470.35,X=326416.63 | Y=5001129.99,X=1264155.47 |
| Lot 42 | 2,311 m ² | Y=707426.28,X=326242.54 | Y=5001076.04,X=1263984.00 |
| Lot 43 | 2,596 m ² | Y=707314.45,X=326242.17 | Y=5000964.26,X=1263989.99 |
| Lot 44 | 2,698 m ² | Y=707305.86,X=326526.99 | Y=5000971.89,X=1264275.12 |
| _ot 45 | 2,847 m ² | Y=707215.09,X=326554.25 | Y=5000882.73,X=1264307.53 |
| Lot 46 | 2,266 m ² | Y=706936.67,X=326822.00 | Y=5000619.73,X=1264590.96 |
| ot 47. | 2,807 m ² | Y=707135.29,X=326767.21 | Y=5000815.11,X=1264524.90 |
| ot 48. | 2,548 m ² | Y=706972.54,X=326888.86 | Y=5000659.38,X=1264655.73 |
| ot 49 | 2,311 m ² | Y=706981.12,X=326668.05 | Y=5000655.39,X=1264434.58 |
| ot 50. | 2,847 m ² | Y=706998.04,X=326523.84 | Y=5000664.09,X=1264289.50 |
| ot 51 | 2,202 m ² | Y=707369.16,X=326410.67 | Y=5001028.53,X=1264155.27 |
| _ot 52 | 2,833 m ² | Y=706798.90,X=326577.20 | Y=5000468.11,X=1264354.16 |
| _ot 53 | 2,258 m ² | Y=707490.16,X=326687.15 | Y=5001165.19,X=1264424.69 |
| _ot 54 | 2,840 m ² | Y=706769.05,X=326751.63 | Y=5000448.22,X=1264530.18 |
| Lot 55 | 2,610 m ² | Y=706834.62,X=326759.42 | Y=5000514.19,X=1264534.23 |
| _ot 56 | 2,707 m ² | Y=706886.01,X=326774.42 | Y=5000566.40,X=1264546.29 |