

Order Paper for the Meeting of the

WANAKA COMMUNITY BOARD

Thursday, 14 September 2017

commencing at 10.00am

In the Meeting Room, Wanaka Fire Station Ballantyne Road, Wanaka

9.12 ITEMS OF BUSINESS NOT ON THE AGENDA WHICH CANNOT BE DELAYED

A meeting may deal with an item of business that is not on the agenda where the meeting

resolves to deal with the item and the Chairperson provides the following information

during the public part of the meeting:

(a) the reason the item is not on the agenda; and

(b) the reason why the discussion of the item cannot be delayed until a subsequent

meeting.

s. 46A (7), LGOIMA

Items not on the agenda may be brought before the meeting through a report from either the chief executive or the Chairperson.

Please note that nothing in this standing order removes the requirement to meet the provisions of Part 6, LGA 2002 with regard to consultation and decision-making.

9.13 DISCUSSION OF MINOR MATTERS NOT ON THE AGENDA

A meeting may discuss an item that is not on the agenda only if it is a minor matter relating

to the general business of the meeting and the Chairperson explains at the beginning of

the public part of the meeting that the item will be discussed. However the meeting may

not make a resolution, decision or recommendation about the item, except to refer it to a

subsequent meeting for further discussion.

REFERENCE:

Queenstown Lakes District Council Standing Orders adopted on 15 December 2016.



Agenda for a meeting of the Wanaka Community Board to be held in the Meeting Room, Wanaka Fire Station, Ballantyne Road, Wanaka on Thursday 14 September 2017 commencing at 10.00am.

ltem	Page Number	Report/ Item Title
		Karakia/Prayer
		Apologies/Leave of Absence Requests
	4	Declaration of Member of Wanaka Community Board
		Public Forum
		Declarations of Conflict of Interest
		Matters Lying on the Table
		Confirmation of Agenda
	5	Confirmation of Minutes 3 August 2017
1	15	Request to notify new lease to the Coastguard Wanaka Lakes over Eely Point Recreation Reserve
2	82	Wanaka Table & Chair Licence Renewals 2017
3	86	Chair's Report



DECLARATION BY MEMBER OF THE

WANAKA COMMUNITY BOARD

I, **Quentin Clifford Smith**, declare that I will faithfully and impartially, and according to the best of my skill and judgement, execute and perform, in the best interests of the Wanaka Ward of the Queenstown Lakes District, the powers, authorities, and duties vested in or imposed upon me as member of the Wanaka Community Board by virtue of the Local Government Act 2002, the Local Government Official Information and Meetings Act 1987, or any other Act.

Dated at Wanaka this 14th day of September 2017.

Signature

Signed in the Presence of



Wanaka Community Board 3 August 2017

Minutes of a meeting of the Wanaka Community Board held in the Armstrong Room, Lake Wanaka Centre, Wanaka on Thursday 3 August 2017 beginning at 10am

Present:

Ms Rachel Brown (Chair), Councillor Calum MacLeod, Councillor Ross McRobie, Councillor Quentin Smith and Mr Ed Taylor

In attendance:

Mr Mike Theelen (Chief Executive), Mr David Wallace (Manager, Resource Management Engineering), Mr Aaron Burt (Senior Planner, Parks and Reserves), Mr Blake Hoger (Property Advisor, APL Property Ltd), Ms Sarah Mitchell (Property Advisor, APL Property Ltd) and Ms Jane Robertson (Senior Governance Advisor); 2 members of the public and 2 members of the media

Opening

The meeting commenced with a karakia from the Chair.

Congratulations were extended to Quentin Smith for his recent election as Wanaka Ward Councillor. It was noted that although he had officially 'come into office' on 3 August under the provisions of the Local Electoral Act, he could not act until making the statutory declaration at the Council meeting on 17 August. Nonetheless, as he would automatically become an appointed member of the Board as Wanaka Ward Councillor, it was agreed that it was appropriate for Mr Smith to attend and speak at the meeting, but not vote on any item.

Apologies

An apology was received from Ms Ruth Harrison who was on approved leave of absence.

Rachel Brown requested leave of absence from 3 to 12 October 2017.

On the motion of Councillor MacLeod and Mr Taylor the Wanaka Community Board resolved that the request for leave of absence be granted.

Public Forum

There were no speakers in the Public Forum.

Declarations of Conflicts of Interest

Councillor McRobie declared a conflict of interest in respect of the Wanaka Community House (an item within the Chair's Report), as he was chair of the Community Trust of Otago to whom the Community House was likely to apply for funding assistance.

Confirmation of Agenda

The agenda was confirmed without addition or alteration.

Confirmation of Minutes

On the motion of Councillors McRobie and MacLeod the Wanaka Community Board resolved that the minutes of the Wanaka Community Board meeting held on 22 June 2017 be confirmed as a true and correct record.

1 Temporary Road Closure - Wanaka A&P Show 2018

A report from Sarah Mitchell (Property Advisor, APL Property Ltd) assessed an application from Southern Safety Services on behalf of the Wanaka A&P Society to close temporarily McDougall Street from Ardmore Street to Brownston Street from 8 March 2018 to 11 March 2018 in order to hold the annual Wanaka A&P Show. The recommendation was to approve the application, subject to similar conditions that had been applied to the temporary road closure in prior years.

The report was presented by Ms Mitchell and Mr Wallace.

Mr Taylor noted that there was increasing pressure on car parking during the A&P Show and parking was extending into residential areas and even into the cemetery. Ms Mitchell undertook to speak to Southern Safety about these concerns.

On the motion of MacLeod and McRobie it was resolved that the Wanaka Community Board:

- 1. Note the contents of this report;
- 2. Approve the road closure application for the Wanaka A&P Show 2018 subject to the following conditions:
 - a. Approval of the final Traffic Management Plan by QLDC Planning and Development;
 - b. Radio advertising two days prior and on the morning of the event;
 - c. The event organisers arranging suitable disposal methods for recycling and rubbish/refuse;

- d. The event organisers ensure access is available for emergency services and maintenance contractors if required;
- e. The event organisers encourage alternative transport modes to the event such as adequate bike parking and Park and Ride option;
- f. The applicant notifying all affected parties via the submitted affected party notice, of the extent of the temporary road closure; this notification is to be undertaken five working days prior to the closure occurring. A copy of this notice is to be supplied to APL Property Limited.
- 3. Authorise the following schedule of road closures:

Road to be Closed:	McDougall Street from Ardmore Street to Brownston Street
Period of Closure:	0800 on Thursday 8 March 2018 to 0800 on Sunday 11 March 2018

2 Licence to Occupy Road Reserve – Lot 8 (Business Subzone), Three Parks, Wanaka

A report from Blake Hoger (Property Advisor, APL Property Ltd) assessed an application for a Licence to Occupy Road Reserve from Linda Montgomery and Robert Fraser, the owners of Lot 8 (Business Subzone), Three Parks, Wanaka to occupy the road reserve for the purposes of providing bicycle parking and for an encroachment of an architectural eave and wing wall. The report recommended that the licence be granted subject to conditions.

This report and that following were presented by Mr Hoger and Mr Wallace.

Councillor MacLeod asked why the applicants needed to use the road reserve. In reply staff suggested that it was because they wished to retain the building design as developed. It was also noted that the bicycle park would be available for anyone to use. Mr Wallace observed that it would have been more appropriate to deal with this proposal as an encroachment but the Council did not have a formal encroachments policy and a Licence to Occupy ['LTO'] was the best option currently available. He added that the Council did not actively monitor the compliance or expiry dates of LTOs, although most were in perpetuity, albeit at Council's pleasure.

On the motion of McRobie and Taylor it was resolved that the Wanaka Community Board: 1. Note the contents of this report;

- 2. Approve granting a Licence to Occupy to Linda Montgomery and Robert Fraser to occupy the road reserve adjacent to Lot 8 (Business Subzone), Three Parks, Wanaka for the purposes of providing bicycle parking and for an encroachment of an architectural eave and wing wall subject to the following conditions:
 - a. Any works within the road reserve to be undertaken to the specification and approval of Council's Engineers;
 - b. Building and Resource Consent to be obtained prior to works commencing;
 - c. Any damage as a result of the works within the road reserve to be resolved to the satisfaction of Council Engineers at the cost of the applicant;
 - d. The structures must not compromise roading or services maintenance activities;
 - e. Ongoing maintenance of the structures is to be the responsibility of the Licensee along with any damage that may occur to the road reserve as a result of the structures;
 - f. The applicant consents to the Licence being encumbered against their title to ensure the terms and conditions continue in perpetuity for all future owners of the property;
 - g. The use of the bicycle park shall not be limited to occupants of the applicant's building.
 - h. The bicycle park area shall remain at Council's pleasure.

3 Licence to Occupy Road Reserve – Otago Regional Council Ground Water Monitoring Bores, Hawea

A report from Blake Hoger (Property Advisor, APL Property Ltd) assessed an application for a Licence to Occupy Road Reserve from the Otago Regional Council to occupy road reserve for the purpose of installing two ground water monitoring bores at the intersections of Domain Road and Cemetery Road and Gladstone Road and Cemetery Road, Hawea. The report recommended that the licence be granted subject to conditions.

Mr Hoger presented a series of amended recommendations from those presented in this report (new text <u>underlined</u>):

c. Bores <u>which</u> are <u>not</u> to be flush with the surrounding ground so as not to create a safety hazard. are to be located a minimum distance of 3.5m from the edge of the road seal. If 3.5m cannot be achieved, a guard rail or haunching is to be installed around the bore at the satisfaction of Council Engineers.

- d. A hazard marker is to be installed in accordance with the NZTA's sign specifications, specifically a <u>double dot hazard marker (RM7) on a 100mm</u> <u>x 100mm WYHM Delineation and Hazard Marker (RM 17) on a</u> frangible white post <u>(to both traffic directions (proximity to intersection)).</u>
- i. <u>Should the Licensee wish to avoid the use of Glyphosate to maintain the surrounding area they are to register the land on QLDC's "no-spray register" and maintain themselves.</u>

It was noted that the purpose of the original recommendation for the bore to be flush with the ground had been to avoid any traffic hazard. However this had been altered at the Chair's suggestion because if flush, water could get into the aquifer thereby affecting the telemetry, or the aquifer water could be contaminated. Other recommendations had been introduced (distance from the kerb and traffic hazard markings) to address any consequential traffic safety concerns if the Board agreed that the bore should not be flush. Members suggested that there be slits in the post so that it would immediately break if hit, but staff questioned the need for this since moving it back from the road edge served to mitigate the risk.

On the motion of Mr Taylor and Councillor MacLeod was resolved that the Wanaka Community Board: 1. Note the contents of this report;

- 2. Approve granting a Licence to Occupy to Otago Regional Council to occupy road reserve for the purpose of installing ground water monitoring bores at the intersections of Domain Road and Cemetery Road and Gladstone Road and Cemetery Road, Hawea for a period of 50 years subject to the following conditions:
 - a. Works are to be undertaken in accordance with Otago Regional Council's Land Use Consent No. RM14.101.01;
 - b. A comprehensive Site Management Plan is to be prepared and implemented, at the applicant's cost, to ensure a safe environment is maintained around the subject site;
 - c. Bores which are not flush with the ground are to be located a minimum distance of 3.5m from the edge of the road seal. If 3.5m cannot be achieved, a guard rail or haunching is to be installed around the bore at the satisfaction of Council Engineers;
 - d. A hazard marker is to be installed in accordance with the NZTA's sign specifications, specifically a double dot hazard marker (RM7) on a 100mm x 100mm frangible

white post (to both traffic directions (proximity to intersection));

- e. All services, including phone, power and gas within the road reserve and any water, sewer and storm water services must be identified and catered for;
- f. The applicant to be liable for any damages and/or reinstatement of Council's or any other person's property that may arise from the proposed activity. This will need to be evidenced by before and after photographs/ video or similar;
- g. No compromise shall be made to Council Infrastructure or access to same;
- h. The installations remain at Council's pleasure;
- i. Should the Licensee wish to avoid the use of Glyphosate to maintain the surrounding area they are to register the land on QLDC's "nospray register" and maintain themselves.

4 Proposal to Vest Lands as Reserve and to Offset Reserve Land and Reserve Improvements Contributions as per the Development Contributions Policy

A report from Aaron Burt (Senior Planner, Parks and Reserves) advised of two proposed local purpose reserves within the Kirimoko Heights development in Kirimoko Crescent: Lot 200 (172m²) to provide a pedestrian/cycle linkage between two roads and Lot 201 (130m²) to provide a pedestrian/cycle linkage between two roads. The report asked the Board to recommend to Council that vesting of the reserves be approved and that reserve land contributions and reserve improvement contributions be offset, subject to several recommended conditions.

The report was presented by Mr Burt.

Members agreed that the proposed reserves were well positioned and made sense. Mr Burt explained that the reserves had not been approved with the subdivision consent because they had originally been part of the roading network.

On the motion of Councillors MacLeod and McRobie it was resolved that the Wanaka Community Board:

- 1. Recommend to Council the vesting of the two identified proposed reserves be approved:
 - a. Lots 200 and 201, Kirimoko Limited Partnership, 'Kirimoko Heights' development, Kirimoko Crescent.

Subject to the following works being undertaken at the applicant's expense:

- i. Presentation of the reserve in accordance with Council's standards for reserves;
- ii. A potable water supply point to be provided at the boundary of the reserve lot;
- iii. The registration of a fencing covenant under s6 of the Fencing Act 1978 on the reserves to vest in QLDC to protect the Council from liability to contribute towards any work on a fence between a public reserve vested in or administered by the Council and any adjoining land;
- iv. A three year maintenance period by the current landowner commencing from vesting of the reserve;
- v. Vesting of reserves to be undertaken in accordance with the QLDC Vesting of Roads and Reserves Policy.
- 2. Recommend to Council that reserve land contributions are offset in accordance with the Development Contributions Policy current at the time of contributions payment and the Parks and Open Space Strategy 2017, subject to recommendation three above.
- 3. Recommend to Council that reserve improvement contributions are offset against those payable in accordance with the Development Contributions Policy current at the time of contributions payment, subject to:
 - a. Detailed design plans for the reserves to be submitted and the approval of these to be delegated to the Parks and Reserves Planning Manager.
 - b. Final approval of reserve improvement costs to be delegated to the Parks and Reserves Planning Manager and is subject to the applicant demonstrating the actual costs of the improvements.
 - c. If the cost of work to construct the approved plans exceeds the contributions available to be credited, the additional cost shall be at the applicant's expense.

Wanaka Community Board 3 August 2017 Page 8

5 Chair's Report

A report from the Chair updated the Board on the following matters:

- Extension of Lease over Recreation Reserve: Pisa Alpine Charitable Trust
- Use of names: Gladstone/John Creek
- Removal of wilding conifers from Lismore Park
- Hawea unformed legal roads
- Mead Road
- Letters of support from the Board to assist with funding applications for:
 - Wanaka Community House
 - Te Kakano Aoteoroa Trust
 - Friends of Allenby Park
 - Festival of Sport and Recreation
- Wanaka Community Pool
- Projects Summary: Property and Infrastructure

A request was made to pre-circulate the letters of support before sending them. Councillor MacLeod suggested that it should be a standard practice that all letters were pre-circulated.

Councillor McRobie withdrew from the following discussion.

The Chief Executive questioned whether it was appropriate for the Board to recommend that the Council approve a rates rebate for the Wanaka Community House, as there was a rates rebate policy under which applications were considered. He suggested that it would be better simply to indicate support for any future application that the Community House may make. The recommendation was changed accordingly.

Councillor McRobie resumed participation in the meeting.

It was noted that the Te Kakano Aoteoroa Trust had also received a letter of support from the Mayor on behalf of the Council. Councillor MacLeod added that had had also written a similar letter as a Councillor because the Trust had approached him to do so.

Members presented summaries of their meetings with local community groups:

- Mr Taylor noted that the Mt Barker Residents' Association was happy with the Council's planned action for Ballantyne and Mt Barker Roads.
- Makarora residents were pleased that funding was being made available to provide two new public toilets in the village. It was hoped that a further two would eventually also be built and that construction of the confirmed toilets would occur before Christmas 2017. In addition, residents wanted the speed limit through Makarora to be reviewed.
- The Rotary Club of Wanaka wished to contribute funds to the redevelopment of Rotary Park at Glendhu Bay and was working with staff on this project.

- Lake Wanaka Tourism was noticing a major growth in tourist numbers and wanted to be involved in preparing the Council's next 10-Year Plan.
- The Upper Clutha Tracks Trust was undertaking some strategic work and was liaising with Lake Wanaka Tourism, Department of Conservation and Council on this.
- It was noted that there was no duration stated on the disabled parks outside the Wanaka Library and this had been brought to the attention of the Regulatory Manager.
- The RSA had advised of their wish to be included in future consultation about use of the lake front and other Board activities.
- Members observed that the Council's website needed to be updated to reflect the new membership of the full Council and the Wanaka Community Board.

On the motion of Ms Brown and Mr Taylor it was resolved that the Wanaka Community Board

- 1. Note the contents of the report;
- 2. Support the construction of the Wanaka Community House as an essential social services hub for the Upper Clutha Region;
- 3. Support any future application that the Wanaka Community House may make for a rates rebate; and
- 4. Agree to write letters of support on behalf of:
 - Wanaka Community House Charitable Trust
 - Te Kakano Aoteoroa Trust
 - Friends of Allenby Park
 - Upper Clutha Sports Community

Councillor McRobie did not vote on parts 2 and 3 of the resolution.

The meeting concluded at 11.01am.

Confirmed as a true and correct record:

Chairperson

14 September 2017



Wanaka Community Board 14 September 2017

Report for Agenda Item: 1

Department: Property & Infrastructure

Request to notify new lease to the Coastguard Wanaka Lakes over Eely Point Recreation Reserve

Purpose

The purpose of this report is to consider notifying the intention to grant a new lease to Coastguard Wanaka Lakes, over a portion of Eely Point Recreation Reserve.

Recommendation

That the Wanaka Community Board:

- 1. Note the contents of this report;
- 2. **Agree** that the decision on notification be deferred until the Eely Point Reserve Master Plan has been completed.

Prepared by:

Dan Cruickshank Property Advisor – APL Property Reviewed and Authorised by:

Stephen Quin Parks and Reserves Planning Manager

25/08/2017

1/08/2017

Background

- 1 Coastguard Wanaka Lakes (CWL) have operated in the district since 2011, with informal activity beginning in 2007. They are an important part of the emergency response network on the Wanaka Lakes, with 20 active volunteers in the unit and having been called out to assist 27 people in 2016/17 and 14 people in 2015/16.
- 2 Currently their rescue boat occupies a building on the A&P Showgrounds, on an informal basis. In peak traffic conditions, this can result in a considerable delay between collecting the boat, and launching it at the Wanaka Marina ramp.
- 3 CWL have identified a preferred location for a new base building at Eely Point Recreation Reserve, land legally described as Sections 29 & 1543R Block XIV Lower Wanaka Survey District. They request that Council consider granting a

ground lease over part of the reserve, so that they can self-fund and seek grants to construct a building upon it.

- 4 Council has one existing ground lease on the reserve to the Scout Association of NZ, which runs through until the 30 June 2027.
- 5 Council is also currently in the process of designing a boat ramp and jetty at Eely Point, in the location of the existing beach launching area.

Comment

- 6 CWL provide an invaluable public service, for those that find themselves in trouble on the lakes.
- 7 They have undertaken an exhaustive review of potential locations for their base, which has included consultation with Council's Parks and Reserves Department, Regulatory, and APL. Other locations considered include, the Wanaka Marina/Yacht Club, A&P Showgrounds, and land on Ballantyne Road adjacent to Council's car impound yard.
- 8 The location requested at Eely Point would allow a building to be constructed next to the existing Scouts site, with quick access for boat retrieval and launching into Lake Wanaka during emergencies.
- 9 The Wanaka Lakefront Reserves Management Plan 2014 covers the reserves in this area and contemplates and describes that "the reserve is a popular swimming and picnicking spot and offers an alternative to Wanaka Marina as a boat launching site, supported by a large parking area. However, this high level of activity generates congestion during the peak summer months".
- 10 The Reserve Management Plan has objectives which include to "manage the impact on the natural amenity values of the lakeside reserves by minimising buildings and positioning them appropriately". It specifically provides a policy that "ensures that the character of the reserves is not compromised by structures associated with leases and licences and that the reserve values are maintained or enhanced". Consideration of these objectives and policies are required before any new building could be approved.
- 11 As the activity is not contemplated by the Management Plan, it will require public notification under section 54(1)(d) of the Reserves Act 1977.
- 12 CWL volunteers would access the building, on existing formed access roads and trails, and launch at the main unformed boat ramp area on the reserve. This would at times require navigating picnickers, walkers and cyclists using the reserve requiring some management and planning on the part of the Council and CWL.
- 13 If a lease is granted, CWL would also require approval for in ground infrastructure easements to service the building. The easements are not considered in this report, as they are unlikely to have any long-term impact on the reserve or users, and are secondary to the request for a lease. Once the lease is progressed, a structure plan showing the proposed easements will need to be provided before

consideration by Council under sections 48(1)(d) & (e) and 119 of the Reserves Act 1977.

- 14 Council officers have sought prior advice form the Wanaka Community Board on this request, which has outlined a need for a comprehensive reserve master plan at Eely Point, before any new leases should be considered. We understand this work is now underway, with the intention of it being completed by the end of 2017. Once the master plan is complete, the CWL application can be considered against it and brought back to the Community Board for consideration.
- 15 The Harbourmaster service is contracted by the Queenstown Lakes District Council to Southern Monitoring Services Ltd. Council contract managers have advised that they would support a Harbourmasters office being sub-let within the proposed building, in order to locate personnel and equipment in close vicinity of the lake and Town Centre.

Options

16 Option 1 To note the request by Coastguard Wanaka Lakes, but consider it once the Eely Point Master Plan is complete.

Advantages:

- 17 Will enable the reserve to be developed in a controlled overarching approach.
- 18 Will provide the Council and community the opportunity to consider and be consulted with regarding the whole reserve and not only a part of it in isolation.

Disadvantages:

- 19 The process for CWL to construct a new building on the lake will be delayed, requiring them to stay on the Showgrounds for the time being, or relocate to another building closer to the lake in the interim.
- 20 CWL will not be able to support recreational users of the reserve and lake, as quickly as they could, if the matter was progressed at this time.
- 21 Would not provide a lakefront location for the Harbourmaster to occupy until the matter is resolved.
- 22 Option 2 To approve the notification of the intention to grant a lease to Coastguard Wanaka Lakes over approximately 900m2 of Eely Point Recreation Reserve, Sections 29 & 1543R Block XIV Lower Wanaka Survey District.

Advantages:

23 The process for CWL to construct a new building on the lake would not be delayed, meaning they could relocate from their existing Showgrounds building, and relocate closer to the lake.

- 24 CWL would be able to support recreational users of the reserve and lake, more quickly if the lease was progressed and the building constructed.
- 25 Would provide a lakefront location for the Harbourmaster to occupy.

Disadvantages:

- 26 Would not enable the reserve to be developed in a controlled overarching approach.
- 27 Would not provide the Council and community the opportunity to consider and be consulted with regarding the whole reserve and not only a part of it in isolation.
- 28 <u>Option 3</u> To decline the request to notify the intention to grant a lease to Coastguard Wanaka Lakes over approximately 900m2 of Eely Point Recreation Reserve, Sections 29 & 1543R Block XIV Lower Wanaka Survey District.

Advantages:

- 29 The reserve would remain relatively unobstructed with buildings.
- 30 May enable a more appropriate use of the reserve land in the future.

Disadvantages:

- 31 The process for CWL to construct a new building on the lake will be delayed, requiring them to stay on the Showgrounds for the time being, or relocate to another building closer to the lake.
- 32 CWL will not be able to support recreational users of the reserve and lake, as quickly as they could, if the matter was progressed at this time.
- 33 Would not provide a lakefront location for the Harbourmaster to occupy.
- 34 This report recommends **Option 1** for addressing the matter, as it will provide only a small delay to the lease request process, and will enable the Council and Community to confirm a long-term Master Plan for the reserve.

Significance and Engagement

35 This matter is of medium significance, as determined by reference to the Council's Significance and Engagement Policy because involves use of a reserve that is a strategic Council asset.

Risk

36 This matter related to the operational risk, OR011A Decision Making, as documented in the Council's risk register. The risk is classed as moderate. This matter relates to this risk because it requires the board to make a decision regarding the long-term use of a lake front reserve.

Financial Implications

37 None.

Council Policies, Strategies and Bylaws

38 The following Council policies, strategies and bylaws were considered:

- Significance and Engagement Policy 2014.
- Community Facility Funding Policy update 2012.
- Queenstown Bay Foreshore Reserves Management Plan 2016.
- 39 The recommended option is consistent with the principles set out in the named policy/policies.
- 40 This matter is included in the 10-Year Plan/Annual Plan
 - Within existing Property operating budgets.

Local Government Act 2002 Purpose Provisions

- 41 The recommended option:
 - Will help meet the current and future needs of communities for good-quality local infrastructure, local public services, and performance of regulatory functions in a way that is most cost-effective for households and businesses by delaying a decision to notify the intention to grant a new lease, until such time as the Eely Point Master Plan is complete;
 - Can be implemented through current funding under the 10-Year Plan and Annual Plan;
 - Is consistent with the Council's plans and policies; and
 - Would not alter significantly the intended level of service provision for any significant activity undertaken by or on behalf of the Council, or transfer the ownership or control of a strategic asset to or from the Council.


Consultation: Community Views and Preferences

- 42 The persons who are affected by or interested in this matter are the residents and visitors to Wanaka and in particular Eely Point Recreation Reserve.
- 43 The Council wishes to undertake a Master Plan for the Eely Point Recreation Reserve, which will be publicly consulted on, prior to agreeing to notify this lease request.

Attachments

- A Aerial plan of lease location
- **B** Application documents

Attachment A: Aerial Plan of Lease Location





Dan Cruickshank APL Property (By email)

10th July 2017

Dear Dan,

APPLICATION FOR LEASE

Coastguard Wanaka Lakes (CWL), a volunteer Marine Search and Rescue Unit, is seeking to Lease from Queenstown Lakes District Council (QLDC), a parcel of land at Eely Point, adjacent to the Scout Den, for the purpose of building a Marine Rescue Centre. The Marine Rescue Centre will be the home for CWL and provide storage and access to utilities to the QLDC Harbourmaster from which the Deputy Harbourmaster, Wanaka, can operate. CWL is also seeking an Easement for the purpose of connecting services to the Marine Rescue Centre.

CWL acknowledges the advice it has received from APL, QLDC Parks and Recreation and members of the Wanaka Community Board. CWL is also highly appreciative of the support it has received during early consultation during an extensive search process to reach the selection of this site.

CWL acknowledges that the proposed site is in an area of Outstanding Natural Landscape and an area governed by the Wanaka Lakefront Reserves Management Plan 2014. CWL contends that the proposed building and the associated landscaping to minimise any visual impact of the building is allowable under the Plan. The Proposed site offers CWL the quickest response time to an emergency on Lake Wanaka (96% of SAR) and easy road access to Lake Hawea (4%). The proposed building has been designed to meet existing needs and the foreseen needs of CWL over the foreseeable future and allows for the Harbourmaster to have a permanent base in Wanaka.

This letter is accompanied by:

Application for Lease and Easement CWL Wanaka Marine Rescue Centre Report RC Plans from TAB Landscape Report Services Report Southern Safety Services Ltd Traffic Management Plan

Coastguard Wanaka Lakes thanks you for your consideration

Yours sincerely

I walnisley

Jonathan Walmisley President, Coastguard Wanaka Lakes



Patron: HRH Prince of Wales





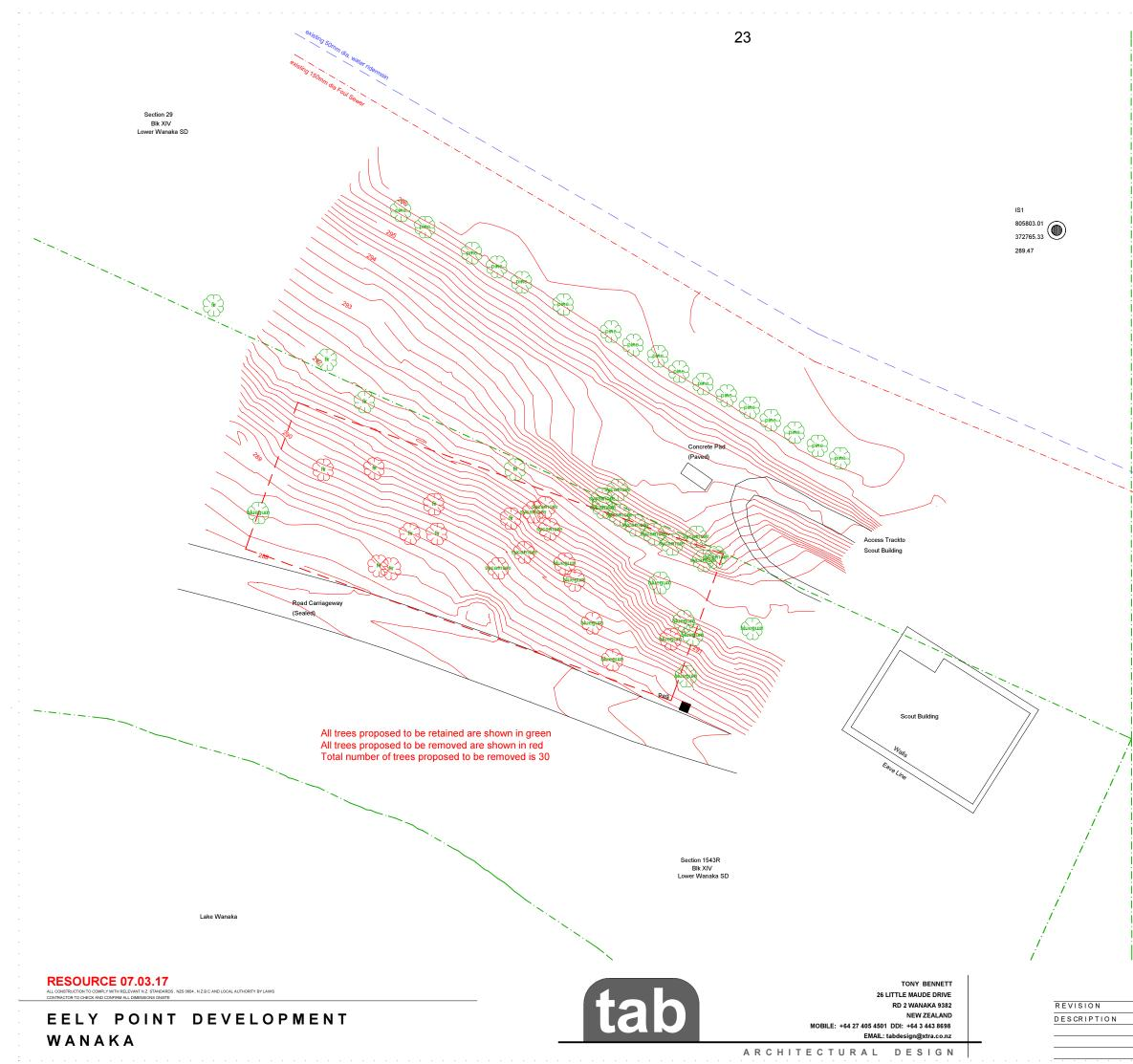
Coastguard Wanaka Lakes 25 Kelliher Drive, Wanaka 9305 Tel 027 443 1014 www.coastguardsouth.org.nz

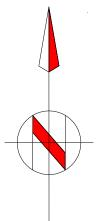
21



The map is an approximate representation only and must not be used to determine the location or size of items shown, or to identify legal boundaries. To the extent permitted by law, the Queen sown Lakes District Council, their employees, agents and contractors will not be lable for any costs, damages or loss suffered as a result of the data or plan, and no warranty of any kind isg uen as to the accuracy or completeness of the information represented by the GIS data. While reasonable use is permitted and encouraged, all data is copyright reserved by Queenstown Lakes District Council. Cadastral information derived from Land information. New Zealand. CROWN COPYRIGHT RESERVED

Cueenstown Lakes District Council		0	10	20	30	40	N
Webmaps your view of your information	05 July 2017	-				Metres	





LEGAL DESCRIPTION

SECS 29 67 1543R BLK XIV LOWER WANAKA SD EELY POINT RECREATION RESERVE VALUATION No. - 2905155700 CT REF - 0T7B/497 EELY POINT ROAD WANAKA TOWN 9305

SITE AREA - 111.7349 Ha. PROPOSED LEASE AREA - 860 m2

SITE / SERVICES LEGEND

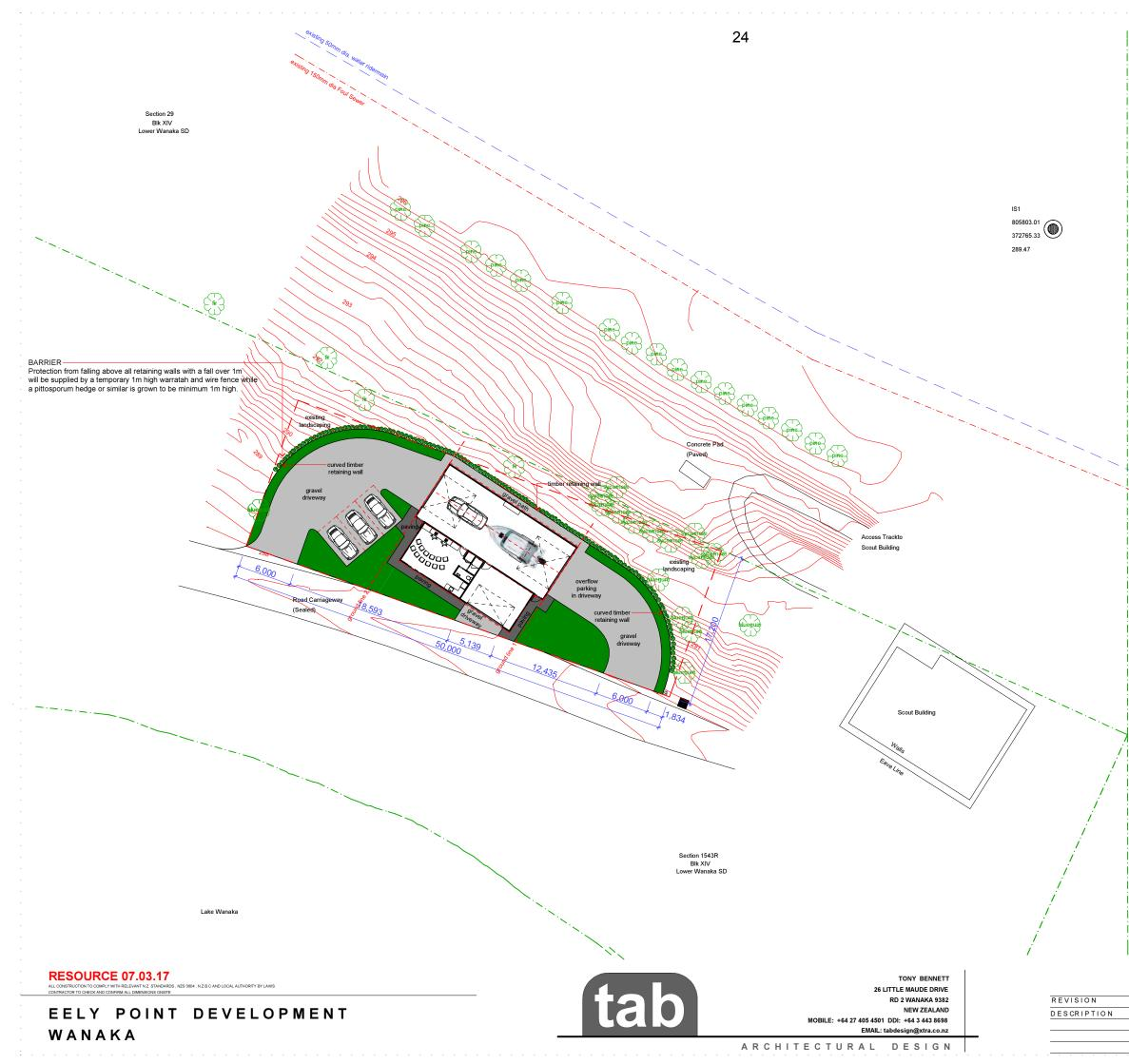
	NEW PVC SEWER 100mm MIN. 1:60 GRADIENT
	NEW PVC SW 100mm MIN. 1:60 GRADIENT
	WATER RETICULATION
[⊖] IP	INSPECTION POINT
+ RP1-103.80	RECESSION PLANE POINT
	PROPERTY BOUNDARY
	LEASE BOUNDARY

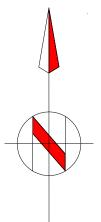
TREE REMOVAL PLAN

No.	DATE

D A T E - JUNE 2016 D E S I G N - TONY BENNETT D R A W N - TONY BENNETT S C A L E S - 1:200 @ A1 1:400 @ A3 J O B N o. - RRD 16.644







LEGAL DESCRIPTION

SECS 29 67 1543R BLK XIV LOWER WANAKA SD EELY POINT RECREATION RESERVE VALUATION No. - 2905155700 CT REF - 0T7B/497 EELY POINT ROAD WANAKA TOWN 9305

SITE AREA - 111.7349 Ha. PROPOSED LEASE AREA - 860 m2

SITE / SERVICES LEGEND

	NEW PVC SEWER 100mm MIN. 1:60 GRADIENT
	NEW PVC SW 100mm MIN. 1:60 GRADIENT
	WATER RETICULATION
^O IP	INSPECTION POINT
+ RP1-103.80	RECESSION PLANE POINT
	PROPERTY BOUNDARY
	LEASE BOUNDARY

SITE AND DRAINAGE PLAN

No.	DATE

D A T E - JUNE 2016 D E S I G N - TONY BENNETT D R A W N - TONY BENNETT S C A L E S - 1:200 @ A1 1:400 @ A3 J O B N o. - RRD 16.644





RESOURCE 07.03.17

EELY POINT DEVELOPMENT WANAKA

, NZS 3604 , N.Z.B.C AND LOCAL AUTHORITY BY LAWS



TONY BENNETT 26 LITTLE MAUDE DRIVE RD 2 WANAKA 9382 NEW ZEALAND MOBILE: +64 27 405 4501 DDI: +64 3 443 8698 EMAIL: tabdesign@xtra.co.nz

REVISION DESCRIPTION

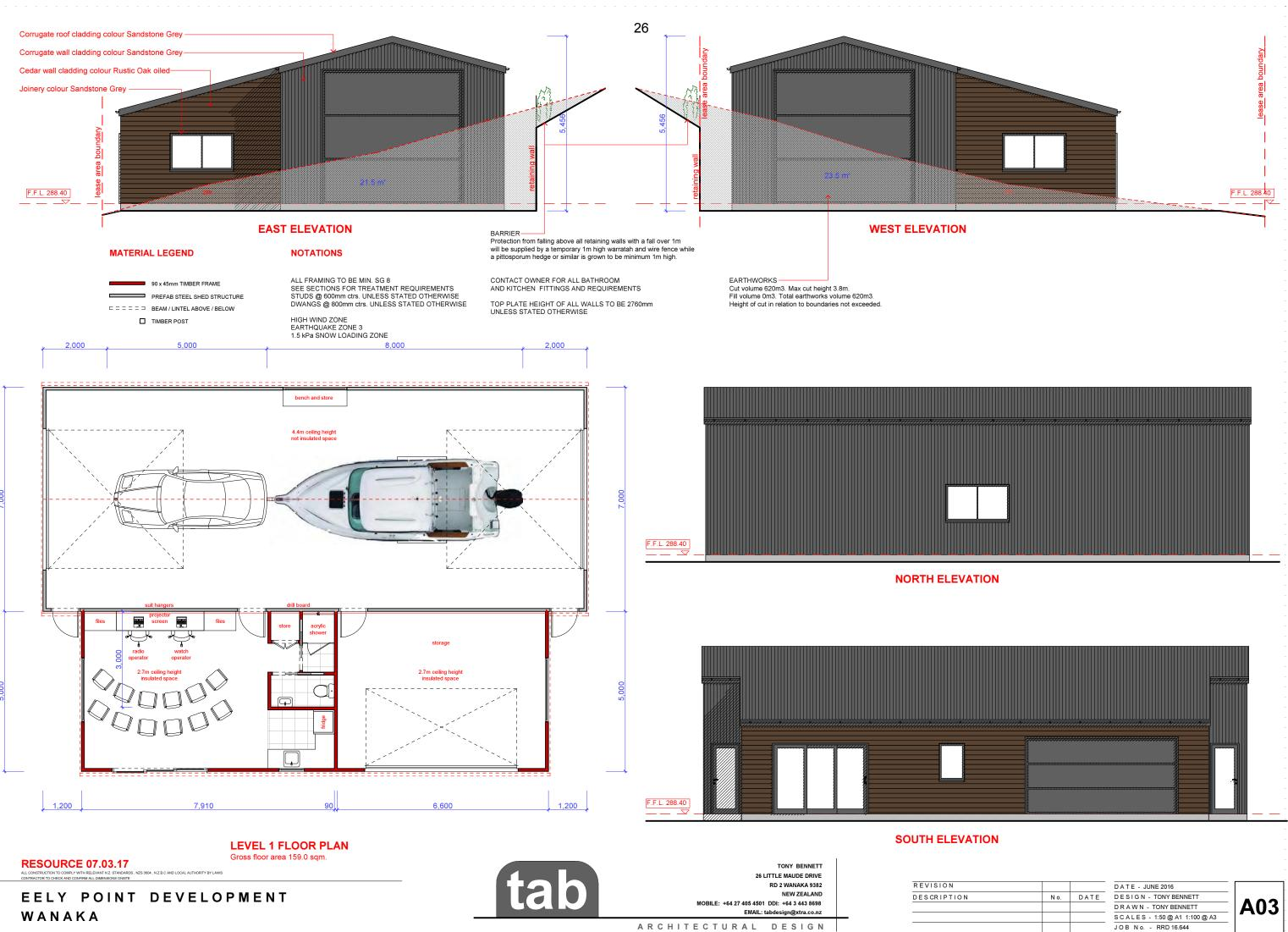
ARCHITECTURAL DESIGN

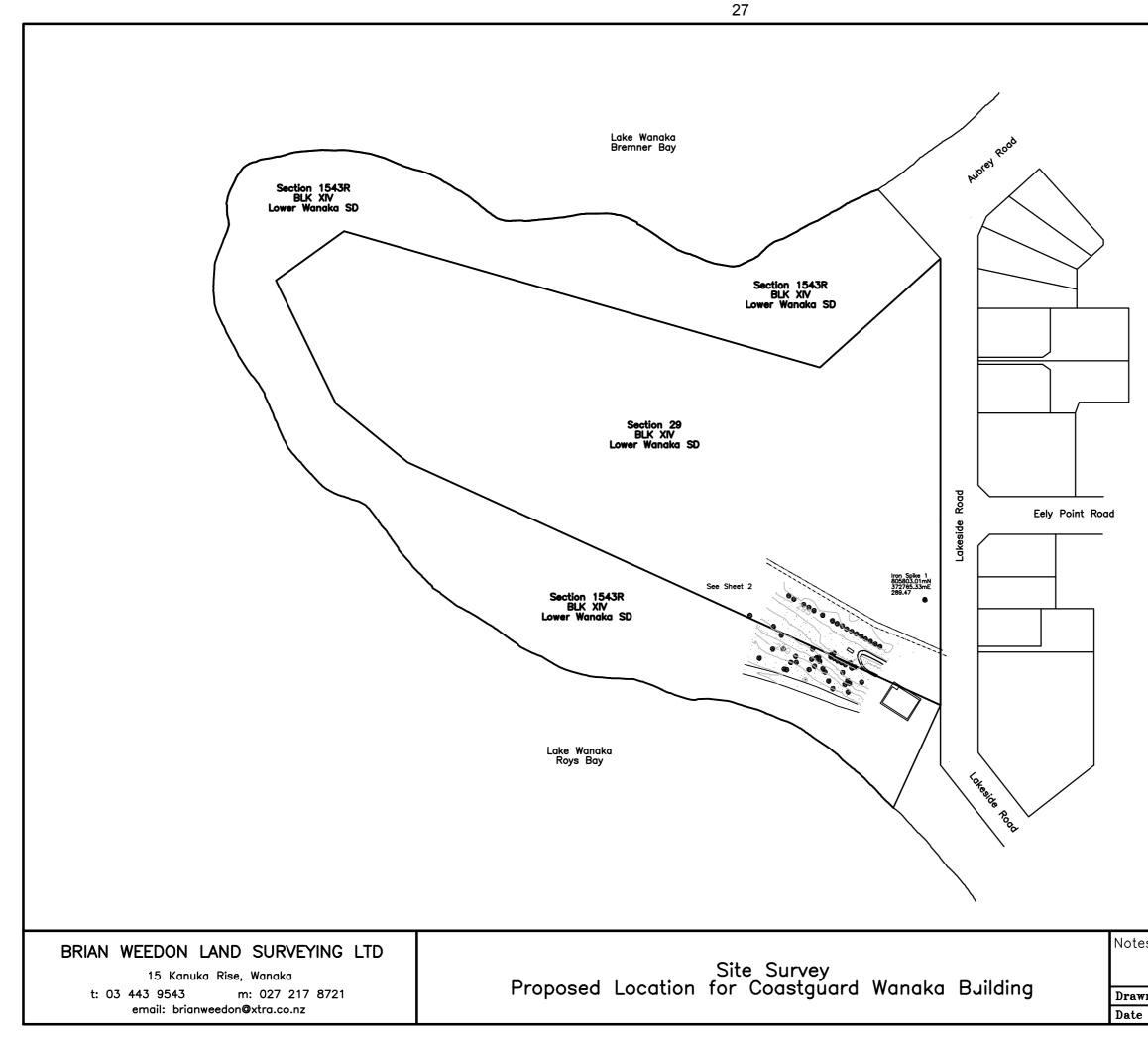
LOCATION PLAN

N o.	DATE

D A T E - JUNE 2016				
DESIGN - TONY BENNETT				
D R A W N - TONY BENNETT				
SCALES - 1:500 @ A1 1:1000 @ A3				
JOB No RRD 16.644				

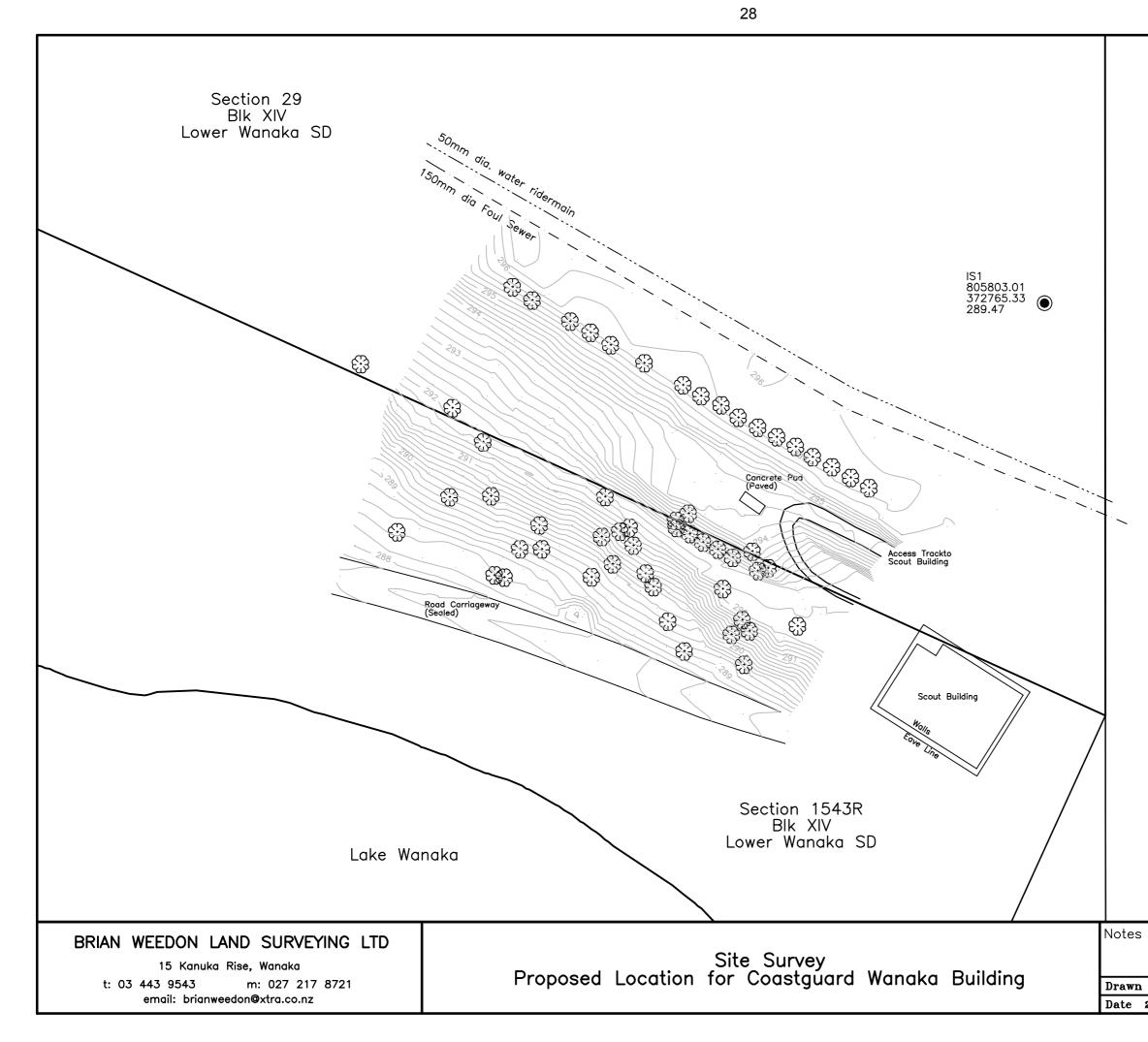


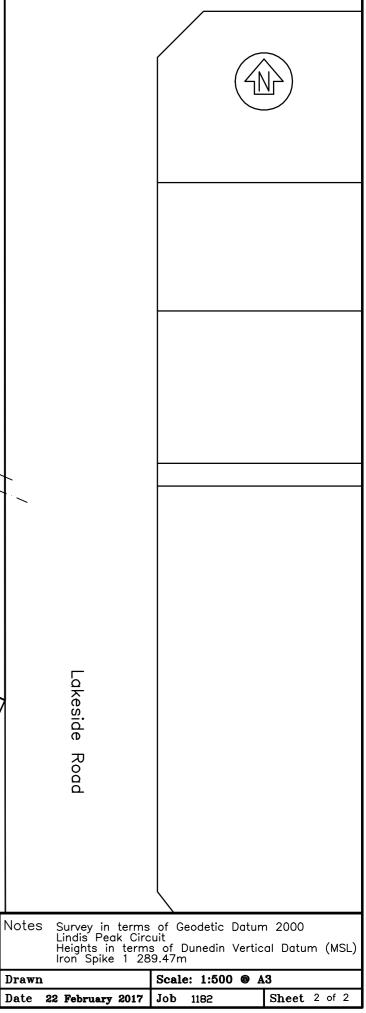






es Survey in terms of Geodetic Datum 2000 Lindis Peak Circuit Heights in terms of Dunedin Vertical Datum (MSL) Iron Spike 1 289.47m				
n Scale: 1:2000 @ A3				
e 22 February 2017	Job 1182	Sheet 1 of 2		





WANAKA COASTGUARD FACILITY - EELY POINT

Landscape Assessment Report July 2017







1. INTRODUCTION

- 1.1. This report provides an assessment of the landscape and visual effects of a proposedWanaka Coastguard facility on the Eely Point Reserve in Wanaka. This report includes a:
 - Description of the site and surrounding landscape;
 - Description of the proposal;
 - Statutory context;
 - Summary of visibility;
 - Landscape assessment;
 - Conclusion;
 - Attachments.

2. DESCRIPTION OF THE SITE AND SURROUNDING LANDSCAPE

2.1. The proposed site for the Wanaka Coastguard facility is near the southern foreshore¹ of Eely Point (Attachment A) on a portion of land owned by the Queenstown Lakes District Council (QLDC). The site is a total of 11.7349ha in area and is legally described as Section 1543R, BLKXIV Lower Wanaka SD. It is part of the Eely Point Recreation Reserve. The underlying zoning is Rural General. The proposed activity will occur in an 860m² rectangular shaped leased parcel of land at the south-eastern end of Eely Point.

The Broader Landscape

- 2.2. Lake Wanaka is a large glacial lake with a complex series of peninsulas and bays, foreshores and islands. The lake is fed by two major river systems, the Makarora River to the north and the Matukituiki River to the west. The outlet of the lake forms the start of the Clutha River flowing from the eastern edge of the lake.
- 2.3. The lake, it's foreshore and the dramatic mountain topography around it on a whole, displays a high natural character. Parts of the lake's foreshore display a more modified character embodied in varied land uses including pastoral farming activities, rural living type development, recreational facilities and the urban areas of Wanaka. The urban activities of the Wanaka township are concentrated at the southern portion of the lake in Roys Bay.
- 2.4. Roys Bay is broadly defined by the features of Beacon Point to the east and Damper Bay to the west. The foreshore and landscape context of Roys Bay displays varying landscape characters. From Beacon Point to the south, the bay's eastern edge is dominated by the

¹ For the purpose of this report the foreshore is considered to the area of land between Lake Wanaka's high and low water marks.

visible residential character embodied in a backdrop of built development. This character extends across the upper eastern parts of Roys Bay to meet the urban areas of the Wanaka CBD, at the south-eastern edge of Roys Bay. This part of the landscape is highly modified in character. To the west of the Wanaka CBD the open recreation spaces such as Pembrooke Park provide a more open character to the lake edge. The more urban character of the bay's edge is reintroduced near it's southwestern corner. This urban character ends distinctly at the bay's western edge where the more residential character gives way to rural living type development. The natural character of Roys Peak overshadows the western part of the bay and provides a strong natural backdrop to Roys Bay and the Wanaka Township.

- 2.5. The foreshore of Roys Bay is comprised of a series of public reserves of varying width and land uses. These reserves are managed according to the Objectives and Policies detailed in the Wanaka Lakefront Reserves Management Plan (WLRMP). The foreshore around Roys Bay is diverse in character and in many places, including the subject site, roads and/or informal parking areas intrude on the foreshore and the lake edge.
- 2.6. The Roys Bay foreshore, in broad terms provides a public natural buffer between the surface of the lake and the more modified rural and urban landscapes beyond. The western foreshore of Roys Bay between Damper Bay and Waterfall Creek has a strong natural character embodied in the dense cover of native vegetation, the complex topography and lack of built structures or parking facilities. The southern foreshore of Roys Bay between Waterfall Creek and the Wanaka Marina is a more modified public place. The Wanaka Watersports Facility (RM150679) was recently approved on Roys Bay's southwestern corner near the outlet of Stoney Creek. The southern foreshore is dominated by mature exotic trees, gravel beaches and parking areas. It's predominant natural character is derived from its associations to the lake. The south-eastern foreshore of Roys Bay is more modified with less vegetative cover and an increased presence of built form. A 'log cabin', jetty and playground exists near the confluence of Bullock Creek. The Wanaka Marina and its associated structures and jetties extend out from the south-eastern corner of Roys Bay. This modified foreshore character gives way to a strong natural character embodied in dense thickets of kanuka scrubland which exist on an esplanade between the Wanaka Marina and Eely Point. This natural foreshore character is continued across the eastern edge of Roys Bay to meet Beacon Point.

31

3

32

The Site

- 2.7. Eely Point is a peninsula feature of Lake Wanaka which is approximate 230m wide and extends approximately 500m to the west (Attachment B). It provides a dense natural buffer between Roys Bay and the Medium Density Residential (MDR) areas of north Wanaka. A schist gravel foreshore connects the body of Eely Point to Lake Wanaka. Eely Point's northern foreshore is adjacent to the shallow Bremner Bay. The southern foreshore of Eely Point is protected from the prevailing northerly winds and is a popular swimming area. It also provides a boat launching ramp as an alternative to the Wanaka Marina. The southern foreshore and associated areas contain public recreation facilities, a toilet, shelters, benches and picnic platforms.
- 2.8. The foreshore edge of Eely Point is clad in dense stands of mature exotic trees including poplars, willows, gums and pines. A sealed and gravel road is set within these mixed exotic trees contouring around the Eely Point foreshore. This road also forms a portion of the Lakeside Track, which runs near the Roys Bay foreshore and connects pedestrians and cyclist to the wider Wanaka trail network. The Eely Point Access Road provides vehicle access to the reserve across the central, elevated peninsula spine. The forested slopes to the north of this spine are closely associated with Bremner Bay while the forested slopes to the south are closely associated with Roys Bay.
- 2.9. At the south-eastern end of Eely Point the sealed road ends in a cul-de-sac. The Lakeside Track joins the southern edge of this cul-de-sac and a community building leased to the Scout Association of New Zealand (The Scout's Den) adjoins the north edge of the cul-de-sac. The Scouts Den is a two-storey structure, clad in a mix of plaster and dark stained timber with a profiled steel roof.
- 2.10. The subject site is an 860m² rectangular section of land approximately 16m west of the Scouts Den (Attachment C). The site meets the edge of the sealed road and slopes to the north towards the Eely Point Access Road. It is part of a densely-forested area. A belt of mature conifers runs between site and the Eely Point Access Road. The land between these conifers and the site is irregular in landform showing signs of human modification. There are scattered trees throughout. The site itself slopes from north to south to meet the sealed road at grade. The interior of the site contains several mature firs, sycamore and gum trees. The ground is mostly covered in leaf litter. The site contains no significant indigenous vegetation.

4

2.11. To the west of the subject site the forested character continues to meet the picnic areas, boat ramp and the head of Eely Point. A public toilet is approximately 40m west of the subject site and a picnic shelter exists approximately 100m to the west of the subject site.

3. DESCRIPTION OF THE PROPOSAL

- 3.1. A full description of the proposal is contained within the body of the application. In summary, the Wanaka Coastguard seeks to establish a boatshed and operation facility at Eely Point near the Scouts Den. The maximum height of the proposed structure will be 5.45m and it will occupy a land area of 159m². The structure will house a boatshed, a storage room and an operations room. It will be clad in a mix of cedar and Colorsteel and the roof will be of a Colorsteel material. The cedar will be a rustic oak colour and the roof and Colorsteel cladding will be in a Sandstone grey colour (LRV 24%). All joinery will be coloured Sandstone Grey to match the roof. There will be two garage doors on the east and west elevation to allow a truck and boat trailer to drive in and out of the boat shed. An additional garage door will be located on the south elevation to access the storage room. All garage doors will be coloured Sandstone Grey to match the roof the south elevation to access the storage room. All garage doors will be coloured Sandstone Grey to match the roof the south elevation to access the storage room. All garage doors will be coloured Sandstone Grey to match the roof the roof and joinery.
- **3.2.** Earthworks will be required to set the building into the landform A maximum cut of approximate 3.8m in height will be require on the northern end of the site. This cut will be retained with a timber wall. The timber will be stained a dark natural colour or left to grey. A post and wire fence will be located at the top of the retaining wall to protect from falling. A total of 620m³ of cut material will be transported off the site.
- **3.3.** 18 mature exotic gum, sycamore and fir trees will be removed from the site to accommodate the proposed facility. The edge of the driveway and retaining wall will be adjacent to several mature exotic trees which are to be retained. This includes:
 - two large gum trees near the existing carriageway and by the site's proposed entry and exit,
 - three large gum trees at the easterner edge of the retaining structure and
 - three firs and a group of sycamores to the north of the retaining structure.

The applicant has consulted with local arborist Tree Tamers who advised that these trees can survive the development provided they are properly protected and cared for during construction.

3.4. A landscape plan is proposed (**Attachment D**). This plan presents areas of native plantings which will set the building into the natural character of the site, screen the structure and

34

parking areas and visually break the form of the building while providing public amenity. The road frontage will be planted in dense native shrubs and trees including hebes, kowhai, halls totara and beech. These trees will act as high stature vegetation between the carriageway and the proposed building. A public bench will be placed within the planted areas adjacent to the carriageway. Parking will be located away from the carriageway near the building and set within proposed trees and shrubs. The face of the retaining wall will be planted in groups of the columnar ribbonwood and erect lancewood trees with a ground cover of red tussock. These trees will soften the mass of the retaining wall. Above the retaining wall a post and wire fence will be required. Planted at the base of this fence and at the top edge of the retaining wall will be a broadleaf hedge. The hedge will provide a dense vegetative screen.

3.5. The site will be accessed via a 6m wide gravel driveway which will enter and exit the site near its eastern and western ends.

4. STATUTORY CONTEXT

4.1. The site is part of the Eely Point Reserve, Designation 88 and is therefore subject to the Reserves Act 1977. It is also within the Rural General Zone and is subject to landscape classification. Eely Point is identified as Zone 7 in the WLRMP 2014. It is worth noting that the site was also the subject of the Eely Point Reserve Development Plan 2000.

Landscape Classification

- **4.2.** While Eely Point is directly adjacent to Wanaka's MDR areas, it is part of the Lake Wanaka foreshore and its associated network of open spaces. The Roys Bay foreshore where it exists between the more urban areas of Wanaka, is generally a narrow strip of the Rural General zone. Eely Point however is a peninsula feature and is a larger area of land which is part of the Rural General zone.
- **4.3.** The landscape category boundary on Eely Point is not clearly defined on Appendix 8B, Map 1 of the QLDC Operative District Plan (ODP) Planning Maps. Map 20 of the Proposed District Plan (PDP) shows that Eely Point is both part of the Outstanding Natural Landscape (ONL) and the Rural Landscape Classification. It is understood that this separation of landscape classification is the product of an assessment of Wanaka's ONLs undertaken by Dr Marion Read in April 2014. Dr Read did not undertake a detailed assessment of the Eely Point area but considered that the extent of the Roys Bay lake and foreshore is ONL generally back to a road which makes a logical boundary.

6

- 4.4. The foreshore around Roys Bay is diverse in character and in many places, roads and/or informal parking areas intrude on the gravel and treed foreshore area. While I accept Dr Read's broad brush method of identifying the ONL boundary, Eely Point is a complex feature with various values and requires a higher degree of landscape classification assessment.
- 4.5. When viewed from the adjacent urban context, Eely Point has a high natural character embodied in its mature trees and open spaces. However, the presence of human modification and built elements which are part and parcel to Eely Point's associations with Wanaka's urban environment diminishes the natural character of the peninsula feature especially as viewed from the foreshore or surface of the lake. From these views the land uses and associated modifications on and near the southern foreshore such as signage, boat ramp, picnic benches, toilet etc. has slightly degraded the natural character.
- **4.6.** The Eely Point landform itself is memorable in that, from edge to edge, the Lake Wanaka landscape can be experienced from a large portion of foreshore as it wraps around the peninsula feature. The distinct rise which forms the spine of Eely Point is generally cut off from views of the lake by the mature trees which flank the slopes leading down from this spine to the Lake Wanaka foreshore. The Eely Point Access Road exists atop this spine. It's open, grassed, park-like character is more closely associated with the MDR areas of Wanaka than with the Lake Wanaka foreshore.
- **4.7.** There is merit in the consideration that all Eely Point is part of the Lake Wanaka ONL as the peninsula feature is a distinct, memorable, legible landform with a moderate to high degree of naturalness and significant amenity values. However, the upper spine of Eely Point is more closely associated with the urban areas of Wanaka and is less dramatic and memorable than the foreshore and its edges. I consider the subject site is within a landscape character unit which is separate from the foreshore by a road and separated from the Eely Point spine by landform and vegetation. The subject site is either adjacent to or part of an ONL and the exact location of the ONL boundary would require a detailed analysis under the amended Pigeon Bay Criteria. For this report, as the subject site is adjacent to the Lake Wanaka foreshore, I will apply the strictest landscape assessment criteria to the proposal and apply the ONL assessment matters.

5. SUMMARY OF VISIBILITY

5.1. The proposed building will be set within a dense vegetated pattern of mature trees which exists on the edges of Eely Point between the Lake Wanaka foreshore and the spine that

35

7

holds the Eely Point Access Road. It will also be adjacent to the existing Scouts Den building to the east.

36

- 5.2. The Coastguard building has the potential to be visible from the following locations (Attachment E):
 - Lakeside Road between Windsor Street and Eely Point Road and the private properties adjoining that portion of Lakeside Road (Attachments F & G, Images 1-3).
 - The Eely Point Access Road immediately north of the site.
 - The Elly Point southern foreshore and the Lakeside Track between the boat launch and Scouts Den (Attachments H & I, Images 4-6).
 - The surface of Roys Bay, Lake Wanaka from the Eely Point foreshore and diminishing in extent for over 2km between Ruby Island and Wanaka township foreshore (Attachments J & K, Images 7-10).
- **5.3.** The level of potential visibility and effects of visibility will be discussed in the following portion of this report.

6. LANDSCAPE ASSESSMENT

ONL Assessment Matters, ODP Part 5.4.2.2

Potential for the Landscape to Absorb Development

- 6.1. The proposed development will be clad in dark, natural material and the landscape around it will be composed of appropriate indigenous trees. The roof and steel facades of the proposed building will be coloured in Sandstone grey. The entire north faces of the building will be set behind a retaining wall which will be constructed of a dark stained timber material. A broadleaf hedge will exist at the top of this wall.
- 6.2. I consider that the line of the roof has the greatest potential to highlight the presence of a building. However, this roof will be approximately recessed into the natural colours of the land and will be well screened by the surrounding vegetation. The orientation of the building is skewed a bit so that the building presents less façade to the street and is better aligned with the landscape's existing contours than if it were orientated parallel to the road. This will present less form to both the Scouts Den access road immediately south of the site and the Eely Point Access Road to the north.
- **6.3.** A summary of whether and to what extent the proposed development will be visible from public places is provided in table format below.

Table 1: Summary of visual effects.

Viewpoint	Level of Visibly	Description
On Lakeside Road between Windsor Street and Eely Point Road and the private properties adjoining that portion of Lakeside Road (Attachments F & G, Images 1-3).	Negligible to Very Low	While the existing Scouts Den is highly visible from the public places associated with Lakeside Road, the proposed Coastguard facility will be set deeper into the context of existing trees and topography which will provide a very high degree of screening. The recessive colours of the building, the screening hedge of broadleaf and its context within the exotic forest and existing topography will render it reasonably difficult to see from Lakeside Road.
The Eely Point Access Road immediately north of the site.	Very Low	This access road is approximately 25m from the southern edge of the proposed building. The existing trees and landform provide a high level of screening while the proposed broadleaf hedge along the post and wire fence will provide a high level of screening.
The Elly Point southern foreshore and the Lakeside Track between the boat launch and Scouts Den (Attachments H & I, Images 4-6).	Very High to Moderate	Users of the Lakeside Track as it enters Eely Point from the south will be confronted by both the Scouts Den and the Coastguard facility. The proposed building will be visible for a portion of the sealed Lakeside Track from the Scouts Den to the picnic shelter. From the picnic shelter to the west and eventually north the building will become more recessed into the landscape and screened by trees and topography. From the southern foreshore immediately south of the site, the Coastguard building will be well screened by existing and proposed vegetation but it's line and form will be moderately visible for a short portion of the foreshore immediately south of the site. This level of visibility diminishes significantly with distance.
The surface of Roys Bay, Lake Wanaka from the Eely Point foreshore and boat launch; views diminishing for over 2km between Ruby Island and Wanaka township foreshore	Negligible to Moderate	The Eely Point foreshore is vegetated in a mix of mature exotic trees which will screen the proposed building from lake views. Similarly, the shaded and forested character of the site will provide a dark, natural context for a recessively clad and coloured building to be visually absorbed. The proposed building may be moderately visible from the surface of the lake

(Attachments J & K,	immediately south of the site. However, the
Images 7-10).	visibility of the building will diminish
	significantly and immediately with
	increased distance and angle of view. At
	approximately 150 from the Eely Point
	foreshore immediately south of the site, the
	proposed building will be reasonably
	difficult to see.

- **6.4.** The only location where the proposal may be visually prominent is from the Lakeside Track between the Scouts Den and picnic area. This area is already effected by built development and the proposal will not change the existing character of that part of Eely Point.
- **6.5.** While 18 large mature trees will be removed to accommodate the development, the natural character that these trees embody will be succeeded by plantings of indigenous vegetation which will hold and screen the building. The natural character of the landscape which is observed from outside the immediate area of the site will continue to be dominated by the existing trees which provide a screen and context for the proposed development.

Effects on Openness of Landscape

6.6. The Coastguard facility will be set within a confined landscape bound by mature existing vegetation and topography. These existing natural elements contain the potential for adverse effects of built development to spill into parts of the landscape which are more sensitive to change. The building will not adversely effect the broadly visible expanse of open landscape as it will be recessively clad, coloured and well screened by vegetation and topography. It's adjacency to the existing Scouts Den provides a context of built development; so too does the toilet and picnic facilities which exists just west of the site. It is considered that the proposal will not contribute to the existing effects of built development such that the open character of the site and surrounding landscape will be diminished.

Cumulative Effects on Landscape Values

6.7. Eely Point's southern edge hosts several smaller scale structures such as the picnic shelter, toilet building and the smaller scaled picnic platforms and benches. These smaller structures and elements have had a moderate effect on the naturalness of the landscape. The existing Scouts Den at the end of the Eely Point peninsula has changed the natural character of that more localised area and to a lesser extent, the natural character of the southern edge of Eely Point as viewed from nearby locations. The Scouts Den provides an existing context for built development.

- **6.8.** The Scouts Den is not recessively clad and coloured and while of a traditional rural form, is moderately utilitarian in appearance. It's light grey coloured roof and lower floor concrete façade is not recessive and visually highlights the presence of the building. The Coastguard buildings will be in proximity to this building, will be recessively clad and coloured and set within a denser planted natural area. The Coastguard facility will be consistent with the natural character of the site and appear subservient to its natural values. It will be set within existing vegetation and will be reasonably difficult to see from most public places such that it will not exacerbate the existing effects of the Scouts Den or other structures on Eely Point's southern edge.
- 6.9. It is considered that the proposed Coastguard facility will have a very low adverse effect on the natural landscape as experienced within the immediate vicinity of the site; being the nearby foreshore, the Lakeside Track between the Scouts Den and the Eely Point boat ramp. It will not appear out of place within the existing context of modified elements and built form. The colours materials and landscape of the Coastguard facility will set it into the place. The proposal will not increase the existing effects of built development.
- **6.10.** The Coastguard facility will not lead to unacceptably large adverse cumulative effects on the landscape.

Positive Effects

- 6.11. The site's natural character is embodied in its associations to the Wanaka foreshore and the mature exotic trees of Eely Point. While 18 of the trees on site will be removed, they will be replaced with dense and diverse plantings of native vegetation. Of the trees to be removed, 8 are Douglas fir, 5 are sycamore and 5 are blue gums. These trees are exotic with the potential to spread and naturalise. Being located within the interior of the forest, the removal of these trees will not degrade the integrity of the forest edge or the treed foreshore.
- **6.12.** It is considered that the proposal will present a moderate positive effect by removing exotic trees with the potential to spread and naturalise and increasing the density and seed sources of indigenous vegetation. This will be a moderate positive ecological effect and wil, I to a very low degree, positively affect the natural character of the landscape by removing invasive species and planting appropriate indigenous species.

Assessment Matters General, ODP Part 5.4.2.3

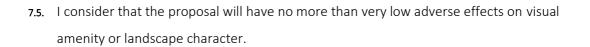
6.13. While the proposal does seek to remove 18 trees from the interior portion of the site, this will have a positive effect on the indigenous ecosystems as it will remove exotic plant species with the potential to spread and naturalise. Once these trees are removed, the building is erected and accessway is formed, the balance of the land will be planted in appropriate indigenous plants species. Many of these plant species have been selected as they are endemic to the area and can provide habitat for native fauna while providing visual screening and a vegetative context to absorb the development.

7. CONCLUSION

- 7.1. The Wanaka Coastguard seeks to establish a boatshed and operation facility at Eely Point near the Scouts Den. The building will be 5.45m high and clad in recessive materials and colours. Earthworks will be required to set the building into the landform and a retaining wall will be constructed near the back of the building. The site will be accessed off the sealed Scouts Den access road and a 6m wide gravel driveway will enter and exit the site near its eastern and western extents. 18 mature exotic trees will be removed and dense plantings of indigenous vegetation will occur across the site, setting the building into its natural context.
- 7.2. The subject site is an 860m², rectangular section of land near the south-eastern end of the Eely Point peninsula. The site is part of a densely-forested area between Eely Point's southern foreshore and the central elevated and open, central spine of the peninsula. To the west of the subject site is a picnic area, boat ramp and a public toilet. To the east is the Scouts Den building. Eely Point's southern foreshore holds a strong natural character which forms part of the Lake Wanaka landscape. The subject site is adjacent to this foreshore and is either adjacent to or part of the Lake Wanaka ONL.
- **7.3.** The proposed building will be well screened from public views by existing and proposed vegetation and landform. The visual effects of the proposal will be limited to public places within the immediate area, including a small portion of the Lake Wanaka and its foreshore and a small portion of the Lakeside Track. This area already displays a modified character do to the presence of existing built development.
- 7.4. It is considered that the proposed building will be visually recessive within the landscape, will be well absorbed within the natural character and will have positive landscape effects in terms of vegetation removal and enhancement. The proposal will be set within a pattern of modification, will be sympathetic to the landscape's values and will not lead to significant adverse cumulative effects

40

Ы



Stephen Skelton

Stew Shelton

Registered Landscape Architect June 29, 2017

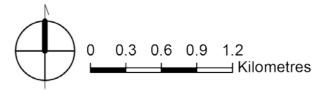


P0 B0X 1634, Queenstown, 9348 + +64 (0)3 409 2878 + +64 (0)21 020 99933 steve@patchlandscape.co.nz + www.patchlandscape.co.nz





Landscape - Reference : PA16120 IS04



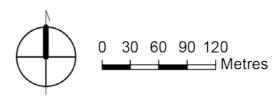
ATTACHMENT A

WANAKA COASTGUARD

Site Context- July 4, 2017







ATTACHMENT B

WANAKA COASTGUARD Eely Point - July 4, 2017







ATTACHMENT C

WANAKA COASTGUARD The Site - July 4, 2017





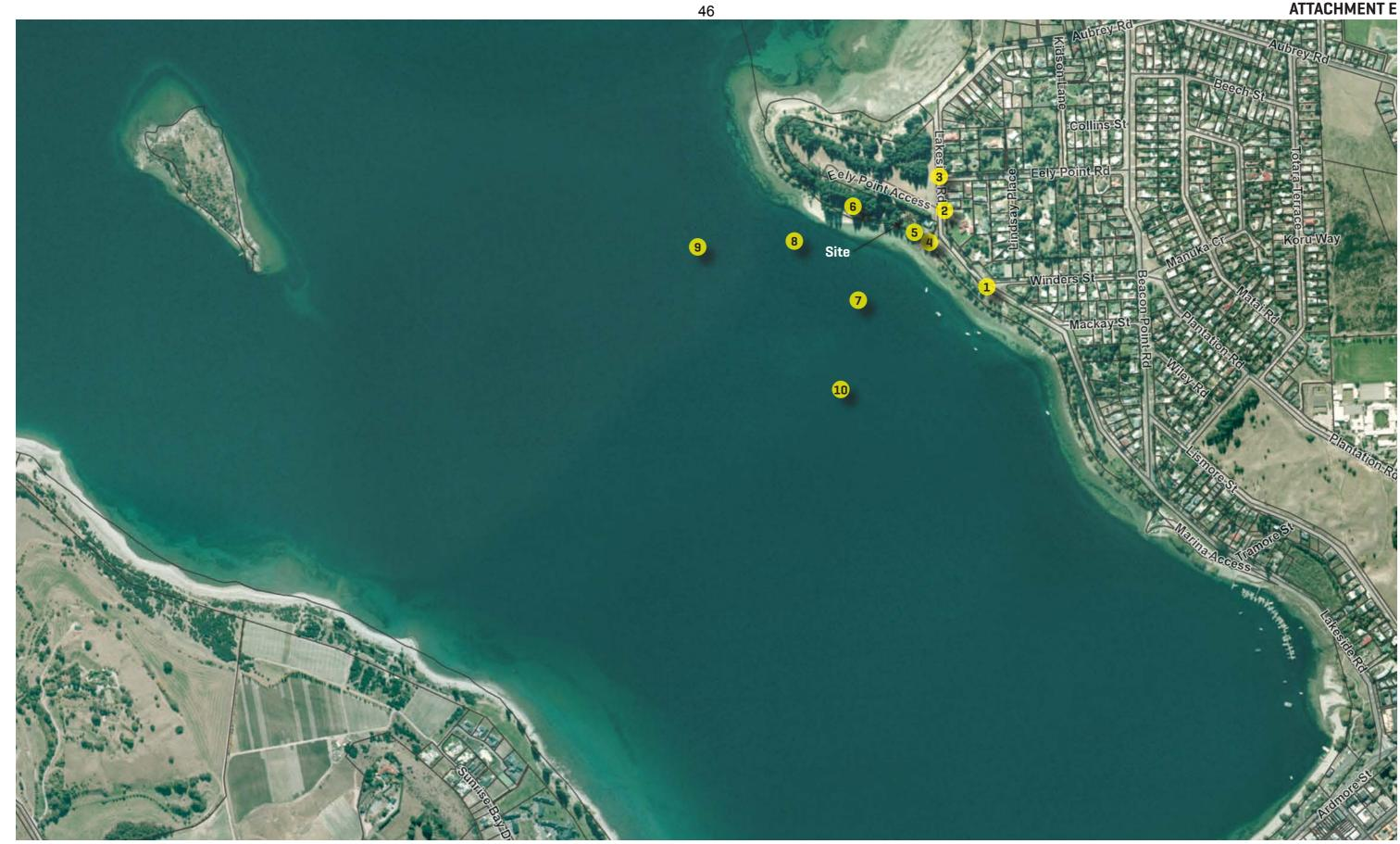




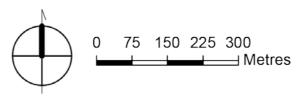
ATTACHMENT D

WANAKA COASTGUARD

Landscape Plan - July 4, 2017







ATTACHMENT E

WANAKA COASTGUARD Image Locations - July 4, 2017




Image 1: Image is a composite of two photographs looking northwest from the intersection of Windsor St and Lakeside Drive. It may be possible to see the Wanaka Coastguard Facility through a filter of trees but the level of visibility will be very low. Image is for reference only.

戸 patch

ATTACHMENT F

WANAKA COASTGUARD

Image 1 - July 4, 2017




Image 2: Image is a composite of four photographs looking southwest from the intersection of Lakeside Drive and the Eely Point Access Road. It may be possible to see the roof line of the Wanaka Coastguard Facility through a filter of trees but the level of visibility will be negligible. Image is for reference only.




Image 3: Image is a composite of four phototgraphs looking southwest from the intersection of Lakeside Drive and the Eely Point Road. It may be possible to see the roof line of the Wanaka Coastguard Facility through a filter of trees but the level of visibility will be negligible.

Images are for reference only.



WANAKA COASTGUARD

Image 2 & 3 - July 4, 2017





戸 patch

WANAKA COASTGUARD Images 4 & 5 - July 4, 2017



Image 6: Image is a composite of four photographs looking southeast from the Lakeside Track. It may be possible to see the Wanaka Coastguard Facility set within proposed landscaping. The level of visibility will be high. Image is for reference only.

戸 patch

WANAKA COASTGUARD

Image 6 - July 4, 2017



51

Image 7: Image is a composite of five photographs looking north from the surface of Roys Bay approximately 150m from the site. It may be possible to see the Wanaka Coastguard facility set within proposed planting. The level of visibility will be low. Image is for reference only.



Image 8: Image is a composite of four photographs looking northeast from the surface of Roys Bay near the Eely Point boat ramp, approximately 150m from the site. It may be possible to see the Wanaka Coastguard facility set within proposed planting. The level of visibility will be very low. Image is for reference only.



ATTACHMENT J

WANAKA COASTGUARD

Images 7 & 8 - July 4, 2017



Image 9: Image is a composite of four photographs looking northeast from the surface of Roys Bay, approximately 400m from the site. The Wanaka Coastguard Facility will not be visible from this location. Image is for reference only.



Image 10: Image is a composite of four photographs looking north from the surface of Roys Bay, approximately 300m from the site. The Wanaka Coastguard facility will have a very low level of visibility from this location. Image is for reference only.



ATTACHMENT K

WANAKA COASTGUARD

Images 9 & 10 - July 4, 2017

53

WANAKA MARINE RESCUE CENTRE

For

Coastguard Wanaka Lakes and Wanaka Harbourmaster

REPORT IN SUPPORT OF LEASE APPLICATION

CONTENTS

ITEM	Page Number
Aim	2
Coastguard Wanaka Lakes – The Unit	2
Search and Rescue	3
Deployment Time Analysis	4
Marine Rescue Centre	4
Marine Rescue Centre-Usage	5
Potential Sites	5
Eely Point Location/Management Plan	6
Eely Point Consultation	7
Landscape Assessment	7
Services Report	8
Use of Ramps and Traffic Management	8

APPENDICES

- 1. Coastguard Wanaka Lakes- Response Time Analysis
- 2. Email Confirming Harbourmaster involvement
- 3. Wanaka Yacht Club letter
- 4. Email from WHRT Cutler
- 5. Kāi Tahu ki Otago Ltd Letter
- 6. Guardians of Lake Wanaka Letter
- 7. Police SAR Letter
- 8. Wanaka SAR Letter
- 9. Tree Tamers email

ASSOCIATED REPORTS RC Plans from TAB Landscape Report Services Report Southern Safety Services Ltd Traffic Management Plan "Water (the sea) simply waits for the innocent but actually stalks the unprepared, the careless and the arrogant" Old Navy Saying

BACKGROUND

AIM

1. To provide a Marine Rescue Centre which will accommodate Coastguard Wanaka Lakes (CWL) and Queenstown Lakes District Council (QLDC) Wanaka Harbourmaster (HM) at Eely Point

COASTGUARD WANAKA LAKES- THE UNIT

- 2. Coastguard Wanaka Lakes is a Volunteer Emergency Response Marine Search and Rescue Organisation
- 3. <u>History</u> .Coastguard Wanaka Lakes started its life as a LandSAR Marine Unit in 2007 to meet the perceived lack of marine rescue services on Lake Wanaka. As a result of concerns of lack of training and vessel suitability Wanaka Marine Rescue Inc was formed in early 2011 and was then accepted into Coastguard in August 2011 and Coastguard Wanaka Lakes Inc was formed. It is a registered charity (CC47347).
- 4. <u>Governance.</u> Coastguard Wanaka Lakes, whilst an independent unit with its own Board is subject to the requirements of Coastguard New Zealand (CNZ) and its agreement with the Government to provide Search and Rescue Services and to abide by the Rules and Regulations set out by Maritime New Zealand (MNZ) and CNZ: These cover both the vessel and personnel. In a Health and Safety perspective the Unit complies with both the MNZ Marine Operator Safety System and Workplace Health and Safety Legislation. In regard to the latter the Unit is not a PCBU, however its Skippers and Board members are Officers of CNZ PCBU.
- 5. <u>Unit Size</u>. In line with CNZ expectations the CWL has a minimum membership of 12 and Optimum of 24 active crew. CWL requires a minimum of 3 Masters, 3 Senior Crew and 6 Operational Crew to ensure we can man the Coastguard Rescue Vessel (CRV) correctly. CWL's present strength is 24 of which 5 are Master, 2 Senior Crew and 7 are Operational. The Unit trains at least once a week with some 1900 hours a year spent in training (80hrs/pp/pa). A typical volunteer will take nearly a year to become Operational and a typical Master will have taken 5 years to achieve their Certificate.
- 6. <u>Coastguard Rescue Vessel</u>. The Unit took possession of a Naiad 6.7 RIB Rescue Vessel in October 2013. The boat is 28 years old and its 140HP engines have done 2600+ hours. It is equipped with Radar, GPS, VHF Radios and carries an extensive First Aid Kit including AED. The vessel is one of the oldest in the national fleet; however is ideally suited for its role in spite of requiring care to prolong its life. The Vessel is deemed commercial with a carrying capacity of 10 crew and passengers, and hence needs to comply with a Maritime New Zealand agreed inspection and survey regime. This regime includes internal monthly, 6 monthly and annual checks and audit and external audits every 2 years and a vessel survey every two and half years.
- 7. <u>CWL Mission</u>: **"To provide marine rescue services of the highest standard".** *Coastguard Wanaka Lakes is the Unit* first on call for Lake Wanaka and Second for Lake Hawea. Note that we are sometimes called directly by the Police Call Centre to speed the process up. Within CNZ and MNZ we are first on call for Lake Wanaka/Lake Hawea and support Units at Clyde/Twizel/Queenstown.
- 8. <u>CWL Outputs.</u> Over the last 4 years the Unit has been voted the Regions Top Unit and individuals have been recognised for their services, notably the award of an NZSAR Certificate this year.

As part of the Units report to the Charities Commission we report a number of outputs shown at Figures 1 and 2.

Rescue Operations	2016/17	2015/16	2014/15
Police / RCC search & rescue operations	7	1	5
Non-urgent assistance operations	12	9	6
Total people saved, rescued or assisted	27	14	25
Fatalities attended		-	1

Figure 1. CWL Rescue Operations

	2016/17	2015/16	2014/15
Volunteer numbers	20	19	17
Total Volunteer Hours	2,927	1,996	1,888
Training Hours	1,665	1,250	1,129
Fundraising Hours	276	194	180
Maintenance Hours	61	57	41
Public Education Hours	47	45	112
Administration Hours	*598	324	298
Search & Rescue Operational Hours	66	9	79.5
Non-urgent Assistance Hours	214	118	48.5
*Includes 1 member on CSR Board			

Figure 1. CWL Volunteer Commitment

SEARCH AND RESCUE

- 9. Coastguard Operations fall into 3 broad categories which are:
 - a. Category 1 and Category 2 Operations. These operations are instigated by Rescue Coordination Centre NZ or the Police. These are in response to call received where loss of life *or* injury has occurred, or is likely to occur.
 - b. Preventative SAR. Coastguard can self-task to assist those in peril. Such operations range from assisting broken down vessels to full rescue of those in trouble.
 - c. Safety Operations. Wanaka is a Centre for Adventure Races which require trained safety boat crews. Such events include Red Bull Defiance, Challenge, Ruby Swim, Breca to name but a few. These events bring visitors to Wanaka and are now an integral and important part of the town's calendar and indeed economy. These events are required to have robust Safety Plans, including the need for personnel trained in First Aid and SAR on a vessel equipped for those roles.
- 10. CWL has been involved in 49 Operations over the last 6 years; of these 47 or 96% have been on Lake Wanaka. The last 3 years have averaged 13 operations a year with 19 in the year 2016/17. The breakdown of these operations is shown at Figure 3.

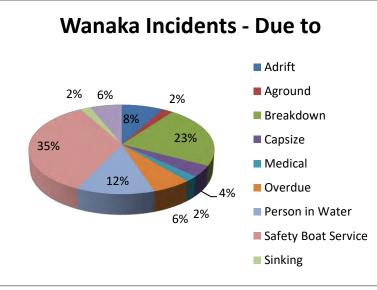


Figure 3: Causes for Operation

11. Data shows that, not surprisingly, the incidents are highest when the town and lake are at their busiest. Figure 4 shows the monthly distribution. Seasonality does not impact on the crew availability hence CWL can respond 24/7 however, as discussed later; this has an impact on response times. It is also evident that the callouts are increasing each year.

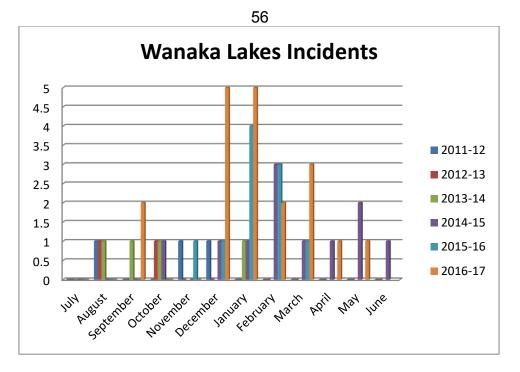


Figure 4: Operations by Month

DEPLOYMENT TIME ANALYSIS

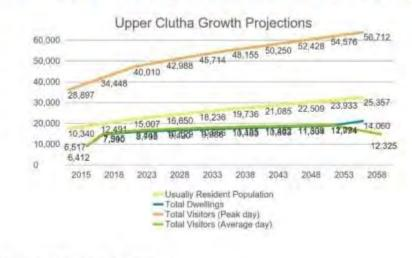
- 12. <u>Water Temperature</u>. Lake Wanaka is New Zealand's fourth largest lake, covering 180 square kilometres. It is 45.5 kms long, 11.6 kms across at its widest and up to 300m deep. Water temperature ranges from 8 10 degrees Celsius. Lake Hawea has similar temperature range. Around the lake edges during the summer it can be warmer, but because of the gigantic tank of cold water in the middle of the lake, wind or rain can quickly bring that to shore so the temperature can drop dramatically in the middle of summer with adverse weather. At these temperatures without a wet suit loss of dexterity occurs in less than 15 minutes and survival time is 1-6 hours, the wearing of a wetsuit may double those times . A full analysis is at Appendix 1. **What is absolutely clear is that a fast response is required and the quicker the better**.
- 13. <u>Response Times</u>. The CRV is presently based at the A&P Showgrounds, with equipment stored at volunteers' homes. The target time for the Unit to be deployed on the water is 20-30 minutes. From Figure 2 and with 52% of incidents occurring during weekends and Statutory Holidays and 82% during daylight hours it is clear that the majority of operations are when the town and lake are at their the busiest. Unfortunately, but understandably, this is when deployment times increase dramatically to as high as over an hour. This is due to volunteers having to cross town to get to the vessel and then to get the vessel back across town to launch at the marina. It is evident that a site on the East side of the Lake will reduce the deployment time and hence increase the chance of survivability of a person in the water.

MARINE RESCUE CENTRE

- 14. <u>Harbourmaster</u>. QLDC, see email at Appendix 2, desire to have a Harbourmaster Base in Wanaka. This will house the jet skis and equipment required for Wanaka and also access to the facilities and radio room.
- 15. <u>Coastguard</u>. In considering the requirements for a building CWL has taken into account a number of CNZ initiatives and indicated requirements: these include standardisation of boat length to 7m and boat equipment, the requirement to man a radio room whenever the CRV is deployed, the advent of a national coastguard radio coverage, crew access to toilets and showers and that a unit requires a briefing and training room. To this end a building of 2 parts is required, a boatshed for the CRV and tow vessel and a crew room/radio room. In addition dedicated parking is required for the crew on an operation this includes up to 5 crew and a radio/shore person.

16. The proposed *Marine Rescue Centre* has a dedicated boat shed for both Coastguard and the Harbourmaster and a crew/radio facility that can be used by both parties. The Lake is very busy over the Summer with recreational boats centred in launching in Roys Bay and Glendu Bay - growth is anticipated, as anecdotally for every 5 new dwellings there will be a boat and the increased visitor numbers will increase the commercial activities on the Lake. It is anticipated that the normally resident population in Wanaka will double over the next 30 years and for: For growth predictions see Figure 5.The Outline design is enclosed separately.

Upper Clutha Future Scenerio



Source: QLDC 2017 Growth Projections

Figure 5. QLDC Growth Predictions

MARINE RESCUE CENTRE USAGE

- 17. <u>Harbourmaster</u>. In the summer it can be expected that the *Marine Rescue Centre* will be occupied during the normal working day so that HM staff are available to the general boating public, hence a site near the ramps would be better suited.
- 18. <u>Coastguard Training</u>. CWL does not train between the mid December to early February; Wanaka's traditional busy period. Training normally occurs Monday and Thursday nights from 6.45 pm, both on and off the water, and on about 6 weekends a year normally in Late Spring and Late Autumn. A typical training will have 4-8 persons attending as training is geared to specific parts of the Coastguard Qualification Matrix and hence attended by those needing that training.
- 19. Operations. Typically a crew of 4 or 5 will respond to a SAR callout, and another for shore based radio.

POTENTIAL SITES

- 20. Consultation with interested parties has been ongoing for over a year including initial discussions with QLDC Parks and Recreation and APL as early as 23rd November 2016. A number of locations have been considered.
- 21. <u>Wanaka Yacht Club</u>. CWL and WYC met on 18th May 2017 to formally consider whether a joint facility was desirable to both parties. Whilst this seemingly met the deployment criteria of being on the East side of Roys Bay and near the Marina there are real safety concerns in regard to operating in the congested marina environment which includes the walking/cycle track to the East of the Clubhouse through which gap a CRV would have to be towed. Any co-location would require a joint ownership arrangement, additional buildings outside the existing lease area, and potentially a disruption to WYC activities. Both parties acknowledge that their respective aspirations could not be met by a jointly owned building: The activities of a Yacht Club serving its members do not easily align with those of a Marine Rescue Centre. Copy of WYC letter to WCB at Appendix 3 refers.

- 22. <u>Wanaka Marina</u>. The marina is an exceptionally busy place being used by both commercial and recreational boats. There is already a major congestion problem in the summer and at other times. A CWL building would further reduce space and hence increase congestion. With the building will come a requirement for dedicated parking and this will further add to the congestion. At a meeting on the 23rd November 2016, QLDC Parks and Recreation and APL advised that they could not support this location.
- 23. <u>Riverbank Road</u>. Two sites were considered between the ORC site and the Dump. These sites are not ideal operationally. One site, QLDC owned, has been leased to a Fire wood **C**ontractor and a ground survey carried out by him has suggested the ground is contaminated. The second site would involve access through the first with all its associated issues. The site is a mixture of original land and landfill. With potential contamination neither site is considered suitable.
- 24. <u>Wanaka Show Grounds.</u> Three alternatives have been considered. None are operationally ideal due to increasing deployment times over the ever increasing busy periods. In addition over the period of the A&P Show the CRV would need to be located elsewhere as it is virtually impossible to access/depart the secured grounds.
 - a. <u>Standalone.</u> Whilst the Management Plan would allow for a Community Building the recommendation from APL was that this would cause considerable dissent (including the A&P Society) and hence delays and increased cost in obtaining? the necessary Consents .
 - b. <u>A&P Society</u>. The Society has suggested that they could provide space for the CRV to be stored and *share some* facilities. There is no provision for a tow vehicle nor sufficient space for other Items
 - c. <u>Rugby Club.</u> There have been a number of conversations with the Rugby Club. The Rugby Club cannot house the Boatshed component within its existing lease area. The plans for the new Rugby Club building do not allow space for a radio room, and the facilities are more suited to a rugby team than a small CRV crew. A separate building with associated carparks would have a similar issue to a standalone building (paragraph 24a)

All of the above have the problem/constraint insofar as unacceptable deployment times (paragraphs 12 and 13)

25. <u>Eely Point.</u> At the suggestion of the Harbour Master, Eely Point was considered for this is planned to be the site of enhanced access to the lake for recreational boaters. The site suggested as being potentially suitable, by APL and QLDC Parks and Recreation is adjacent to the Scout Den. It is noted that the Wanaka Lakefront Reserves Management Plan 2014 does not exclude such a building and services are close at hand. The site is operationally ideal and will become more so when the proposed ramps are completed.

EELY POINT

- 26. <u>Location.</u> The proposal is to build a Marine Rescue Centre at Eely Pont near the existing Scout Den. The location and outline design is at Appendix 3.
- 27. <u>Wanaka Lakefront Reserves Management Plan 2014</u>. As previously noted the WLR Management Plan 2014 does not disallow for a new building at Eely Point
 - a. 5.2.3.1 // Objectives Manage all use and development of the reserves in accordance with the outstanding natural landscape recognition in the District *Plan Minimise structures in the reserves and their impacts on the landscape Built developments will only be permitted where these are sympathetic to the key elements, features and patterns of the landscape Consider a limited number of new leases and licences where such uses would support the objectives of this plan*
 - b. 5.2.3.2 // Policies Development of facilities that benefit and remain accessible to the local community will be given priority over other facilities Consider all applications for new facilities including, but not limited to, sports clubhouse/community buildings, toilets, car parking, boat launching and retrieval facilities under this and all other applicable Council policies and plans, with a view to ensuring wider public access to existing recreational opportunities is not unreasonably limited Ensure that the

character of the reserves is not compromised by structures associated with leases and licences and that the reserve values are maintained or enhanced

- 28. <u>Initial Consultation.</u> Initial consultation has occurred in regard to the Eely Point site. Considering all consultation and feedback to date there has been no negative response on our proposal. Consultation has included:
 - a. <u>Scouts: Met</u> with Hugh Phillips. No objections however would like to see the flat area to the North of the Den retained if possible. *This has been done.*
 - b. Upper Clutha Environmental Society. Met with Mark Eyre and John Wellington. No Objections
 - c. <u>Wanaka Hawea Reserves Trust.</u> No objection. see email Cutler Appendix 4
 - d. <u>IWI etc.</u> See KTKO Letter dated 26th January, *No objection*. Appendix 5
 - e. <u>Review of Facebook/Stuff article etc.</u> There have been a few comments on Facebook or Stuff, *all of which supported the initiative.*
 - f. <u>A&P Show.</u> At the A&P show there was an opportunity for individuals to register comment or concern with the unit in a book. *Over 70 did so with no objections and all in favour.*
 - g. <u>Guardians of Lake Wanaka</u>. The Guardians of Lake Wanaka letter is at Appendix 6. *There is general support for the location* however the response raised a few issues, namely
 - i. Eely Point Plan for a major boat launch site ; the Guardians would hope the proposal would be integrated into that plan
 - ii. Share some facilities with Scout Den. Their facilities are not compatible with the requirements for showers/ briefing room etc and the boatshed does not have the vertical clearance to allow for the CRV. Also note the difficulties associated with sharing.
 - iii. Share some facilities with WSAR. The adjacent site, in the corner of a junction of 2 roads, is not big enough to safety put a boatshed. The WSAR building has many of the facilities needed however note the difficulties associated with sharing and also unacceptable deployment times
 - iv. Share with the Yacht Club. See paragraph 21 and Appendix 3.
 - h. <u>Search and Rescue</u>. Both Wanaka Police SAR (Appendix 7) and Wanaka Search and Rescue (Appendix 8) support a Marine Centre
- 29. <u>Landscape Assessment</u>. A report has been prepared by S Skelton of Patch Landscape and accompanies this application. The report concludes that:

"The proposed building will be well screened from public views by existing and proposed vegetation and landform. The visual effects of the proposal will be restricted to public places within the immediate area, including a small portion of the Lake Wanaka and its foreshore and a small portion of the Lakeside Track. This area is already modified by existing built development."

"The proposed building will be visually recessive within the landscape, will be well absorbed within the natural character and will have positive landscape effects in terms of landscaping. The proposal will be set within a pattern of modification, will be sympathetic to the landscapes values and will not lead to significant adverse cumulative effects"

Advice has been obtained in regard to the survivability of trees close to the excavation. The arborists at Tree tamers, appendix 9, have concluded "We believe the following trees you have mentioned will survive the development.

- 5 gums to the east,
- group of sycamores to the north,
- three firs north and northwest,
- the big gum to the west."

- 30. <u>Services.</u> A Report has been provide by B Weldon and accompanies this application. CWL accepts the Report's recommendations, below, and will action them at the appropriate time :
 - a. <u>Foul Water</u>. There is a 150mm diameter foul sewer located immediately above the building site. It will be a straight forward exercise to install a small pumping unit and pressure line, connecting directly to the manhole located above the building site. It is recommended that an Ecoflo e-one low pressure system be used these are very robust and economic to operate and this system has been adopted by the QLDC for use where gravity drainage is not available
 - b. <u>Water Supply</u>. There is a 50mm diameter ridermain running parallel to the foul sewer reticulation. Water supply for the building could be extended from any convenient point on this ridermain.
 - c. <u>Fire Fighting</u>. The nearest fire hydrant is located at the Eely Point Road / Lakeside Road intersection. It is understood that to meet firefighting requirements, a hydrant must be within 90m of the building. The hydrant at Eely Point Road is some 120m in a straight line across the reserve area. It may therefore be necessary to extend the 100mm diameter watermain (this pipe size is required to supply the necessary firefighting pressures to the hydrants) along Lakeside Road to a point where a new hydrant can be installed within the required distance of the building. Alternatively, the NZ Fire Service and QLDC may accept that the proximity of the Lake would enable a fire appliance to pump directly from this.
 - d. <u>Storm water</u> disposal will be to ground by standard on-site soak pit(s) designed for the specific loading. The natural ground runoff is directly to the lake with no possibility of intensifying the existing runoff patterns.
 - e. <u>Electricity and telecom</u> reticulation is available from Lakeside Road and there should be no issues with extending these to the building site. The reticulation would be installed underground with the most practical alignment being as close to the existing water and foul sewer reticulation as practical. It CWL will request a design for the provision of these services from Aurora Energy and Chorus NZ respectively.
 - a. <u>Easements.</u> The necessary easements in favour of Coastguard Wanaka will be created over the "as-built" alignment of the various service connections, from where they leave the legal road reserve (Lakeside Road) and cross the reserve land to the new Lease boundary. These easements will be defined and included in the Land Transfer Lease Plans, and then created at the time the Lawyers create and register the lease. There may also be a requirement for a Right of Way easement to be created over the alignment of the existing access road to where it accesses the CWL area. This to be agreed
- 31. <u>Use of Ramps and Traffic Management.</u> CWL has trialled launching the CRV at Eely Point. The CRV can be launched at all states of lake level, however there are levels where recovery is difficult due to the gradient and at this time the recovery would be made at the Marina. Southern Safety Services Ltd has completed a Traffic Management Plan and their recommendation is that appropriate signage should be erected: this recommendation is acceptable and will improve safety and give warning in regard to CRV and recreational boat/trailer movement in the area.

-I walmisley

J C Walmisley President Coastguard Wanaka Lakes

COASTGUARD WANAKA LAKES – RESPONSE TIME ANALYSIS

WATER SURVIVABILITY

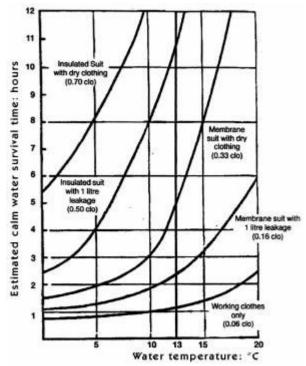
- Lake Wanaka is New Zealand's fourth largest lake, covering 180 square kilometres. It is 45.5 kms long, 11.6 kms across at its widest and up to 300m deep. Water temperature ranges from 8 10 degrees Celsius. Lake Hawea has similar temperature range. Around the lake edges during the summer it can be warmer, but because of the gigantic tank of cold water in the middle of the lake, wind or rain can quickly bring that to shore so the temperature can drop dramatically in the middle of summer with adverse weather.
- 2. Survival Times Without Protective Clothing. (from Local Knowledge—A Skipper's Reference by Kevin Monahan)

Water Temperature		Loss of Dexterity	Exhaustion or	Expected Time of
Degrees C	Degrees F	with no protective clothing	Unconsciousness	Survival
0.3	32.5	Under 2 min.	Under 15 min.	Under 15 to 45 min.
0.3 to 4.5	32.5 – 40	Under 3 min.	15 to 30 min.	30 to 90 min.
4.5 to 10	40 – 50	Under 5 min.	30 to 60 min.	1 to 3 hrs.
10 to 15.5	50 – 60	10 to 15 min.	1 to 2 hrs.	1 to 6 hrs.
15.5 to 21	60 – 70	30 to 40 min.	2 to 7 hrs.	2 to 40 hrs.
21 to 26.5	70 – 80	1 to 2 hrs.	2 to 12 hrs.	3 hrs. to indefinite
Over 26.5	Over 80	2 to 12 hrs.	Indefinite	Indefinite

It is impossible to die from hypothermia in cold water unless you are wearing flotation, because without flotation – you won't live long enough to become hypothermic.

(April 12, 2013 by Mario Vittone http://gcaptain.com/cold_water/)

- 3. <u>Cold Shock</u>. The first is phase of cold water immersion is called the cold shock response: It is a stage of increased heart rate and blood pressure, uncontrolled gasping, and sometimes uncontrolled movement. Lasting anywhere from 30 seconds to a couple of minutes depending on a number of factors, the cold shock response can be deadly all by itself. In fact, of all the people who die in cold water, it is estimated that 20% die in the first two minutes. They drown, they panic, they take on water in that first uncontrolled gasp, if they have heart problems the cold shock may trigger a heart attack. Surviving this stage is about getting your breathing under control, realizing that the stage will pass, and staying calm
- 4. <u>CONCLUSION 1</u>. For those who are not wearing a wetsuit the survival time in our Lakes is Short at about 1 -3 hours, assuming they are wearing a lifejacket. As a result for this group speed is of the essence.
- Immersed Clothing Insulation. It is envisaged that during the winter months that sailors and swimmers will be wearing wetsuits however not necessarily fishermen who not necessarily are wearing life jackets. In summer it is clear that most sailors do not wear wetsuits however water skiers do. Predicted survival time against sea temperature for different levels of immersed clothing insulation (as derived from Wissler Model, Modified by Hayes, 1987).



6. <u>CONCLUSION 2</u>. Even for those with wetsuits the survival time is still only 2 +hours so speed is still an important factor

RESPONSE TIMES

- 7. <u>Target Launch Time</u>. At present the target launch time at Wanaka Marina from Police activation is 30 minutes and we have achieved it most times:
 - a. <u>Activation 5 minutes</u>
 - b. <u>Travel to A&P Shed. 10-15 minutes</u>. Most crew live and work on the Mt Iron side of town. This time can be markedly increased during busy periods such as Mid December to late January and on Statutory Holidays and on one occasion resulted in that crew not making it and had to be replaced.
 - c. <u>Travel to Marina</u> 10-50 minutes. Normal time along the water front is 10 minutes. There have been times that Brownstone Street has been the only route and on occasion takes about 45minutes and once during Challenge well over an hour. With increased traffic Golf Course Road may be the preferred route.
 - d. <u>Launch Time 5-15 Minutes –</u> Normally 5 minutes however in the Summer this can be much longer TOTAL 30-90min
- 8. Eely Point/Marina Projected Launch Times
 - a. <u>Activation 5 minutes</u>
 - b. <u>Travel to Site 10 minutes.</u> Closer to most persons home/workplace and no need to go through the town centre.
 - c. <u>Travel to Launch Site 2- 5 Minutes.</u> No likely hood of delay
 - d. Launch Time 2-5 Minutes.
 - e. TOTAL 20-25min
- 9. <u>CONCLUSION 3</u>. A Site at the Marina or Eely Point will reduce response time by 10 minutes to 20 minutes, and by more than 30 minutes in the busy holiday period.

63 APPENDIX 2 Confirmation for Harbourmaster

From: Lee Webster Sent: Monday, May 15, 2017 3:53 PM To: Gerry Clemens Subject: RE: Coastguard: Workshop with Wanaka Community Board

Hi Gerry,

I hope you are well and Thank you for the update.

My position is still that we would look to have a harbourmaster venue in Wanaka (as we do in Queenstown) at the location you are proposing. You had mentioned indicative figures, which are reasonable, so please proceed with a view that we will be working together on this, and I look forward to speaking with you soon.

I'm not sure we need to meet, but I am happy to if you wish too.

Kind Regards

Lee

Lee Webster | Manager: Regulatory | Finance & Regulatory Queenstown Lakes District Council DD: +64 3 450 0310 | P: +64 3 441 0499 E: <u>lee.webster@qldc.govt.nz</u>



14 June 2017

Wanaka Community Board Dear Rachel,

As you are aware Wanaka Yacht Club are progressing plans for a new club house facility. We understand that the question of co-location with other community needs has been raised following the lease application by Wanaka Coast Guard (WCG).

As such the Wanaka Yacht Club (WYC) Committee wish to clarify our position with regard to the potential of sharing facilities with the WCG.

The WYCs function is to provide for sailing activities and we as a committee are focused on and bound by the limits of our constitution to progress that purpose.

We however have worked closely with the WCG over the last few years, where they assisted us with safety boat services for regattas and events, and we have also made meeting space available to them and we work together in providing training for powerboat operation and remain committed to working with them on water safety. WCG have also had need to assist our members on a least one occasion with incidents on the water and we believe provide a valuable service.

The WYC Building Committee and the WCG Project Group met and had an in depth discussion and it was mutually agreed that although there was potential for sharing facilities such as toilets, meeting rooms and radio/control room it was considered that the provision of a boat shed for WCG was not compatible with the WYC. The minimum storage/boat shed space required by the WCG we are told is sole access 17mx7m area which in our view is not possible or compatible to accomodate within the WYC proposal while also meeting the future storage and operational needs of the sailing club. There where also concerns with regard to operational conflicts of parking, traffic, emergency access, access to boat ramps which were considered to be incompatible.

While the WYC remain open to working with other community organisations our primary commitment is ensuring the needs of the WYC are provided for in a high quality design and we believe that our current proposal would be a great asset for the Wanaka community.

We support the WCG in their process of finding a suitable site and making application for their facility.

Sincerely yours,

Jeff Mercer

WYC Commodore

From: Alan George [mailto:a.g.cutler@gmail.com] Sent: Saturday, 11 February 2017 4:19 p.m. To: Jonathan Walmisley Cc: John Coe Subject: Re: Caostgaurd Wanaka Lakes

Hi Jonathan.

I have viewed your plans for the Coast Guard building. The site is a good one and we (WHRT) wish you the best in pursuing this project.

Two potential matters may arise. First ensuring the cycle/pathway is not adversely affected. It's probable some limited upgrade of a short section is already needed and QLDC should be onto this. The other matter relates to the outcome of the WWFT court case. We think this site, even retrofitting the Scouts building, could be a good option if the Envt Court rules against them.

Regards Alan Cutler

03 443 6272

From: Alan George [<u>mailto:a.g.cutler@gmail.com</u>] Sent: Tuesday, 7 February 2017 1:37 p.m. To: Jonathan Walmisley Subject: Re: Caostgaurd Wanaka Lakes

Hi Jonathan.

Thanks for info and I am humbled you have contacted me. I am in Nelson as partner is doing the Brevet up this way. I will be back in Wanaka after 15 Feb so will scope your correspondence and get back to you. Hope this is ok for your time frames.

Best Alan Cutler

26 January 2017

Coastguard Wanaka Lakes

25 Kelliher Drive

WANAKA 9305

Attn: Jonathan Walmisley

Resource Consent – Coastguard Wanaka Lakes

Proposal

Ngā Rūnanga understands that Coastguard Wanaka Lakes are seeking advice on Māori archaeological and cultural values for:

 Proposed building for the Coastguard Wanaka Lakes – corner of Eely Point Access and Lakeside Road, Wanaka (as specified in the limited information provided)

Situation

Kāi Tahu ki Otago Ltd writes this report on behalf of Kāti Huirapa Rūnaka ki Puketeraki and Te Rūnanga o Ōtākou, two of the kaitiaki Rūnanga whose takiwa includes the site the proposal relates to.

Decision

It is considered that the proposal is not inconsistent with the Kāi Tahu ki Otago Natural Resource Management Plan 2005, (see appendices).

Rūnanga representatives have been informed of the proposal received 17 January 2017.

Please be advised that Ngā Rūnanga have no specific concerns with the above proposal, but do request that the Heritage New Zealand Pouhere Taonga Archaeological Discovery Protocol (attached) should be adhered to.

This reply is specific to the above proposal. Any changes to the proposal will require further consultation.

Nahaku noa Na

Chris Rosenbrock Manager

CC

Kāti Huirapa Rūnaka ki Puketeraki Te Rūnanga o Ōtākou G:KTKO\1. RMA\3. Resource Consents\1. Consents and Submissions\2017\Reply Letters\20170126 - 4097-Wanaka-Coastguard Wanaka Lakes-building.docx

Appendices

The following Issues/Objectives/Policies of the Kāi Tahu ki Otago Natural Resource Management Plan 2005 are seen as relevant to the above proposal. This relates to the holistic management of natural resources from the perspective of local iwi.

Kāi Tahu ki Otago Natural Resource Management Plan 2005

Otago Region / Te Rohe o Otago

<u>Wai Māori</u>

Wai Māori General Issues

River and Instream Works

- o Impacts of activities such as channel maintenance and channel cleaning adversely affecting water quality.
- o Gravel extractions
- Introduction of exotic weeds through poorly cleaned machinery, and the subsequent impact on bank habitat and water ecosystems.

Wai Māori General Objectives

o Contaminants being discharged directly or indirectly to water are reduced.

Wai Māori General Policies

o To protect and restore the mauri of all water.

River and Instream Works

- To require that fish passage is provided for at all times, both upstream and downstream.
- o To oppose all river and instream work if near a nohoaka site during the months of August to April.
- To require that buffer zones are established and agreed upon with the Papatipu Rūnaka between the flowing water and the site of any river or instream work.
- o To require that any visual impacts at the site of the activity are minimal.
- To require that wet concrete does not enter the active flow channels.
- To require that any works be undertaken either before or after spawning season of potentially affected species as identified by the Papatipu Rūnaka.
- o To require that all practical measures are undertaken to minimise sedimentation or discharge of sedimentation.
- To require that all practical measures are undertaken to minimise the risk of contamination to the waterway.
- To require that work is done when the water level is naturally low or dry, to carry out as much of the work as possible, using one corridor for entering and exiting.
- o To discourage machinery operating in flowing water.
- To require that all machinery is clean and well maintained before entering the work site; refuelling is to be done away from the waterway.

Wāhi Tapu

Wāhi Tapu General Issues

o The resurfacing of koiwi takata through natural and human-induced processes.

Wāhi Tahu Objectives

- o All wahi tapu are protected from inappropriate activities
- Kāi Tahu ki Otago have access to wāhi tapu.
- o Wāhi tapu throughout the Otago region are protected in a culturally appropriate manner.

Wāhi Tapu General Policies

o To require consultation with KTKO for activities that has the potential to affect wahi tapu.

Guardians of Lake Wanaka

Serviced by Department of Conservation, Wanaka Area Office The Secretary PO Box 93 Wanaka Ph 03 443 9462

31 May 2017

Jonathan Walmisley President Coastguard Wanaka Lakes 25 Kelliher Drive WANAKA 9305

Dear Jonathan

Thank you for your notification (17/1/17) of intent to apply for resource consent to build a storage and meeting facility at Eely Point to support the activities of the Coastguard Wanaka Lakes. No doubt your project has moved along since then.

Your letter and outline concept received discussion at the last meeting (7/4/17) of the Guardians of Lake Wanaka.

While there is general support for the Coastguard proposal, some questions were raised. These included the suitability of the site in view of forward plans by QLDC to develop this area (Eely Point) as a major boat launch site for public use. As such, we expect your proposal would be integrated into this plan should QLDC consider this to be a suitable site for the Coastguard building. There were also questions as to whether it might be possible to share some facilities between yourselves and the Scout Den thus reducing your overall shoreline footprint and cost to yourselves.

Further, given that Coastguard coverage included Lake Hawea it was suggested that alternative sites, such as that adjacent to the new Search and Rescue facility or adjacent to the Yacht Club might be considered (if they haven't already). These sites may be less costly and would be sited close to where facilities such as meeting rooms etc could be shared.

Overall, it would be fair to say that the meeting was not unsupportive of the proposed Eely Point site. However, as an organisation the Guardians of Lake Wanaka can only offer an opinion rather than a statement of authority. (Your proposal falls outside the legal mandate of the Guardians).

We trust these comments will be of value and wish you well in this endeavour.

Yours sincerely

Don Robertson Chair, Guardians of Lake Wanaka

cc Stephen Quin, QLDC



Wanaka Police Station 28 Helwick Street PO Box 18 Wanaka New Zealand Ph: 03 443 7272 Fax 03 443 8946

21 June 2017

Mr Jonathan Walmisley Chairman Coastguard Wanaka Lakes

Re: Wanaka Marine Centre

Dear Sir,

As the Wanaka Police SAR Coordinator I am writing this in support of your groups activity in trying to build a purpose built base for Coastguard operations. Please feel free to use this as required to confirm Police support for your pending project.

I acknowledge that the rapid growth in both residents and visitors to Wanaka is resulting in more people taking to our mountains and lakes which in turn is potentially increasing those getting into difficulty. It is the responsibility of Police Search and Rescue to respond to those requiring assistance and to do so we need qualified and well equipped Land and Marine Search and Rescue volunteers.

Wanaka SAR with their new building have clearly shown that they are capable of responding professionally to a call; this is not just a function of trained volunteers but also due to the centralising of Wanaka SAR assets in one location.

There has been an increase in Boaties requiring assistance on Lake Wanaka and with the growth in the town this can only be expected to increase.

Coastguard Wanaka Lakes needs to be able to have all its equipment in one place, have the ability to control operations from a dedicated shore base and be located in a place which minimises deployment time; until this is the case Coastguard Wanaka Lakes will not reach its optimum ability to save lives.

A facility which combines Coastguard Wanaka Lakes and the Harbour Master into a Marine Centre that is located at a launching area on the East side of Roys Bay meets all the criteria to ensure Coastguard can meet Police SAR

> Sergeant Aaron Nicholson Prevention Sergeant / SAR Coordinator WANAKA POLICE P: 03 443 7272 Fax: 03 443 8956 Email: aaron.nicholson@Police.govt.nz

expectations. Speed is a critical element of any marine rescue and the proposed facility will enable a quick and efficient response to those in need.

Its proposed location at Eely Point adjacent to the Scout Den is ideal as it will minimise deployment time whilst giving a location for boaties to access both Coastguard and the Harbour Master.

We strongly support this application and wish it every success.

r

Sergearlt Aaron NICHOLSON Prevention Group / SAR Coordinator WANAKA POLICE

03 443 7272 027 443 1564

> Sergeant Aaron Nicholson Prevention Sergeant / SAR Coordinator WANAKA POLICE P: 03 443 7272 Fax: 03 443 8956 Email: aaron.nicholson@Police.govt.nz

LandSAR Wanaka Search & Rescue Box 119 Email:wanaka.sar@gmail.com Wanaka New Zealand



3 July 2017

WANAKA MARINE CENTRE

Wanaka Search and Rescue (WSAR) is affiliated to LandSAR. We are fortunate to have a purpose built Centre from which our trained volunteers operate. The ability to have all our equipment in one place from which we control operations and which our volunteers to call home is the key to having a highly motivated volunteer SAR team. Without a centre, activities become disjointed and we risk our volunteers being poorly prepared and poorly equipped for their missions.

71

Coastguard Wanaka Lakes is a relatively new Marine SAR unit. It has two of the three necessary components: it has qualified volunteers and it has a rescue vessel but it does not have a centre. It cannot have all its equipment in one place. It does not have a radio room from which to control operations and it does not have a central place volunteers can relate to as "home". There is increasing use of the lake by both recreational and commercial users. In our view a Coastguard Unit which can deploy quickly is becoming ever more important. The QLDC Harbour Master in Wanaka also needs a home and combining both organisations under the one roof makes good sense.

The proposed building meets the requirements of Coastguard into the future. It will enhance the overall SAR capability in Wanaka and help make CWL a unit the residents of Wanaka can be proud of. It is a good idea to locate the building where the unit can deploy quickly and also have a high profile within the boating community.

WSAR strongly supports this application.

Bill Day Ochairman Wanaka Search and Rescue

From: **Tree Tamers Wanaka Limited** <<u>easy@treetamers.co.nz</u>> Date: Wed, Jun 28, 2017 at 8:38 PM Subject: RE: Eely Point To: Stephen Skelton <<u>steve@patchlandscape.co.nz</u>>

Steve, a couple of us went to look at the trees today. We believe the following trees you have mentioned will survive the development.

- 5 gums to the east,
- group of sycamores to the north,
- three firs north and northwest,
- the big gum to the west.

We recommend that during the building process all vehicles and heavy machinery give the remaining trees a wide berth so as not to compact the soil above their roots.

You will need to have orange netting in place to enforce this.

There's also a significant hanger in the sycamore bunch that could kill someone – I suggest you contact QLDC to have it removed seeing as though it's close to the scout den.

Let us know if they haven't removed it by the time you start building.

Thanks for choosing Tree Tamers,

Jean Kenney and Milo Gilmour

Tree Tamers Wanaka Limited : *stump grinding*hedges*tree care*removals*powerline clearance*chipping*mulch*storm damage*

Jean: 021 0488 698

Milo: 027 275 1268

office: 03 443 6454

- w: <u>www.treetamers.co.nz</u>
- e: <u>easy@treetamers.co.nz</u>
- p: po box 235, Wanaka, 9343
- a: 947 Aubrey Road, Wanaka, 9305

Excellent testimonials at http://www.treetamers.net.nz/tree-care-testimonials/

SERVICES REPORT

4TH July 2017 (By email)

Hi Tom,

Please find attached an aerial showing the location of the water and foul sewer reticulation available to the Coastguard building site. Electricity and telecom reticulation will need to be extended from the existing reticulation located in Lakeside Road, however this will be subject to approval and design form Aurora Energy Ltd and Chorus NZ Ltd.

Foul Sewer

There is a 150mm diameter foul sewer located immediately above the building site (approximately midway between the trees at the top of the terrace and the road accessing the boat parking area). It will not be possible to gravity drain to this sewer, however it will be a straight forward exercise to install a small pumping unit and pressure line, connecting directly to the manhole located above the building site. I would recommend that an Ecoflo e-one low pressure system be used - these are very robust and economic to operate and this system has been adopted by the QLDC for use where gravity drainage is not available. My understanding is the Council will include the unit in its maintenance and supervision program with any costs required for servicing being charged to the building owner.

Alternatively, it may be possible to extend a gravity drain tot he pump unit that services the QLDC toilet block to the west. Site levels and the depth of the pump wet well would need to be determined to confirm that gravity drainage would be possible, however it looks from observation that this would be possible. I don't think that Council would be interested in this however - I expect that the sewage pump and wet-well servicing the toilet block will have been sized specifically for this loading, and should there be any excess capacity then Council would want to reserve this for possible expansion of teh toilet block should this ever be required.

Water Supply

There is a 50mm diameter ridermain running parallel to the foul sewer reticulation. Water supply for the building could be extended from any convenient point on this ridermain. There may be an issue with fire fighting requirements however, as the nearest fire hydrant is located at the Eely Point Road / Lakeside Road intersection. To meet fire fighting requirements, I understand that a hydrant must be within 90m of the building, with this distance measured along the line the fire appliance hoses would need to be run in the event of a fire. The hydrant at Eely Point Road is some 150m using this approach, or about 120m in a straight line across the reserve area. It may therefore be necessary to extend the 100mm dia watermain (this pipe size is required to supply the necessary fire fighting pressures to the hydrants) along Lakeside Road to a point where a new hydrant can be installed within the required distance of the building. Alternatively, the NZ Fire Service and QLDC may accept that the proximity of the Lake would enable a fire appliance to pump directly from this.

Stormwater

Stormwater disposal will be to ground by standard on-site soak pit(s) designed for the specific loading. I don't see any issues here as the natural ground runoff is directly to the lake with no possibility of intensifying the existing runoff patterns that then would create any problem to other parties.

Electricity & Telecom

Electricity and telecom reticulation is available from Lakeside Road as noted above, and I can see no issues with extending these to the building site. The reticulation would be installed underground with the most practical alignment being as close to the existing water and foul sewer reticulation as practical. It will be necessary to request a design for the provision of these services from Aurora Energy and Chorus NZ respectively, however it is unlikely that there will be any issues with providing supply.

Access

Access is available from the existing sealed road that accesses the Eely Point reserve and car / boat parking area. I expect that upgrade work of this will not be necessary as the road standard appears to be suitable for the current level of use and the additional traffic generation resulting from the Coastguard activity will be minimal in terms of the existing level of use.

Easements

The necessary easements in favour of Coastguard Wanaka will be created over the "as-built" alignment of the various service connections, from where they leave the legal road reserve (Lakeside Road) and cross the reserve land to the new Lease boundary. These easements will be defined and included in the Land Transfer Lease Plans, and then created at the time the Lawyers create and register the lease.

I would also expect that a Right of Way easement will need to be created over the alignment of the existing access road to where it accesses the Coastguard lease area. It may be possible to include an access arrangement in the lease documentation, however I expect that a right of way will be required, similarly as for the easements over the service reticulation alignments. This should be discussed with the Council and the Coastguard's Lawyers to confirm whether a ROW is required, and if so, whether or not this can be handled through the lease documentation.

Engineering Design

QLDC will require design information to be submitted detailing the required servicing works to show that these are in accordance with the Council's standards and code of practice. This will require design from Aurora Energy and Chorus NZ for electricity and telecom supply respectively and design information for water, sewage and stormwater reticulation. I would recommend discussing this with Mark Cruden of Meyer Engineering - he would be be able to undertake the design work necessary and organise and supervise the works.

Any queries on the above, please do not hesitate to contact me.

Regards

Brian

Brian Weedon

Registered Surveyor

BRIAN WEEDON LAND SURVEYING LTD

15 Kanuka Rise - Wanaka - T: 03 443 9543 - M: 027 217 8721

RCA consent (eg CAR/WAP) and/or RCA contract reference	
Southern Safety Services Li	mited
Traffic Management Plan – Sh	nort Form

traffic management

Complete short of practice for te										al, part 8 Code
Organisation/			Contractor (M Coastguard W	•	•	Principal (e Coastguard	'Client): d Wanaka Ma	rine Cent	tre	
TMP reference	976		Contractor (T Southern Safe		ces Ltd	RCA: Tony Franc	cis – QLDC			
Location		Roa	d names and	suburb	1		no. / RPs n and to)	Road level	Permanent speed	AADT/Peak flows
details and road characteristics	Eely	Point Recrea	tion Reserve		1 H1 (2423) H1 (2425)/(N/A	N/A		
Description of work activity	Poin The prop The train to the	t Recreation I Potential 'Haz osed new Bos Wanaka Coas ing & events. e launch site.	Reserve. Pleaserve. Pleaserve. Pleaserve. Pleaserve. Pleaserve. at Launching a stguard service From time to the time to the service of	se see a pecifical area. Ple e operat ime the nded to	bove RP nur ly located fro ase see layo es emergeno y may be req have advano	ng along public mbers for exac om the propose outs 1 & 2. cy services fror juired to transp ced warning sig the signage a	t location. d developme m this location ort boats alor gnage of this	nt along f n as well ng from th possibility	the public wa as other activ neir proposec y at both entr	Ikway to the vates including I development
Planned work p	rogram	ime								
Star	rt date	30th June 2	017	Time	0000	End date	29th June 2	018	Time	0000
Consider significant stages, for example: • road closures • detours • no activity periods.		Cautionary signage to be in place								
Alternative date activity delayed		N/A								
Road aspects a	ffected	(delete eithe	r Yes or No to	show w	hich aspects	are affected)				
Pedestrians affe	ected?	Yes	Property	access	affected?	No	Traffic	lanes aff	fected?	No
Cyclists affecte	d?	Yes	Restricted	d parkir	g affected?	No	Delays	or queu	ing likely?	No
TSL/ Diagram (see TSL decision matrix for guidance)TSL details as required Approval of Temporary Speed Limits (TSL) are in terms of Section 5 of Land Transport Rule: Setting of Speed Limits 2003, Rule 54001 (List speed, length and location)				, a. o	Times (From and to)	Da (Start ar	tes nd finish)	(Layou	m ref. no.s ^t drawings or rMDs)	
Attended day/ night										
Unattended day/ night	N/A									

			76						
RCA consent (eg RCA contract refe	-								
TSL duration If	II the TSL be required for yes, attach the completed ocesses for TSLs to this	checklist from s	x months? n section I-18: Guidance on TMP Monitoring No						
Contingency plan									
If long queues form 5mins (or any other RCA), site to be dis additional lanes ma	r period required by sestablished or	Adjust TMD to suit unforeseen circumstances (eg weather or site overlaps with another work site).				Emergency services will be accommodated and access provided through the site as required.			
Add additional co	ntingencies:								
Contact details									
Name		Name			24/7 contact number	CoPTTM ID	Qualification	Expiry date	
Principal	Coastguard Wanak Walmisley	a Marine Centre	e / Jonathan		027 443 1014				
ТМС	Tony Francis – QLI	C			021 849 912	15470	L1 STMS	27/07/18	
Engineers' representative									
Contractor	Coastguard Wanak	a Marine Centre	<u>;</u>		027 443 1014				
STMS	Kevin Schwamm				027 515 0993	98782	L1 STMS	17/01/20	
тс	N/A								
Others as required	t								
• •	or approval if STMS del nat does not apply (either	•	• • •	e TM	Ps)				
Prepared / Approv	ed Trevor Page		21/6/17	C	ingh	83400	L1 STMS	12/06/18	
	Name		Date		Signature	ID no.	Qualification	Expiry date	
This TMP meets C	oPTTM requirements			Nur	mber of diagra	ms attached			
TMP returned for correction									
	Name		Date		Signature	ID no.	Qualification	Expiry date	
Approved by	complete following sect	ion when appro	oval of accep	otanc	ce required				
TMC or engineer (delete one)	Name	10			Signature	ID no.	Qualification	Expiry date	
Acceptance by TMC (only required if TMP approved by									
engineer)	Name		Date		Signature	ID no.	Qualification	Expiry date	
Qualifier for engin	eer or TMC approval								

	RCA consent (eg CAR/WAP) and/or RCA contract reference	
--	---	--

77

Approval of this TMP authorises the use of any regulatory signs included in the TMP or attached traffic management diagrams. This TMP is approved on the following basis:

- 1. To the best of the approving engineer's/TMC's judgment this TMP conforms to the requirements of CoPTTM.
- This plan is approved on the basis that the activity, the location and the road environment have been correctly represented by the applicant. Any inaccuracy in the portrayal of this information is the responsibility of the applicant.
- 3. The TMP provides so far as is reasonably practicable, a safe and fit for purpose TTM system.
- 4. The STMS for the activity is reminded that it is the STMS's duty to postpone, cancel or modify operations due to the adverse traffic, weather or other conditions that affect the safety of this site.

ON-SITE RE On-site record	CORD must be retained with TMP for 12 months	5.		Та	oday's date					
Location	Road names(s):	House number/RPs	5:	Su	iburb:					
details										
Working sp	200									
Person										
responsible										
for working	Name		Signatura							
space		Signature			propriato TTM h	ax bolow				
WHELE THE STI	Where the STMS/TC is responsible for both the working space and TTM they sign above and in the appropriate TTM box below									
TTM										
STMS in										
charge of TTM										
	Name	TTM ID Number	Warrant expiry date Signa		gnature		Time			
Worksite handover										
accepted by	Name	ID Number	Warrant expir	v date Sic	nature		Time			
replacement STMS	Tick to confirm handover briefing			/						
011110	completed									
Delegation										
Worksite			Warrant expiry date Sign							
control accepted by	Nome	ID Number			matura		Time			
TC/STMS-NP	Name Tick to confirm briefing completed	ID Number	vvarrani expir _j	y dale Sig	gnature		Time			
+]							
Temporary				I						
Street/road na	ame (RPs or street numbers):	TSL action	Date:	Time:	TSL speed:	Length of	TSL (m):			
		TSL installed								
From	То:	TSL remains in place TSL removed								
From:										
Street/road na	ame (RPs or street numbers):	TSL action	Date:	Time:	TSL speed:	Length of	TSL (m):			
		TSL installed								
From	Ter	TSL remains in place								
From:	To:	TSL removed		<u> </u>						
Street/road na	ame (RPs or street numbers):	TSL action	Date:	Time:	TSL speed:	Length of	TSL (m):			
		TSL installed								
From	То:	TSL remains in place TSL removed								
From:				 		-				
Street/road na	ame (RPs or street numbers):	TSL action	Date:	Time:	TSL speed:	Length of	TSL (m):			
		TSL installed								
From	Ta	TSL remains in place								
From:	To:	TSL removed		1						

TMP or generic plan reference

Worksite monitoring							
TTM to be monitored and 2 hou	TTM	umented below 2 hourly	2 hourly	2 hourly	2 hourly	2 hourly	TTM
Items to be inspected	set-up	check	check	check	check	check	removal
High-visibility garment worn by	all?						
Signs positioned as per TMP?							
Conflicting signs covered?							
Correct delineation as per TMP	?						
ane widths appropriate?							
Appropriate positive TTM used	?						
Footpath standards met?							
Cycle lane standards met?							
Traffic flows OK?							
Adequate property access?							
Add others as required							
Time inspection completed:							
Signature:							
Comments:							
Time Adjustme	ent made and reas	on for change					



Page 6

Edition 4, February 2017

Layout for Level 1, Local roads and LV Traffic Management



Site Layout Distances

	osted speed limit, or RCA	50km	60km	70km	80km	90km	100km
d	esignated Operating Speed	m	m	m	m	m	m
Т	raffic Signs	-	-	1 mar 1	A . As a	1. 1. 1.	2000
AS	Sign Visibility Distance (m)	50	60	70	80	90	100
BV	Varning Distance (m)	50 or 30*	80	105	120	135	150
CS	Sign Spacing (m)	25 or 15*	40	50	60	70	75
S	afety Zones	1	1.1.1.1.1		100 A.C.A.	1	1
DL	ongitudinal (m) +	10 or 5*	15	30	45	55	60
EL	ateral (m) +	1.11.11.11.11			1.112.71	1.001	10.00
1	. Behind Cones etc	100	1	1	1	1	1
2	. Behind Concrete Barriers	0.5	0.5	0.5	0.5	0.5	0.5
3	. Behind Other Barriers	As recomm	nended E	By manufa	octurers	A	1.000
Т	apers			1			
GN	Nore than 500 vpd (Taper length m)#	30	50	70	80	90	100
GL	ess then 500 vpd (Taper length m)#	25	30	35	40	45	50
KN	In Dist Between Tapers	40	50	70	80	90	100
D	elineation Devices			Summer States		And Street	C. September
0	Cone Spacing in Taper (m)	2.5	2.5	5	5	5	5
	Cone spacing: Working Space (m)	5	5	5	10	10	10

 On todus carrying res man sou ypo (maximum 40 ypn) the congrutant and careful safety corres may be reduced or eliminated in order to retain a single lane width. Positive traffic management and appropriate TSL are to be used.

On local Roads lapers may be reduced to 10 meters on 50km/h roads where accesses, Intersections etc need to be accommodated. On all roads tapers may be reduced to 30m where MTC (StopiGo) situation applies.

When working on the shoulder of roads with less than 250 vpd (less than 20 vph) use a TW1 advanced warming sign and a amber flashing beacon on working vehicle (no works end sign required). This method applies to roads with a posted or operating speed of less than 65km/h. Approval must be obtained from the RCA. Except for tighter lengths and delineadron device spacings, which are maximum values, the distances specified in the above fable are minimum values.



Wanaka Community Board 14 September 2017

Report for Agenda Item: 2

Department: Property & Infrastructure

Wanaka Table & Chair Licence Renewals 2017

Purpose

The purpose of this report is to consider the renewal of all existing *Licences to Place Tables and Chairs in a Public Space* in the Wanaka area which are due for renewal on 31 August 2017.

Recommendation

- 1 That the Wanaka Community Board:
 - 1. Note the contents of this report;
 - 2. **Approve** the renewal of the following Licences to Place Tables and Chairs in a Public Space for a further one year term commencing 1 September 2017:

Prepared by:

Reviewed and Authorised by:

Trading Name of Licensee	Location	Area (m ²)	Rental Income
Speights Ale House	Ardmore Street	93.00	\$4,650.00
Lake Bar	Ardmore Street	67.20	\$3,360.00
Kai Whakapai	Ardmore Street	44.84	\$2,242.00
Ritual Café	Helwick Street	18.23	\$638.06
Relishes Café Wanaka	Ardmore Street	15.56	\$778.00
Trout Bar	Ardmore Street	54.80	\$2,740.00
Fitzpatricks Irish Pub	Brownston Street	25.00	\$875.00
Alchemy	Ardmore Street	11.52	\$576.00
Big Fig	Ardmore Street	25.50	\$1,275.00
The Doughbin Bakery and Café	Ardmore Street	10.20	\$510.00

Blake Hoger APL Property Limited

18/08/2017

David Wallace Manager – Resource Management Engineering Queenstown Lakes District Council 1/09/2017

Background

- 1 The Queenstown Lakes District Council oversees a number of *Licences to Place Tables and Chairs in a Public Space* (herein called the "Licence") throughout the district. These licences are in place to encourage al fresco dining, and provide an active street frontage that is vibrant, dynamic, comfortable and attractive.
- 2 All Licences have an annual renewal clause and, in accordance with the terms of the Licence, all licensees have been invited to renew their Licence this year. Their responses are due prior to 31 August 2016 should they wish to renew.

Comment

- 3 All existing licensees have paid their annual licence fee for the 2016-2017 licence period.
- 4 An audit of all Licences was undertaken in August 2017. All licensees were found to be adhering to their licence terms and conditions.
- 5 All licences are charged at a square meter rate in accordance with Queenstown Lakes District Council's Tables and Chairs in Public Space Policy 2006 (herein called "the Policy"). The total income earned by Queenstown Lakes District Council for Wanaka Licences is now \$18,550.06 plus GST per annum.
- 6 No complaints have been received in respect to the various licensee's operations in the past 12 months.

Options

<u>Option 1</u> The Wanaka Community Board can agree to renew all existing licences in accordance with the terms and conditions of those licences.

Advantages:

- 7 The licensees will be able to continue operating in the designated public space.
- 8 Council will continue receiving the rental income.
- 9 Wanaka's pavements will remain improved through increased vibrancy of the subject area.

Disadvantages:

- 10 Pedestrian flow can be marginally restricted through the placement of furniture on the pavement however minimum clearances are required under the Policy.
- 11 <u>Option 2</u> The Wanaka Community Board can agree to renew only some of the existing licences or vary their terms and conditions.

Advantages:

12 Similar to Option 1 however the WCB may wish to renew some licences but not others or they may wish to vary the licences by amending the allowable furniture being used or the area that is being occupied.

Disadvantages:

- 13 Council may receive less rental income.
- 14 Option 3 The Wanaka Community Board can decline the renewal of all of the existing licences.

Advantages:

15 Public space will be freed up for pedestrians or other uses as deemed appropriate by Council.

Disadvantages:

- 16 Businesses will not be able to use the public space and will lose the opportunity to promote patronage with a more visible presence.
- 17 Council will no longer receive rental income for the public space.
- 18 The vibrancy of Wanaka's pavements may be decreased.
- 19 This report recommends **Option 1** for addressing the matter as it enables all licensees to continue operating within the public space in accordance with the existing terms and conditions of their licence for a further 12 months.

Significance and Engagement

20 This matter is of medium significance, as determined by reference to the Council's Significance and Engagement Policy as it relates to Council's roading network which is identified as a significant asset.

Risk

21 This matter related to the operational risk OR11 decision making – working within legislation, as documented in the Council's risk register. The risk is classed as low. The matter relates to this risk because the options highlighted require the Council to follow a regulatory process in order to grant a licence. A variety of operational risks (such as meeting levels of service, regulatory compliance and the health and safety risks associated with parties using reserves land) are triggered when the Council considers whether or not to renew the licences. This report therefore recommends that risk OR11 is tolerated.

Financial Implications

22 A total income of \$18,550.06 plus GST per annum is received for the Licences.

Council Policies, Strategies and Bylaws

23 The following Council policies, strategies and bylaws were considered:

- Tables and Chairs in Public Space Policy 2006.
- 24 The recommended option is consistent with the principles set out in the named policy.
- 25 This matter is not included in the 10-Year Plan/Annual Plan
 - Rental income derived by these licences will contribute to existing property budget provisions.

Local Government Act 2002 Purpose Provisions

26 The recommended option:

- Will help meet the current and future needs of communities for good-quality local infrastructure, local public services, and performance of regulatory functions in a way that is most cost-effective for households and businesses by improving the vibrancy and attractiveness of Wanaka's Pavements.
- Can be implemented through current funding under the 10-Year Plan and Annual Plan;
- Is consistent with the Council's plans and policies; and
- Would not alter significantly the intended level of service provision for any significant activity undertaken by or on behalf of the Council, or transfer the ownership or control of a strategic asset to or from the Council.

Consultation: Community Views and Preferences

27 No consultation is proposed for the renewal of existing licences.



Wanaka Community Board

14 September 2017

Report for Agenda Item: 3

Chair's Report

Purpose

To present a report from the Wanaka Community Board Chair.

Recommendation

That the Wanaka Community Board:

1. Note the report.

Prepared by: Rachel Brown

Chair, Wanaka Community Board 1/09/2017

Upper Clutha Plunket Parking Spaces

1. The Upper Clutha Plunket wishes to obtain a Licence to Occupy for the two carparks assigned to them in the Brownston Street Carpark. This will serve to formalise their use. Council's contractor APL is awaiting an application and will process it according to the Reserves Act 1977. It will involve public notification and (possibly) a hearing if submissions are made.

Ballantyne Road Sealing

- 2. Council has engaged traffic engineers to provide the additional safety and engineering detail needed to progress this to a Detailed Business Case. This will involve design and costings and a review of the preferred option (to confirm it is still the most appropriate solution), before handing over to the project delivery team.
- 3. This report and amended business case is due by 13 October which will then inform the funding situation.

LINK Community Forum

4. The Board has been asked to co-host the LINK community forum on 14 September and I look forward to this opportunity. It will provide an excellent forum to share what is happening in our community, to manage and plan for growth and to discuss ways of maintaining a happy, healthy and thriving community.

Community Board Zone 6 meeting

5. A contingent of us is attending the Community Board Zone 6 meeting in Gore on 9 September and will report anything of special interest to the rest of the Board at the meeting.

Wanaka Community Pool

6. A separate project report is attached [Attachment A].

Projects Summary

7. See Attachment B for the Property and Infrastructure Department's summary of projects currently underway and Attachment C for the report from Parks and Reserves.

Reports from Liaison Positions, Community Associations and recent Council meetings

8. Members are invited to report on the Board-related activities they have been involved in since the date of the last meeting and Councillors are asked to comment on any matters of interest to the Board from recent Council meetings.

Attachments

- A Wanaka Community Pool project report
- B Property and Infrastructure Team Project Summary Report
- C Parks and Reserves Project Summary Report

88 Wanaka Community Board Elected Member Update





Project Cost (Traditional build)	\$12.28M	Project Delivery	QLDC/RCP
Project Funding Lotteries	\$400K	Project Delivery Date	May 2018
Project Funding Otago	\$500k	Project	QLDC
Community Trust		Governance/Ownership	
Project Funding Central Lakes	\$1M	Current Phase	Construction
Trust			
Olive West Trust	\$100K		

Scope

- On July 30th 2015 Council resolved to direct officers to progress the design of the Wanaka Pool and negotiate a construction contract with Cook Brothers with the Chief Executive delegated authority to appoint the contractor to the value of \$12.28M.
- The pool scope included a ramped 25m 8 lane pool, 20x10m learn to swim pool and toddlers area, spa pool, change rooms and ancillary facilities.

Performance/Critical messages

- Construction is approximately 40-50 % complete and beginning to take shape. The foundations and stainless steel pool walls are in place and the public will see the building frames and pool hall roof erected within the next few weeks.
- Due to a number of challenges on site the expected construction completion date has been reprogrammed for late May 2018. The project team will be working to bring the programme back where possible.
- A number of operational variations are being proposed to be included, including the inclusion of a pool control room on poolside, swim school office and a disability hoist to be installed near the spa pool. These variations will be dependent on budget considerations.

TIMELINE										
								WE ARE HERE		
APPROVAL										
DESIGN										
CONSTRUCTION	CONSTRUCTION									
YEAR	2015		2016				2017			
QUARTER	JULY	1	2	3	4	1	2	3	4	1

		QUEENSTOWN LAKES DISTRICT									RCP
		COUNCIL		Very Low						0	Strategic Case / Programme Case
		SUMMARY OVERVIEW REPORT		Low						٥	Indicative Business Case
		REPORT ISSUED ON:		Moderate	No Incidents	On Budget	On Track	Fully Realised	On Track	0	Detailed Business Case
				High	Near Miss	Within Tolerances	Within Tolerances	Partially Realised	Within Tolerances	9	Implmentation (Design / Construction)
				Very High	Reportable	At Risk	Overdue	Not Realised	Overdue	•	Post Implementation
Ward	Sch ID Capital Delivery Team	PROJECT	PROJECT MANAGER	RISK PROFILE*	H&S STATUS FOR PERIOD	FINANCIAL STATUS	PRACTICAL COMPLETION DATE	BE NEFITS REALISED	OVERALL PROJECT STATUS		COMMENT
Wanaka	2 BBC	Ardmore St/Lakefront Streetscape	Deborah L				30/06/18		\bullet		Partially allocated to Stephen Quins team and RD is to agree allocation of the remaining budget
Wanaka	7 BBC	Wanaka Transport Strategy Implementation	Tony P				28/02/19		\bullet		Wanaka Transport Strategy BC - Active travel network - Road network review - parking - Town Centre/Lakefront
Wanaka	8 BBC	Riverbank Road/Ballantyne Road intersection BBC	Tony P				30/06/19				Wanaka Transport Strategy BC - Active travel network - Road network review - parking - Town Centre/Lakefront
Wanaka	9 BBC	SH6/SH84/Riverbank Road BBC	Tony P				30/06/19				Wanaka Transport Strategy BC - Active travel network - Road network review - parking - Town Centre/Lakefront
Wanaka	10 BBC	Ballantyne Road design	Tony P				28/02/19		•		MWH working through to detailed BC
Wanaka	11 BBC	Mt Aspiring Rd Widening	Tony P				30/04/18				GHD to complete full BC
Wanaka	16 BBC	Hawea Water Supply Upgrades - Caples Ave and Cemetery	Stuart P				26/11/18				Hawea Township BC
Wanaka		Road Reticulation Upgrades Cardrona New Wastewater Scheme	Deborah L				30/06/19				Cardrona Township BC - HG working toward first discussions with community in Sep
Wanaka	20 BBC	Luggate Reticulation - extension into unserviced area.	Stuart P				27/05/19				Luggate Township Network BC
Wanaka	21 BBC	Wastewater Treatment Plan Screenings Facility Upgrade (Project Pure) *	Stuart P				30/04/18				Project Pure BC
Wanaka	22 BBC	Project Pure (Treatment Upgrades) Stage 2	Stuart P				30/04/18				Project Pure BC
Wanaka	23 BBC	Connect Luggate & Hawea to Project Pure	Stuart P				26/01/19		•		Luggate Treatment BC Complete and ready to handover
Wanaka	25 BBC	Kelleher Drive Extension	Deborah L				TBD		٠		Funding to be allocated to the Wanaka Master Plan BC
Wanaka	33 PROJE CT	CAMP HILL ROAD - Sealed Road Pavement Rehab - RP: 1510 to 3200 *	Rob D				30/07/17		•		Works complete, minor defects and works arising from PCRSAto be completed in defect liability period.
Wanaka	35 CT	WANAKA - Sealed road pavement rehabilitation *	John O				30/06/18				Projects to be confirmed and agreed with Alison T
Wanaka	39 PROJE CT	Resilience - Crown Range Road Land Instability Construction	Andy T				30/12/17		J		Tender is with QLDC Legal for review. Awaiting lodgement of resource consent
Wanaka	CI	Wanaka Wastewater - Golf Course Rd	Rob D				1/06/17		•		Project Practically complete. Veolia will have on-going private work with property owners installing WWPSs. Easements to be registered once Veolia's private works
Wanaka	42 PROJE CT	Edgewater Gravity Sewer Upgrade - Seperable Portion 3 and 4	Rob D				1/06/17				PC will be back dated to 11 August. Minor items only on defects list. No material issue for Council.
Wanaka		Cardrona New Water Supply Scheme	Deborah L				30/06/18		۲		Agenda item for Infrastrucutre Committee approved by IC. Acquisition of water schemes now sitting with Peter and Ulrich.
Wanaka	45 PROJE CT	Wanaka Water Supply, Anderson Road Extension	Rob D				1/06/17		•		Contract awarded to Veolia on 13/2/17. Veolia established on site 13/3/17. Works progressing well, PC was expected mid June but achieved end of June. No material issues to Council.
Wanaka	46 PROJE CT	Beacon Point Road - Project	Andy T				1/06/17				
Wanaka	49 BBC	Cardrona Wastewater Upgrades	Rob D				1/06/17				Project practically complete and now in DL period.
Wanaka	ci	Ardmore St/Lakefront Streetscape	Rob D				30/06/18		0		Agreed with G Noble that budget can be used for Street Furniture as well as faciltation of of EV project as approved by VGB. Guidance needs to be given to contractors before quotations for street furniture can be provided. Ardmore St Plantings are no longer as option as Council has now filled the planting holes with
Wanaka	56 SCOPI NG	Upper Mount Iron Reservoir	Stuart P				TBD		\bullet		Wanaka Masterplan BC
Wanaka		Aubrey Road Lakeside No1 Wastewater Rising Main Upgrade	Stuart P				30/12/19		\bullet		Greater Wanaka Master Plan BC

Wanaka Parks & Reserves Capital Programme + Renewals Monthly WCB Update SEPTEMBER 2017									
Project	Details/Description	Projected start date	Projected completion date						
Aspiring Rd - replace permaloo with	toilet to arrive 5/9/2017. Waiting quotes for								
exeloo *	power/services connections.		1/12/2017						
Makarora Toilet *	Location to be confirmed, toilet details under discussion.		1/06/2018						
	Waiting results of funding applications, quotes								
	received for all work indicated in concept plan. Final								
Allenby Park new path	planning and procurement.	1/10/2017	1/06/2018						
Minor Renewal Reserve Works -									
Wanaka Ward	See details below		1/06/2018						
Mt Burke/Devon Dairy Trail Formatic	UCTT - project in planning stages		1/06/2018						
	Playground Renewal under review and works to take place during the second half of financial year. Futher								
Playground Renewals	updates in October.	1/02/2018	1/06/2018						
Street Tree Replacement program -									
2-3 streets a year Wanaka	Programme underway	1/08/2017	1/06/2018						
2-3 streets a year wanaka	Programme underway installation of 6 seats around fence perimeter with	1/08/2017	1/06/2018						
	funding carried over from 16/17 project to fence								
Seating Wanaka Recreation Reserve	show ring.	5/09/2017	10/09/2017						
New Signage	New Parks signage budget shared with Queenstown		1/06/2018						
	Taylor Park		completed						
	Podium Signs Lake Hawea Foreshore	1/08/2017	1/12/2017						
	Pembroke Cemetery Information plinth	1/07/2017	1/02/2018						
	Lismore Park information plinth	1/10/2017	1/02/2018						
	Albert Town Bridge cycle link - waiting for stability								
	assessment of site, contractors quote received for								
Walkways	construction of ashphalted path.								
Minor	Renewal Reserve Works - Wanaka Ward								
Wanaka Fencing and Entrances									
	Scotts Beach Lake Hawea 2 sections post and rail								
	fence	11/09/2017	1/10/2017						
	Lake Hawea Esplanade 85 m post and rail fence								
	replacement	11/09/2017	1/10/2017						
	Peter Fraser Park post and rail fence replacement	11/09/2017	1/10/2017						
	Dungarvon St retention wall		Completed						
Wanaka Park garden enhancements									
	Plants for Wanaka gardens	1/07/2017	1/06/2018						
	Remove and replace plants Anderson Rd	1/10/2017	1/11/2017						
	Albert Town Lagoon planting		Completed						
	Landscape concept Cemetery entrance	1/08/2017	1/11/2017						
Wanaka furniture									
	War Memorial replace retaining wall	22/08/2017	1/10/2017						

	Reserve renewal signs Wanaka Station Park, Peter		
	Fraser park	28/08/2017	1/11/2017
	Sign installation		
	Faulks Tce new seat	1/11/2017	1/12/2017
	Pembroke Cemetery new seat	1/11/2017	1/12/2017
	Lake Hawea Foreshore picnic table		completed
	Albert Town Lagoon picnic table		completed
	Drinking fountain Kelly's Flat		completed
Wanaka Park improvements (Skate l	bowls, sports facilities, turf		-
	Eely Point Masterplan	1/08/2017	1/12/2017
	Walkway Mt Aspiring Rd to Stone St	1/01/2017	1/06/2018
Wanaka Roading Parks and Reserves	s Maintenance		-
	Snow Clearing Carparks		1/06/2018
	Bullock Creek safety fence	18/09/2017	1/10/2017