QUEENSTOWN GARDENS DEVELOPMENT PLAN







TABLE OF CONTENTS



01 INTRODUCTION



A development plan for the crown jewel of Queenstown.

"The Queenstown Gardens are sited on a small peninsular on the shoreline of Lake Wakatipu. It is considered one of the finest locations imaginable for a public garden."

Queenstown Gardens Reserves Management Plan 2011

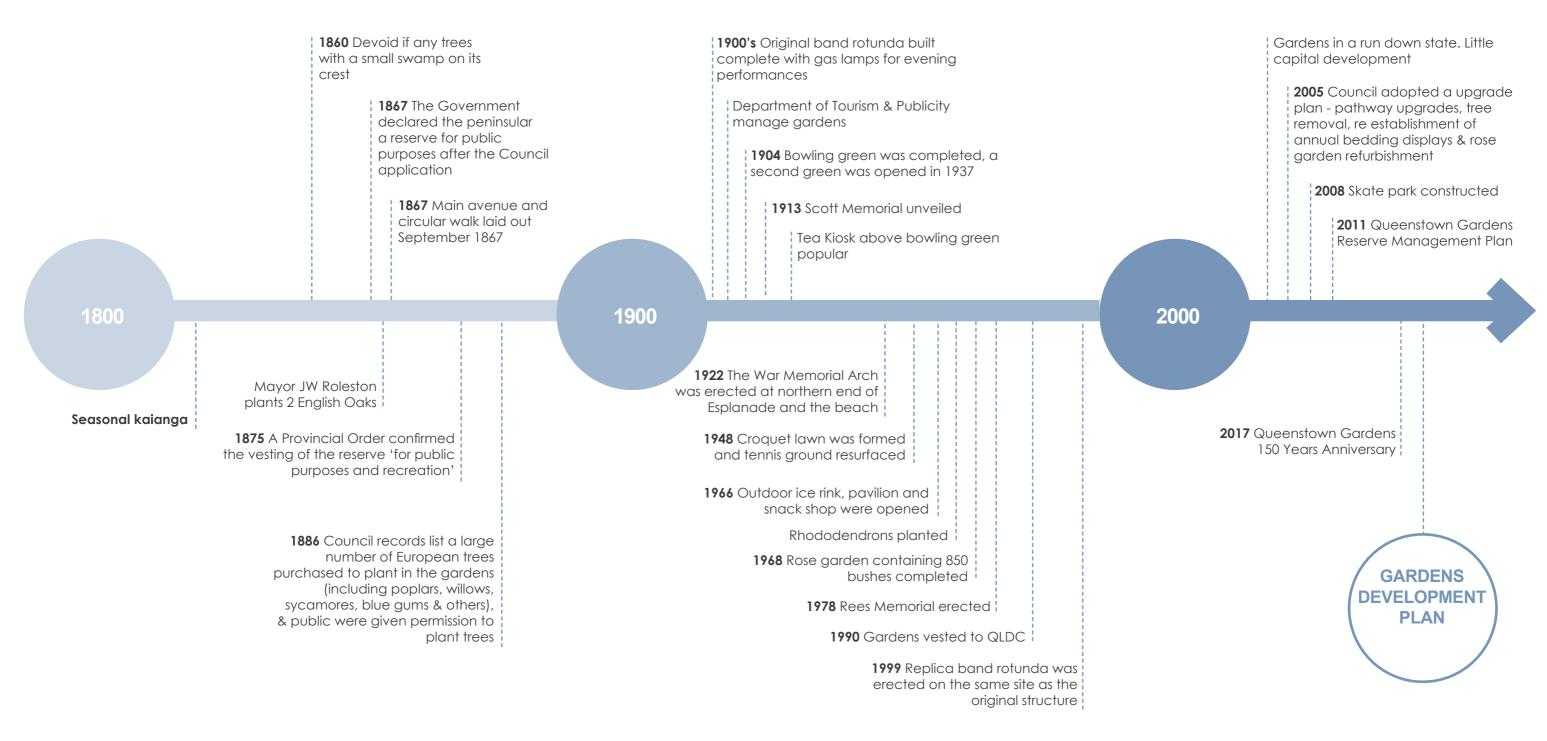
Quick Statistics:

- Total Area 14.75ha
- 7 Scheduled trees
- January 1867 declared a reserve for public purposes 150 years old 2017
- 100,000 visits every month and increasing

Strategic Objectives:

- Create a development plan to manage growth
- Outline a costed staged capital investment
- Increase accessibility
- Manage conflicts with different uses
- Preserve heritage
- Rationalise layout & facilities

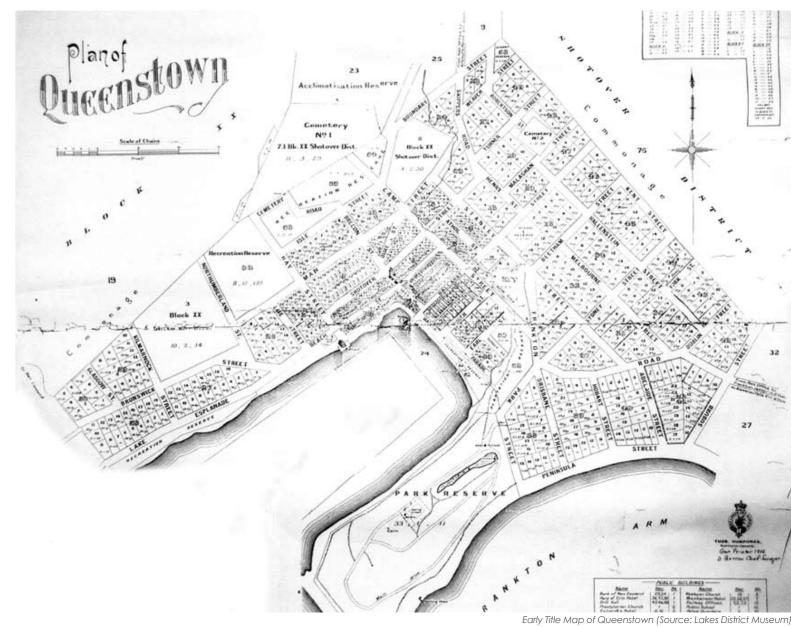
02 CONTEXT HISTORY TIMELINE



CONTEXT HISTORY

The Queenstown Gardens are integral to the history of Queenstown.

Having been established in 1887 by members of the town's first Borough Council. It is considered one of the finest locations imaginable for a public garden. Due to the proximity to the busy commercial centre of Queenstown, the Gardens have become a focal point for locals and visitors who value the opportunity to relax in peaceful surroundings and enjoy the magnificent lake and mountain views.















02 CONTEXT BENCHMARKS

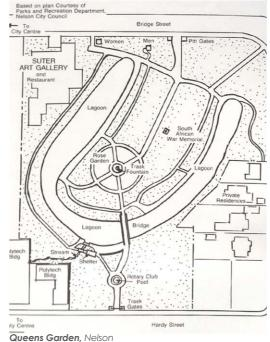
BOTANICAL GARDENS (NEW ZEALAND)

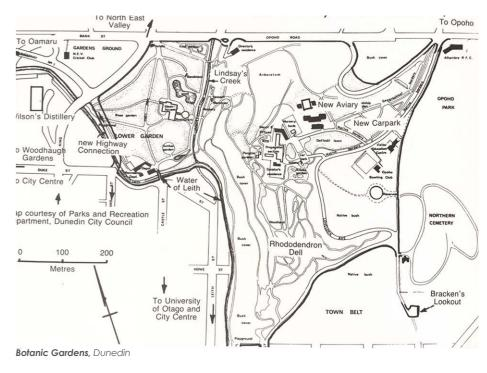
Associated with a national family of urban parks

Common Elements:

- Entry gates
- Formal rose gardens and flower bed displays
- Feature gardens (i.e. Rhododendron's, Orchids, Daffodil lawns, fragrant gardens, fernery, woodland gardens, herbaceous borders, winter gardens)
- Trellis arbors and pergolas
- Band Rotunda's
- Specimen tree collections
- Constructed ponds and fountains including mirror ponds
- Bowling and Croquet lawns
- Memorials and monuments
- Infrastructure (i.e. toilets, maintenance depot and nursery area)







PUBLIC GARDENS (INTERNATIONAL)

Renewed interest in large botanic gardens / 95 Iconic destinations

Common Elements:

- Walking & cycling promenades
- Both destinations and landmarks
- Open grass areas for passive recreation
- Seasonal plantings
- Tree framework
- Public amenities (toilets, food, shade, water etc)
- Variety of spaces & activities
- Multiple path networks and connections
- Engaging sensory environment







Events - Gardens by the Bay, Singapore

02 CONTEXT MANAGEMENT PLANS

QUEENSTOWN BAY FORESHORE RESERVES MANAGEMENT PLAN 2016



This Management Plan seeks to provide appropriate objectives and policies to strike a balance between preserving the area for future recreation use by residents and visitors and allowing a lowlevel of innovative commercial activity that is characteristic of the Queenstown environment. The vision for Queenstown Bay Foreshore Reserves Management Plan is to manage and maintain the Queenstown Bay Foreshore Reserves to:

- Encourage their use for recreation,
- Enhance amenity values of foreshore park areas.
- Preserve the natural character of the transition between the reserve areas and the lake.
- Advocate that surrounding activities and land use do not adversely affect the amenity and values of the reserves or the lake.

Zone 4: Horne Creek to head of Queenstown Gardens

Primary Objectives:

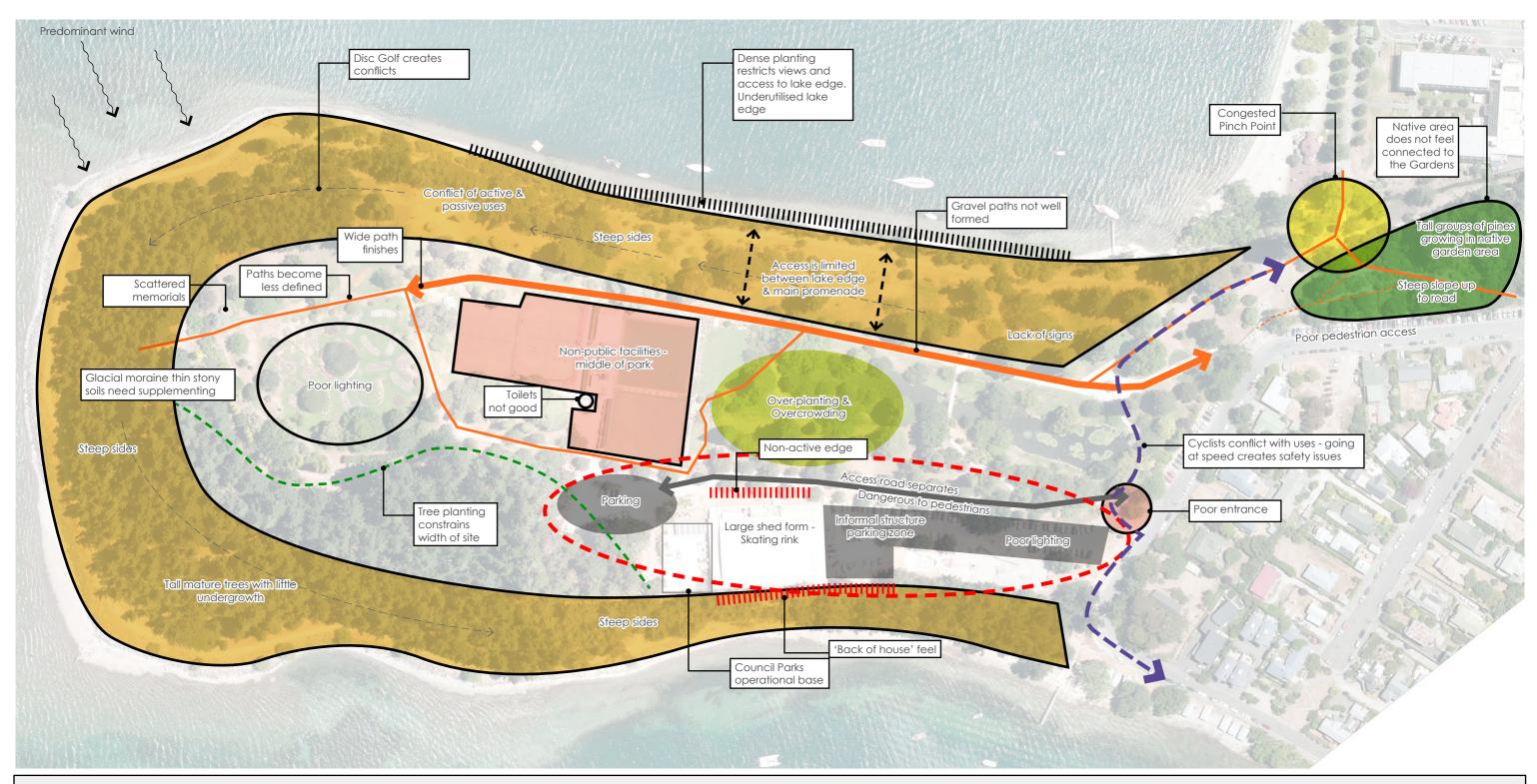
- promote use of area for passive recreation
- enhance the ecological values of the area
- phase out inappropriate planting species / ecological restoration

QUEENSTOWN GARDENS RESERVE MANAGEMENT PLAN 2011



- The management plan was prepared to enable the Council to establish the desired mix of uses for the Queenstown Gardens and set in place policy to guide future day to day management of the Gardens.
- Focus on management policies and general maintenance/up-keep of Gardens
- The management plan is not a development plan
- Classified as a recreation reserve
- Can be reviewed every 5 years
- Valued as a tranquil garden adjacent to a busier town centre
- Facilitate use for active & passive recreation, and events that do not compromise the use
- Provide a diverse range of recreation, education & leisure activities

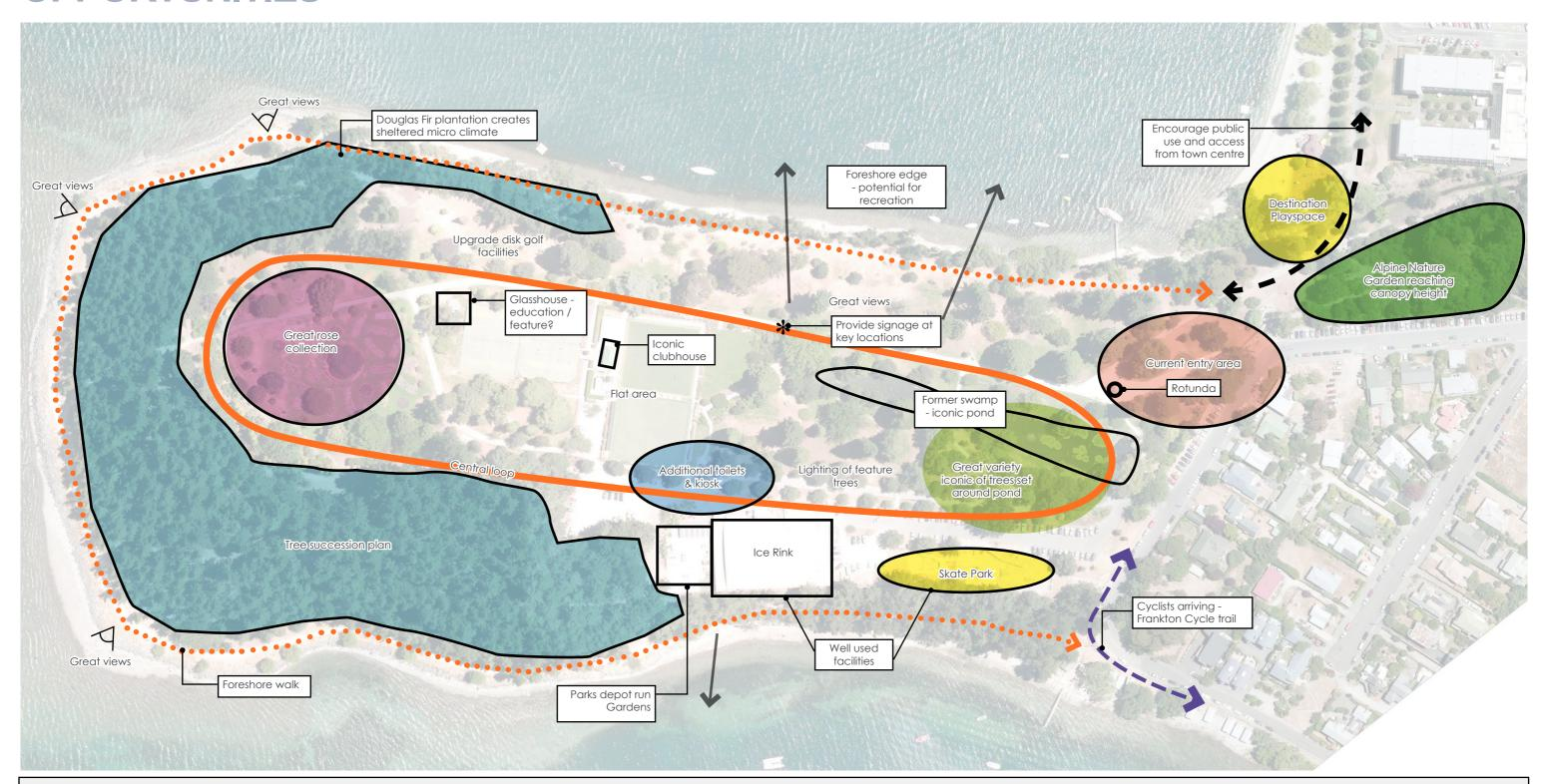
03 SITE ANALYSIS CONSTRAINTS



KEY ISSUES:

- Lack of planning
- Discontinuous pedestrian access
- Poor layout of planting
- Parking and non-public facilities
- Separate areas
- Conflict with different users

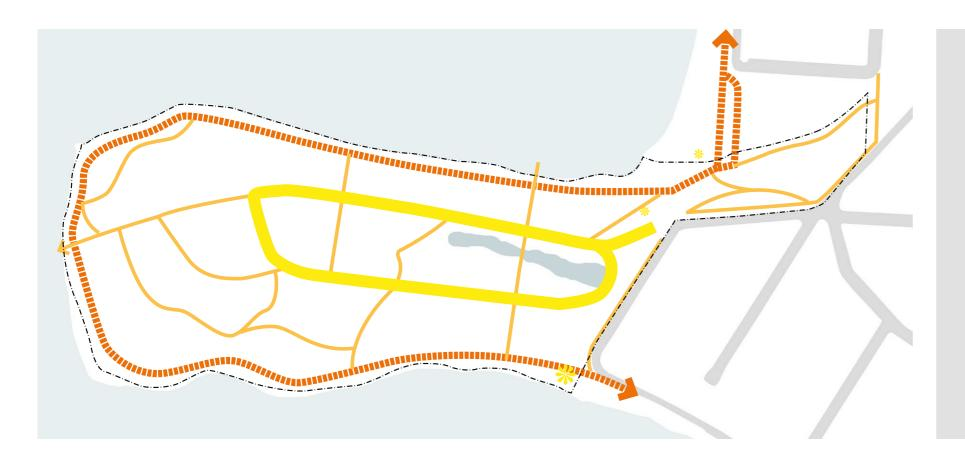
03 SITE ANALYSIS OPPORTUNITIES



KEY POSITIVES:

- Long foreshore edge
- Established tree shelter
- Central flat area
- Strong links to town centre
- Quiet green environment

IMPROVING CONNECTIVITY WITH THE TOWN CENTRE AND SURROUNDS, AND CIRCULATION WITHIN THE GARDENS



- Re-create a series of looped pathways
- Connect network of paths across peninsular
- Additional crossings of Horne Creek
- Separate cycleway along Park St
- Wide well formed aggregate paths

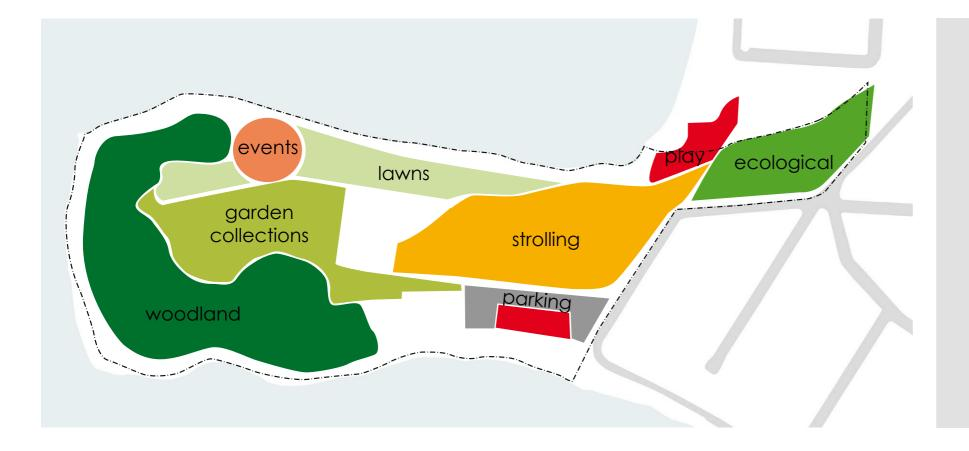








VARIETY OF ACTIVITIES WITH IMPROVED PUBLIC SAFETY AND WAY FINDING



- Comprehensive lighting plan implemented
- Re align access road
- System of directional signage
- Legible zones



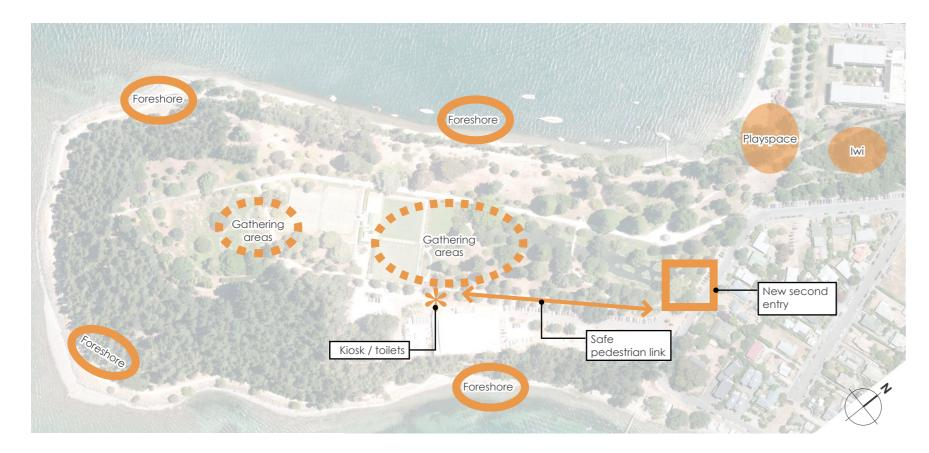






EFFICIENT USE FOR ALL USERS -

ACCOMMODATE A VARIETY OF ACTIVITIES, FACILITIES AND EVENTS
THAT CATER FOR AND ARE COMPATIBLE WITH THE PARKS PASSIVE
AND RECREATION USE TOGETHER WITH ITS COMMUNITY FOCUS AS A
PREMIER PARK



- Destination playground
- Enhance native garden with Iwi
- Engage with foreshore
- Add kiosk / toilet and info centre









ENHANCING THE ECOLOGY: PLANNING FOR NEW VEGETATION AND TREE SUCCESSION



- Create succession plan for trees
- Maintain woodland shelter belt
- Structure planting framework
- Series of theme gardens & areas









RECOGNISING THE UNIQUE HERITAGE AND SUPPORTING EXISTING FEATURES AND USES – INCLUDING EDUCATION, ACCESS AND LEASES







- Interpretive signage
- Educational facility
- Supporting existing leases
- Protect heritage structures











05

DRAFT DEVELOPMENT PLAN

EXISTING SITE



- (Woodland)
- 02) Lakeside Pathway
- 03) Disc golf area
- (04) Existing memorials

- (05) Rose Gardens
- (06) Greenhouse
- (07) Tennis Courts
- 08) Bowling & Tennis Clubrooms
- (09) Public Toilets

- 10) Leased Car park
- (1) Bowling Greens
- (12) Public Car park (35 spaces)
- (13) Croquet Lawn
- (14) Gardens Maintenance Depot
- (15) Ice Arena
- (16) Feauture Ponds
- (17) Feature Pond Bridge
- (18) Rees Memorial
- (19) Annual Bedding Display
- 20) Skate Park
- 21) Public Car Park (67 spaces)
- 22) Boat Sheds
- 23) Band Rotunda & Plaza
- 24) Car Park Entrance

- 25) Pedestrian Entrance & Gate
- (26) Main Entrance via Bridge from Marine Parade
- 27) Native Planting Area

DRAFT DEVELOPMENT PLAN **PLAN**



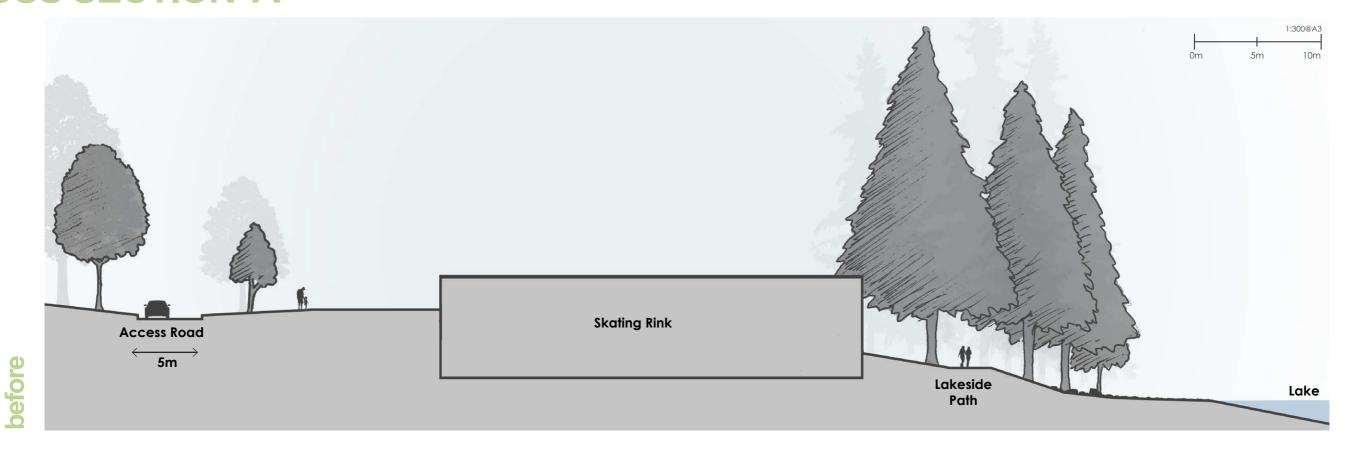
- Start of removal of selected existing trees & tree succession
- Memorial arbor
- Pedestrianisation of exiting central access
- New iSite / Public Toilets / Plaza
- Service lane / access to bowls & overflow parking
- New seating and steps down to lakeside pathway
- New display gardens eastern side of pond
- Upgraded playspace under way
- Cycle link
- Relocation of car park entrance
- New entry arch and entry feature
- Removal of tall Douglas Fir between Novotel & Park St, with native planting & Iwi installation
- (Start of Successional Planting to remove Douglas Fir)
- (02) Native Succession Planting & Gardens
- 03 Lakeside Pathway mainly existing with some upgrades to western sections
- (04) Existing Lookout Points
- 05) Possible Icoation for sound shell
- 66 Existing Memorials & New Memorial Arbor
- (07) Existing Rose Gardens
- (08) Tennis Courts
- (09) Bowls & Overflow Parking
- (10) Bowling & Tennis Clubrooms
- (11) Bowling Greens

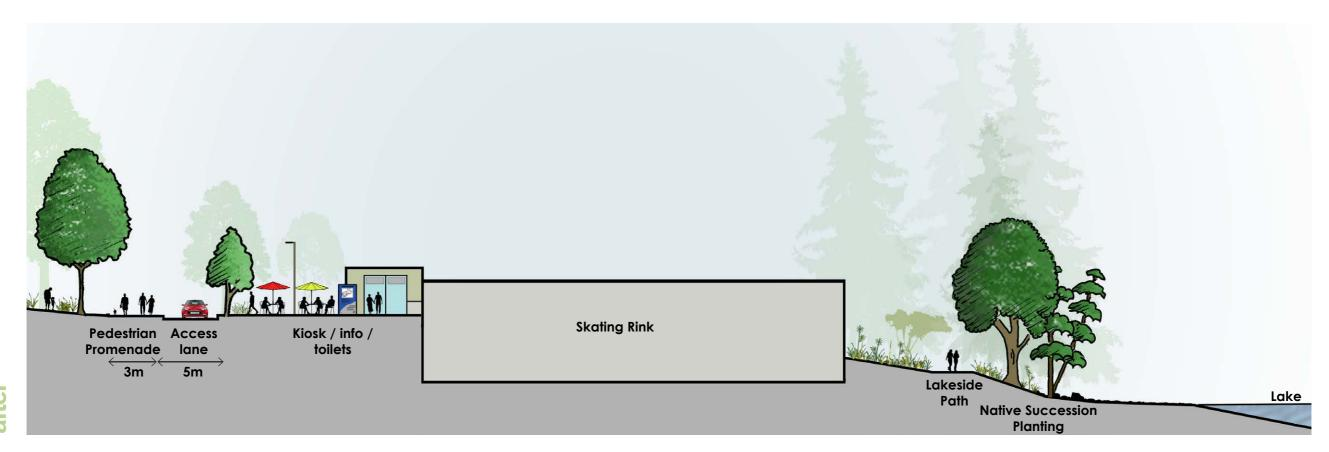
- (13) Ice Arena
- (14) Info / Kiosk, Plaza Space & Seating
- (15) New public toilets
- (16) Display Gardens
- (17) New Steps / Access

- (19) Rees Memorial
- (20) Annual Bedding Displays
- (21) Band Rotunda
- (22) Pedestrian Entrance & Gate
- (23) Main Entrance via Bridge from Marine Parade
- (24) Upgraded / New Playground

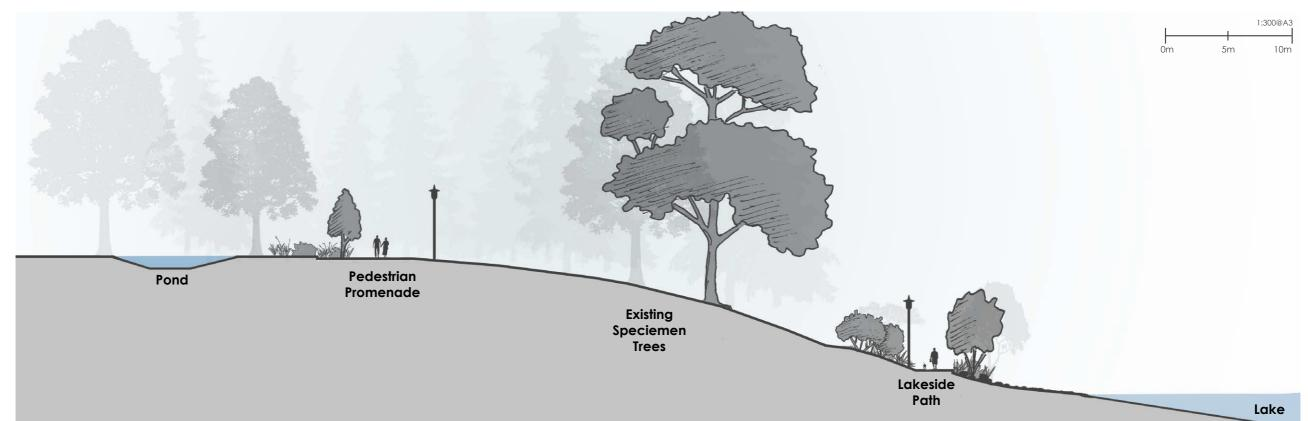
- (25) New Pedestrian Entry Arch
- (26) Public Car Park (67 spaces)
- (27) Skate Park
- (28) Boat Sheds (29) Removal of large Douglas Fir
- (30) Native Planting & Iwi Installation

DRAFT DEVELOPMENT PLAN CROSS SECTION A

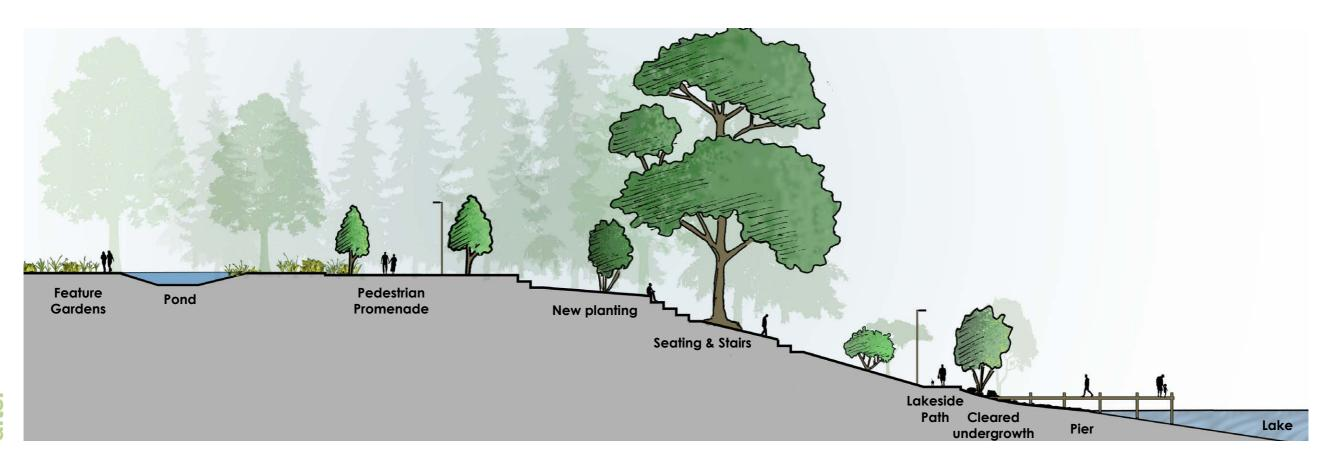




DRAFT DEVELOPMENT PLAN CROSS SECTION B







05

DRAFT DEVELOPMENT PLAN PERSPECTIVE 1 - Overall View





