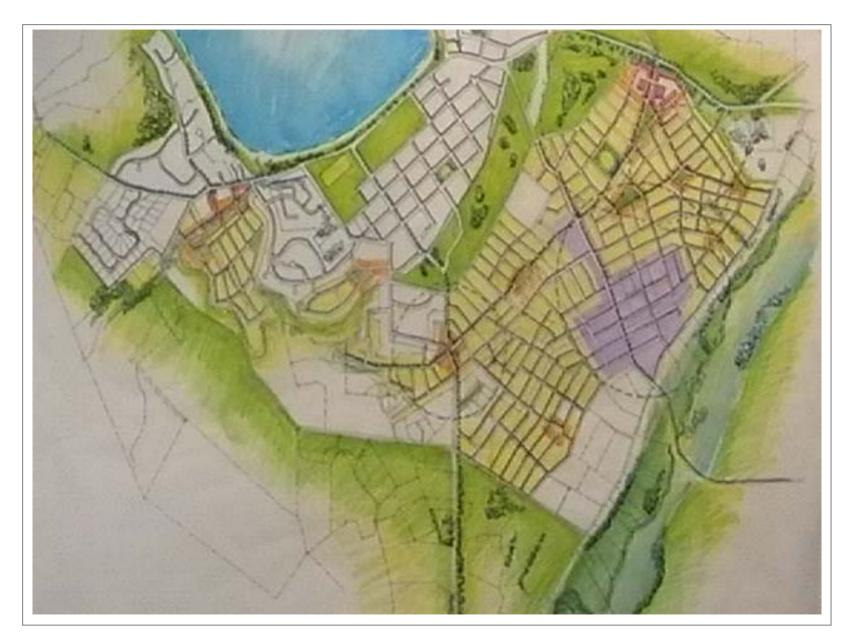
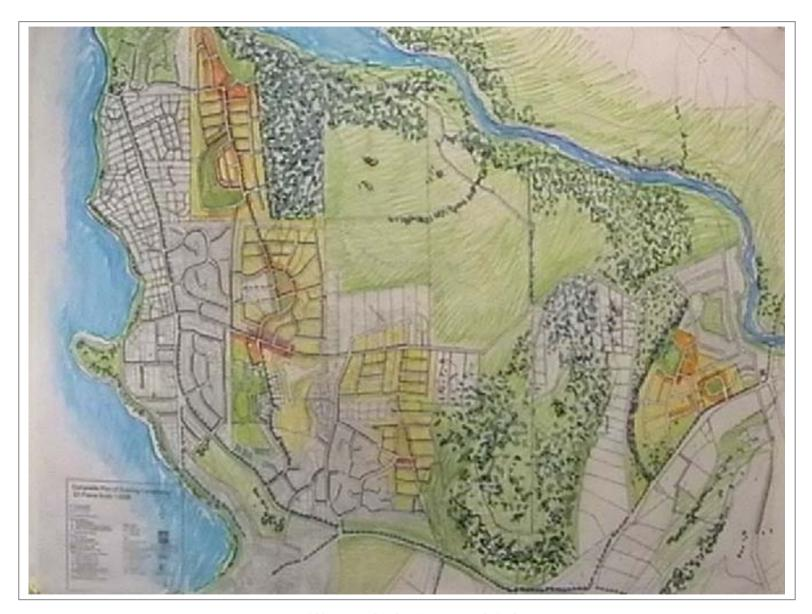


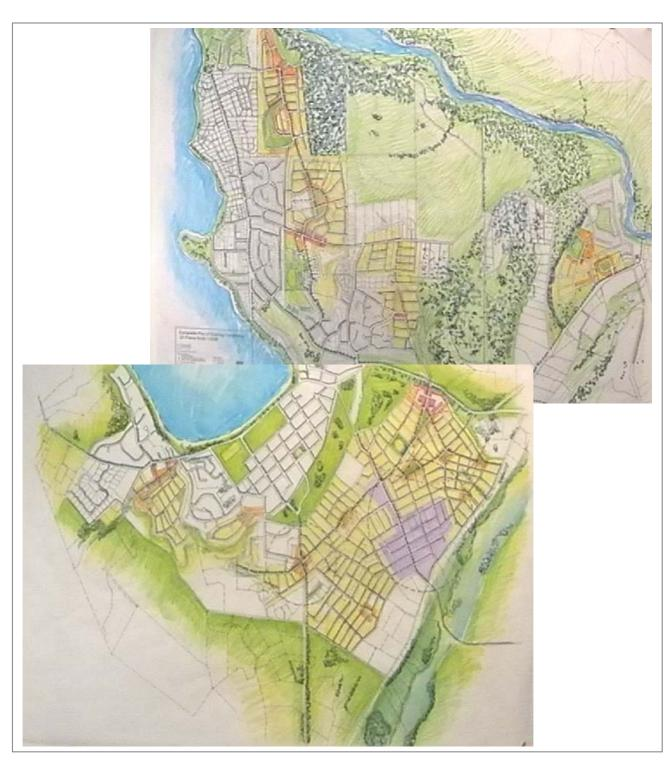
(A) PROPOSED ZONING



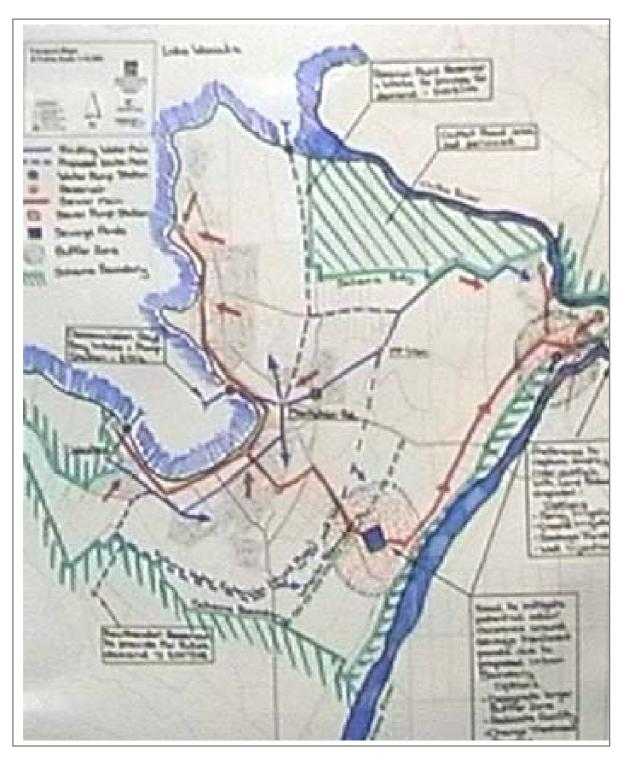
(B) NEW GROWTH AREAS (SOUTH)



(C) NEW GROWTH AREAS (NORTH)



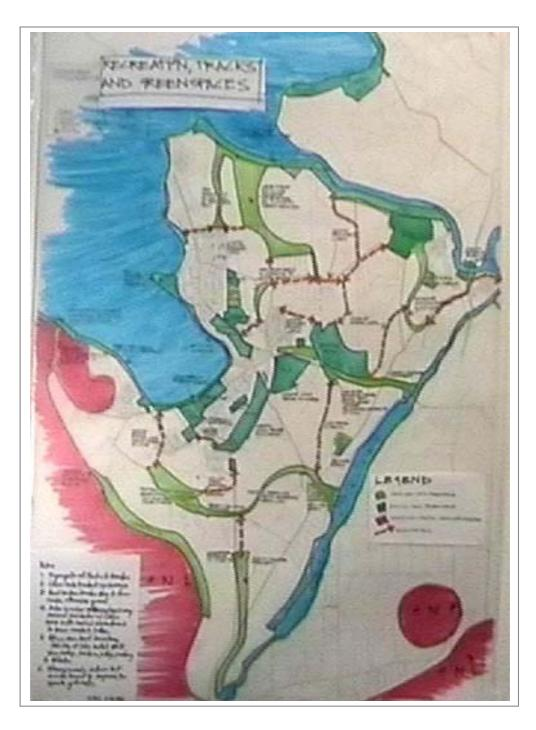
(D) NEW GROWTH AREAS



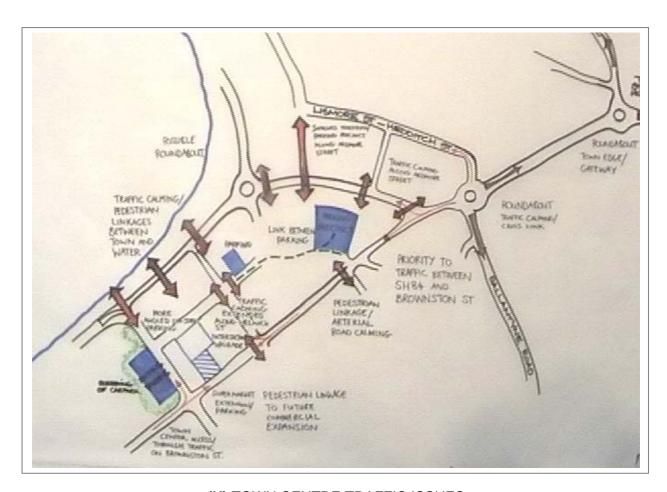
(E) INFRASTRUCTURE DEVELOPMENT



**(F)** LANDSCAPE SENSITIVITY (Within Visual Amenity Landscape Zone)



(G) VEGETATION RESERVES AND TRACKS



(H) TOWN CENTRE TRAFFIC ISSUES