Frankton-Ladies Mile Highway Transit Corridor (Single Node)



Saddleback

Frankton-Ladies Mile Highway Transit Corridor (Multiple Nodes)





The Ferry Hotel & Old Shotover Bridge

PART 5

HISTORIC HERITAGE 26

26.2.2 Description of listed Heritage Features Categories 1-3

> Category 1 Category 1 Heritage Features warrant the highest level of protection as they are very significant nationally or regionally. Category 1 shall include all

places of the highest historical or cultural heritage significance including, but not limited to, all features in Category 1 of the Heritage New Zealand 'New Zealand Heritage List/ Rarangi Kohero'.

Category 2

Category 2 Heritage Features warrant permanent protection because they are very significant to the District and/or locally.

Category 3

Category 3 Heritage Features are significant to the District and/or locally and their retention is warranted. The Council will be more flexible regarding significant alterations to heritage features in this Category. Category 3 shall include all other places of special historical or cultural value.



Original location - Old School Road

Ferry Hotel Reference #92 Category 2

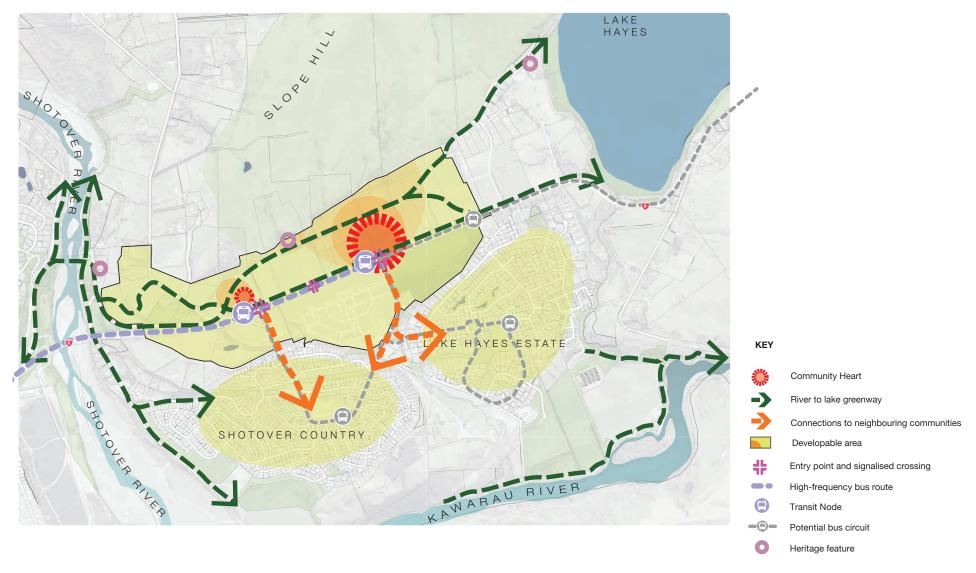
1915 - Relocated



Old Shotover Bridge Reference #222 **Category 3**



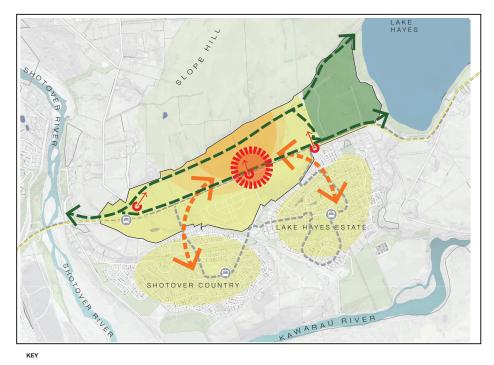
Alternate Concept Diagram





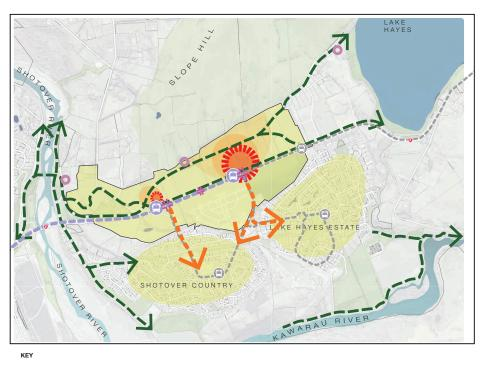
Comparison of Conceptual Approach's

Current





Proposed

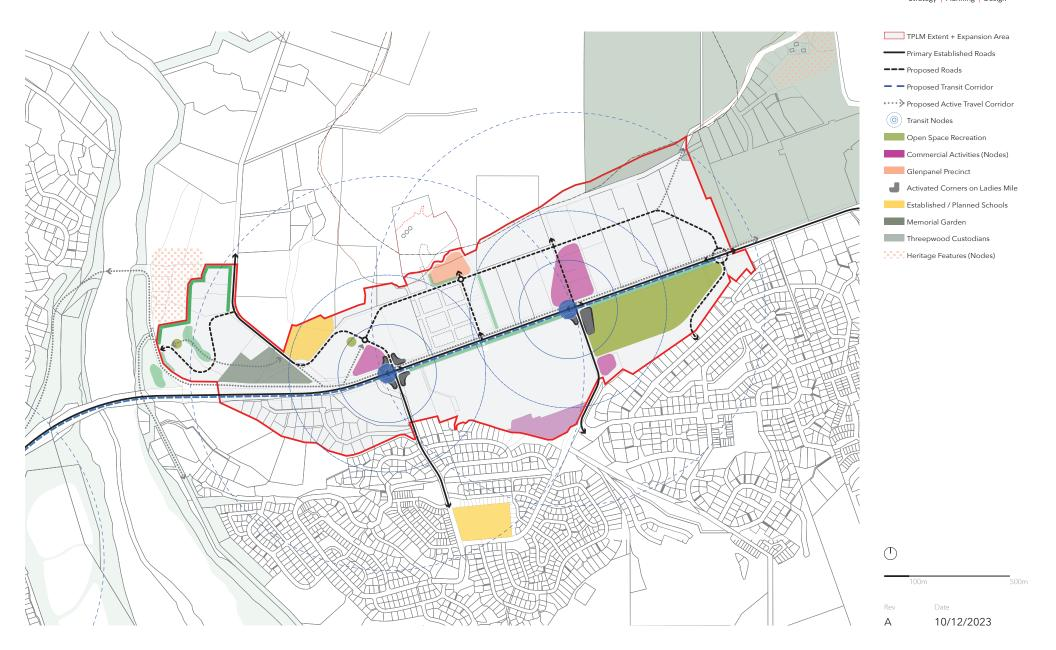






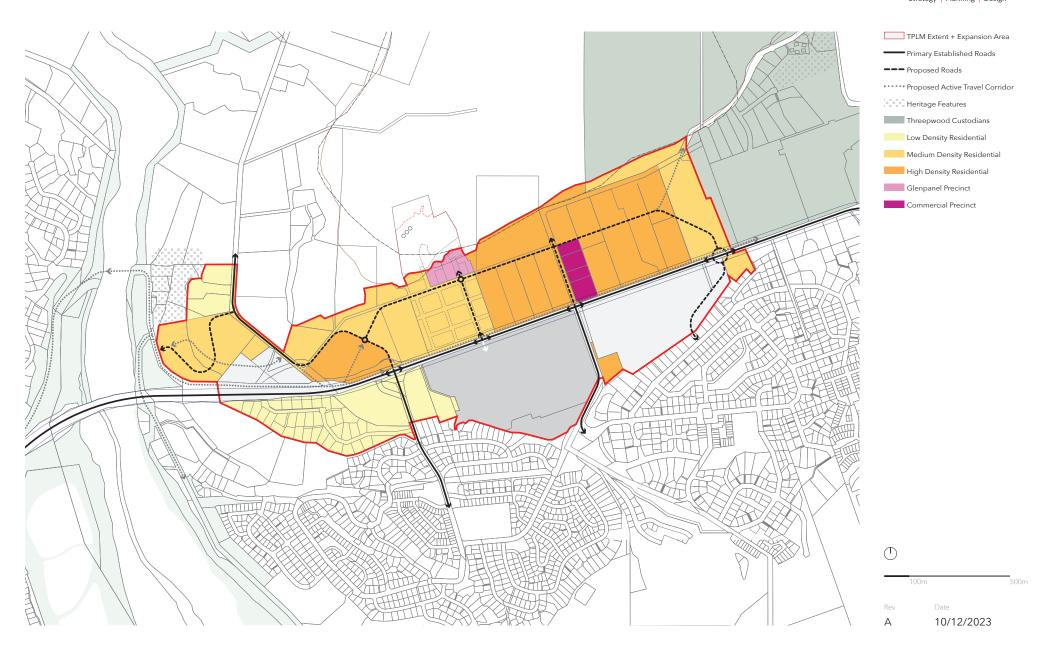
TPLM Structure Plan with Expansion Area





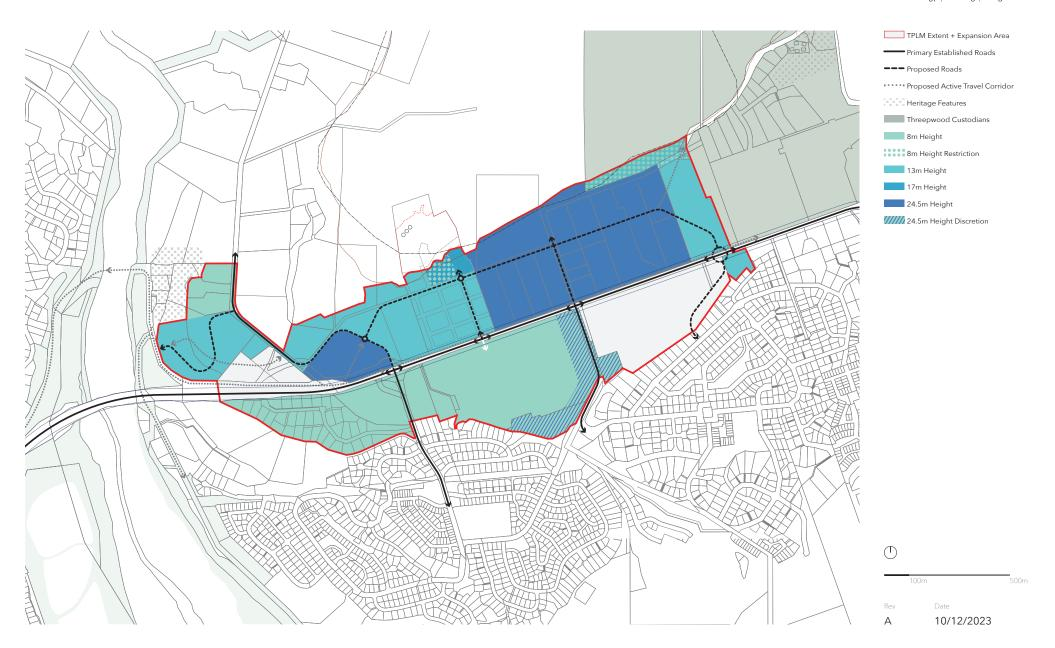
TPLM Zone Plan with Expansion Area





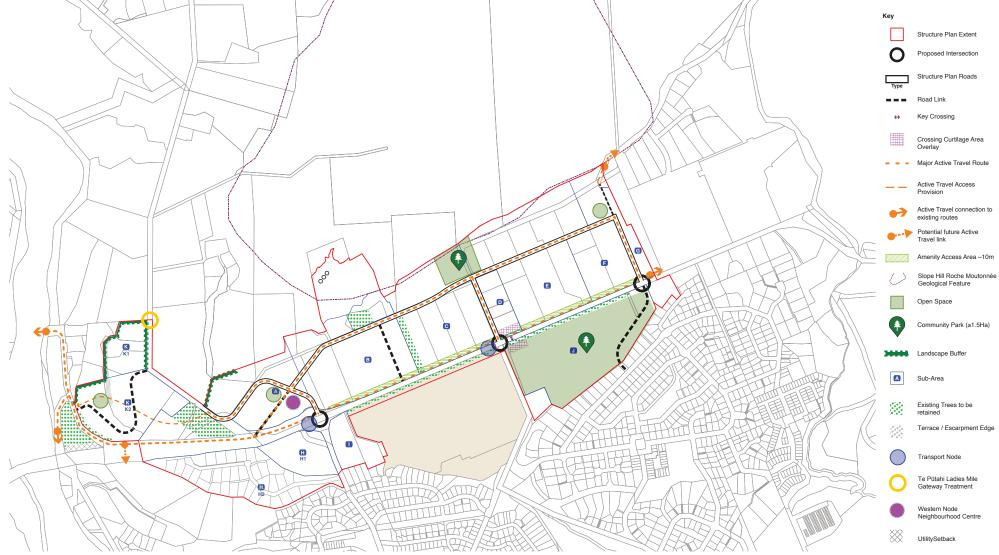
TPLM Height Plan with Expansion Area



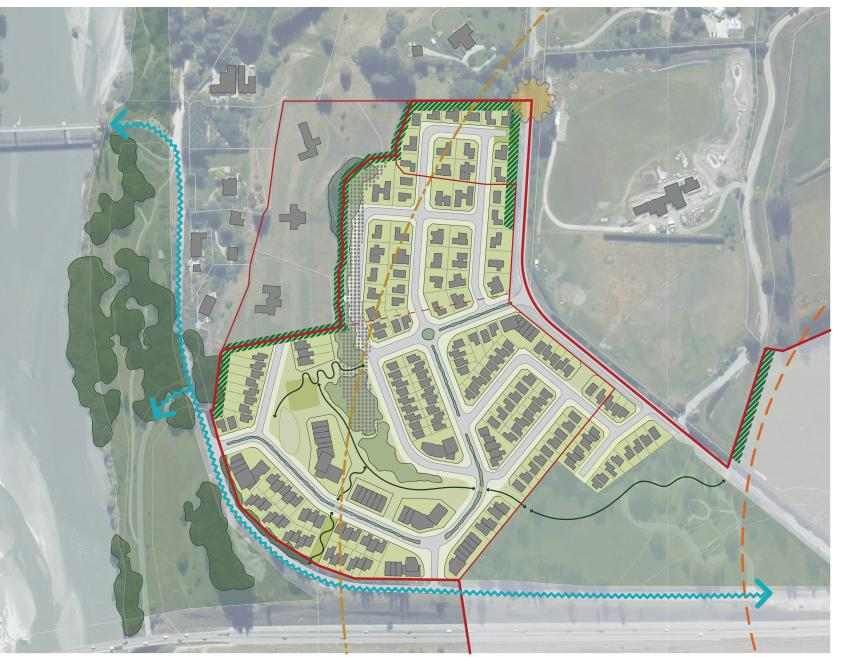


Te Pūtahi Ladies Mile Zoning Plan (AHFT and GPLP Relief Sought) 1:10,000 @ A3 1:5,000 @ A1 Key Urban Growth Boundary Extension Building Restriction Area Te Pütahi Ladies Mile Zone Precinct HDR High Density Residential MDR Medium Density Residential LDR Low Density Residential **Glenpanel Precinct** Commercial Precinct MDR PRECINCT **Neighbourhood Centre Precinct** Open Space Precinct HDR PRECINCT Lower Density Suburban Residential Zone Unformed Legal Road LDR PRECINCT

Te Pūtahi Ladies Mile Structure Plan - General (AHFT and GPLP Relief Sought) 1:10,000 @ A3 1:5,000 @ A1 Structure Plan Extent Proposed Intersection Structure Plan Roads Road Link Crossing Curtilage Area Overlay Active Travel Access existing routes Potential future Active Geological Feature Open Space • Landscape Buffer



Te Pūtahi Ladies Mile Structure Plan - Building Heights (AHFT and GPLP Relief Sought) 1:10,000 @ A3 1:5,000 @ A1 ■ Structure Plan Extent 8m maximum min. 2 storey overlay max. 3 storey overlay 17m maximum (8m max. within curtilage) 24.5m maximum (max. 6 storey) Slope Hill Roche Moutonnée Geological Feature



LEGEND

Subject Site

TPLM Structure Plan Area

Public Open Space (QLDC)

Landscape Buffer

Existing Landscaping

!!!!!!! Terrace / Escarpment Edge

Multi-Modal / Pedestrian Connections

TPLM Urban Gateway Treatment

Local Reserve

Potential Landscape Treatment

Potential Built-Form Outcomes

Indicative Transport (Bus) Catchment 200, 400, 800m radius

Active Travel Network (Existing)

AHFT Relief Sought

SCALE (A3) 1:2,500 0 10

Spence Park | Attachment to UD Evidence

Anna Hutchinson Family Trust (AHFT)

JOB NO 2210-002 STATUS Client Issue

DRAWING NO 202

DATE 9/12/23

Saddleback Strategy | Planning | Design