


APPENDIX 7: Site Context and Viewpoint Location Plan.

Viewpoint locations 1 - 8 are locations from which photographs have been taken to illustrate points made in the report. All panorama photographs have been taken using a 50mm fixed focal length and approximate the human field of view, being 124 degrees horizontally and 55 degrees vertically. On this plan and on the digital **Vivian+espie** images of Appendix 8, the footprint of the proposed MCSSZ is shown using three colours green, blue and red, as outlined on the legend above.





Panorama Photograph 1 was taken on the 26th of October 2016.



Digital Image 1.

APPENDIX 8: Viewpoint Location 1


Located on Cardona Valley Road, approximately 900m north of the Cardona Distillary access way.

The digital images of Appendix 8 are produced using Google Earth Professional. The footprint of the proposed zone has been draped accurately into the digital model and uses the three colours as set out on Appendix 7. The model does not include vegetation and landform has been modelled based on 20 metre contour intervals. As such, these digital models images should be considered approximate.





Panorama Photograph 2 was taken on the 26th of October 2016.



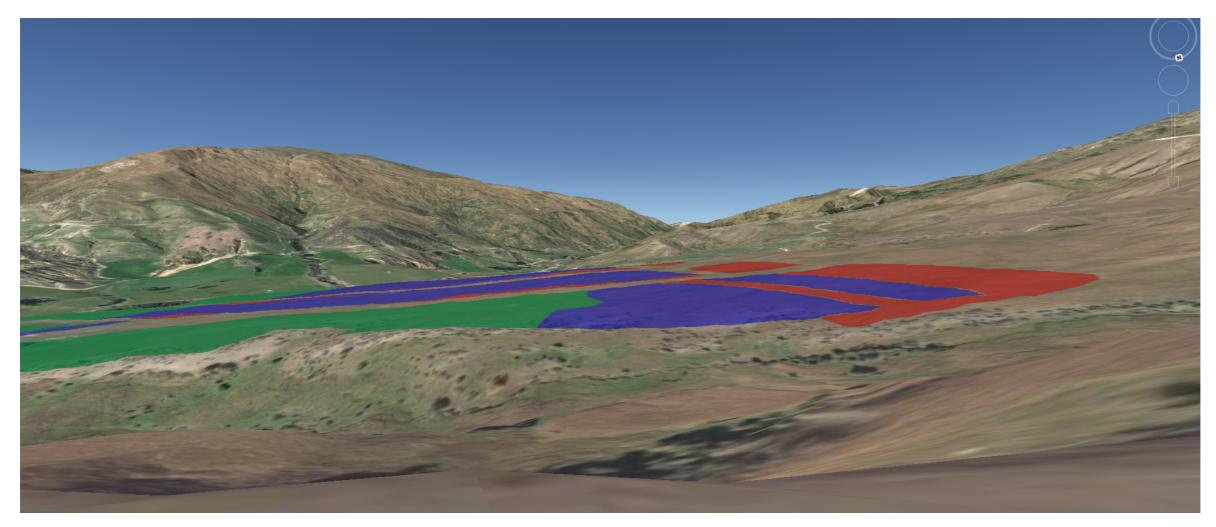
Digital Image 2.

APPENDIX 8: Viewpoint Location 2 Located on Cardrona Valley Road, adjacent to the Cardrona Valley Road and Rivergold Way intersection.





Panorama Photograph 3 was taken on the 7th of October 2016.



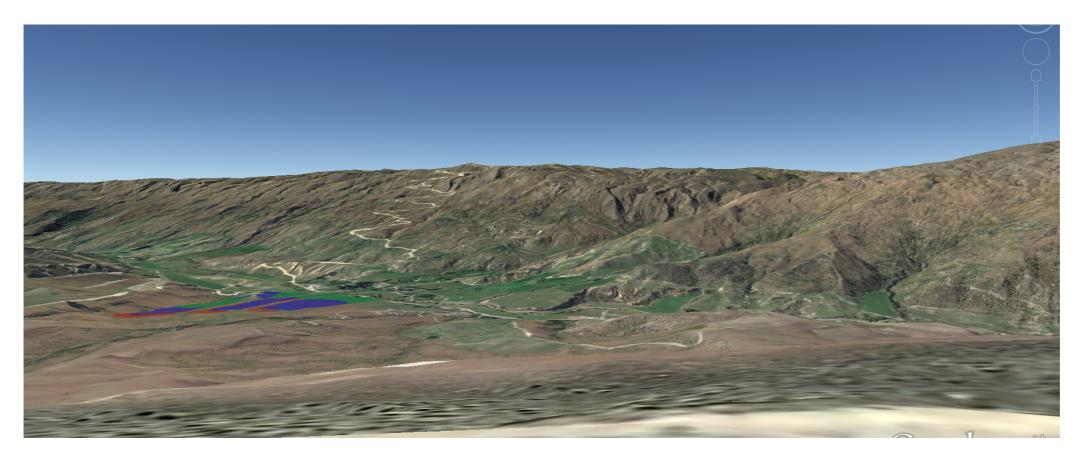
Digital Image 3.

APPENDIX 8: Viewpoint Location 3 Located on the Cardrona Alpine Resort Road east of a mature group of conifers trees and at an approximate elevation of 620 metres above sea level.





Panorama Photograph 4 was taken on the 7th of October 2016.

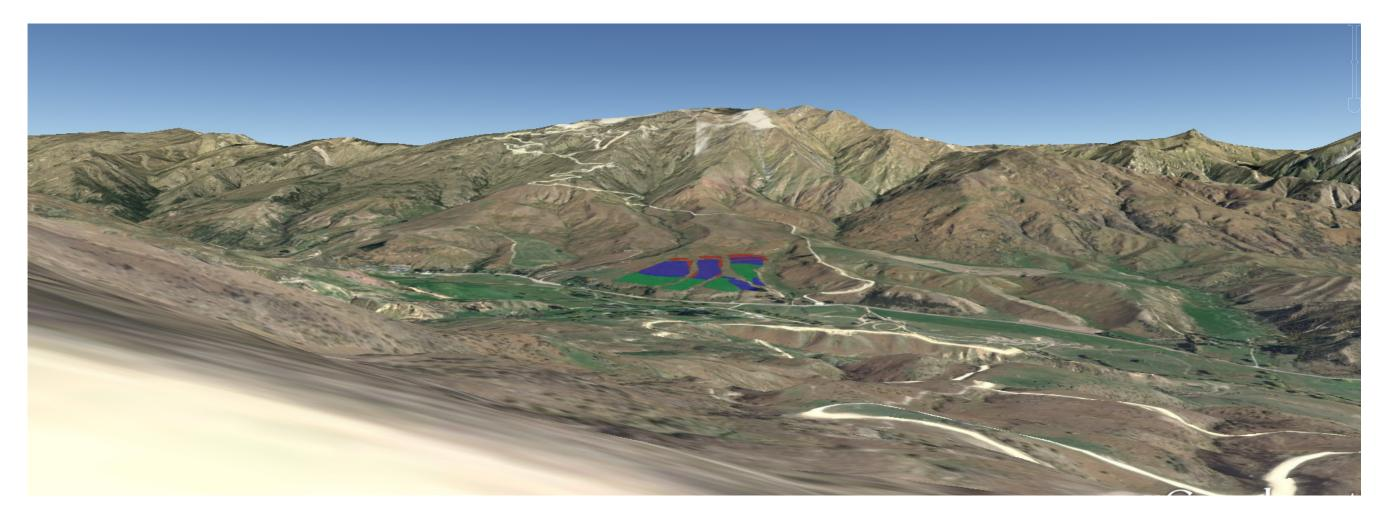


Digital Image 4.






Panorama Photograph 5 was taken on the 7th of October 2016.




Digital Image 5.

APPENDIX 8: Viewpoint Location 5 Located on the Snowfarm Road at an approximate elevation of 1070 metres above sea level.





Panorama Photograph 6 was taken on the 26th of October 2016.



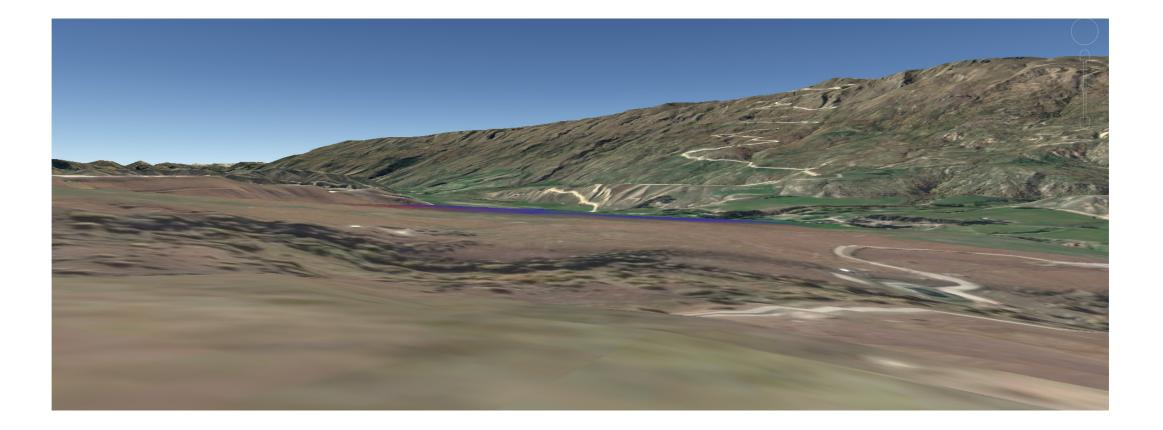
Digital Image 6.

APPENDIX 8: Viewpoint Location 6 Located halfway along an unnamed public road accessed off Tuohys Gully Road.





Panorama Photograph 7 was taken during the month of July 2009.



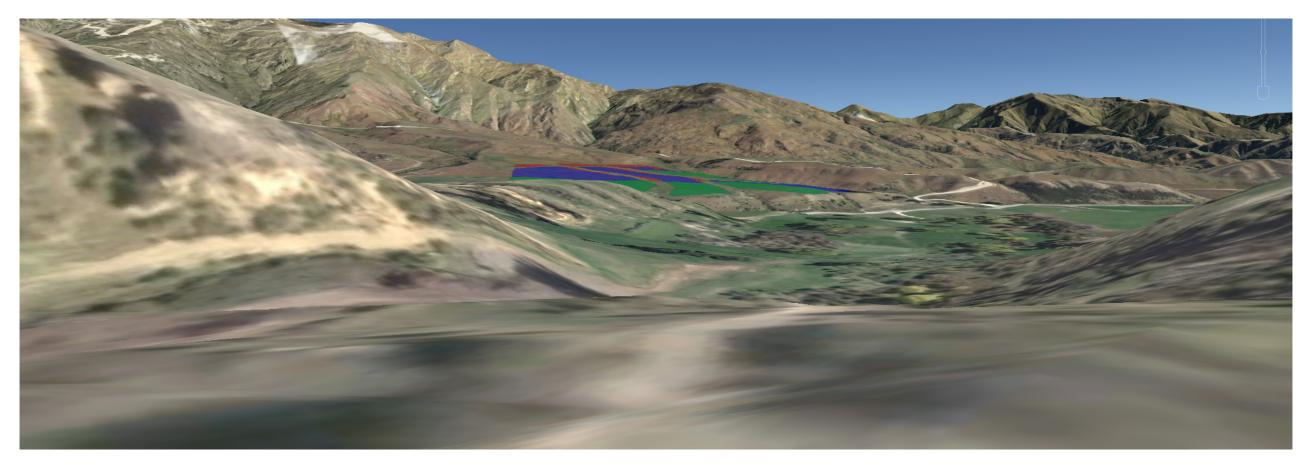
Digital Image 7.

APPENDIX 8: Viewpoint Location 7 Located adjacent to the Roberts dwelling at 10 Curtis Road, Cardrona.





Panorama Photograph 8 was taken on the 26th of October 2016.



Digital Image 8.

APPENDIX 8: Viewpoint Location 8 Located on the lower part of the Roaring Meg Pack Track, approximately 910m from the public carpark accessed from Tuohys Gully Road.

