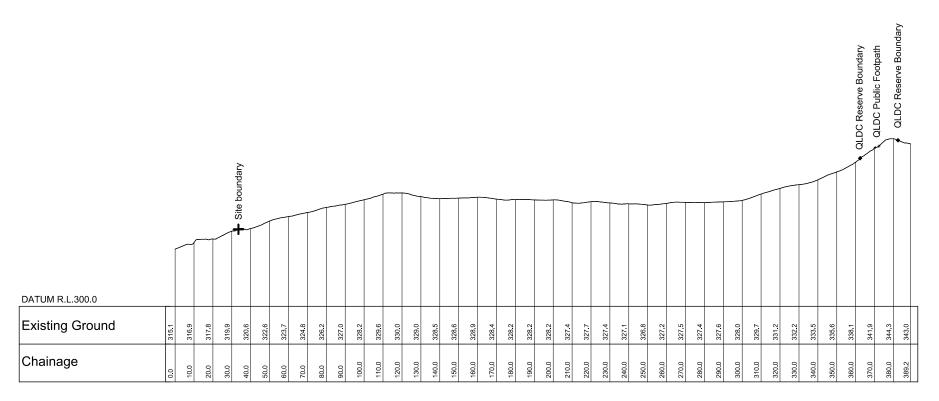
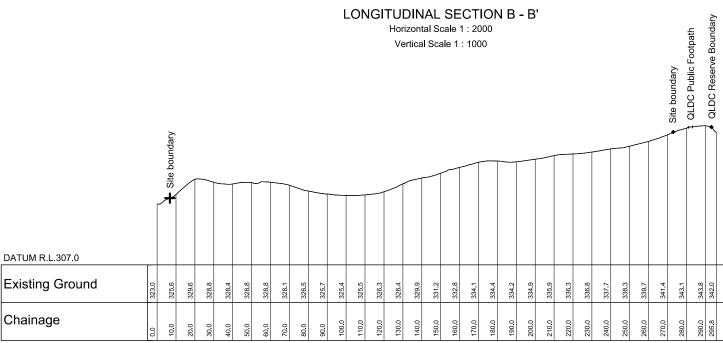


#### LONGITUDINAL SECTION A - A'

Horizontal Scale 1 : 2000 Vertical Scale 1 : 1000





## LONGITUDINAL SECTION C - C'

Horizontal Scale 1 : 2000 Vertical Scale 1 : 1000

| REVISION | DESCRIPTION                      | DATE     |
|----------|----------------------------------|----------|
| Α        | ORIGINAL ISSUE                   | 29/09/16 |
| В        | SHEET ADDED                      | 07/10/16 |
| С        | SHEETS ADDED, 3 x SECTIONS ADDED | 10/10/16 |
| D        | RECESSION PLANE ADDED            | 17/10/16 |
|          |                                  |          |
|          |                                  |          |

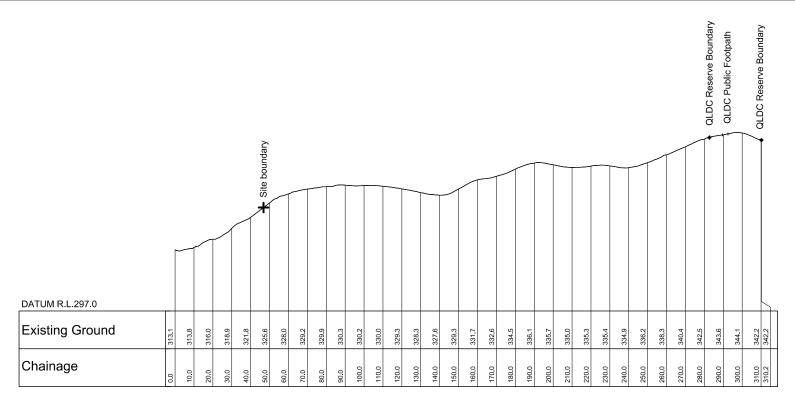




Existing Ground Levels Long-sections


A Project By:
UNIVERSAL DEVELOPMENTS

As Shown @ @ A3



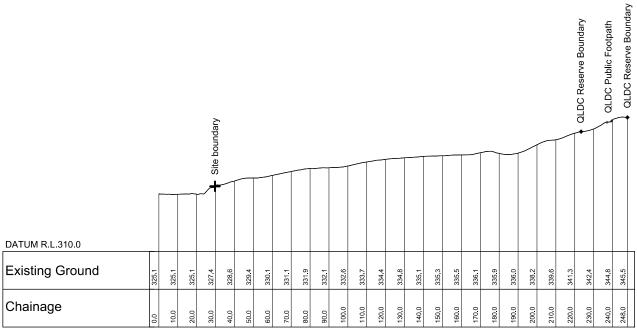
#### LONGITUDINAL SECTION D - D'

Horizontal Scale 1 : 2000 Vertical Scale 1 : 1000



### LONGITUDINAL SECTION E - E'

Horizontal Scale 1 : 2000 Vertical Scale 1 : 1000



# LONGITUDINAL SECTION F - F'

Horizontal Scale 1 : 2000 Vertical Scale 1 : 1000

| REVISION | DESCRIPTION                      | DATE     |
|----------|----------------------------------|----------|
| Α        | ORIGINAL ISSUE                   | 29/09/16 |
| В        | SHEET ADDED                      | 07/10/16 |
| С        | SHEETS ADDED, 3 x SECTIONS ADDED | 10/10/16 |
| D        | RECESSION PLANE ADDED            | 17/10/16 |
|          |                                  |          |
|          |                                  |          |





Existing Ground Levels Long-sections

A Project By:
UNIVERSAL DEVELOPMENTS

As Shown @ @ A3

Lindis Peak 2000

LEVEL IN TERMS OF MSL
ORIGIN OIT 1 DP 447560 RL = 310.19

PRAWING REFERENCE REVISION

Level 2 Brownston House, 21 Brownston St., Wanaka, Ph: (03) 443 5577, Email: contact@southernland.co.nz, www.southernland.co.nz, www.southernland.co.nz

Any person using Southern Land drawings and other data accepts the risk of: using the drawings and other data in electronic form without requesting and checking them for accuracy against the original hard copy versions or with Southern Land directly and ensuring the information is the most recent issue. If this plan is being used for resource consent purposes then areas and dimensions should be considered indicative and subject to final Land Transfer Survey. As areas and dimensions may vary upon survey it should not be attached to sale & purchase agreements without an appropriate condition to cover such variations.

CSNZ THE CONSULTING SURVEYORS OF NEW ZEALAND

