# 26 Historic Heritage

## This table identifies provisions subject to and consequentially affected by appeals:

Provision Subject To Appeal (identified in red text in the relevant chapter/s)	Appellant Court Number	Consequentially Affected Provisions
Section 26.2.1	Real Journeys Limited ENV-2018-CHC-131	
	Heritage New Zealand Pouhere Taonga ENV-2018-CHC-070	
	Consent Order issued	
Policy 26.3.2.1.d	Real Journeys Limited ENV-2018-CHC-131	Rule 26.5.2
	Consent Order issued	
Policy 26.3.3.1	Heritage New Zealand Pouhere Taonga ENV-2018-CHC-070	
	Consent Order issued	
Policy 26.3.4.5	New Zealand Tungsten Mining Limited ENV-2018-CHC-151	
	(consent order issued)	
Rule 26.5.8	Real Journeys Limited ENV-2018-CHC-131	Policy 26.3.1.4, Section 26.8.1
	Consent Order issued	
Section 26.8 (Reference No 67)	Heritage New Zealand Pouhere Taonga ENV-2018-CHC-070	
	Consent Order issued	
Rule 26.10.9.1	New Zealand Tungsten Mining Limited ENV-2018-CHC-151	Section 26.10.8
	(consent order issued)	
Rule 26.10.9.2	New Zealand Tungsten Mining Limited ENV 2018 CHC 151	Section 26.10.8
	(consent order issued)	
Rule 26.10.9.3	New Zealand Tungsten Mining Limited ENV-2018-CHC-151 (consent order issued)	Section 26.10.8

## This table identifies new provisions sought to be added:

Appellant Court Number	Provision/s Sought to be Added into Chapter 26
Heritage New Zealand	The following heritage features be reinstated into the Plan in Schedule 26.8:
Pouhere Taonga ENV-2018-CHC-070	700 Māori Ti Pits and paved area. Between Dart Bridge and Kowhai Creek true right bank of Dart River below road
Consent Order issued	705 Sawmill Settlements Turners Creek - Kinloch Road Mill Creek
	706 Suspended Pipe Syphon in Stoney Creek
	707 Mining Tunnel Oxenbridge Tunnel
	708 Lime Kilns and Manager's residence Bobs Cove

	709 Gold Mining - All relics in Twelve Mile Creek
	710 Arrowtown Chinese Settlement
Heritage New Zealand Pouhere Taonga ENV 2018 CHC 070  Consent Order issued	Include the following legal description for the Heritage Feature 705 (Sawmill Settlements Turners Creek - Kinloch Road Mill Creek:  Pt Recreation Reserve C, Blk II Upper Wakatipu SD (NZ Gazette 1891 p.790 ), Otago Land District
Heritage New Zealand	The following heritage features be included in Schedule 26.8:
Pouhere Taonga ENV 2018 CHC 070  Consent Order issued	Description: Wong Gong's Terrace Historic Area     Legal Description: Pt Run 27 (CT OTA2/1228)     HNZ Cat/No: Historic Area/7549
	Description: Sew Hoy's Big Beach Claim Historic Area
	Legal Description: Legal River HNZ Cat/No: Historic Area/7545
Heritage New Zealand Pouhere Taonga ENV-2018-CHC-070	In Section 26.8 (Ref No 34), include the following in the HNZ Cat/No. column: 2 / 5603 & 5604
Consent Order issued	
Heritage New Zealand Pouhere Taonga ENV-2018-CHC-070	In Section 26.8 (Ref No 87), include the following in the HNZ Cat/No. column: 2/2339
Consent Order issued	
Heritage New Zealand Pouhere Taonga ENV-2018-CHC-070	In Section 26.8 (Ref No 140), include the following in the HNZ Cat/No. column: 1 / 5601
Consent Order issued	
Heritage New Zealand Pouhere Taonga ENV-2018-CHC-070	Amend the reference to the Schedule 26.8 to be consistent and correct throughout the plan.
Consent Order issued	

## 26.1 Purpose

The purpose of this chapter is to promote the sustainable management of the District's historic heritage<sup>1</sup> features. These features are an important part of the amenity and character of our natural, physical and cultural heritage. Protecting these helps retain the District's character, history, and sense of place. This will be achieved by identifying and recognising heritage values, which can then be offered protection through the Plan.

This chapter contains objectives, policies and rules relating to:

- a. the Inventory of Listed Heritage Features (26.8), which includes all listed buildings, structures, and other features;
- b. heritage Precincts;
- c. heritage Overlay Areas.

<sup>&</sup>lt;sup>1</sup> Sec 2A RMA

## 26.2 Identification and Protection

#### 26.2.1 Categorisation and future listing

The District's most significant known listed heritage features are represented in the Inventory of Listed Heritage Features (26.8). Although they all have heritage value, they are categorised according to their relative level of importance which allows different levels of regulatory protection to be applied. For listed heritage features there are three categories: 1 to 3, with Category 1 being the most significant.

Queenstown Lakes District Council acknowledges that the Inventory represents an identification and categorisation of listed heritage features at the time this plan was reviewed and may subsequently change. Nominations for inclusions, removals or amendments to categories for individual features will be considered, but should contain sufficiently detailed and robust reports in line with assessments that the Council uses. Evidence that affected owners have been informed and consulted should be provided and:

- a. for heritage precincts and Heritage Overlay Areas, a report from a person with relevant qualifications and/or experience in heritage conservation or landscape architecture or a person with demonstrated experience as an adviser or manager on projects involving heritage precincts or areas, is recommended. These may include site specific reports from government bodies with a remit for heritage, such as Heritage New Zealand Pouhere Taonga and the Department of Conservation;
- b. for individual buildings and structures, a report from a person with relevant qualifications and/or experience in heritage conservation, using the Council's criteria, and for Category 1 features, a Conservation Plan is encouraged. Any Conservation Plan shall be prepared in accordance with Heritage New Zealand's Best Practice guidelines;
- c. for sites that require the use of archaeological methods, a detailed assessment by a person with relevant qualifications and/or experience in archaeology.

Section 26.2.1 and relief sought	Appellant Court Number	Consequentially Affected Provisions
Amend section 26.2.1 to delete requirement for "a report from an appropriately qualified and experienced conservation / landscape architect" or amend provision to clarify precisely what an	Real Journeys Limited ENV-2018-CHC-131	
"appropriately qualified and experienced conservation / landscape architect" entails.	Consent Order issued	
Amend section 26.2.1(c):	Heritage New Zealand	
for individual buildings and structures, a report from a suitably	Pouhere Taonga	
qualified conservation architect, using the Council's criteria, and	ENV-2018-CHC-070	
for Category 1 features, a Conservation Plan is encouraged. Any		
Conservation Plan shall be prepared in accordance with heritage	Consent Order issued	
New Zealand's Best Practice guidelines;		

#### 26.2.2 Description of listed Heritage Features Categories 1 – 3

- Category 1 Heritage Features warrant the highest level of protection as they are very significant nationally or regionally. Category 1 shall include all places of the highest historical or cultural heritage significance including, but not limited to, all features in Category 1 of the Heritage New Zealand 'New Zealand Heritage List/ Rarangi Kohero'.
- Category 2 Category 2 Heritage Features warrant permanent protection because they are very significant to the District and/or locally.

## **HISTORIC HERITAGE 26**

Category 3 Category 3 Heritage Features are significant to the District and/or locally and their retention is warranted. The Council will be more flexible regarding significant alterations to heritage features in this Category. Category 3 shall include all other places of special historical or cultural value.

#### 26.2.3 Evaluation

Development affecting historic heritage can be a complex matter because of the sensitivity of the values associated with them. The evaluation criteria contained in this section 26.6.1 of this chapter shall form the basis of any 'Assessment of Effects' on activities affecting heritage features. Early consultation on development proposals is recommended with heritage professionals, Heritage New Zealand and community heritage groups, before the design stage.

#### 26.2.4 Archaeology Alert Layer

The HNZPTA 2014 makes it unlawful to destroy or modify the whole or part of an archaeological site without the prior authority of Heritage New Zealand. This is a separate statutory process to obtaining any resource consents required under this District Plan, but is an important step for applicants to consider when preparing a resource consent application which might affect an archaeological site. An archaeological site is defined in the HNZPTA 2014 and is also included in the list of definitions under Section 26.6.

Given the large number of archaeological sites within the District, they are not shown on the District Plan web mapping application. However to assist prospective applicants, an alert layer is maintained by the Council which identifies particularly significant groups of sites or significant sites of unknown extent. This layer is for information purposes only, and users of the Plan are recommended to undertake early consultation with Heritage New Zealand.

This alert layer does not necessarily contain all archaeological sites but is intended to provide applicants with an easily accessible means of undertaking an initial check of the subject site. The alert layer will be updated as new information is made available to the Council. It does not form part of the District Plan web mapping application.

### 26.3 Objectives and Policies

26.3.1 Objective - The District's historic heritage is recognised, protected, maintained and enhanced.

#### **Policies**

- 26.3.1.1 Ensure historic heritage features within the District that warrant protection are recognised in the Inventory of Listed Features (26.8).
- 26.3.1.2 To enhance historic heritage through:
  - a. increasing the knowledge and understanding of heritage values;
  - b. providing for the enhancement of heritage values through works which increase the resilience of heritage features by way of repairs and upgrades to meet building and safety standards, subject to these works being undertaken in a manner which respects heritage values and where possible retains original heritage fabric or utilises the same or similar materials.
- 26.3.1.3 Protect historic heritage values while managing the adverse effects of land use, subdivision and development, including cumulative effects, taking into account the significance of the heritage feature, area or precinct.

- 26.3.1.4 Where activities are proposed within the setting or extent of place of a listed heritage feature, to protect the heritage significance of that feature by ensuring that:
  - a. the form, scale and proportion of the development, and the proposed materials, do not detract from the listed heritage feature located within the setting or extent of place;
  - b. the location of development does not detract from the relationship that exists between the listed heritage feature and the setting or extent of place, in terms of the values identified for that feature;
  - existing views of the listed heritage feature from adjoining public places, or publicly accessible places within the setting or extent of place, are maintained as far as is practicable;
  - d. hazard mitigation activities and network utilities are located, designed, or screened to be as unobtrusive as possible.
- 26.3.1.5 Avoid the total demolition, or relocation beyond the site, of Category 1 heritage features.
- 26.3.1.6 Discourage the total demolition of Category 2 heritage features, or the partial demolition of Category 1 and Category 2 heritage features, unless evidence is provided which demonstrates that:
  - a. other reasonable alternatives have been shown to be impractical;
  - b. there is a significant risk to public safety or property if the feature or part of it is retained;
  - c. the heritage feature is unable to serve a productive use or its retention would impose an unreasonable financial burden on the building owner.
- 26.3.1.7 Protect archaeological and historic heritage values of listed archaeological sites while managing the adverse effects of land use and development, including cumulative effects.
- 26.3.1.8 Promote the retention of Category 3 heritage features, or where the partial demolition of a Category 3 heritage feature is proposed, reduce adverse effects on its overall heritage values.
- 26.3.1.9 Discourage the relocation of Category 2 heritage features beyond the site, or within the site, unless evidence is provided which demonstrates that;
  - a. relocation is necessary to facilitate the ongoing use or protection of the heritage feature(s), or to ensure public safety;
  - b. measures are in place to minimise the risk of damage to the heritage feature;
  - c. the heritage values of the heritage feature(s) in its new location are not significantly diminished.
- 26.3.1.10 Where the relocation of Category 3 heritage features either beyond or within the site is proposed, to have regard to:
  - a. the ongoing use or protection of the heritage feature, or to ensure public safety;
  - b. measures to minimise the risk of damage to the heritage feature;
  - c. the heritage values of the heritage feature in its new location;

## HISTORIC HERITAGE 26

d. within a Heritage Precinct, the effects on the heritage integrity of that precinct including adjoining structures and the precinct as a whole.

## 26.3.2 Objective - The sustainable use of historic heritage features.

#### **Policies**

- 26.3.2.1 Encourage the ongoing economic use of heritage features, sites and areas by allowing adaptations and uses that are in accordance with best practice, and:
  - a. enhance heritage values in accordance with Policy 26.3.1.2;
  - b. do not result in adverse cumulative effects through successive alterations over time;
  - c. provide an economically viable use for the protected heritage feature, subject to any works being undertaken in a manner which respects its heritage values;
  - d. recognise the need for modification through works which increase the resilience of heritage buildings by way of necessary repairs and upgrades, subject to these works being undertaken in a manner which respects heritage values.

26.3.2.1(d) and relief sought	Appellant Court Number	Consequentially Affected Provisions
Amend Policy 26.3.2.1(d): recognise the need for modification through works which increase the	Real Journeys Limited ENV-2018-CHC-131	Rule 26.5.2
resilience of heritage buildings by way of <u>necessary</u> repairs and upgrades to meet building and safety standards, subject to these works being undertaken in a manner which respects heritage values.	Consent Order issued	

- 26.3.2.2 Encourage the maintenance of historic heritage features by allowing minor repairs and maintenance.
- 26.3.3 Objective The diversity of historic heritage features, heritage precincts, heritage overlay areas and values associated with them, are recognised.

#### **Policies**

26.3.3.1 Identify the heritage values of heritage precincts, listed heritage features, sites of significance to Maori, areas of heritage significance and archaeological sites.

Policy 26.3.3.1 and relief sought	Appellant Court Number	Consequentially Affected Provisions
Amend Policy 26.3.3.1: Identify the heritage values of heritage precincts, heritage features, sites of significance to Maori, and areas of heritage significance, and in conjunction with heritage New Zealand archaeological sites.	Heritage New Zealand Pouhere Taonga ENV-2018-CHC-070	
	Consent Order issued	

- 26.3.3.2 Ensure that in making decisions on development proposals, the effects on tangible and non-tangible values of sites of significance to Maori, are informed by those mandated to do so.
- 26.3.3.3 Recognise and protect the different layers of history within heritage (overlay) areas and the relationship between these layers, to retain their cultural meaning and values.

## **HISTORIC HERITAGE 26**

26.3.4 Objective - The historic heritage value of heritage features is enhanced where possible.

#### **Policies**

- 26.3.4.1 Encourage opportunities to enhance the understanding of historic heritage features, including through the need for interpretation.
- 26.3.4.2 Provide incentives for improved outcomes for heritage values through the relaxation of rules elsewhere in the District Plan where appropriate, on a case-by-case basis.
- 26.3.4.3 Recognise the value of long term commitments to the preservation of heritage values in the form of covenants and consent notices.
- 26.3.4.4 Enable ongoing improvements to heritage features including earthquake strengthening and other safety measures, in recognition that this will provide for their ongoing use and longevity.
- 26.3.4.5 Recognise the potential for recommencing mining activities of a scale consistent with the maintenance of heritage and landscape values within the Glenorchy heritage overlay area, subject to the protection of features identified in section 26.10.

Policy 26.3.4.5 and relief sought	Appellant Court Number	Consequentially Affected Provisions
Amend Policy 26.3.4.5 as follows: Recognise the potential for ongoing small-scale mining activities consistent with the maintenance of heritage and landscape values within the glenorchy heritage overlay area, subject to the protection of features identified in section 26.10.	New Zealand Tungsten Mining Limited ENV-2018-CHC-151 (consent order issued)	

### 26.4 Other Provisions and Rules

#### 26.4.1 District Wide

Attention is drawn to the following District Wide chapters:

1.	Introduction	2.	Definitions	3.	Strategic Direction
4.	Urban Development	5.	Tangata Whenua	6.	Landscapes and Rural Character
27.	Subdivision	28.	Natural Hazards	32.	Protected Trees
30.	Energy and Utilities	31.	Signs	35.	Temporary Activities and Relocated Buildings
33.	Indigenous Vegetation	34.	Wilding Exotic Trees	36.	Noise
37.	Designations	Dist map	rict Plan web oping application		

## **HISTORIC HERITAGE 26**

### 26.4.2 Interpreting and Applying the Rules

- 26.4.2.1 The following tables describe activities, standards and subsequent level of activity for resource consent purposes.
- 26.4.2.2 Reference should be made to Chapter 27 with respect to rules regulating the subdivision of sites containing listed heritage features.
- 26.4.2.3 The following abbreviations are used in the tables.

Note: Where an application involves the exercise of matters of discretion by the Council, the activity category are identified by an asterisk \*.

Р	Permitted	С	Controlled	RD	Restricted Discretionary
D	Discretionary	NC	Non Complying	PR	Prohibited

### 26.5 Rules - Activities

#### **Table 1 General**

Rule	Activity	All Heritage Features
26.5.1	Activities not specifically identified  Any activity which breaches a standard but is not specifically identified under any of the levels of activities set out in the rules below.	D
26.5.2	Repairs and maintenance  Minor repairs and maintenance on all listed heritage features and contributory and non-contributory buildings in heritage precincts.  Note: Works that do not fall within the definition of minor repairs and maintenance are classed as alterations.	P

### **Table 2 Listed heritage features**

Rule	Activity	Cat 1	Cat 2	Cat 3
26.5.3	Total demolition or relocation to another site	PR	NC	RD*
	*For Category 3 heritage features discretion is restricted to:			

Rule	Activity	Cat 1	Cat 2	Cat 3
	a. the extent of the demolition proposed and the cumulative effects on the listed heritage feature;			
	b. the effects on the heritage values and heritage significance, as evaluated in accordance with the criteria in section 26.6;			
	c. where the listed heritage feature is located within a heritage precinct, the effects of the proposed activity on the key features of the heritage precinct as identified in section 26.7.			
26.5.4	Partial demolition	NC	NC	RD*
	*For Category 3 heritage features discretion is restricted to:			
	a. the extent of the demolition;			
	b. the effects on heritage values and heritage significance, in accordance with the evaluation criteria in section 26.6;			
	<ul> <li>the effects on the heritage values and heritage significance of the feature, including the cumulative effects resulting from incremental demolition;</li> </ul>			
	d. where the heritage feature is located within a heritage precinct, the effects of the proposed activity on the key features of the heritage precinct as identified in section 26.7.			
26.5.5	Relocation within the site	NC	NC	RD*
	The relocation of an existing listed heritage feature within the same site.			
	*For Category 3 heritage features discretion is restricted to:			
	<ul> <li>a. the effects on the heritage values and heritage significance of the feature in accordance with the evaluation criteria in Section 26.6;</li> </ul>			
	b. the physical effects on the heritage fabric and the effects on the setting or extent of place of the feature;			
	<ul> <li>c. any evidence that relocation is necessary for operational reasons;</li> </ul>			
	d. where the heritage feature is located within a heritage precinct, the effects of the proposed activity on the key features of the heritage precinct as identified in section 26.7.			
26.5.6	Notwithstanding 26.5.3 and 26.5.5, the relocation of Feature 3a (the Antrim's former engine and boiler) to another site or within the site.		RD	
	Discretion is restricted to:			

Rule	Activity	Cat 1	Cat 2	Cat 3
	a. the effects on the heritage values and heritage significance of the feature in accordance with the evaluation criteria in Section 26.6			
	b. the physical effects on the heritage fabric and the effects on the setting or extent of place of the feature;			
	c. any evidence that relocation is necessary for operational reasons:			
26.5.7	External alterations and additions	D	RD*	RD*
	*For Category 2 and 3 heritage features discretion is restricted to:			
	<ul> <li>a. the effects on the heritage values and heritage significance of the feature in accordance with the evaluation criteria in Section 26.6;</li> </ul>			
	b. where the heritage feature is located within a heritage precinct, the effects of the proposal on the key features of the heritage precinct as identified in Section 26.7.			
26.5.8	Internal alterations	D	RD*	Р
	Internal alterations affecting the heritage fabric of a building.			
	* For Category 2 heritage features (buildings) discretion is restricted to:			
	<ul> <li>a. the extent of the alteration and the cumulative effects on the building;</li> </ul>			
	<ul> <li>the effects on the heritage values and heritage significance of the feature in accordance with the evaluation criteria in Section 26.6.</li> </ul>			
	Note: For the avoidance of doubt, alterations such as the partial removal and replacement of decoration, windows, ceilings, floors or roofs that only affect the interior of the building are subject to this rule.			

## **HISTORIC HERITAGE 26**

Rule	Activity			Cat 1	Cat 2	Cat 3
26.5.9	Development within the  For the purpose of this r structures, earthworks re areas exceeding 15m² w park areas exceeding 40n  * For Category 2 and 3 h  a. Development withi where this is define  b. The extent of the d the heritage feature  c. The effects on the h	ule, development mean equiring consent under eithin the view from a m <sup>2</sup> located elsewhere. eritage features, discre in the setting, or within d in the Inventory under evelopment and the company or extension	en new buildings and Chapter 25, car park public road, and car etion is restricted to: In the extent of place ler Rule 26.8; I umulative effects on tent of place; I ritage significance of	D	RD*	RD*
	Section 26.6;  d. The operational respective for setting or extent of setting or extent of Note: This rule does not a land other than the active Rule 26.5.8 and relief sought  Delete Rule 26.5.8	the development to be place.  apply to any use of buil	pe located within the			

### **Table 3 Heritage Precincts**

## Notes:

- a. Table 3 only relates to heritage features that are not listed in the Inventory (26.8). Buildings listed in the Inventory are subject to the rules in Tables 1 and 2 only.
- b. the following chapters contain rules which apply to the construction of new buildings within heritage precincts:
  - i. Chapter 10: Arrowtown Residential Historic Management Zone;
  - ii. Chapter 12: Queenstown Town Centre Zone;
  - iii. Chapter 13: Arrowtown Town Centre Zone.

listed in 26.8	Rule	Activity	Contributory buildings other than those listed in 26.8	Non contributory buildings
----------------	------	----------	--	----------------------------------

# **HISTORIC HERITAGE 26**

26.5.10	Total and partial demolition or relocation beyond the site	D	Р
26.5.11	Relocation within a heritage precinct	D	D
26.5.12	Relocation from a heritage precinct	D	Р
26.5.13	<ul> <li>*Discretion is restricted to:</li> <li>a. the extent of the alterations and the cumulative effects on the heritage feature, and its setting or extent of place;</li> <li>b. the effects on other contributory and individually listed buildings and heritage features. The key features and values of the precinct as identified in the statement of significance and key features to be protected in section 26.7;</li> <li>c. the effects on the heritage values and heritage</li> </ul>	RD*	RD*
	significance of any affected heritage feature in accordance with the evaluation criteria in section 26.6.		
26.5.14	Internal alterations	Р	Р

Table 4: Deleted

## **Table 5 Heritage Overlay Areas**

Rule	Activity Standard	All heritage areas
26.5.15	Notwithstanding Chapter 21, pertaining to the Rural Zone, the following additional rules apply within Heritage Overlay Areas as defined in Section 26.10:	D
	<ul> <li>a. mining on a mining site where the volume of material excavated or subsequently stockpiled exceeds 500m³ per mining site per annum (but excluding farm track access, fencing, firebreaks and public use tracks);</li> </ul>	
	<ul> <li>b. a building ancillary to mining on a mining site, which has a building footprint greater than 10m<sup>2</sup> in area;</li> </ul>	
	(For the purposes of Rule 26.4.15(2), a 'building' means any building or structure that is new, relocated, altered, reclad or repainted, including containers intended to, or do, remain on site for more than six months, or an alteration to any lawfully established building)	
	c. removal or destruction of any heritage feature referred to in the Statement of Significance or Key Features to be protected;	
	d. forestry.	
	Notes:	
	<ul> <li>a. where archaeological sites are referred to in the Statements of Significance or Key Features to be protected, reference should be made to the definition of archaeological sites in Chapter 2 – Definitions;</li> </ul>	
	<ul> <li>if intending to destroy or modify, or cause to be destroyed or modified, an archaeological site, an Authority will be required from Heritage New Zealand pursuant to the HNZPTA 2014;</li> </ul>	
	c. reference should also be made to the rules in Chapter 21, which also apply within Heritage Overlay Areas.	

### **Table 6 Archaeological sites**

Activity	All archaeological sites
Any activity within an archaeological site listed in 26.12 for which an authority has been obtained under the Heritage New Zealand Pouhere Taonga Act 2014.	P
Advice note: This rule relates only to that aspect of the proposal covered by the authority. Rules 26.5.18 – 26.5.19 apply to any aspect of the proposed work not expressly approved by the authority.	
Relocation of any archaeological building or structure located within an archaeological site listed in 26.12.	D
Any activity that results in an archaeological building or structure or part thereof, located within an archaeological site listed in Section 26.12 being relocated with the same site or another site.	
Modification of an archaeological site listed in section 26.12.	RD*
For the purpose of this rule, modification means any new buildings and structures and any alteration to existing buildings and structures but excludes minor repairs and maintenance.	
*Discretion is limited to:	
The effect of the alteration or modification on the heritage and archaeological site.	
	Any activity within an archaeological site listed in 26.12 for which an authority has been obtained under the Heritage New Zealand Pouhere Taonga Act 2014.  Advice note: This rule relates only to that aspect of the proposal covered by the authority. Rules 26.5.18 – 26.5.19 apply to any aspect of the proposed work not expressly approved by the authority.  Relocation of any archaeological building or structure located within an archaeological site listed in 26.12.  Any activity that results in an archaeological building or structure or part thereof, located within an archaeological site listed in Section 26.12 being relocated with the same site or another site.  Modification of an archaeological site listed in section 26.12.  For the purpose of this rule, modification means any new buildings and structures and any alteration to existing buildings and structures but excludes minor repairs and maintenance.  *Discretion is limited to:  The effect of the alteration or modification on the heritage and

Note: An authority from Heritage New Zealand Pouhere Taonga will also be required to destroy or modify or cause to be destroyed or modified the whole or any part of an archaeological site, pursuant to the Heritage New Zealand Pouhere Taonga Act 2014<sup>2</sup>.

#### 26.5.19 Non- Notification

The provisions of the RMA apply in determining whether an application needs to be processed on a notified basis. Except as qualified under Table 4, no activities or non-compliances with the standards in this chapter have been identified for processing on a non-notified basis.

#### 26.6 Evaluation Criteria

# 26.6.1 Evaluation criteria for categorizing and including features in the Inventory of Listed Heritage features (26.8)

The following criteria are used to determine the listing and category of listed features, whether a feature should be included in the Inventory, and the category of such listed features; and Heritage Assessments exist for many of the Listed Heritage Features and these provide a detailed assessment of the values of the feature and a conclusion of its overall significance. These assessments are available from the Council and should be used as the starting point for any evaluation. Where such an

-

<sup>&</sup>lt;sup>2</sup> Heritage New Zealand Pouhere Taonga Act 2014

## **HISTORIC HERITAGE 26**

assessment does not exist, then your evaluation will need to be based on existing historical information, which can be obtained from various sources, including the Council's archaeological alert layer, Heritage New Zealand, the Council's resource consent files, and the Lakes District Museum.

#### Historic and Social Value

- a. whether the feature reflects characteristics of national and/or local history;
- b. with regard to local history, whether the feature represents important social and development patterns of its time, such as settlement history, farming, transport, trade, civic, cultural and social aspects;
- c. whether the feature is significant in terms of a notable figure, event, phase or activity;
- d. the degree of community association or public esteem for the feature;
- e. whether the feature has the potential to provide knowledge and assist in public education with regard to Otago and New Zealand History;
- f. cultural and spiritual value;
- g. whether it is of special significance to Tangata Whenua;
- h. contribution to the characteristics of a way of life, philosophy, religion or other belief which is held by a particular group or community.

#### 2. Cultural and Spiritual Value

- a. whether it is of special significance to Tangata Whenua;
- b. contribution to the characteristics of a way of life, philosophy, religion or other belief which is held by a particular group or community

### 3. Architectural Value

- a. whether the building or structure has architectural or artistic value;
- b. whether the feature represents a particular era or style of architecture or significant designer;
- c. whether the style of the building or structure contributes to the general character of the area:
- d. the degree to which the feature is intact.;
- e. whether the building or structure has undergone any alteration, thereby changing the original design.

#### 4. Townscape and Context Value

- a. whether the feature plays a role in defining a space or street;
- b. whether the feature provides visual interest and amenity;
- c. degree of unity in terms of scale, form materials, textures and colour in relation to its setting and/or surrounding buildings.

#### 5. Rarity and Representative Value

## **HISTORIC HERITAGE 26**

- a. whether the feature is a unique or exceptional representative of its type either locally or nationally;
- b. whether the feature represents a way of life, a technology, a style or a period of time;
- c. whether the feature is regarded as a landmark or represents symbolic values;
- d. whether the feature is valued as a rarity due to its type, style, distribution and quantity left in existence.

#### 6. Technological Value

- a. whether the building has technical value in respect of the structure, nature and use of materials and/or finish;
- b. whether the building or structure is representative of a particular technique.

#### 7. Archaeological Value

a. significance in terms of important physical evidence of human activities which through archaeological investigation could provide knowledge of the history of Otago and New Zealand.

## **26.7** Inventory of Precincts

### 26.7.1 Queenstown Courthouse Heritage Precinct



#### 26.7.2 Statement of Significance

The Precinct represents the historically significant civic centre of Queenstown and contains a number of important heritage buildings, open spaces and structures. Their design and the nature of their stone construction convey their high status within the District. The buildings / structures are an architectural statement of permanency, stability and prosperity as the town evolved progressively from its early canvas tent and timber structures to a new generation of enduring public buildings. The buildings / structures generally remain intact and have a high degree of historical and architectural authenticity within the town. They are very distinctive and prominent features of the townscape in this part of Queenstown and define its provenance. Their scale, form and materials are characteristic of 19th century Queenstown and, together, they are considered to have high 'group' / contextual value in relation to each other. The Stone Bridge is also a rare example of its kind in the District.

### 26.7.3 Key features to be protected

- 26.7.3.1 The individual principal historic buildings; their form, scale, materials and significance. Incremental loss must be avoided.
- 26.7.3.2 The 'group' value of the buildings within the Precinct and their setting within it, including the open spaces.
- 26.7.3.3 The townscape / landmark value of the Precinct, i.e., other buildings, development and signage within the Precinct or adjoining it should not adversely affect or diminish the significance of the Heritage Precinct.

### 26.7.4 Queenstown Mall Heritage Precinct



Blue shapes are the non-contributory buildings.

### 26.7.5 Statement of Significance

The Precinct represents the historically significant commercial centre of Queenstown and still embodies its early settlement pattern from when the town was set out in 1864. This is evident in the arrangement of the sections and the street layout within the precinct. The Precinct contains a wide variance of architectural styles and features of interest is centred on the Mall (Ballarat Street), which since the earliest days of Queenstown has been the principal thoroughfare from the lake through the town. The route of Ballarat Street running up to Hallenstein Street and the frontage of Eichardt's hotel near the lake provide an historically iconic view of the town from the lake of outstanding townscape and contextual value. The Precinct is considered to have high archaeological value for the evidence that it could provide of the early settlement of Queenstown and its pre-1900 development.

### 26.7.6 Key features to be protected

- 26.7.6.1 The group of reasonably intact 19th century commercial buildings / structures towards the lake end of the Mall and their setting within the Precinct.
- 26.7.6.2 The early settlement pattern of the town (the arrangement of the sections and the street layout within the Precinct). Incremental loss must be avoided.
- 26.7.6.3 The view of the Precinct from the lake including the straight view up Ballarat Street to Hallenstein and vice- versa.
- 26.7.6.4 The archaeology of the Precinct.

### 26.7.7 Queenstown Marine Parade Heritage Precinct



Blue shapes are the non-contributory buildings.

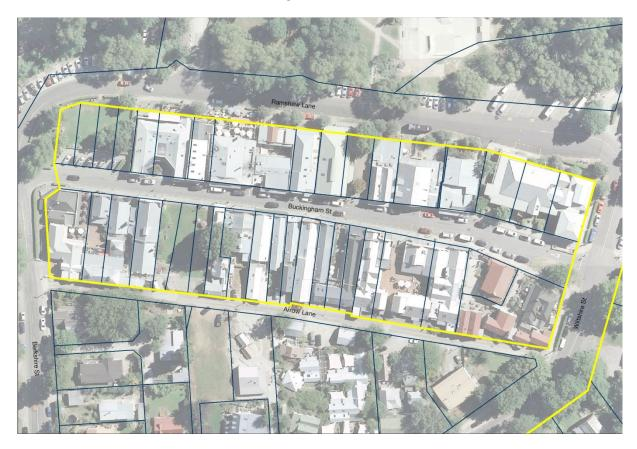
### 26.7.8 Summary of significance

The combination of the heritage buildings, the environs of Marine Parade and the shoreline of Lake Wakatipu and the landscape beyond, result in the Heritage Precinct being of unique and exceptional townscape significance. The heritage buildings within the Precinct are representative of the evolution of the early settlement into a permanent and prosperous town. The Masonic Lodge and William's Cottage are thought to be amongst the oldest buildings in the town and create a Precinct of architectural 'gems', which signifies the social and tourist heritage of the town.

#### 26.7.9 Key features to be protected

- 26.7.9.1 The individual principal historic buildings; their form scale, materials and significance. Incremental loss must be avoided.
- 26.7.9.2 The unique and exceptional townscape significance of the Precinct.

### 26.7.10 Arrowtown Town Centre Heritage Precinct



#### 26.7.11 Statement of Significance

The precinct represents the commercial centre of the town and includes a nucleus of heritage buildings that have developed on the site of the 1864 relocated town centre. Buildings such as the former BNZ bank premises (associated with the renowned architect, R.A. Lawson) and Pritchard's Store date from the mid -1870s are symbolic of the development of the town during that economically stable period. The Postmaster's House and Post &Telegraph office have origins in the 20th century and are symbolic of the later progression of the town. The Precinct is held in high esteem by the local community and visitors alike and is a very popular tourist attraction. It contains heritage buildings / structures that are of high aesthetic and architectural significance within the District and wider region as authentic examples or representation of a goldfields' town dating from the 1860s and 1870s. It is considered to have high archaeological value for the evidence that it could provide of pre-1900 commercial Arrowtown dating to the early to mid – 1860s.

#### 26.7.12 Key features to be protected

- 26.7.12.1 The unity of the Precinct in terms of scale, form, materials, textures and colours in relation to its mountain and river setting.
- 26.7.12.2 The 'group' value of the Precinct and its representative image of a traditional goldfields town.
- 26.7.12.3 The streetscape, and street and section patterns.
- 26.7.12.4 Views through the Precinct.
- 26.7.12.5 Archaeology.

### **26.7.13** Arrowtown Cottages Heritage Precinct



Blue shapes are the non-contributory buildings.

#### 26.7.14 Statement of Significance

The Precinct represents the historically significant and authentic early years of the settlement and development of Arrowtown from, principally, a social perspective. It contains some of the town's most important buildings and features, including 1870s miners' cottages, the Masonic Lodge, the Green and the tree-lined avenue. The architectural and aesthetic quality of the precinct is derived from its plain, functional, small scale buildings, principally of timber and iron, which represent the typical form of accommodation in which miners and their families lived during the Central Otago Gold Rush years. The larger stone buildings demonstrate progress and permanence as the prosperity and confidence of the town grew. The tree-lined avenue and Green have great aesthetic appeal and provide the setting for the buildings within the precinct. The Precinct has very high townscape / contextual and rarity significance within the District.

#### 26.7.15 Key Features to be protected

- 26.7.15.1 The individual principal historic buildings; their form, scale, materials and significance. Incremental loss must be avoided.
- 26.7.15.2 The 'group' value of the buildings within the precinct and their setting within it, including the open spaces.
- 26.7.15.3 The townscape / landmark value of the Precinct i.e., other buildings, development and signage within the Precinct or adjoining it should not adversely affect or diminish the significance of the heritage Precinct.
- 26.7.15.4 Archaeology.

## **26.8** Inventory of listed Heritage Features

Ref	Description	Legal Description	HNZ Cat	QLDC
No	·	(Valuation Reference)	/ No.	Cat
1	St Peter's Anglican Church Organ, St Peter's	Lot 1 DP 365052		3
	Church, corner Church and Camp Streets	(2910504403)		
2	St Peter's Anglican Church Carved Eagle	Lot 1 DP 365052		3
	Lectern, St Peter's Church, corner Church	(2910504403)		
	and Camp Streets			
3a	The paddle steamship Antrim's former	Section 25 SO 17906 and		2
	engines and boiler within the winding	legal road between		
	house, Kelvin Peninsula.	Sections 25 and 26 SO		
		17906		
3b	Slipway and Cradle, Kelvin Peninsula	Section 26 SO 17906 and		3
		legal road between		
		sections 25 and 26 SO		
		17906		
4	Group of Stone Building remains,	Lot 2 DP 15996 Block VIII,		3
	Whitechapel	Shotover SD (2907210100)		
5	Skippers Road, including stone retaining	Road Reserve Commencing	1 / 7684	2
	walls, cuttings at Hell's Gate, Heaven's Gate,	at Coronet Peak Road and		
	Bus Scratch Corner, road to Branches and	ending at the end of		
	geographical features Lighthouse Rock,	Branches Road – Blocks II,		
	Castle Peak and Long Gully but excluding	XV, XVI Shotover SD and		
	that part of long Gully legally described as	Block II Skippers SD.		
	Sections 3, 4 and 5 SO Plan 24648			
6	The Macetown Road and all road stone	Road reserve adjacent to		3
	retaining walls. From Butler Park,	Part Section 2 Block XXV		
	Buckingham Street, Arrowtown through to	Town of Arrowtown and		
	Macetown Historic Reserve.	Run 23, 25, 26, 39 and Part		
		Run 27 (Road Reserve		
		adjacent to 2918233400,		
		2907214600, 2907212500,		
		2907214700, 2907300200)		
7	The Hillocks, vicinity Dart Bridge	Part Sections 1 & 2, Block		3
		IV, Dart SD (2911130400,		
		2911130500)		
8	Bible Face, Glenorchy. Vicinity Depot and	Part Section 2, Block XIX,		3
	Gravel Pit, Queenstown-Glenorchy Road,	Town of Glenorchy		
	Glenorchy. Exact location shown by the	(2911120100)		
	building line restriction.			
9	Judge and Jury Rocks, rock features only,	Section 4, Block I, Kawarau		3
	Vicinity Kawarau Gorge Bridge	SD (2907213800)		
10	Peter Tomb's rock, near Diamond Lake	Section 43 Block II Dart SD		3
		(2911131800)		

Ref	Description	Legal Description	HNZ Cat	QLDC
No	Home Creek winding through Over and	'	/ NO.	Cat 2
11			aluation Reference) / No. cons from Lot 1 DP20875 ock V, Queenstown lage Green through Lot 1 d Lot 2 DP416867, Lot 2 of 357929, Lot 2 DP 18459 ock XXXI, Road reserve d adjacent to Sections 2 december 1 d Lot 2 DP416867, Lot 2 of 357929, Lot 2 DP 18459 ock XXXI, Road reserve d adjacent to Sections 2 december 1 d Lot 2 december 3 december 2 december 3 december 2 december 3 december 2 december 3	2
	Town Centre			
		1		
		1		
		1		
		_		
		1		
		·		
12	Hotop's Rise, Corner Earl and Camp Street	re Creek, running through Queenstown in Centre  Runs from Lot 1 DP20875 Block V, Queenstown Village Green through Lot 1 and Lot 2 DP416867, Lot 2 DP 357929, Lot 2 DP 18459 Block XXXI, Road reserve and adjacent to Sections 2 & 3 Block LII adjacent to Sections 2 Block V.Queenstown 1 Block LII. (2910631100), 2910500301, 2910500510, Adjacent to 2910500500 and 2910500500 and 2910500500)  Pop's Rise, Corner Earl and Camp Street Benstown Gardens and Plantation Queenstown (2910507200)  Pop's Rise, Corner Earl and Camp Street Benstown Gardens and Plantation Queenstown (2910507200)  Pop's Rise, Corner Earl and Camp Street Benstown Gardens and Plantation Queenstown (2910507200)  Pop's Rise, Corner Earl and Camp Street Benstown Gardens and Plantation Queenstown (2910507200)  Pop's Rise, Corner Earl and Camp Street Benstown Gardens and Plantation Queenstown (2910507200)  Pop's Rise, Corner Earl and Camp Street Benstown Gardens and Plantation Queenstown (2910507200)  Pop's Rise, Corner Earl and Camp Street Benstown Gardens Adjacent to 2907305900  Pop's Rise, Corner Earl and Camp Street Benstown Gardens Adjacent to 2907305900  Pop's Rise, Corner Earl and Camp Street Benstown Gardens Adjacent to 29074402001  Pop's Rise, Corner Earl and Camp Street Benstown Gardens Adjacent to 29074402001  Part Section 7 Block LI Town of Queenstown (2910506600)  Part Section 7 Block LI Town of Queenstown (2910507200)  Part Section 7 Block LI Town of Queenstown (2910507200)  Part Section 7 Block LI Town of Queenstown (2910507200)  Part Section 7 Block LI Town of Queenstown (2910507200)  Part Section 7 Block LI Town of Queenstown (2910507200)		2
				1
13	Queenstown Gardens and Plantation			2
	Reserve Block, including the Queenstown	Queenstown (2910507200)		
	Garden Gates, 52 Park Street			
14	Copper mine tunnel, Moke Creek	Run 11 Glenorchy Mid		3
		Wakatipu (2907305900)		
15	Re-direction tunnel, Moke Creek	Run 11 Glenorchy Mid		3
		Wakatipu (2907305900)		
16	Boatshed, Slipway and original Old Ticket	Sections 59 & Part Section		2
	Office, Frankton Marina Recreation Reserve	39 Block XXI Shotover SD		
		(2910331100)		
17	Queenstown Cemetery, Brecon Street	Section 132 Block XX		2
	,	Shotover SD (2910614701)		
18	Transit of Venus Site, 8 Melbourne Street,			2
	Queenstown	Town of Queenstown		
		(2910537500)		
19	Cemetery, Skippers	Section 56, Block XI,		3
	,, ,,		d , , , , , , , , , , , , , , , , , , ,	
		1		
20	Lake Level Plague, Marine Parade (beside	'		3
21		· ·		3
	Queenstown			
22				3
~~	SH 6	-		]
	311 0			
		_ ·		
22	War Mamarial Mull Street Clangrahy	· ·		2
23	vvai iviemoriai, iviuli street, Glenorchy	1		2
		-		
•				-
24	William Rees Memorial, Queenstown			3
	Gardens			
				1
25	Haki Te Karu Plaque, Queenstown Gardens			3
		Town of Queenstown		
		(2910507200)		
26	Scott Rock Memorial, Queenstown Gardens	Part Section 7 Block LI		3
	·			
		(2910507200)		

Ref No	Description	Legal Description (Valuation Reference)	HNZ Cat / No.	QLDC Cat
27	War Memorial Gate, Marine Parade	Road Reserve and Section 6	/ 140.	2
21	Wai Mellioliai Gate, Maillie Falade	Block LI Town of		2
		Queenstown (Marine		
		,		
		Parade) (Road reserve and		
	10100	2910506600)		
28	1940 Centennial Gates, Queenstown Airport	Lot 2 DP 304345		3
		(2910100106)		
29	Thomas Arthur Monument, Beside Edith	Road Reserve Crown Land		3
	Cavell Bridge, Arthurs Point	Block XIX Shotover SD		
		(Road Reserve opposite		
		2910721001)		
30	Centennial Gates, Entrance to Recreation	Section 1 Block XX Town of		3
	Ground, Corner Mull and Oban Streets,	Glenorchy (2911118700)		
	Glenorchy.	, ,		
31	Steam Engine Beside Oxenbridge Tunnel,	Part Section 148 Crown		2
-	Arthurs Point	Land (Shotover River) Block		_
	/ terrar s i ome	XIX Shotover SD		
		(2907303900)		
22	Tric Station Manual Niebalas Station	·		2
33	Trig Station, Mount Nicholas Station	Block X, Part Run 630, Mid		3
		Wakatipu SD (2911136100)		
34	Invincible Mine, including the battery, and	Legal description: Sections	2/5603	3
	buddle sites, Vicinity Rees River	1 and 2 Blk XII Earnslaw SD,	& 5604	
		SO 18563 (Invincible Mine		
		Historic Reserve NZ Gazette		
		1979, p 570) Otago Land		
		District. Heritage New		
		Zealand Cat/No:2/5603 and		
		5604		
35	Edith Cavell Bridge Arthur's Point	Bridge adjoining Crown	1 / 4371	1
		Land Block XIX Shotover SD	,	
		being the banks of the		
		Shotover River (Road		
		Reserve opposite		
		2910721001)		
36	Ballarat Street Bridge, Horne Creek		1 / 7097	1
30	_	Adjacent to Lot 1, DP	1 / /09/	1
	Queenstown Town Centre	20875, Block V and Lot 1 DP		
		20964, Block XXXI, Town of		
		Queenstown (Road Reserve		
		Adjacent to 2910631100		
		and 2910500300)		
38	Bridge over Horne Creek - 11 Camp Street	Lot 2 DP 357929		2
		(2910500401)		
39	Lychgate, St Peter's Anglican Church, Corner	Lot 1 DP 365052 (29105		3
	Camp and Church Street	04403)		
40	Kawarau Falls Bridge, Frankton	Bridge adjoining Section 4	1 / 7448	1
-		Block XVIII, Town of	'	
		Frankton (Adjoining		
		2910121800)		
41	Kawarau Gorge Suspension Bridge, Vicinity	Bridge adjoining Sections	1/50	1
<del>4</del> 1			1/30	1
	Gibbston	63 and 64, Block I, Kawarau		
		SD. (2907200700)		ļ
42	Stone Walled Race, 26 Hallenstein Street	Section 12, Block XXXV,	2 / 5224	3
	Queenstown	Town of Queenstown		
		(2910532900)		
43	Fish Smoker, Lake Hayes	Lot 6 DP 353144		2
		(2907126606)	1	i

Ref	Description	Legal Description	HNZ Cat	QLDC
No		(Valuation Reference)	/ No.	Cat
44	Stone Walls, Queenstown Cemetery, Brecon	Section 132 Block XX		3
	Street.	Shotover SD (2910614701)		
45	Skippers Bridge, Shotover River	Adjacent to Shotover	1 / 7684	1
		Riverbank, Crown Land and		
		Section 148, Block XI,		
		Skippers Creek SD (Bridge		
		adjoining 2907301600)		
46	Scheelite Battery, Glenorchy (Mt Judah)	SECTION 7 SO 369025		3
		(2911125502)		
47	Frankton Cemetery Walls and Gates,	Cemetery Reserve No 1		2
	Frankton-Ladies Mile Highway	Frankton Town. On the		
		boundary of Crown Land		
		and Part section 5 Block XXI		
		Shotover SD and Lot 1 DP		
		11353 (On the boundary of		
		2910340500, 2910340400		
		and 2910340600)		
48	Old Frankton Racecourse Stand (Mount	Lot 2 DP 304345		3
	Cook Hangar), Lucas Place	(2910100106)		
49	Brunswick Flour Mill, Turbine and Stone	Sections 3 & 4 and Block I		2
	buildings by Kawarau Falls Bridge, 22 Bridge	Town of Frankton and		_
	Street.	unformed road.		
		(2910121000 and Road		
		Reserve)		
50	Stone Buildings, Tucker Beach Road	Lot 13 DP 351843		3
50	Storie Bananigs) Faciliti Beach Noda	(2907146701)		
51	Railway Shed and Track, Recreation Reserve	Section 22 Block IV		3
J-	Benmore Place, Glenorchy	Glenorchy SD (2911124100)		
52	Glenorchy Wharf, Vicinity of Recreation	Lake Bed Adjacent to		3
J2	Reserve Benmore Place, Glenorchy	Section 22 Block Glenorchy		3
	Reserve Bernhore Flace, dichoreny	SD (Adjacent to		
		2911124100)		
53	Glenorchy Library Building, 15 Argyle Street,	Section 23 Block II Town of		3
33	Glenorchy  Glenorchy	Glenorchy (2911113900)		
54	Scheelite mine and associated ruins, sluicing	Section 39 Block II Dart SD		3
J4	area and compressor. And other shaft	(2911131900)		3
	entrances, Paradise Trust	(2311131300)		
55	Dam in Skippers Creek	Part Section 148 Block XI		3
33	Dani in Skippers Creek	Skippers Creek SD		3
		(2907300400)		
56	Hulbert House (Tutuila) 68 Ballarat Street	Sections 4 & 5, Part	2 / 2343	2
30	Extent of Place: The land described as Sec 4	Sections 3 & 6 Block XX	2 / 2343	2
	- 5, Part Sec 3 and Pt Sec 6 Blk XIX Town of	Town of Queenstown		
	Queenstown (CT OT 9B/637) Otago Land	(2910615900)		
	District. Refer to the map of the Extent of	(2910013900)		
	Place in Section 26.8.1			
57	Dwelling, Complex Gorge Road (former	Lot 1, DP 16632, being part	2 / 2238	2
<i>31</i>	Bordeaus store) 201 Arthur's Point Road	of Block XIX, Shotover SD	2 / 2236	
	Extent of Place: Refer to the map of the			
	•	(2907100900)		
Γ0	Extent of Place in Section 26.8.1	Let 0 DD 0557	2 / 5225	2
58	Stone Building, 17 Brisbane Street,	Lot 9 DP 9667	2 / 5225	3
	Queenstown	(2910514500)		
	Extent of Place: Refer to the map of the			
	Extent of Place in Section 26.8.1		l	

Ref No	Description			Legal Description (Valuation Reference)	HNZ Cat / No.	QLDC Cat
59	McNeill Cottage House), 14 Chur	•	Stone	Sections 4, SO 14826, Block III, Town of Queenstown (2910505900)	2 / 2330	3
60	Frederick Danie Street, Queenst		lenstein	Lot 2 DP 20343, Block XLVI, Town of Queenstown (2910548000)	2 / 2333	2
61	Waldmann Cott York Street, Que		andum", 2	Lot 4 DP 17970 Town of Queenstown (2910544200)		3
62	House and sleep Arthurs Point Ro	out, Paddy Ma		Section 123 Block XIX, Shotover SD (2910720700)		2
63	Cottage, 28 Parl			Section 17 Block XXXVIII Town of Queenstown (2910512900)		2
64	Masonic Lodge Ophir), Corner N (13 Marine Para	Marine Parade/0	_	Section 6, SO 14826, Block III, Town of Queenstown (2910505800)	2 / 2338	1
65	Queenstown Bo (excluding mode located within t Queenstown Ga	wling Club Pavil ern northern ex he grounds of th	tension)	Part Sections 4-5 & 7 Block LI Queenstown Town (2910507200)		2
66	Williams Cottag House) 21 Marii		Wooden	Lot 2 DP 24375 Block III Town of Queenstown (2910505500)	2 / 2336	1
67	Pleasant Terrace House and outb Recreational Re Extent of Place Terrace Working described as Sec SD (NZ Gazette road (part of Sk District on the s Terrace Working Refer to the ma section 26.9.1	uilding, Skipper serve. relating to the Pgs: Part of the lact 148 Blk XI Skip 1985, page 5386 ippers Road), Otites associated vgs thereon.	s Mt Aurum leasant and pers Creek 5) and legal ago Land with Pleasant	Section 148 Block XI Skippers Creek SD, (2907300400)	1 / 5175	1
	Amend Section 26.8 (Ref No 67), the HNZ Cat/No. column as follows: 1 / 5176 5175	Heritage New Zealand Pouhere Taonga ENV-2018- CHC 070 Consent Order issued				
68	Glenarm Cottag Queenstown	e, 50 Camp Stre	et,	Section 1 Block XII Town of Queenstown (2910634200)		2
69	Laurel Bank Hou Shotover, Quee		ay, Lower	Lot 8 DP 325561 (2907464700)		3
70a	Threepwood Tir		Hayes	Lot 21 DP 378242 (2907123716)		2
70b	Threepwood St	one Woolshed		Lot 21 DP 378242 (2907123716)		3

Ref	Description	Legal Description	HNZ Cat	QLDC
No		(Valuation Reference)	/ No.	Cat
71	Stone Cottage (McAuley), Malaghans Road	Lot 1 DP 27269 Block XVI,		3
	Extent of Place: legal description	Shotover SD (2907111100)		
	Refer to the map of the Extent of Place in			
72	section 26.8.1	Down Continue 10. Blook VIII		2
72	Hanan's House, McDonnell Road	Part Section 19, Block VII,		3
72	The arrange of the second of t	Shotover SD (2907129300)		2
73	Thompson House (excluding additions made	Lot 1 DP 3401 Block XVI		3
7.4	after 1900), 66 Hallenstein Street	Queenstown (2910527300)		_
74	McMaster House, Morven Ferry Road	Lot 1 DP 23902 Block VIII		3
75	Lease Day (Mt Linton) House SH 6/Lake	Shotover SD (2907132400)		2
75	Loose Box (Mt Linton) House, SH 6/Lake	Lot 1 DP 9052 Shotover SD		2
7.0	Hayes	(2907126200)		2
76	Mill House, 549 Speargrass Flat Road (Mill	Lot 1 DP 12234 Block VII		3
	Creek)	Shotover SD (2907113302)	2 / 22 44	_
77	Oast House, 557 Speargrass Flat Road (Mill	Lot 1 DP 18523 Block VII	2 / 2241	3
70	Creek)	Shotover SD (2907113301)		
78	Stone Cottage (Rees), 148 Kingston Road,	Pt Section 40 BLK XII		3
70	SH 6, original part only	Coneburn SD (2909954703)	2 / ====	
79	Tomanovitch Cottage, East of DOC Reserve,	Section 40 Block V Kawarau	2 / 7595	2
	Gibbston	SD (2907204302)		
	Extent of Place: the land in Certificate of			
	Title OT 15 B/296 including the Orchard			
	associated with to manner which Cottage			
	but excluding the adjacent modern dwelling	0 406 81 1 1 1 1 1 1		
80	Cottage Whitechapel, (Tomes) (Original Part	Section 126, Block VIII		3
0.1	Only)	Shotover SD (2907210500)		
81	Arcadia, Paradise, Glenorchy (Original Part	Sections 3 & 4 Lot 13 DP		3
	Only)	25326 Block II Dart SD		
00	Addition of the second of the	(2911132000)		_
82	Millbrook stables (remaining historic stone	Lot 1 DP 27625, Otago Land		2
	structure), and the blacksmiths	District		
	building/smoker	(2918530510A)		
	Extent of Place: legal description			
	Refer to the map of the Extent of Place in			
00	section 26.9.1	L-+ 2 DD 45550		2
83	Shaw Cottage, Morven Ferry Road	Lot 2 DP 15559		3
0.5	Daving Duilding The Mail 44 Dallacet C	(2907132100)	2 / 5226	2
85	Boyne Building, The Mall, 11 Ballarat Street	Section 20 and 21, SO	2 / 5226	3
		14826, Block II, Town of		
0.0	Colonial Doub. The Mail. 5 D. II. 1 Ct. 1	Queenstown (2910503600)		2
86	Colonial Bank, The Mall, 5 Ballarat Street	Section 17, SO 14826, Block		2
		II, Town of Queenstown		
07	Creativity Cottogs O Cores Dood	(2910503400)	2/2220	2
87	Gratuity Cottage, 9 Gorge Road	Lot 1 DP 12476	2/ 2339	3
00	Queenstown The Queenstown Athenseum and Town Hell	(2910623700)		2
88	The Queenstown Athenaeum and Town Hall	Lot 1, DP 16597 (Previously		3
	(Winnie Bagoes), The Mall, 7-9 Ballarat	Part Section 19), Block II,		
	Street	Town of Queenstown		
00	Haves E Brishaus Street	(2910503500)	2 / 2224	2
89	House, 5 Brisbane Street	Lot 12 DP 9667	2 / 2331	3
		(2910514100)		

Ref No	Description	Legal Description (Valuation Reference)	HNZ Cat / No.	QLDC Cat
90	The Cow Restaurant, Cow Lane	Section 16, Block I, Town of	2 / 5227	2
90	THE COW RESIDUIGHT, COW Lane	Queenstown (2910651200)	2 / 3221	2
91	Kinross Store and Buildings, Gibbston	Lot 1 DP 24857 Block V, Kawarau SD (2907203903)	2 / 7240	3
92	Ferry Hotel, Spence Road, Lower Shotover	Part Section 106 Block III Shotover SD (2907122201)		2
93	Butel's Flourmill (original foundations and stone wall), Off Butel Road, Millbrook Area Extent of Place: legal description Refer to the map of the Extent of Place in Section 26.8.1	Lot 1 DP 300042 (2918500103)		2
94	Roaring Meg Power Station, SH6	Part Riverdale Reserve, Crown land adjacent to Kawarau River Block VI Kawarau SD (2907214500)		3
95	Ruins Maynes Hotel, SH6, Lake Hayes Corner	Lot 1 DP352501 (2907126902)		2
96	Queenstown Powerhouse, One Mile	Part Sections 110 Block XX Shotover SD (2910654000)		2
97	Former Glacier Hotel (Kinloch Lodge) Armadale Street, Kinloch	Section 4 Block XX Town of Kinloch (2911121600)		2
98	Dominican Convent (Of Our Lady of the Sacred Heart) Corner Beetham and Melbourne Street	Section 7 & 8 part Section 8 Block XXXIV Town of Queenstown SO 14831 (2910529300)		2
99	St Peter's Anglican Church, Corner Camp Street and 4 Church Street	Lot 1 DP 365052 (2910504403)	2 / 2341	3
100	St Peters Parish Hall, 5 Earl Street	Lot 3 DP 365052 (2910504404)	2 / 5404	3
101	St Peter's Parish Centre (former Vicarage), 1 Earl Street	Lot 2 DP 365052 (2910504404)	2 / 2342	3
102	St Joseph's Roman Catholic Church, 41 Melbourne Street	Sections 6 SO 14831, Block XXXIV, Town of Queenstown (2910529300)	2 / 2340	2
103	Church, 13 Argyle Street, Glenorchy	Section 22 Block II Town of Glenorchy (2911114000)		3
104	The old McChesney bridge abutment remains, located by the one-way bridge by Arthurs Point Hotel, Arthurs Point	Crown Land Block XIX Shotover SD (2907150900)		2
105	Stone Stable, located on the former Littles farm, Littles Road, Wakatipu Basin	Lot 9 DP 301885 (2907108804)		3
106	Former Lakes County Council Building Corner Ballarat and Stanley Streets (original part only)	Lot 1, DP 21011 (previously Section 10 and 11), Block IV, Town of Queenstown (2910630600)	2 / 2337	1
107	Courthouse (Former Library and Reading Room and Justice Building), Ballarat Street	Lot 3, DP 20964 and Section 7 Block XXXI, Town of Queenstown (2910500508, 2910500100)	1 / 362 / 7655	1

Ref No	Description	Legal Description (Valuation Reference)	HNZ Cat / No.	QLDC Cat
108	Coronation Bath House, Marine Parade	Section 6, SO 20747 Block	2 / 5223	3
	Extent of Place: Part of the land in Sec 6 Blk	LI, Town of Queenstown		
	LI Town of Queenstown (CT46575), Otago	(2910506600)		
	Land District. Refer to the map of the Extent	,		
	of Place in Section 26.8.1			
109	Old School Building, 1771 Paradise Road	Section 30 Block II Dart SD		2
	J.	(2911131900)		
110	Ayrburn Homestead and Stone Farm	Lot 2 DP 540788 (house)		2
	Buildings	and Lot 1 DP 540788		
		(Dennisons Farm)		
		(2907113108, 2907113107)		
111	Homestead and Stone Stables, Bendemeer	Lot 2 DP 366461		2
	Station	(2907127311)		
112	McQuilkin Cottage and Stables (Original	Lot 1 DP 15921		3
	Part Only), Bendemeer Bay, Lake Hayes	(2907136301)		
113	Brodie Homestead and Farm Buildings (Glen	Lots 1 and 2, DP 22393		3
	Russell)	Block VIII Shotover SD		
		(2907211501)		
114	Closeburn Homestead	Lot 1 DP 22593		3
	Queenstown/Glenorchy Road, Closeburn	(2907317901)		
115	Crown Lodge	Lot 1 DP 16512, Lot 1, DP		3
113	Crown Louge	21358 Block VIII		3
		(2907212200)		
116	Kawarau Station Woolshed, SH 6, Gibbston	Lot 20 DP 27121		3
110	Rawarau Station Wooisneu, Sh 6, Gibbston			3
117	Stronsay Farm Buildings, Gibbston	(2907201600)		3
117	Stronsay Farm Buildings, Globston	Lot 8 DP 23706		3
110	McEntura Hamastand Laka	(2907203702) Lot 1 DP 20834 Block VII		3
118	McEntyre Homestead, Lake			3
110	Hayes/Arrowtown Road, (Original Part Only) McBrides Farm Buildings: consisting of	Shotover SD (29071 28600)  Dairy and Woolshed: Lot 9	2 / 7720	2
119	5	•	2 / 7729	2
	Original Smithy, Dairy, Barn and Woolshed,	DP 22121 Block I Shotover		
	64 Grant Road, Frankton Flats	SD, Smithy: Lot 11 DP		
		304345, Barn: Part Section		
		60, Block I Shotover SD		
		(2910210500, 2910210103,		
120	Deid-adela Ladia Adila	2910210001)		_
120	Bridesdale, Ladies Mile	Lot 3 DP 392823		3
121	5 1 V 1 1 1 Atil	(2907400508)		_
121	Douglas Vale, Ladies Mile	Lot 1 DP 337267		3
		(2907401005)		_
122	Glenpanel, Ladies Mile On un-named road	Lot 1 DP 20162 Part Section		3
	on hill above Ladies Mile	83 Block III Shotover SD		
		(2907123600)		_
123	Willowbrook Homestead, 760 Malaghans	Lot 1 DP 20331 Block VI		3
	Road	Shotover SD (2907110800)		
124	Ben Lomond Station Homestead, 101	Lot 2 DP 1800 Shotover SD		3
	Malaghans Road	(2907100700)		
125	Cockburn Homestead, 18 Malaghans Road	Lot 1 DP 300530		3
		(2907100502)		
126	Muter Farm Homestead (Roger Monk),	Part Section 88 Block VII		2
	McDonnell Road	Shotover SD (2918400400)		
127	Stone Barn, 297 Morven Ferry Road	Lot 4 DP 300119		3
		(2907132313)		
128	Stables, Morven Ferry Road	Lot 2 DP 397 602		3
		(2907132313)	ĺ	l

Ref No	Description	Legal Description (Valuation Reference)	HNZ Cat / No.	QLDC Cat
129	Royalburn Station Homestead, off Crown Range Road (Original Part Only)	Lot 2 DP 304567 (2907212003)		3
130	Mount Aurum Homestead, Skippers, Mount Aurum Recreational Reserve	Sections 148, Block XI Skippers Creek SD Run 818 Blocks 2-4, 7, 8, 11. Poolnoon SD (2907300400)	2 / 5176	2
131	Stables, Barn, Smithy, Stone Cottage, Wooden Cottage and Ruins, Thurlby Domain, Speargrass Flat Road Extent of Place: Part of the land described as Lot 1 DP 22310 (CT35296) and the land described as Lot 2 DP 22310 (CT OT 14C/392), Otago Land District. The Extent of Place encompasses two areas linked by a corridor of land along part of the driveway and the road fence line. Included within the Extent of Place are the wooden cottage, the corrugated iron farm shed, the stone cottage, and two stone stables buildings. These are connected to the ruins of the former homestead by 0.5 m strip of land that runs along the fence line facing Speargrass Flat Road and includes a section of driveway off Speargrass Flat Road, including the iron gates extending 1 m either side of the centreline. For clarity, the Extent of Place includes an area of 1 m around the ruins. Refer to the map of the Extent of Place in Section 26.8.1.	Lot 2 DP 22310 (2907119704)	1/2240	1
132	Seffers Town School House, Moke Creek	Part Block XI, Mid Wakatipu SD		2
133	Eureka House, 17 Ballarat Street, Queenstown	Sections 23 SO 14826, Block II Town of Queenstown (2910503800)		3
134	Forresters Lodge building, Ballarat Street (all external façade)	Lot 1, DP 21011 (previously Section 12), Block IV, Town of Queenstown (2910630600)	2 / 2332	2
135	Van Der Walde Building - facade The Mall, Ballarat Street (Skyline Arcade)	Lot 2, DP 19416 (previously Part Section 13) Block I, Town of Queenstown (2910651000)		2
136	Eichardts Hotel facade, Corner Ballarat Street (The Mall) & Marine Parade, Queenstown	Sections 15 and 16, Block II, Town of Queenstown (2910503201)	2 / 7439	2
137	Mountaineer Hotel facade, Corner Rees and Beach Street, Queenstown	Lot 2 DP 22252 Block VII, Town of Queenstown (2910645501)		2
138	Façade, 3 Rees Street, Queenstown	Part Section 19 and Section 20 Block I, Town of Queenstown (2910651500)		3
139	School House at Mt Aurum	Section 148 Block XI Skippers Creek (2907300400)	2/5176	3

Ref No	Description	Legal Description (Valuation Reference)	HNZ Cat / No.	QLDC Cat
140	Bullendale hydroelectric dynamo and	Section 148 Block XI	1/5601	1
	mining site - including Eden Hut and	Skippers Creek		
	Musters Hut.	(2907300400)		
	Extent of Place: Part of the land described			
	as Sec 148 Blk Skippers Creek SD			Cat
	(Recreation Reserve, NZ Gazette 1985, p			
	5386) and Pt Legal Road (Bullendale Track),			3 3 3 3 3 3 3 3
	Otago Land District, and includes all			
	remnants around the site belonging to the			
	gold mining era and all objects associated			
	with the mining and power generation			
	operations and settlement at Bullendale			3 3 3 3 3 3 3 3
	within the extent of the registration			
	boundary.			3 2 2 3 3
	Refer to the map of the Extent of Place in			
	Section 26.8.1.			
144	Strohle's Hut	Part Run 27 Shotover,		3
		Skippers Creek and Soho		
		SD's (2907300200)		
145	Otago Hotel	Section 148 Block XI		3
		Skippers Creek		
21.0	Chard Dood	(2907301600)		2
216	Chard Road	Road Reserve		+
217	Macnicol Battery, Aurum Basin	Part Section 148 Block XI		2
		Skippers Creek Part Mt		
		Aurum Recreation Reserve		
218	Eureka Battery, Jennings Creek	(2907300400) Part Section 148 Block XI		2
210	Luieka Battery, Jennings Creek	Skippers Creek Part Mt		3
		Aurum Recreation Reserve		
		(2907300400)		
219	Nugget Battery below Nugget Terrace	Part Section 148 Block XI		3
	Transport Surface ( Section 114, Section 114	Skippers Creek Part Mt		
		Aurum Recreation Reserve		
		(2907300400)		
220	Rifle Butt, Lake Wakatipu foreshore	Lake Wakatipu (approx.		3
		250m south-west from		
		Fernhill Road Roundabout)		
221	Beacon Tripod and Beacon	Part Section 109 Block XX		2
		Shotover SD and Lake		
		Wakatipu (2910654000)		
222	Old Shotover Bridge	Joins Crown Land Block II		3
		Shotover Survey District		
		and Spence Road		
223	Victoria Bridge Supports, Gibbston Highway	River and Road Reserve		
224	Ryecroft House, 1800 Gibbston Highway	Lot 1 DP 9947		3
		(2907200800)		
225	Perriam's House, Gibbston Back Road	Lot 3 DP 23253		3
		(2907202903)		
226	Paradise House, (Miller House) Paradise	Section 30 Block II Dart SD	1/7766	2
	Trust, 1771 Paradise Road	(2911131900)		
227	Coll Street Cottage, Coll Street	Lot 1 DP 22743		3
		(2911119101)		

Ref	Description	Legal Description	HNZ Cat	QLDC
No	•	(Valuation Reference)	/ No.	Cat
228	Curries Hut, Dynamo Creek	Part Section 148 Block XI	-	3
	. ,	Skippers Creek Part Mt		
		Aurum Recreation Reserve		
		(2907300400)		
229	Post Office at Seffertown	Part Run 794 Mid		2
		Wakatipu, Shotover,		
		Skippers Creek and		
		Glenorchy SDs		
		(2907303900)		
230	Store at Seffertown	Part Run 794 Mid		2
		Wakatipu, Shotover,		
		Skippers Creek and		
		Glenorchy SDs		
		(2907303900)		
231	Library at Seffertown	Part Run 794 Mid		2
		Wakatipu, Shotover,		
		Skippers Creek and		
		Glenorchy SDs		
		(2907303900)		
232	Resta Stone Stables, Resta Road/Camp Hill	Glenroy Station		3
233	Wentworth Cookshop, 2125 Gibbston	Lot 20 DP 27121		3
	Highway	(2907201600)		
234	Remnants of Gibbston Hotel, Dairy, Stables	Lot 1 and Lot 3 DP 385701		3
	and out buildings. Rapid No. 8, Coal Pit Road	(2907201802, 2907201803)		
235	Gibbston school teachers house, 2214	Part Section 11 Block V		2
	Gibbston Highway	Kawarau SD (2907202000)		
236	Rum Curries Hut, Rafters Road	Section 39 Block V Kawarau		1
		SD (2907204500)		
237	Goods shed, Elfin Bay Station, beside wharf	Section 12 SO 12351		3
		(2911135401)		
238	E. Barnetts Hut - Wyuna Station Scheelite	Section 14 SO 369025		3
	Mining Area	(2911125502)		
239	Kinloch jetty and wharf building	Sec 4, Blk XX Town of		2
		Kinloch (associated with		
		Kinloch Lodge)		
		(2911121600)		
240	Marshall Cottage, Strains Road,	Lot 2 DP 21614		3
	Threepwood, Lake Hayes	(2907123753		
241	Kawarau Falls Dairy and Meat Store	Lot 4 DP 385775		2
242	Threepwood Stables	Lot 2 DP 21614		2
248	Hicks Cottage, Old School Road	Lot 101 DP325561		3
250	Millers Flat Church, Roman's Lane,	Part Section 3 Block x Town		3
	Arrowtown	of Arrowtown		
<u> </u>		(2918217100)		_
251	Former Methodist Church, 8 Berkshire	Pt Secs 1&2 BLK VII		3
	Street, Arrowtown	Arrowtown (2918231100)		
252	Shanahan's Cottage, Arrowtown Golf	Sec 3, Blk XXXII Tn of		3
	Course	Arrowtown (2918400500)		
253	Stone Cottage, 253 Centennial Avenue,	Section 5 SO 445725		2
	Arrowtown (Limited curtilage)	(2907130002)		

Ref No	Description	Legal Description (Valuation Reference)	HNZ Cat / No.	QLDC Cat
301	King Edward VII Memorial Lamp, Corner Wiltshire Street and Berkshire Street, Arrowtown Extent of place: the immediate area around the King Edward VII Memorial Lamp. Refer to the map of the Extent of Place in section 26.8.1	Road reserve adjacent to Block VI, Town of Arrowtown	2/2107	3
302	Explosive Magazine, Malaghans Road, Arrowtown	Sections 9 Block XIX, Town of Arrowtown (2918235002C)	2 / 2108	3
303	World War I Field Gun, reserve, Corner Caernarvon and Durham Street	Part Section 5 Block XVIII Town of Arrowtown (2918234800)		2
304	Scholes Tunnel, Macetown Road	Run 26 Block XVIII Shotover SD Macetown Road (2907214600)		3
305	Cobbled Gutters, Berkshire Street, Arrowtown	Road Reserve	2 / 2086	2
308	World War I Memorial Reserve, Corner Caenarvon and Durham Street Arrowtown	Part Section 5, Block XVIII Town of Arrowtown (2918234800)	2 / 2124	2
309	William Fox Memorial, Coopers Terrace, Arrow River, Arrowtown	Run 26 Block XVIII Shotover SD (2907214600)		2
310	Stone Wall, Arrow Lane Arrowtown	Fronting Lots 1 and 2, DP9213 and Lot 1 DP17116 Block VI, Town of Arrowtown (2918228100, 2918228200)		3
311	Stone Wall, Recreation Reserve, Buckingham Street Arrowtown	Sections 1 and 2, Block XXV, Town of Arrowtown (2918233400, 2918232600)	2 / 2120	3
312	Ah Wak's Lavatory, 2 Buckingham Street Arrowtown	Lot 4 DP 18410 (2918232900)	2 / 2084	2
313	Cemetery Wall	Block II Section 10, 12, 13 Town of Arrowtown (2918234900)		3
314	Stone wall, old Arrowtown Primary School, Anglesea Street	Section 14 Block IV Town of Arrowtown (2918223202)		2
315	Cottage, 9 Anglesea Street Arrowtown	Section 7, Block V, Town of Arrowtown (2918220300)	2/3167	2
316	Cottage, 10 Anglesea Street Arrowtown	Lot 2 DP 342961 (2918223204)	2 / 2087	3
317	Cottage, 11 Anglesea Street Arrowtown	Lot 2, DP11488 (2918220400)	2/3166	2
318	Cottage, 12 Anglesea Street Arrowtown	North Part Section 10/11, Block IV, Town of Arrowtown (2918223100)	2 / 2088	2
319	Cottage, 21 Anglesea Street Arrowtown	Part Section 6, Block II, Town of Arrowtown (2918219400)	2 / 2089	2
320	Cottage, 7 Bedford Street Arrowtown	Lot 1, DP 16248, Block XXIV, Town of Arrowtown (2918216300)	2 / 2091	2
321	Cottage, 3 Berkshire Street Arrowtown	Lot 1, DP 9213, Block VI, Town of Arrowtown (2918228100)	2 / 2122	2

Ref No	Description	Legal Description (Valuation Reference)	HNZ Cat / No.	QLDC Cat
322	Cottage, 18 Berkshire Street Arrowtown	Section 3, Block XIII, Town	2 / 2090	2
		of Arrowtown		
		(2918234400)		
323	Dudley's House Chinese Residence and	Lot 1, DP 8232, being part	2 / 2106	2
	Butlers House, 4 Buckingham Street	Block VII, Town of		
224	Arrowtown	Arrowtown (2918233000)	1 / 4200	1
324	Ah Lum's Cottage, Arrowtown Chinese	Lot 3 DP18410 Block VIII Town of Arrowtown	1 / 4366	1
	Settlement, Middlesex Street	(2918232800)		
325	Cottage (O'Callaghan's) 16 Caernarvon	Section 3 Block XIV, Town	2 / 2100	2
323	Street Arrowtown	of Arrowtown	2,2100	_
		(2918224500)		
326	Old Fever Ward, 24 Caernarvon Street	Lot 2, DP 10960	2 / 2101	3
	Arrowtown	(2918224100)		
327	Off Plumb Cottage, 38 Caernarvon Street	Lot 1, DP 12438	2 / 2112	2
	Arrowtown	(2918222200)		
328	Cottage (Low) 15 Denbigh Street	Lot 1, DP 11234	2 / 2102	2
	Arrowtown	(2918221200)		
329	McClintock's Cottage, 31 Merioneth Street	Sections 2 Block XX, Town	2 / 2103	2
	Arrowtown	of Arrowtown		
		(2918211800)		
330	Masonic Lodge Building, 9 Wiltshire Street	Lot 1 DP19573, Block I,	1 / 2110	2
	Arrowtown	Town of Arrowtown		
224	Cattoria 11 Wilteria Charact Associations	(2918217800)	2 / 21 60	2
331	Cottage, 11 Wiltshire Street Arrowtown	DP19573 Sections 6 & 7 Block I Town of Arrowtown	2/3168	2
		(29182179000		
332	Cottage (former Vicarage) 34 Wiltshire	Section 20, Block VII, Town	2 / 2105	2
332	Street Arrowtown	of Arrowtown	2 / 2103	
	Street, with the will	(2918231500)		
333	Reidhaven, 5 Villiers Street Arrowtown	Part Section 10, Block VII,	2 / 2116	2
	,	Town of Arrowtown	,	
		(2918231900)		
334	Cottage, 8 Villiers Street Arrowtown	Part Sections 2 and 3, Block	2 / 2104	2
		VIII, Town of Arrowtown		
		(2918233200)		
335	Adam's Cottage, 61 Buckingham Street	Part Section 3, Block X	2 / 2097	3
	Arrowtown	Town of Arrowtown		
		(2918217100)		
336	Scheib Cottage (Original Part Only) Arrow	Section 118 Block VIII		3
227	Junction Contamina Assess	Shotover SD (2907130800)		2
337	Doctor's House, Centennial Avenue	Lot 1 DP 22726 Block XXXIII Town of Arrowtown		3
		(2918401200)		
338	Fitzgibbon Cottage, Arrow Junction	Section 82, Block VIII		3
330	Road/Morven Ferry Road	Shotover SD (29071328000		
339	Cottage, Corner Berkshire and Caernarvon	Section 3 Block IV Town of		3
	Street, Arrowtown	Arrowtown (2918223500)		_
340	Crowie's Cottage, 53 Buckingham Street	Part Section 1 Block X Town	2 / 2093	2
	Arrowtown	of Arrowtown		
		(2918217500)		
341	Wilcox Cottage, Corner Devon and Cornwall	Lot 1 DP 12431		3
	Street, Arrowtown	(2918105200)		<u></u>
342	Luker's Cottage, Feehly Hill, Durham Street	Lot 4 DP 11307		3
		(2918235503)		

Ref No	Description	Legal Description (Valuation Reference)	HNZ Cat / No.	QLDC Cat
343	Forbes Cottage, original part only including	Section 2, Block XI Town of		3
	chimney, 67 Buckingham Street Arrowtown	Arrowtown (2918215500)		
344	McLaren Cottage, Corner Ford and Bedford	Lot 2 DP 9802		3
	Street Arrowtown	(2918203900)		
345	Granny Jone's Cottage 59 Buckingham	Part Section 2 & 3 Block X	2 / 2096	2
3.3	Street Arrowtown	Town of Arrowtown	2 / 2000	-
	Street/MTOWtoWil	(2918217200)		
346	Gilmour's Cottage original parts only, 5	Lot 2 DP 19573		3
340	Hertford Street Arrowtown	(2918218000)		3
347	Meg Cottage corner Hertford and	Section 5 Block XII Town of		3
347	Merioneth Street Arrowtown	Arrowtown (2918212200)		3
240				3
348	Johnston Cottage 51 Devon Street	Lot 2 DP 16516		3
	Arrowtown.	(2918105900)		
349	Brodie Cottage 32 Kent Street Arrowtown	Section 6 Block XV Town of		3
		Arrowtown (2918222600)		<u> </u>
350	Preston Cottage 30 Kent Street Arrowtown	Section 5 Block XV Town of		3
		Arrowtown (2918222700)		
351	Furneaux Smith House, 5 Caernarvon Street	Lot 7 DP 11302 Town of		3
	Arrowtown	Arrowtown (2918234000)		
352	Currie's Cottage, Manse Road Arrowtown	Lot 2 DP 300024 Town of		3
		Arrowtown (2918410800)		
353	Murphy's House, 1 Merioneth Street	Lot 2 DP 25997 Block XI		3
	Arrowtown	Town of Arrowtown		
		(2918215800)		
354	Cottage (Fitzpatrick) 27 Merioneth Street	Section 2 Block XX Town of		3
	Arrowtown	Arrowtown (2918211800)		
355	Policeman's House 70 Buckingham Street,	Lot 19 DP 9914 Block VI		3
	Arrowtown	(2918214300)		
356	Pittaway's Cottage, 69 Buckingham Street	Section 3 Block XI Town of	2 / 2099	3
550	Arrowtown	Arrowtown (2918215600)	2 / 2000	
357	Roman's Cottage 65 Buckingham Street,	Lot 1 DP 12521	2 / 2098	2
337	Arrowtown	(2918217000)	2 / 2030	-
358	Stevenson's Cottage 55 Buckingham Street,	Part Sections 1 & 2 Block X	2 / 2094	2
336		Town of Arrowtown	2 / 2034	
	Arrowtown	(2918217400)		
250	Cattaga 20 Miltabina Street America	'		2
359	Cottage, 28 Wiltshire Street Arrowtown	Part Section 1 Block VII		2
		Town of Arrowtown		
260	0 46 W. 11 . 6.	(2918231200)		
360	Summers Cottage 16 Wiltshire Street,	Lot 1 DP 23743 Town of		2
	Arrowtown	Arrowtown (2918227801)		
361	Summers Cottage, 12 Stafford Street	Lot 2 DP 16665 Block XVI		2
	Arrowtown	Town of Arrowtown		
		(2918226200)		
362	Postmaster's House, 54 Buckingham Street,	Lot 2 DP 21884 Block VI	2 / 2113	2
	Arrowtown	(2918228801)		
363	Walnut Cottage, 265 Arrowtown-Lake	Lot 1 DP 5746		3
	Hayes Road, original building only	(2907114002)		
365	Reid's Stables, 40 Wiltshire Street,	Lot 9 DP 1923	2 / 2115	2
-	Arrowtown	(2918231800)		
366	Presbyterian Manse, 51 Manse Road	Lots 1 DP 342248		2
550	Arrowtown	(2918410007)		_
367	St John's Church, 26 Berkshire Street	Section 1, Block XVIII, Town	2 / 2119	2
JU/		1	2 / 2119	
	Arrowtown	of Arrowtown		
		(2918234700)	1	1

Ref	Description	Legal Description	HNZ Cat	QLDC
No		(Valuation Reference)	/ No.	Cat
368	St Paul's Anglican Church, 13-15 Berkshire	Section 1 & 2, Block IV,	2 / 2121	2
	Street, Arrowtown	Town of Arrowtown		
		(2918223400)		
369	Anglican Vestry Building, 15 Berkshire	Sections 1 & 2, Block IV,	2 / 2123	3
	Street, Arrowtown	Town of Arrowtown		
	,	(2918234700)		
370	St Patrick's Church (Roman Catholic) &	2918218100	2 / 2117	2
	Blessed Mary MacKillop Cottage 7 Hertford		_,	
	Street Arrowtown			
372	Arrowtown Borough Council Buildings, 57	Lot 1 DP 26376 Block X,	2 / 2095	1
372	Buckingham Street Arrowtown	Town of Arrowtown	2 / 2033	1
	Buckingham Street Arrowtown			
272	Doct Office 52 Dualingham Street	(2918217300)	2 / 2114	2
373	Post Office, 52 Buckingham Street,	Lot 1 DP 21884 Block VI	2 / 2114	2
	Arrowtown	Arrowtown (2918228800)		
374	Jail and Reserve (0.0545ha), 8 Cardigan	Lot 7, DP 9914, being Part	1/350	1
	Street Arrowtown	Section 15, Town of		
		Arrowtown (2918213600)		
375	Police Camp Building Butler Park,	Part Section 2 Block XXV		2
	Arrowtown	Town of Arrowtown		
		(2918233400)		
378	Arrowtown General Store, 18-20	Lot 1 DP 27544	1 / 4370	2
	Buckingham Street, Arrowtown	(2918229800)		
379	Stable Block (The Stables Restaurant), 28	Lot 1 DP 12884	2 / 2118	2
	Buckingham Street, Arrowtown	(2918229600)		
380	Stone Cottage, 51 Buckingham Street	Part 1 Section 1, Block X,	2 / 2092	2
300	Arrowtown	Town of Arrowtown	2 / 2032	~
	Allowtown	(2918217600)		
201	D.N. 7. Access. Decilations, 20. Decilional and	· ' '	2 / 2005	2
381	B.N.Z Agency Building, 30 Buckingham	Lot 2 DP 12884	2 / 2085	2
	Street, Arrowtown	(2918229500)		
382	Lakes District Museum (former Bank), 47	Sections 1-3 Block IX	2 / 2111	2
	Buckingham Street, Arrowtown	Arrowtown (2918230900)		
385	Macetown Ruins and Reserve, Vicinity	Land on SO's 14538, 18539		3
	Macetown	and 18612. Section 1, Block		
		XIV, Shotover SD, SO18612,		
		Sections 1-6, Block I,		
		Sections 104, Block II;		
		Sections 1-10 Block III,		
		Sections 1-6 Block V;		
		Sections 1-6 Block VI;		
		Sections 2 & 5 Block VII;		
		Sections 1-15 Block VIII;		
		Sections 1-4 Block IX;		
		Sections 1-10 Block X;		
		-		
		sections 1-10 Block XI;		
		Sections 1-9 Block XII; and		
		Sections 1-9 Block XIII;		
		Mining Reserve adjoining		
		Block II,III,IV,IX,X & XII and		
		adjacent to Block I & VIII		
		and Crown Land adjoining		
		Blocks V, VI,VII,VIII,IX & XIII		
		and adjacent to Block 1;		
		Town of Macetown. As in		
		all document no's 489403		
		and 149467. SO Plan		
	I and the second		ĺ	I
		14537; SO Plan 14538; SO		

Ref	Description Legal Description		HNZ Cat	QLDC
No		(Valuation Reference)	/ No.	Cat
387	Britannia Terrace, Macetown Road	Block XVIII Shotover SD, Lot		3
		1 DP 12267; Lots 1 & 2 DP		
		12940; Lots 1-4 DP 15443;		
		Sections 3-5 Block VI Town		
		of Arrowtown;Lots 1 & 2 DP		
		21884, Sections 14-15 Block		
		IX Town of Arrowtown; Lot		
		I DP 27170, Lot 1 DP 21701;		
		Town of Arrowtown and		
		the legal road to which all		
		these properties front,		
		Sections 1-9 Block IX		
		(2907214600, 2918229600,		
		2918229500, 2918229400,		
		2918229300, 2918229200,		
		2918229100, 2918229000,		
		2918228902, 2918228800,		
		2918228801, 2918230300,		
		2918230400, 2918230500,		
		2918230600, 2918230700,		
		2918230800, 2918230900		
400	Stone seat, Kingston foreshore	Section 1 Block XX Kingston		3
		Town (2913106700)		
401	Square stone culvert, under railway yards.	Road Reserve - Kent Street		3
402	Stone cairn, site of the launching of the Earnslaw	Road Reserve - Kent Street		3
403	Rock retaining wall, wharf approach,	Lake Wakatipu		3
403	Kingston	Lake Wakatipu		3
404	Wharf, Kingston	Lake Wakatipu		3
404	Old School Building (current library), 48	Lot 1 Section 15 Block 1		3
405	Kent Street			3
410		Kingston (2913126700) Section 16 Block X Town of		3
410	Ships Inn, 24 Cornwall Street			3
		Kingston (2913114300)		

Ref	Description	HNZ Cat	QLDC	
No	Description	Legal Description (Valuation Reference)	/ No.	Cat
411	Kingston Flyer Railway, including: Railway turntable, water tank and crane. The railway line from Kingston to Fairlight (up to the QLDC District boundary) Kingston Railway Station. Water weir	Lots 1 & 6 DP 306647 Lot 2 Part Lot 1 DP 318661; Block I, V, XII Kingston SD; Sections 1-3, 5, 7-10, 12-15, 20, 23 & 24 Block VI Town of Kingston; Section 2, 4, 6- 8, 10, 11, 25, Part Section 3, 5, 9 Section 1; SO7617; Section 1-3 SO10898 SO 10760; Run 593. Lot 2 Part Lot 1 DP 318661; Lot 1 DP 306648; Block I, V, XII Kingston SD; Sections 1-3, 5, 7-10, 12-15, 20, 23 & 24 Block VI Town of Kingston; Section 2, 4, 6-8, 10, 11, 25, Part Section 3, 5, 9 Section 1; SO7617; Section 1-3 SO10898 SO 10760; Run 593; Lot 9DP 306647; Lot 4DP 318631 Section 1 Block X Part Section 8 Block I Kingston SD Scenic Reserve Balance at 29280-43500 (2913104205, 2913102800, 2913104206, 2913104209, 2913104210,2913101801,2 913102800)		2
500	Old Butchery, Tuohy's Gully, Cardrona	Part Section 3 Block I Cardrona SD		2
506	Wilkin Memorial 2 Mclellan Place, Albert Town	Lot 23 DP 24481 Block IV Lower Wānaka SD (2908326330)		2
507	Soldiers Monument Chalmers Street Lookout QLDC Local Purpose Reserve Wānaka	Lot 1 DP 4961 Wānaka Memorial Reserve (2905309900)		2
508	Early Graves and Pioneer Memorial Albert Town Cemetery Reserve, Lake Hāwea - Albert Town Road	Section 20, Block V Lower Wānaka SD (2908201200)		2
509	James Horn Plaque, Albert Town Bridge over the Clutha River (Albert Town side of the river, upstream side of the bridge), Albert Town, Lake Hāwea Road  Road Reserve adja Section 1 SO 24606 (Adjacent to 29083			2
510	Studholme Nursery Plaque, Vicinity of the site of early Cardrona nursery, Cardrona Road, Cardrona Valley	Road Reserve adjacent to P254 part Run 505C Cardrona SD (Adjacent to 2906119900)		2
511	Scaife Plaque, Mount Roy	Part Section 1 SO 22998 (2906122801)		2
512	Stone Ruin (Landreth property) 342 Kane Road, Hāwea Flat	Section 51 Block VII Lower Hāwea SD (2908211300)		3
513	Homestead Foundation QLDC Recreation Reserve Norman Terrace to Mt Aspiring Road	Lot 1 DP 16152 Lower Wānaka SD (2905401400)		2
514	Cabaret Building Foundations, Ruby Island	Ruby Island Lower Wānaka SD (2906122700)		3

Ref	Description	Legal Description	HNZ Cat	QLDC
No	Luggata Dad Dridge Dural Luggata	(Valuation Reference) / No		Cat
515 520	Luggate Red Bridge, Rural Luggate	Road and River Reserve Lot 39 DP 7458 Albert Town		3
320	Old Stone Cottage 100-120 Alison Avenue Albert Town			3
521		Extn No 3 (2908330500) Lot 2 DP 24047		2
521	Glebe House, 133 Stone Street, original			2
F22	house only	(2905371000)		1
522	Halliday Homestead, 85 Halliday Road	Lot 2 DP 340274		3
F22	Duelle Femilie Change Herrer HErrer Deel	(2906304710)		2
523	Drake Family Stone House, Hāwea Back	Section 34 Block I Lower		3
524	Road	Hāwea SD (2908207200)		_
524	Stone Cottage and Stables next to Luggate	Lot 1 DP 15124 Block VI		2
	Hotel, 60 Main Road, Luggate	Tarras SD (2908300900)		
525	Pearce Clay stone hut, 590 Mount Barker	Part Lot 1 DP 17508 Block I		3
	Road	Lower Wānaka SD		
		(2906109502)		
526	Cob House and Stone Shed, 107 Maxwell	Lot 2 DP 23129 Block I		3
	Road	Lower Wānaka SD		
		(2906109500)		
527	Old John Cottage – (F Urquhart Property)	Part Section 52 Block I,		3
	Corner Gladstone Road and Hāwea Back	Lower Hāwea SD		
	Road, Hāwea	(2908204500)		
528	"Blairnhall" 115 Hāwea Back Road (Private	Lot 1 DP 9204 Block V		3
	Dwelling)	Lower Hāwea SD		
		(2908207800)		
529	Sod Cottage, 25 Loach Road, Hāwea Flat	Section 88 Block XII Lower		3
	,	Hāwea SD (2908215500)		
530	McClennan's Cottage, 64 McClennan Road	Lot 2 DP 343710		3
	Hāwea Flat	(2908214101)		
531	Cob Cottage, 324 Luggate-Tarras Road,	Part Section 3 Block VII		2
JJ1	Hāwea Flat	Tarras SD (2908211800)		_
532	McPherson House, Hāwea-Albert Town	141143 3D (2300211000)		3
JJ2	Road			3
534	St Columba Anglican Church Corner	Section 4 & 5 Block XXI	2 / 7465	3
334	MacDougall/Upton Street Wānaka	Wānaka Town	2 / 7403	3
	WacDougail, Opton Street Wallaka			
F2F	Farman Ct Dataiala Cathalia Chanah CF	(2905338100)		2
535	Former St Patricks Catholic Church 65	Lot 1 DP 337991		3
F26	Newcastle Road, Hāwea Flat	(2908212605)		_
536	St Ninians Presbytarian Church, Kane Road,	Part Section 11 Block V		3
	Hāwea Flat	Lower Hāwea SD		
		(2908217800)		
538	Old Jail Buildings – timber cell and stone	Lot 3 DP 27690		2
	building 2 Dunmore Street Wānaka	(2905307103)		
539	Luggate School Plaque Kingan Road Luggate	Part Section 5 Block VI		2
		Tarras SD (2908301200)		
540	Old Post Office Building, Camp Hill Road,	Part Section 11 Block V		3
	Hāwea Flat	Lower Hāwea SD - Hāwea		
		Flat (2908217500)		
541	Hāwea Flat School building, located on the	Part Section 11 Block V		3
	north-eastern corner of the school site,	Lower Hāwea SD		
	corner of Camphill Road and Kane Road,	(2908217700)		
	Hāwea Flat			
542	Blacksmith Shop (Part of Templeton Garage)	Lot 1 DP 19201 Section 4		3
	21 Wicklow Terrace, Albert Town	Block XI Albert Town		
		(2908333300)		
543	Cardrona Hotel Facade, Crown Range Road	Part of Sections 4, 9-10	2 / 2239	1
5.5	Cardrona	Block VII Cardrona Town	- , -255	-
		,ock the caracona lower	•	

Ref No	Description	Legal Description (Valuation Reference)	HNZ Cat / No.	QLDC Cat
544	Old Flour Mill 114 & 126 Main Road SH 6	Part Section 1, Block VI,	2 / 3242	2
	Luggate	Tarras SD (2908309100)		
545	Hotel Stonework Facade, 60 Main Road/SH	Lot 1 DP 15124 Block VI		3
	6, Luggate	Tarras Surrey District (2908300900)		
546	Wānaka Store Façade, 70 Ardmore Street	Lot 2 DP 17535 (2905202400)		2
549	Stone Homestead McCarthy Road Hāwea	Section 41 Block I, Lower		3
	Flat	Hāwea SD (2908207300)		
550	Woolshed Studholme Road, Wānaka	(2905373922)		3
552	Cardrona Hall and Church, Cardrona Valley	Section 10 Block I Cardrona		1
	Road	SD (2906125700)		
553	Chalmers' Cottage, 41 Warren Street/corner	Section 16 Block XXX Town	2/9045	3
	of Helwick Streeat, Wānaka (excluding carport)	of Wānaka (2905316100)		

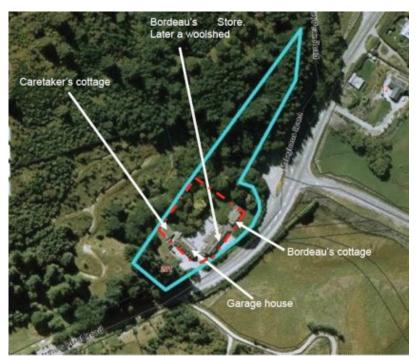
#### 26.8.1 Maps showing and defining 'extent of place'



3a and 3b - Antrim Engine and Boiler, and Slipway and Cradle, Kelvin Peninsula. The Extent of Place is shown by the red outline



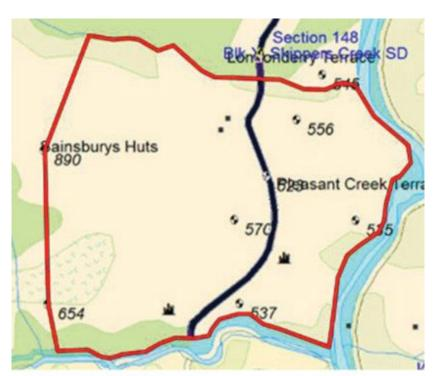
56 - Hulbert House - 68 Ballarat Street, Queenstown. The Extent of Place is shown by the black outline.



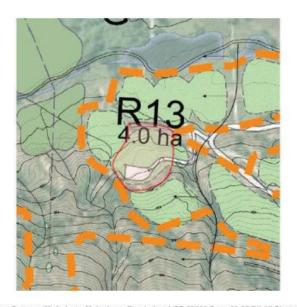
57 - Bordeau's Store - 201 Arthurs Point Road. The Extent of Place is indicated by the red dotted line. The Extent of Place includes only the land surrounding the original store and cottage.



58 - Stone Building - 17 Brisbane Street, Queenstown. The Extent of Place is shown by the black outline.



67 - The Pleasant Terrace Workings - Sec 148 Blk XI Skippers Creek SD (NZ Gazette, 1985, p.5386) and legal road (part of Skippers Road), Otago Land District. The Extent of Place is shown by the red outline.



71 - Stone Cottage (McAuley) - Malaghans Road - Lot 1 DP 27269 Secs 29 57 Blk VI Shotover SD. The Extent of Place is shown by the red outline.



82 - Millbrook stables (remaining historic stone structure), the implement shed (remaining historic stone structure), and the blacksmith's building/ smoker - The Extent of Place is shown by the red outline.



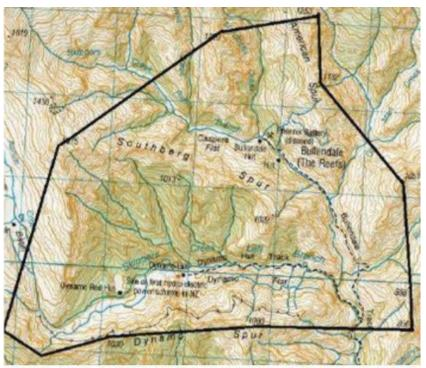
93 - Butel's Flourmill (original foundations and stone wall), Off Butel Road, Millbrook Area - The Extent of Place is shown by the red outline.



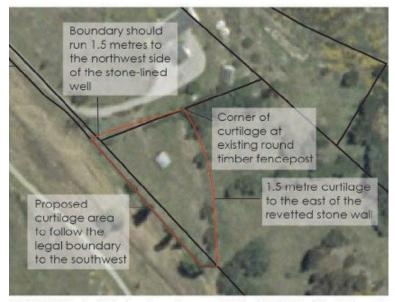
108 - Coronation Bath House, Marine Parade. The Extent of Place is indicated by the white circle.



131 - Thurlby Domain - Speargrass Flat Road. The Extent of Place is shown by the purple outline.



140 - Bullendale - Section 148 Block XI Skippers Creek. The Extent of Place is shown by the black outline.



Ref 253 - 253 Centennial Ave, Arrowtown - Speargrass Flat Road. The Extent of Place is shown by the red outline.



301 - King Edward VII Memorial Lamp - Corner of Wiltshire Street and Berkshire Street, Arrowtown. The Extent of Place is indicated by the white circle.



333 - Reidhaven - 7 Villier's St, Arrowtown. The Extent of Place is shown by the yellow outline.



367 - St John's Church - 26 Berkshire Street Arrowtown. The Extent of Place is shown by the red outline.



379 - Stable Block (The Stables Restaurant) - 28 Buckingham Street, Arrowtown. The Extent of Place is shown by the black outline.

### **26.9** Sites of Significance to Maori

#### **26.10** Heritage Overlay Areas

#### 26.10.1 Skippers Heritage Overlay Area



#### 26.10.2 Statement of Significance

The Skippers Heritage Overlay Area (SHOA) represents some of the most historically and archaeologically significant 19th century gold mining sites in Otago and Southern New Zealand. Together, the diverse gold mining sites and features form a historically rich landscape that embodies the 1860s gold mining efforts and challenges of early miners, as well as later, more sophisticated mining technology that was needed to access the more difficult deposits of gold. In combination with the remote and stunning natural landscape of the Shotover River valley, the SHOA offers a unique, largely intact, and publicly accessible historic gold mining experience for visitors to the Shotover River. Within the SHOA, the precipitous later 19th century Skippers Road (1883 to 1890), the deserted Skipper's Township (1862) and the 1901 Skippers Suspension Bridge are all highly significant heritage sites that have been recognised by their Heritage New Zealand listings. In addition, over 130 archaeological sites within the SHOA are entered on the New Zealand Archaeological Association Site Recording Scheme, demonstrating the outstanding heritage significance of the Skippers Heritage Overlay Area.

#### **26.10.3** Key Features to be protected

- 26.10.3.1 The Skippers Road and its historic revetments and construction features.
- 26.10.3.2 The Skippers suspension bridge and former township area.
- 26.10.3.3 All other known archaeological sites, including sluiced terraces.
- 26.10.3.4 Unobstructed views along the Skippers Canyon section of the Shotover River.

#### 26.10.4 Moke Lake and Sefferton Heritage Overlay Area





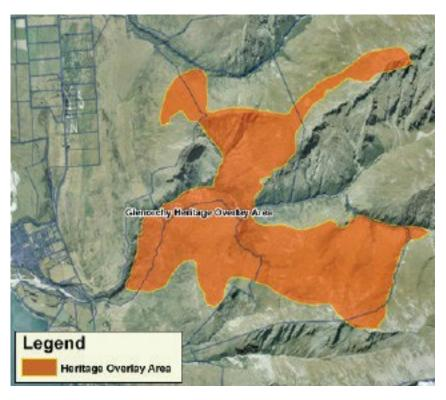
26.10.5 Statement of Significance

The Sefferton and Moke Lake Heritage Overlay Areas ((SMLHOA) are significant for their concentrations of historic gold and copper mining remains, which include both mining infrastructure and settlement sites. The extensive and well preserved complex of features along Moonlight Creek and Moke Creek are an important part of the wider history of the Wakatipu gold rush, linking closely with the Shotover River, Arrow River and Macetown / Rich Burn goldfields. Sefferton / Moke Creek was the site, albeit short lived, of an early tented gold rush township that settled into a remote, mountain community that survived into the 1950's. Its remains provide tangible reminders of the many local stories that survive of the mining community and their hardships and life in the mountain goldfields of Otago.

#### 26.10.6 Key Features to be protected

- 26.10.6.1 The former mining settlement remains at Moke Creek / Sefferton including the surviving cottages, huts, gardens and plantings.
- 26.10.6.2 The copper mining site along Moke Lake Road.
- 26.10.6.3 Moke Lake Road and the historic track to Butchers Hut along the true right bank of the Moonlight Creek.
- 26.10.6.4 The extensive stone and earthwork mining remains centred on Sheepyard Terrace and the Moonlight Creek.
- 26.10.6.5 The 8.8km water race leading from above Montgomery's Creek to the Sheepyard Terrace area and below.
- 26.10.6.6 All other known archaeological sites and listed historic places within the SMLHA.

#### 26.10.7 Glenorchy Heritage Overlay Area



#### 26.10.8 Summary of Significance

The Glenorchy Heritage Overlay Area (GHOA) is significant for its specific scheelite mining activities that extended from the 1880's until the 1980's, which have left a significant group of mine sites and infrastructure, along with a unique social history of the people who worked there. Collectively, these activities left behind a sequence of evidence that follows the mining cycle that began here in the 1880s and which may well recommence at some point in the future. The sites within this heritage overlay area represent the hard won and sometimes fruitless endeavours of a close knit community of miners that spanned a hundred years of mining at Glenorchy. The GHOA encompasses the majority of the key mine sites, tracks, a cableway and sections of water races that represented the primary scheelite producing area in New Zealand. The combination of private and state-owned mines is also a unique part of the GHOA's history in the ubiquitous and contemporary gold mining industry of the Wakatipu

## PART 5

## **HISTORIC HERITAGE 26**

Basin. Overall, the scheelite mining history symbolised by the GHOA is a unique one of national heritage significance.

#### 26.10.9 Key features to be protected

26.10.9.1 All mine portals and associated structures, mining huts, the cableway and track ways within the GHOA boundary last used prior to 1960.

Rule 26.10.9.1 and relief sought	Appellant Court Number	Consequentially Affected Provisions
Amend Rule 26.10.9.1 as follows:  All mines Significant heritage mine entrances, mining huts, the cableway and track ways within the ghL boundary (including the Black Peak Mine).	New Zealand Tungsten Mining Limited ENV-2018-CHC-151 (consent order issued)	Section 26.10.8

Rule 26.10.9.2 and relief sought	Appellant Court Number	Consequentially Affected Provisions
Delete Rule 26.10.9.2	New Zealand Tungsten Mining Limited ENV-2018-CHC-151 (consent order issued)	Section 26.10.8

Rule 26.10.9.3 and relief sought	Appellant Court Number	Consequentially Affected Provisions
Delete Rule 26.10.9.3	New Zealand Tungsten Mining Limited ENV 2018 CHC 151 (consent order issued)	Section 26.10.8

#### 26.10.10 Macetown Heritage Overlay Area



#### 26.10.11 Summary of significance

Although it covers a large area, the Macetown Heritage Overlay Area (MHOA) is significant for its concentration of historic gold mining sites, focussed on the deserted mining town of Macetown, which span from the earliest exploitation of gold in the Arrowtown area in 1862, through to the end of gold mining in the 1930's. Such a continuum of mining activity – first alluvial then hard-rock or quartz – has left a distinct and intelligible landscape with diverse features and stories linked by a series of mining tracks that still allow access to this remote and stunning countryside. The MHOA encompasses three key areas; the Rich Burn Valley, Macetown and the Arrow River valley, all three of which have distinctive characters and features that coalesce to form a broader mining heritage of regional significance. Among these, Macetown is highly significant, representing the surviving remains of a remote 19th century mining village to which stories are still attached and some history has been traced to its founders, occupants and demise. Situated within its larger mining heritage context, Macetown can be interpreted as part of a community of gold mining activity sites, which are a key part of the wider Otago gold mining story.

#### **26.10.12 26.10.12** Key features to be protected

- 26.10.12.1 The (Department of Conservation) Macetown Historic Reserve area including the Macetown Road.
- 26.10.12.2 The Rich Burn mining remains (e.g., Anderson's Battery and the Homeward Bound Battery; the Sunrise Mine Office).
- 26.10.12.3 The historic mining tracks of Hayes Creek, Sawpit Gully and Advance Peak and similar tracks within the MHOA.
- 26.10.12.4 All other known archaeological sites and listed historic places within the MHOA.

### **26.11** Heritage Orders

Ref No	Map Ref	Related Listed Heritage Features	Purpose	Heritage Protection Authority	Site and Legal Description
1	28	See 362 and 373	To protect and preserve the buildings known as the Postmaster's House and the Arrowtown Post Office and their associated buildings and their surrounding land (refer to site files for complete description of heritage order).	Queenstown Lakes District Council	52 and 54 Buckingham Street Lots 1 and 2, DP 21884, Block VI, Town of Arrowtown (Valuation reference 2918228800 and 2918228801)
2	36		To protect the building known as Archer cottage and the historic relationship created by buildings on Marine Parade, the space between these buildings and the relationship between these buildings and the public space onto which they front (refer to site files for complete description of heritage order).	Queenstown Lakes District Council	Lot 15 DP 302022

### **26.12** Inventory of Archaeological Sites

Ref. No.	Map Ref	Description	Legal Description	HNZ Cat/No
700	9	Maori Ti Pits and paved area. Between Dart Bridge and Kowhai Creek true right bank of Dart River below road	Sec 3 SO 24940; Pt Sec 20 Block I Dart SD	2/5600
705	9	Sawmill Settlements Turners Creek – Kinloch Mill Creek	Pt Recreation Reserve C, Block II Upper Wakatipu SD (NZG 1891 p.790)	2/ 5605
706	10	Suspended Pipe Siphon in Stony Creek	Part Mt Aurum Historic Reserve Run 753 Block XI Skippers SD, Sec 1 SO 430611	2/5606
707	13	Mining Tunnel Oxenbridge Tunnel	Crown Land Block XIX Shotover SD, Marginal Strip; Pt Section 148 Blk XIX Shotover SD	2/5607
708	28	Lime Kilns and Manager's residence Bobs Cove	Pt Reserve A Block V Mid Wakatipu SD (Recreation Reserve, NZ Gazette 1891 p.1049	2/ 5608
709	38	Gold Mining – All relics in Twelve Mile Creek	Part Run 707 Block IV Mid Wakatipu SD	2/5609
710	28	Arrowtown Chinese Settlement	Lot 3, 4 and 5 DP 18410, Arrowtown Historic Reserve, Sections 1 and 2 SO 21055, Section 17 TN of Block XIX Arrowtown	2/5613
711	10	Wong Gong's Terrace Historic Area	Part Run 27	7549
712	39	Sew Hoy's Big Beach Claim Historic Area	Legal River	7545