# Breresford Submission #149 on the Proposed Queenstown Lakes District Plan (Upper Clutha)

Graphic Supplement - Landscape and Visual Evidence of William Field 4 April 2017



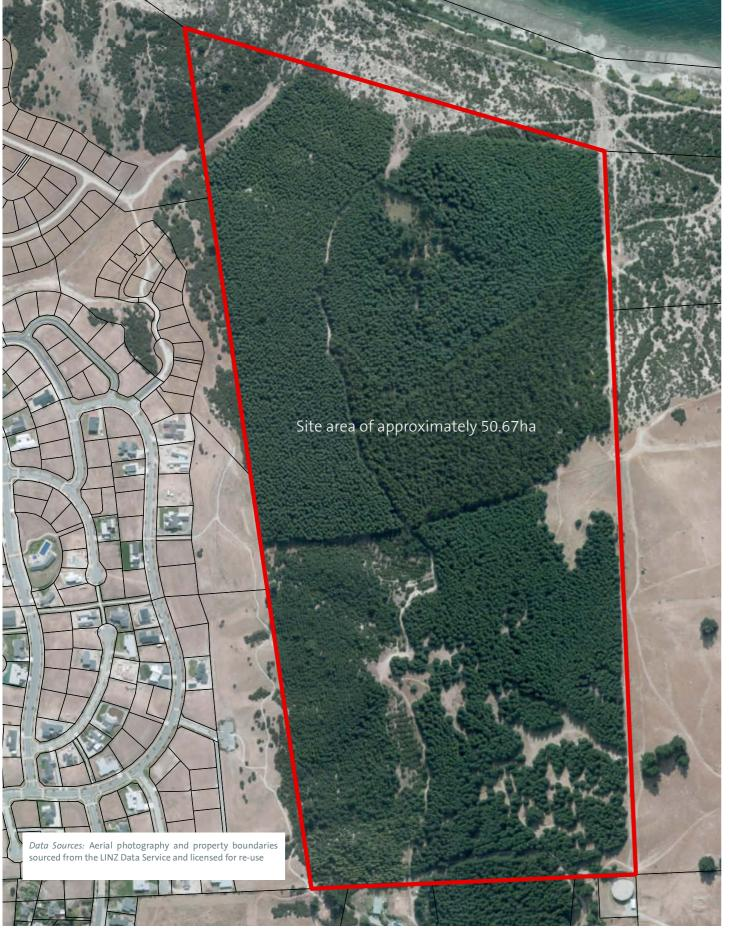


Figure 1: Beresford Submission Area Plan

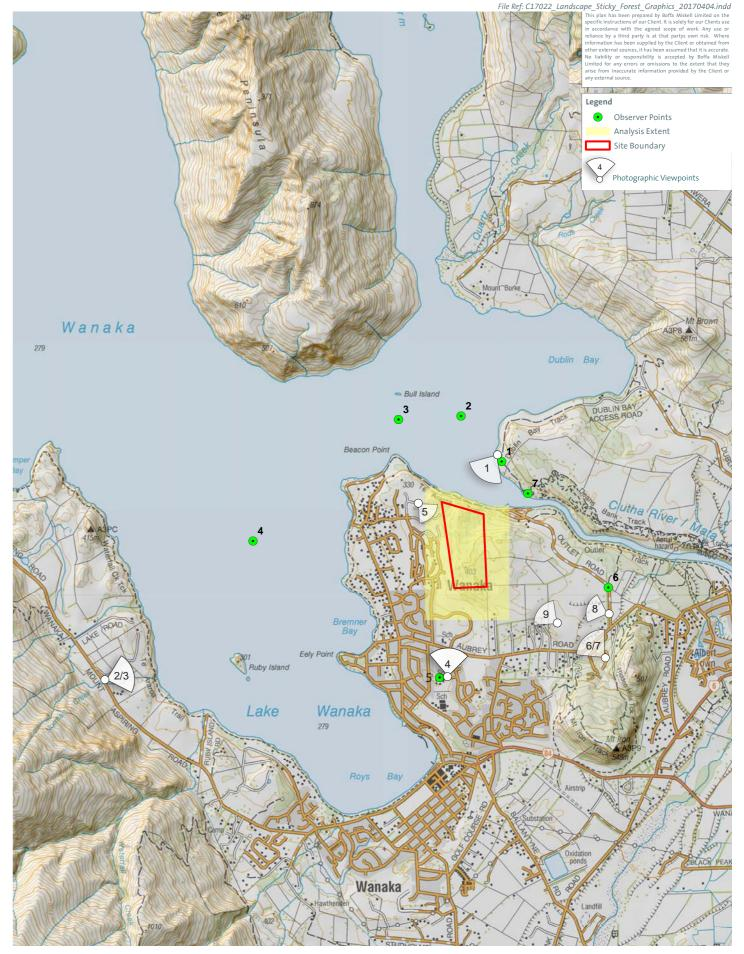


Figure 2: Site Location/Photographic and Visibility Analysis Viewpoints




This plan has been prepared by Boffa Miskell Limited on the specific instructions of our Client. It is solely for our Client's use in accordance with the agreed scope of work. Any use or reliance by a third party is at that party's own risk. Where information has been supplied by the Client or obtained from other external sources, it has been assumed that it is accurate. No liability or responsibility is accepted by Boffa Miskell Limited for any errors or omissions to the extent that they arise from inaccurate information provided by the Client or any external source.



Data Sources: Aerial from LINZ LDS, Crown Copyright Reserved.

MR BERESFORD SUBMISSION #149 ('STICKY FOREST') PROPOSED QLDC DISTRICT PLAN



Photographic Viewpoint 1: View taken from Dublin Bay/outlet to Clutha River area, looking south towards the Site. Distance to Site: Approx. 770m.



Site. Distance to Site: Approx. 4.8km

## MR BERESFORD SUBMISSION #149 ('STICKY FOREST') PROPOSED QLDC DISTRICT PLAN

Graphic Supplement - Landscape and Visual Evidence of William Field

| Date: 3 April 2017 | Revision: 2 |

Plan prepared by Boffa Miskell Limited

Photograph Viewpoint 3: Close up view from Photographic Viewpoint 2 location.



Photographic Viewpoint 4: View taken looking northward towards the Site from the Ironside Drive roundabout at Wanaka Primary School. Distance to Site: Approx. 1.2km.




Photographic Viewpoint 5: View taken looking eastward towards the Site from Infinity Drive in the Peninsula Bay residential area. Distance to Site: Approx. 300m.

#### MR BERESFORD SUBMISSION #149 ('STICKY FOREST') PROPOSED QLDC DISTRICT PLAN

Graphic Supplement - Landscape and Visual Evidence of William Field

| Date: 3 April 2017 | Revision: 2 |



Photographic Viewpoint 6: View taken looking north-westward towards the Site from Hidden Hills Drive. Distance to Site: Approx. 1.85km.



Photographic Viewpoint 7: Close up view from Photographic Viewpoint 6 (above) location.

MR BERESFORD SUBMISSION #149 ('STICKY FOREST') PROPOSED QLDC DISTRICT PLAN

Graphic Supplement - Landscape and Visual Evidence of William Field

| Date: 3 April 2017 | Revision: 2 |



Photographic Viewpoint 8: View showing the eastern part of the Site from Northlake subdivision area. Distance to Site: Approx. 1.6km.



Photographic Viewpoint 9: View showing the eastern part of the Site from Northlake subdivision area. Distance to Site: Approx. 700m.

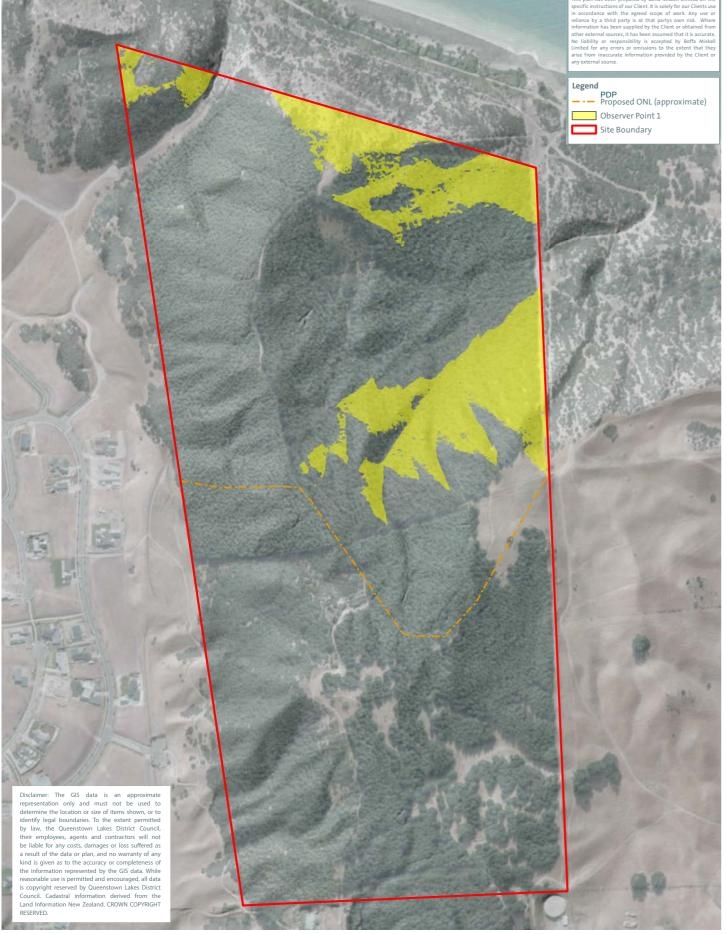
#### MR BERESFORD SUBMISSION #149 ('STICKY FOREST') PROPOSED QLDC DISTRICT PLAN

Graphic Supplement - Landscape and Visual Evidence of William Field

| Date: 3 April 2017 | Revision: 2 |

Legend PDP

--- Proposed ONL (approximate)




Observer Point 2 Disclaimer: The GIS data is an approximate representation only and must not be used to determine the location or size of items shown, or to dentify legal boundaries. To the extent permitted by law, the Queenstown Lakes District Council, by law, the Queenstown Lakes District Council, heir employees, agents and contractors will not be liable for any costs, damages or loss suffered as a result of the data or plan, and no warranty of any kind is given as to the accuracy or completeness of he information represented by the GIS data. While easonable use is permitted and encouraged, all data is compribly reserved by Queenstown Lakes District Figure 4: Observer Point 2 (Indicative visibility based on LIDAR survey information)





This plan has been prepared by Boffa Miskell Limited on the specific instructions of our Client. It is solely for our Client's use in accordance with the agreed scope of work. Any use or reliance by a third party is at that party's own risk. Where information has been supplied by the Client or obtained from other external sources, it has been assumed that it is accurate. No liability or responsibility is accepted by Boffa Miskell Limited for any errors or omissions to the extent that they arise from inaccurate information provided by the Client or any external source.



Data Sources: Aerial from LINZ LDS, Crown Copyright Reserved.
District Plan Zones Sourced from QLDC.

Projection: NZGD 2000 New Zealand Transverse Mercator.

MR BERESFORD SUBMISSION #149 ('STICKY FOREST') PROPOSED QLDC DISTRICT PLAN

**Graphic Supplement - Landscape and Visual Evidence of William Field** 

| Date: 3 April 2017 | Revision: 2 |

Plan prepared by Boffa Miskell Limited

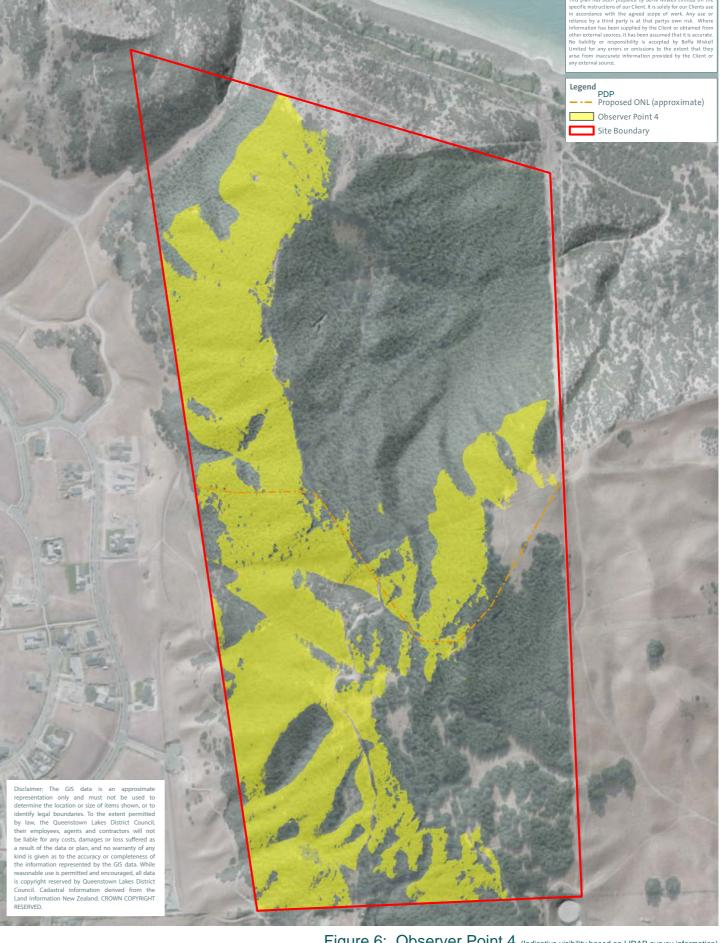


Figure 6: Observer Point 4 (Indicative visibility based on LIDAR survey information)

File Ref: C17022\_Landscape\_Sticky\_Forest\_Graphics\_20170404.indd





This plan has been prepared by Boffa Miskell Limited on the specific instructions of our Client. It is solely for our Client's use specific instructions of our client. It is solery for our client, its solery for our client, its in accordance with the agreed scope of work. Any use or reliance by a third party is at that party's own risk. Where information has been supplied by the Client or obtained from other external sources, it has been assumed that it is accurate. No liability or responsibility is accepted by Boffa Miskell Limited for any errors or omissions to the extent that they arise from inaccurate information provided by the Client or any external source.



150m 1:5,000 @ A3

Data Sources: Aerial from LINZ LDS, Crown Copyright Reserved. District Plan Zones Sourced from QLDC.

Projection: NZGD 2000 New Zealand Transverse Mercator.

MR BERESFORD SUBMISSION #149 ('STICKY FOREST') PROPOSED QLDC DISTRICT PLAN

**Graphic Supplement - Landscape and Visual Evidence of William Field** 

| Date: 3 April 2017 | Revision: 2 |

Plan prepared by Boffa Miskell Limited

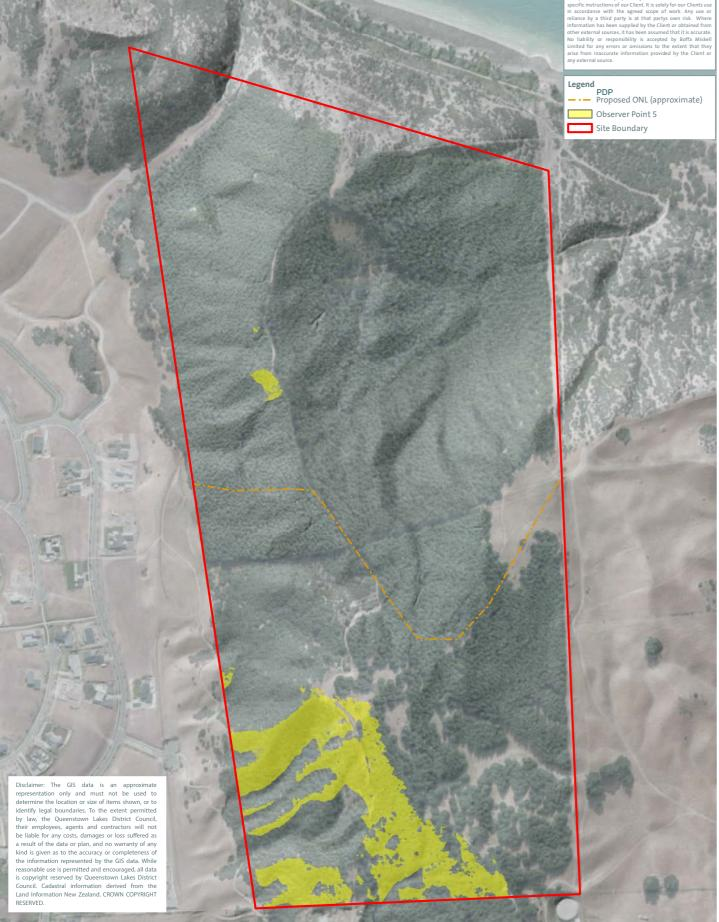


Figure 7: Observer Point 5 (Indicative visibility based on LIDAR survey information)

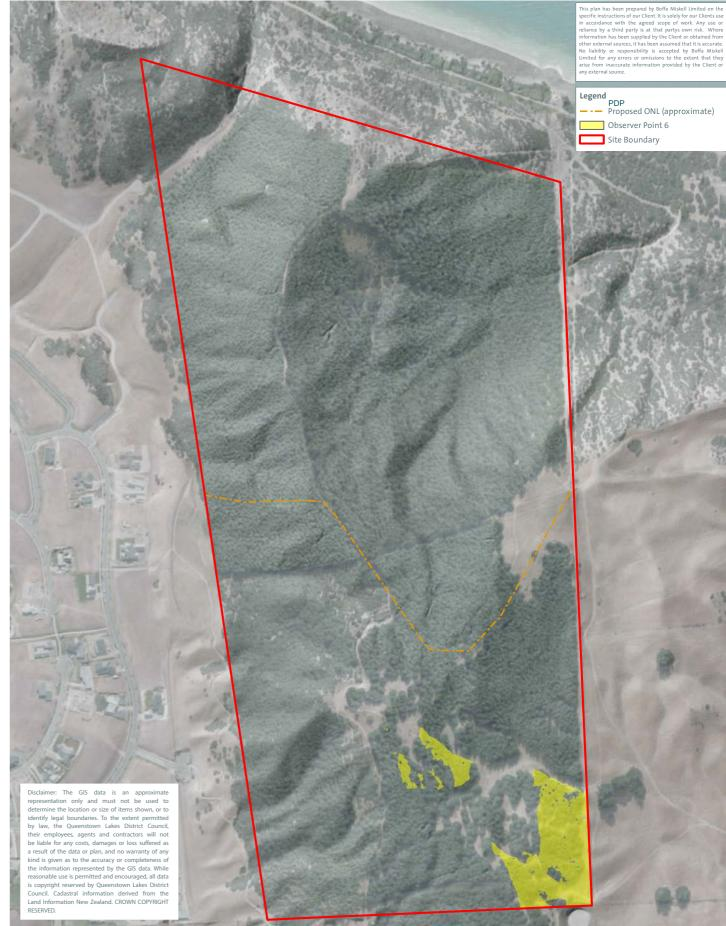


Figure 8: Observer Point 6 (Indicative visibility based on LIDAR survey information)



This plan has been prepared by Boffa Miskell Limited on the specific instructions of our Client. It is solely for our Client's use specific instructions of our client. It is solery for our client, its solery for our client, its in accordance with the agreed scope of work. Any use or reliance by a third party is at that party's own risk. Where information has been supplied by the Client or obtained from other external sources, it has been assumed that it is accurate. No liability or responsibility is accepted by Boffa Miskell Limited for any errors or omissions to the extent that they arise from inaccurate information provided by the Client or any external source.



Data Sources: Aerial from LINZ LDS, Crown Copyright Reserved. District Plan Zones Sourced from QLDC.

Projection: NZGD 2000 New Zealand Transverse Mercator.

MR BERESFORD SUBMISSION #149 ('STICKY FOREST') PROPOSED QLDC DISTRICT PLAN

**Graphic Supplement - Landscape and Visual Evidence of William Field** 

| Date: 3 April 2017 | Revision: 2 |

Plan prepared by Boffa Miskell Limited

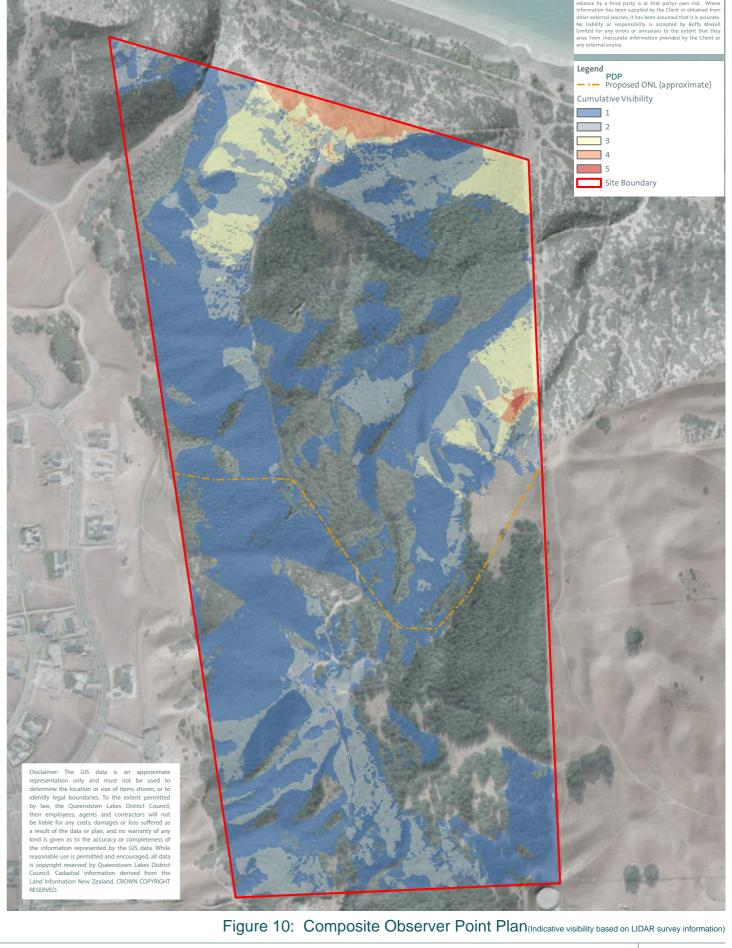


Figure 9: Observer Point 7 (Indicative visibility based on LIDAR survey information)



This plan has been prepared by Boffa Miskell Limited on the specific instructions of our Client. It is solely for our Client's use in accordance with the agreed scope of work. Any use or reliance by a third party is at that party's own risk. Where information has been supplied by the Client or obtained from other external sources, it has been assumed that it is accurate. No liability or responsibility is accepted by Boffa Miskell Limited for any errors or omissions to the extent that they arise from inaccurate information provided by the Client or any external source.



Data Sources: Aerial from LINZ LDS, Crown Copyright Reserved. District Plan Zones Sourced from QLDC.

Projection: NZGD 2000 New Zealand Transverse Mercator.

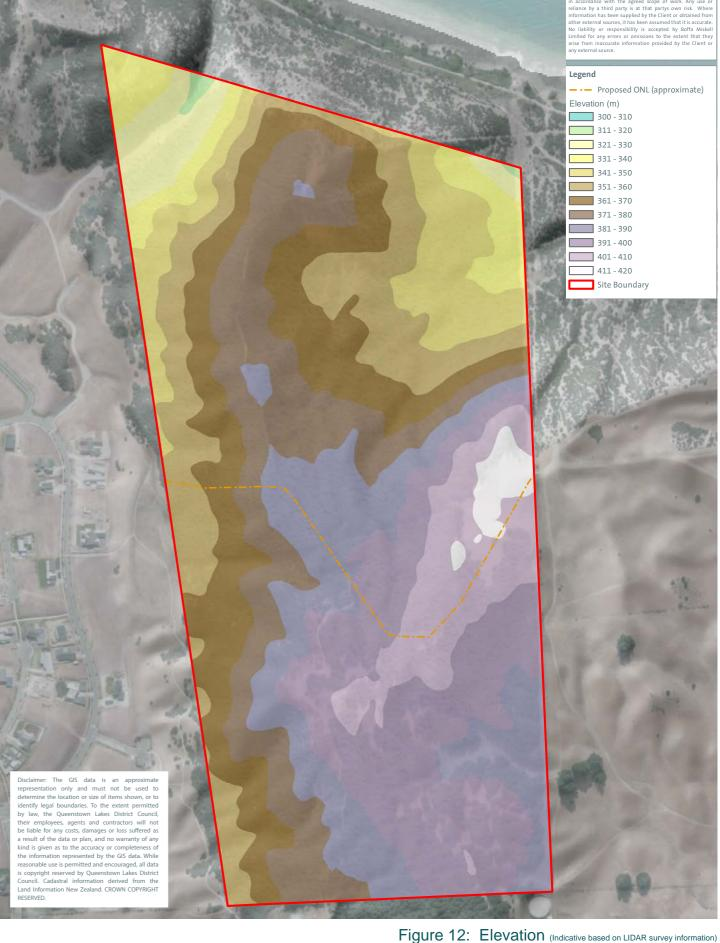
MR BERESFORD SUBMISSION #149 ('STICKY FOREST') PROPOSED QLDC DISTRICT PLAN

**Graphic Supplement - Landscape and Visual Evidence of William Field** 

| Date: 3 April 2017 | Revision: 2 |

Plan prepared by Boffa Miskell Limited

File Ref: C17022\_Landscape\_Sticky\_Forest\_Graphics\_20170404.indd







This plan has been prepared by Boffa Miskell Limited on the specific instructions of our Client. It is solely for our Client's use in accordance with the agreed scope of work. Any use or reliance by a third party is at that party's own risk. Where information has been supplied by the Client or obtained from other external sources, it has been assumed that it is accurate. No liability or responsibility is accepted by Boffa Miskell Limited for any errors or omissions to the extent that they arise from inaccurate information provided by the Client or any external source.



Data Sources: Aerial from LINZ LDS, Crown Copyright Reserved. District Plan Zones Sourced from QLDC.

Projection: NZGD 2000 New Zealand Transverse Mercator.

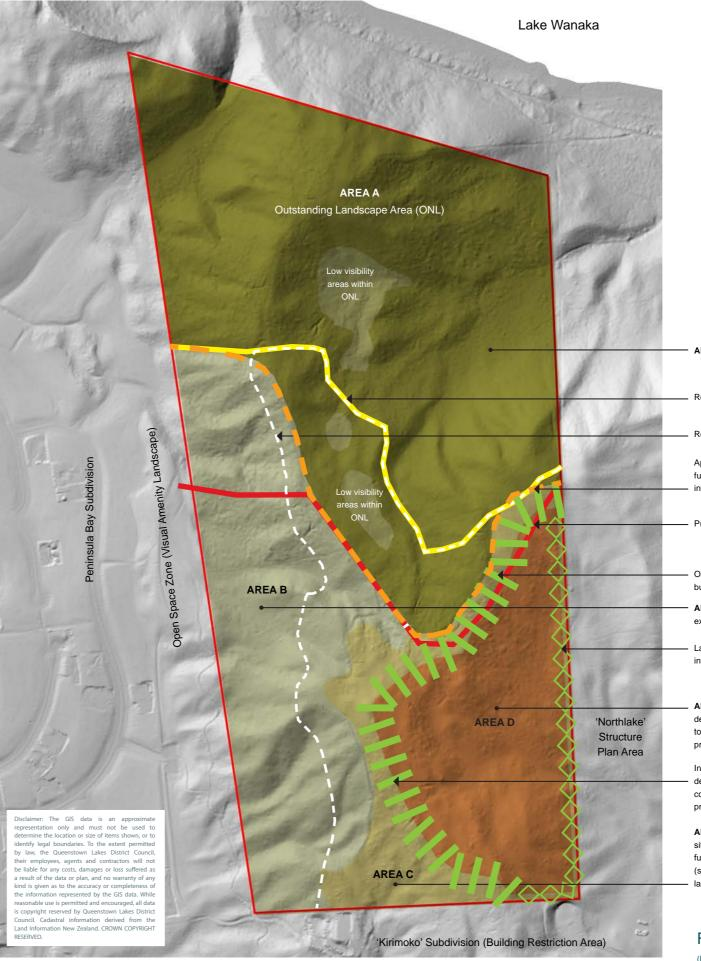


**Graphic Supplement - Landscape and Visual Evidence of William Field** 

| Date: 3 April 2017 | Revision: 2 |

Plan prepared by Boffa Miskell Limited Project Manager: William Field, Boffa Miskell Ltd | Drawn: WF | Checked: JRe

File Ref: C17022\_Landscape Stickv Forest Graphics 20170404.indd



This plan has been prepared by Boffa Miskell Limited on the specific instructions of our Client. It is solely for our Client's use in accordance with the agreed scope of work. Any use or reliance by a third party is at that party's own risk. Where information has been supplied by the Client or obtained from other external sources, it has been assumed that it is accurate. No liability or responsibility is accepted by Boffa Miskell Limited for any errors or omissions to the extent that they arise from inaccurate information provided by the Client or any external source.

- AREA A - Visually sensitive ONL area

Revised submission proposed ONL and Urban Growth boundary (Approx.)

Revised submission proposed Large Lot Residential boundary (Approx.)

Approximate location of recommended ONL boundary line along ridgeline. This is subject to further review at time of Outline Development Plan preparation with more accurate contour information.

Proposed QLDC ONL boundary line.

ONL landscape buffer area with design controls such as building location (setbacks), height, building platform levels, size, colour and materials, and new and retained planting proposals.

**AREA B** - Visually prominent steep slopes should be retained free of built structures with existing vegetation retained.

Landscape edge treatment to the Northlake subdivision area and/or careful urban design integration.

AREA D - Least sensitive landscape area with potential for Low-Density Residential development with building and landscape design controls. Urban design considerations to create a sense of place and neighbourhood character and integration with adjacent proposed residential and landscape areas.

Indicative alignment of ridgeline avoidance area and building design control buffer area for design controls such as building location (setbacks), building platform levels, height, size colour and materials, and landscape planting. Ridge should be avoided and planted to provide a vegetated backdrop along the skyline of the Site.

**AREA C** - Visually sensitive landscape area for further investigation of possible house sites on upper flat areas below the ridgeline. These sites would need to be subject to further landscape assessment and site-specific design controls such as building location (setbacks) and building platform levels, building height, size, colour and materials, and landscape planting and planting retention, and further visual effects testing.

Figure 13: Landscape Sensitivity Plan

(Indicative based on LIDAR survey information)

MR BERESFORD SUBMISSION #149 ('STICKY FOREST') PROPOSED QLDC DISTRICT PLAN

**Graphic Supplement - Landscape and Visual Evidence of William Field** 

| Date: 3 April 2017 | Revision: 2 |

Diamental des Deffe Mishall Limited

Plan prepared by Boffa Miskell Limited

Project Manager: William Field, Boffa Miskell Ltd | Drawn: WF | Checked: JRe

Boffa Miskell
www.boffamiskell.co.nz

This plan has been prepared by Boffa Miskell Limited on the specific instructions of our Client. It is solely for our Client's use in accordance with the agreed scope of work. Any use or reliance by a third party is at that party's own risk. Where information has been supplied by the Client or obtained from other external sources, it has been assumed that it is accurate. No liability or responsibility is accepted by Boffa Miskell Limited for any errors or omissions to the extent that they arise from inaccurate information provided by the Client or any external source.



0 150m 1:5,000 @ A3

Data Sources: Aerial from LINZ LDS, Crown Copyright Reserved. District Plan Zones Sourced from QLDC.

Projection: NZGD 2000 New Zealand Transverse Mercator.