BEFORE THE HEARINGS PANEL FOR THE QUEENSTOWN LAKES PROPOSED DISTRICT PLAN

IN THE MATTER of the Resource

Management Act 1991

AND

IN THE MATTER of Hearing Stream

05 – District Wide (specifically the Noise Chapter)

MEMORANDUM OF COUNSEL FOR QUEENSTOWN LAKES DISTRICT COUNCIL IN RESPONSE TO THE PANEL'S MINUTE OF 28 SEPTEMBER 2016

HEARING STREAM 05 - CHAPTER 36 NOISE

14 October 2016



S J Scott

Telephone: +64-3-968 4018 Facsimile: +64-3-379 5023

Email: sarah.scott@simpsongrierson.com

PO Box 874 SOLICITORS

CHRISTCHURCH 8140

MAY IT PLEASE THE PANEL:

Introduction

- This memorandum is filed on behalf of the Queenstown Lakes District Council (Council) in response to the Minute of the Panel dated 28 September 2016, in relation to Hearing Stream 05 and in particular Chapter 36, Noise (Noise Chapter).
- 2. In its minute, the Panel referred to paragraph 8.3 of Ms Ruth Evans' evidence in reply on the Noise Chapter, which states that the formation of "1-2 ac/hr" in notified Table 6 (Rule 36.7) [reply Table 5 (Rule 36.7)] is a typographical error and should represent "0.5 ac/hr."
- 3. The Panel noted that a similar formation also existed in the notified version of Table 5 (Rule 36.6.3) [reply 36.6.3].
- 4. The Panel requested the Council to confirm that the formation "1-2" in both tables as notified was a typographical error and to provide appropriate documentation to demonstrate how the error arose.

Summary

- 5. The Council confirms that it appears that the formation "1-2" in both tables was a typographical error. An explanation of how the error arose is contained at paragraphs [7] –[10] below.
- 6. There is a submission seeking that the error in notified Table 5 be fixed [reply 36.6.3]. In relation to notified Table 6 [reply Table 5], it is the position of the Council that correcting the error "1-2" by replacing it with the formation "0.5" would be a minor amendment and can be recommended by the Panel without there being any submission. Council refers to and adopts its submissions presented in its reply for Hearing

Stream 05 District Wide,¹ relating to minor non-substantive changes.

Typographical Error

- 7. It is Council officers' understanding that the formation "1-2" is a typographical error that arose as part of Plan Change 35 to the Operative District Plan (PC35). This error was then carried through to the Noise Chapter.
- 8. The Council has consulted Dr Stephen Chiles on this matter. Dr Chiles has advised that the PC35 ventilation requirements were derived from those relating to Auckland Airport. Rules 17.6.14.2.1 (a) and (d) of the Manukau District Plan at Appendix A require a minimum airflow of 0.5 air changes (plus or minus 0.1) per hour. These same ventilation requirements were carried through into the decisions version of the proposed Auckland Unitary Plan, as shown in Rule D24.6.3 (b)(ii) of Appendix B.
- 9. Dr Chiles has advised that the PC35 ventilation requirements were based on the Marshall Day report of 6 July 2009, at Appendix C, which recommended ventilation requirements that were essentially the same as the Auckland Airport requirements.² The only difference was that the formation "0.5 ac/hr" was changed to "1-2 ac/hr." The Marshall Day report provides no explanation or justification for the alternative formation. Accordingly, it appears that the formation "1-2 ac/hr" was in fact a typographical error.
- 10. This typographical error was carried through from PC35 to notified Table 5 and notified Table 6 [reply Table 5] of the PDP.

28488014_1.docx Page 2

-

See Part 5 of the Legal Submission of the Council in reply for Hearing Stream 05 District Wide, 22 September 2016.

See page 37 of the Marshall Day report 1992301A 002 R09, dated 6 July 2009.

Scope to amend the error

Notified Table 5 (Rule 36.6.3) [Reply Rule 36.6.3]

- 11. Submitter Queenstown Airport Corporation Limited (QAC) (#433) requested that notified Table 5 be amended. As part of that submission QAC requested that the formation of "1-2 ac/hr" in the table be changed to "0.5 +/- 0.1 ac/hr."
- 12. In light of QAC's submission, Ms Evans recommended in her 42A report that notified Table 5 be deleted and replaced with an improved rule (redrafted Rule 36.6.3). As part of that recommendation Ms Evans recommended that the formation "1-2 ac/ph" be deleted. This recommendation was carried through into Ms Evan's planning reply.

Notified Table 6 (Rule 36.7) [reply Table 5 (Rule 36.7)]

- 13. In her s 42A report on the Noise Chapter, Ms Evans recommended that notified Table 6 also be replaced with redrafted Rule 36.6.3. As a result, the formation "1-2" was also recommended to be deleted from notified Table 6.
- 14. However, in her reply Ms Evans withdrew her recommendation to replace notified Table 6 with redrafted Rule 36.6.3, as she did not identify any submission on notified Table 6. Accordingly, Ms Evans recommended that notified Table 6 (Rule 36.7) [reply Table 5 (Rule 36.7)] remain in the Noise Chapter in addition to Reply Rule 36.6.3.
- 15. In her reply, Ms Evans raised the fact that retaining notified Table 6 [reply Table 5 (Rule 36.7)] in the Noise Chapter had the result that the typographical error "1-2" was also retained. However, she did not recommend that the error be corrected as she did not identify any submission on the matter.

16. On reflection and in light of the Panel's Minute and the reasoning set out in this memorandum, it is the position of the Council that correcting the typographical error "1-2" in notified Table 6 (Rule 36.7) reply Table 5 (Rule 36.7) by replacing it with "0.5" would be a minor amendment, the correction of an error and can be recommended by the Panel.

DATED this 14th day of October 2016

S J Scott / K L Hockly Counsel for Queenstown Lakes District Council

APPENDIX A

RULES 17.6.14.2.1 (A) AND (D) OF THE MANUKAU DISTRICT PLAN

- if any Existing Building is located wholly or partly within the HANA, that Existing Building shall be deemed to be in the HANA;
- if any Existing Building is located wholly outside the HANA, but wholly or partly within the MANA, that Existing Building shall be deemed to be in the MANA;
- (c) for the avoidance of doubt, nothing in Rules 17.6.14.2 and 17.6.14.3 shall be treated as requiring the Airport Authority to fund acoustic treatment and ventilation measures in Existing Building that are located wholly outside the HANA and the MANA.

Rule 17.6.14.2 Preparation and Implementation of Noise Mitigation Programme

Rule 17.6.14.2.1

Airport operations, in situ engine testing, and the development and use of any runway shall be subject to compliance with Rules 17.6.14.2.1(a) to (m) ("Noise Mitigation Programme"):

Existing Buildings located within HANA being subject to Ldn 65 dBA noise

- (a) Before any part of an affected site falls within the Ldn 65 dBA AANC, the Airport Authority shall, in respect of any Existing Building in the HANA on that site (other than any building used as educational facilities or as a registered pre-school) make an offer to the owner(s) to install, at the Airport Authority's sole cost (and if the offer is accepted, install), acoustic treatment and related ventilation measures to achieve, in the manner provided for in Rule 17.6.14.3, an internal acoustic environment in the existing habitable rooms of the building(s) (with all external doors of the building and all windows of the habitable rooms closed), of Ldn 45 dBA, together with related ventilation requirements. These measures shall include but not be limited to:
 - a mechanical ventilation system or mechanical ventilation systems capable of:
 - providing at least 15 air changes of outdoor air per hour in the principal living room of each building and 5 air changes of outdoor air per hour in the other habitable rooms of each building, in each case with all external doors and windows of the building closed with the exception of such windows in non-habitable rooms that need to be ajar to provide air relief paths;
 - enabling the rate of airflow to be controlled across the range, from the maximum airflow capacity down to 0.5 air changes (plus or minus 0.1) of outdoor air per hour in all habitable rooms;
 - limiting internal air pressure to not more than 30 pascals above the ambient air pressure;
 - being individually switched on and off by the building occupants, in the case of each system; and
 - creating no more than Leq 40 dBA in the principal living room, no more than Leq 30 dBA in the other habitable rooms, and no more than Leq 40 dBA in any hallway, in each building. Noise levels from the mechanical system(s) shall be measured at least 1 metre away from any diffuser.
 - thermal grade (minimum R1.8) ceiling insulation to all habitable rooms where equivalent ceiling insulation is not already in place; and



 a mechanical kitchen extractor fan ducted directly to the outside to serve any cooking hob, if such extractor fan is not already installed and in sound working order.

The above mentioned offer shall be made on the basis that any structural or other changes required under the Building Act 1991 ("Building Act") or otherwise to enable the installation of the acoustic treatment and related ventilation measures shall be at the Airport Authority's cost, except that nothing in this clause shall require the Airport Authority to fund any measures required to bring a building up to the standard required in any building bylaws or any provisions of any statute that applied when the building or relevant part thereof was constructed.

- (b) At the same time, the Airport Authority shall offer to install (and if the offer is accepted, install) enhancements in addition to the above acoustic treatment and related ventilation measures to achieve, in the manner provided for in Rule 17.6.14.3, an internal acoustic environment in the existing habitable rooms of the building(s) (with all external doors and windows of the building(s) closed), of Ldn 40 dBA, together with related ventilation requirements. This offer shall be made on the following basis:
 - (i) the Airport Authority shall contribute 75% of the cost;
 - (ii) the owner agreeing to contribute the balance of the cost; and
 - (iii) the enhancements are to be installed at the same time as the acoustic treatment and related ventilation measures referred to in Rule 17.6.14.2.1(a) above.
- (c) Where an owner or previous owner has earlier accepted the offer set out in clause (d) of this rule, below, the Airport Authority need only offer to install works or enhancements not already installed pursuant to Rule 17.6.14.2.1(d).

Existing Buildings located within HANA or MANA being subject to Ldn 60 dBA noise

- (d) Before any part of an affected site falls within the Ldn 60 dBA AANC, the Airport Authority shall, in respect of any Existing Building in the HANA or MANA on that site (other than any building used as educational facilities or as a registered pre-school) make an offer to the owner(s) to install (and if the offer is accepted, install):
 - a mechanical ventilation system or mechanical ventilation systems capable of:
 - providing at least 15 air changes of outdoor air per hour in the principal living room of each building and 5 air changes of outdoor air per hour in the other habitable rooms of each building, in each case with all external doors and windows of the building closed with the exception of such windows in non-habitable rooms that need to be ajar to provide air relief paths;
 - enabling the rate of airflow to be controlled across the range, from the maximum airflow capacity down to 0.5 air changes (plus or minus 0.1) of outdoor air per hour in all habitable rooms;
 - limiting internal air pressure to not more than 30 pascals above the ambient air pressure;
 - being individually switched on and off by the building occupants, in the case of each system; and



- each ventilation system shall be capable of being individually switched on and off by the building occupants; and
- capable of creating no more than Leq 35 dBA in each learning area and no more than Leq 40 dBA in any hallway or corridor. Noise levels from the mechanical system(s) shall be measured at least 1 metre away from any diffuser.

The abovementioned offer shall be made on the basis that any structural or other changes required under the Building Act or otherwise required to enable the installation of the acoustic treatment and related ventilation measures shall be at Airport Authority's cost, except that nothing in this clause shall require Airport Authority to fund any measures required to bring a building up to the standard required in any building bylaws or any provisions of any statute that applied when the building or relevant part thereof was constructed.

(f) Where an owner or previous owner has earlier accepted the offer set out in Rule 17.6.14.2.1(g), below, the Airport Authority need only offer the works not already installed pursuant to Rule 17.6.14.2.1(g).

Existing Registered Pre-schools Located Within the HANA or the MANA being Subject to Ldn 60 dBA noise

- (g) Before any part of an affected site falls within the Ldn 60 dBA AANC, the Airport Authority shall in respect of any Existing Building) in the HANA and/or MANA on that site used as a registered pre-school, make an offer to the owner(s) to install (and if the offer is accepted, install) at the Airport Authority's sole cost:
 - a mechanical ventilation or mechanical ventilation systems for each learning area:
 - designed to achieve indoor air temperatures not less than 16 degrees celsius in winter at 5% ambient design conditions as published by the National Institute of Water & Atmospheric Research ("NIWA") (NIWA, Design Temperatures for Air Conditioning (degrees celsius), Data Period 1991 2000),
 - capable of providing (when all external doors and windows of the learning area are closed) outdoor air ventilation at the rate of 15 litres of air per second per square metre for the first 50 square metres and 7.5 litres of air per second per square metre of remaining area;
 - capable of enabling the rate of air flow to be controlled across the range, from the maximum air flow capacity down to 8 litres of air per second per person for the maximum number of people able to be accommodated in the learning area at one time;
 - otherwise complying with the New Zealand Standard NZS 4303:1990 Ventilation for Acceptable Indoor Air Quality,
 - each ventilation system shall be capable of being individually switched on and off by the building occupants; and
 - capable of creating no more than Leq 35 dBA in each learning area and no more than Leq 40 dBA in any hallway or corridor. Noise levels from the mechanical system(s) shall be measured at least 1 metre away from any diffuser.

APPENDIX B

RULE D24.6.3 (B)(II) OF AUCKLAND UNITARY PLAN

- (ii) creates no more than 40dB LAeq (1min) in the principal living room, no more than 30dB LAeq (1min) in the other habitable rooms, no more than 40dBA LAeq (1min) in any hallway, in each building, and noise levels from the mechanical system(s) must be measured at least 1m away from any diffuser; and
- (iii) on completion of construction, the owner must provide the Council with certificates prepared by suitably qualified and experienced persons certifying the acoustic treatment, sound attenuation measures and ventilation measures have been done to achieve compliance with this clause.
- (5) Educational facilities, care centres and additions to existing educational facilities and care centres between the 60dB L_{dn} and the 65dB L_{dn} noise boundaries and between the 55dB L_{dn} and 60dB L_{dn} noise boundaries must be constructed and maintained to achieve an interior noise environment in classrooms and all other places of learning not exceeding 35dB L_{Aeq (15min)} 8.30am to 3.30pm Monday to Friday (inclusive).

D24.6.3. Auckland International Airport

- (1) In buildings containing activities sensitive to aircraft noise (except care centres, educational facilities, and tertiary education facilities); acoustic insulation and related ventilation and/or air conditioning system/s must be installed to achieve an internal environment in all habitable rooms (with all external doors of the building and all windows of the habitable rooms closed) of 40dB L_{dn}. The mechanical ventilation system and/or air conditioning system(s) must include:
 - (a) a mechanical kitchen extractor fan ducted directly to the outside to serve any cooking hob, if not already installed and in sound working order; and
 - (b) a mechanical ventilation system or mechanical ventilation systems capable of:
 - (i) providing at least 15 air changes of outdoor air per hour in the principal living room of each building and five air changes of outdoor air per hour in the other habitable rooms of each building, with all external doors and windows closed except windows in non-habitable rooms that need to be ajar to provide air relief paths;
 - (ii) enabling the rate of airflow to be controlled across the range, from the maximum airflow capacity down to 0.5 air changes (plus or minus 0.1) of outdoor air per hour in all habitable rooms;
 - (iii) limiting internal air pressure to not more than 30 Pascals above the ambient air pressure:
 - (iv) being individually switched on and off by the building occupants, in the case of each system; and

- (v) operating at a noise level of no more than 40dB LAeq (1min) in the principal living room, no more than 30dB LAeq (1 min) in the other habitable rooms, no more than 40dB LAeq (1min) in any hallway, in each building, and noise levels from the mechanical system(s) must be measured at least 1m away from any diffuser; or
- (c) air conditioning plus mechanical outdoor air ventilation capable of:
 - (i) providing internal temperatures in habitable rooms not greater than 25 degrees Celsius with all external doors and windows of the habitable rooms closed;
 - (ii) providing 0.5 air changes (plus or minus 0.1) of outdoor air per hour in all habitable rooms;
 - (iii) providing for each air conditioning and mechanical ventilation system to be individually switched on and off by the building occupants; and
 - (iv) operating at a noise level of no more than 40dB LAeq (1min) in the principal living room, no more than 30dB LAeq (1min) in the other habitable rooms, no more than 40dB LAeq (1min) in any hallway, in each building, and noise levels from the mechanical system(s) must be measured at least 1m away from any diffuser.
- (2) For care centres, acoustic insulation and related ventilation and/or air conditioning systems must be installed to achieve an internal acoustic environment in each learning area and sleeping area (with all external doors and windows of the learning areas and sleeping areas closed) of 40dB L_{dn}. To achieve this, the care centre must provide either:
 - (a) a mechanical ventilation system or mechanical ventilation systems for each learning area and sleeping area:
 - (i) designed to achieve indoor air temperatures not less than 16 degrees Celsius in winter;
 - (ii) capable of providing outdoor air ventilation at the rate of 15l air/second/m² for the first 50m² and 7.5l air/second/m² of remaining area, when all external doors and windows of the learning area and sleeping area are closed;
 - (iii) capable of enabling the rate of air flow to be controlled across the range, from the maximum air flow capacity down to 8l/second/person for the maximum number of people able to be accommodated in the learning area and sleeping area at one time;
 - (iv) otherwise complying with the New Zealand Standard on Ventilation for Acceptable Indoor Air Quality (NZS 4303:1990);
 - (v) designed and installed so that each ventilation system can be capable of being individually switched on/off by the building occupants; and

- (vi) capable of creating no more than 35dB L_{Aeq (1min)} in each learning area and sleeping area, no more than 40dB L_{Aeq (1min)} in any hallway or corridor, and noise levels from the mechanical system(s) must be measured at least 1m away from any diffuser; or
- (b) air conditioning plus mechanical outdoor air ventilation capable of:
 - (i) providing 8l outdoor air/second/person;
 - (ii) providing internal air temperatures in each learning area and sleeping area not greater than 27 degrees Celsius,
 - (iii) providing that the mechanical system creates no more than 35dB L_{Aeq} (1min) in each learning area and sleeping area, no more than 40 dB L_{Aeq} (1min) in any hallway or corridor, and noise levels from the mechanical system(s) must be measured at least 1m away from any diffuser; and
 - (iv) otherwise complying with the New Zealand Standard on Ventilation for Acceptable Indoor Air Quality (NZS 4303:1990).
- (3) For educational facilities and tertiary education facilities, acoustic insulation and related ventilation and/or air conditioning systems must be installed to achieve an internal acoustic environment in each classroom (which includes any room used for teaching or research at a tertiary education facility), library and hall (which includes indoor recreational facilities at a tertiary education facility), with all external doors and windows of the classrooms, libraries and halls closed, of 40dB L_{dn}. To achieve this, those facilities must provide:
 - (a) in the case of classrooms and libraries, air conditioning and/or mechanical ventilation systems for each classroom or library that are:
 - (i) designed to achieve indoor air temperatures not less than 16 degrees Celsius in winter and not greater than 27 degrees Celsius in summer;
 - (ii) capable of providing outdoor air ventilation at the rate of 8 litres of air per second per person for the maximum number of people able to be accommodated in any such room at one time ("the required airflow");
 - (iii) capable of enabling (in the case of classrooms or libraries in which only mechanical ventilation systems are used to satisfy the above temperature and outdoor air requirements), the outdoor airflow to be controlled across the range, from the maximum airflow capacity down to the required airflow when all external doors and windows of the classroom or library are closed;
 - (iv) otherwise complying with the New Zealand Standard on Ventilation for Acceptable Indoor Air (NZS 4303:1990); and
 - (v) operating at a noise level of no more than 35dB LAeq (1min) in each classroom, no more than 40dB LAeq (1min) in each library, no more than

D24 Aircraft Noise Overlay

- 40dB L_{Aeq (1min)} in any hallway or corridor, and noise levels from the mechanical system(s) must be measured at least 1m away from any diffuser.
- (b) in the case of halls, either a mechanical ventilation system or mechanical ventilation systems for each hall capable of:
 - (i) providing at least 12 litres of outdoor air per second per square metre with all external doors and windows of the hall closed;
 - (ii) enabling the outdoor airflow to be controlled across the range, from the maximum airflow down to the rate of 8 litres of outdoor air per second per person for the maximum number of occupants able to be accommodated in the hall at one time;
 - (iii) otherwise complying with the New Zealand Standard on Ventilation for Acceptable Indoor Air Quality (NZS 4303:1990); and
 - (iv) operating at a noise level of no more than 35dB LAeq (1min) in each hall, and no more than 40dB LAeq (1min) in any hallway or corridor. Noise levels from the mechanical system(s) must be measured at least 1m away from any diffuser, or
- (c) air conditioning plus mechanical outdoor air ventilation capable of:
 - (i) providing 8 litres per second per person of outdoor air,
 - (ii) proving internal air temperatures in each hall not greater than 27 degrees Celsius,
 - (iii) providing that the mechanical system creates no more than 35dB LAeq (1min) in each hall, no more than 40dB LAeq (1min) in any hallway or corridor and noise levels from the mechanical system(s) must be measured at least 1m away from any diffuser;
 - (iv) otherwise complying with the New Zealand Standard on Ventilation for Acceptable Indoor Air Quality (NZS 4303:1990).
- (4) The required acoustic treatment measures to achieve the acoustic noise environment specified in rule D24.6.3(1), (2) and (3) must be determined by using the Future Airport Noise Contours contained in Appendix 19 Auckland Airport Future Aircraft Noise Contours (FANC) Aircraft Noise Overlay.
- (5) Upon the completion of the installation of the acoustic treatment measures the owner must provide the Council with certificates prepared by a suitably qualified and experienced:
 - (a) acoustical consultant certifying that the acoustic treatment measures specified for the activity in this control are sufficient to achieve compliance with this control and have been undertaken in accordance with sound practice; and

(b) ventilation engineer certifying that the ventilation measures specified for the activity in this control are sufficient to achieve compliance with this control and have been undertaken in accordance with sound practice.

D24.7. Assessment – controlled activities

There are no controlled activities in this overlay.

D24.8. Assessment – restricted discretionary activities

D24.8.1. Matters of discretion

The Council will restrict its discretion to the following matters when assessing a restricted discretionary resource consent application.

D24.8.2. North Shore Airport, Kaipara Flats Airfield and Whenuapai Airbase and Ardmore Airport

- (1) For the following activities:
 - D24.4.1(A1) New activities sensitive to aircraft noise (between the 55dB L_{dn} and the 65dB L_{dn} noise boundary at North Shore Airport, Kaipara Flats Airfield and Whenuapai Airbase);
 - D24.4.1(A3) Alterations or additions to existing buildings accommodating activities sensitive to aircraft noise (between the 55dB L_{dn} and the 65dB L_{dn} noise boundary at North Shore Airport, Kaipara Flats Airfield and Whenuapai Airbase);
 - D24.4.2(A20) New activities sensitive to aircraft noise (between the 55dB L_{dn} and 60dB L_{dn} noise boundaries at Ardmore Airport); and
 - D24.4.2(A17) Alterations or additions to existing buildings
 accommodating activities sensitive to aircraft noise (that involve
 alterations or additions to habitable rooms and sleeping areas or
 rooms for convalescing and learning) (between the 60dB L_{dn} and the
 65dB L_{dn} noise boundaries at Ardmore Airport):
 - (a) the internal noise environment of the proposed and any existing structure;
 - (b) the internal ventilation standards for the proposed or any existing structure;
 - (c) measures for or relating to the attenuation of aircraft noise arising in connection with the airport/airfield/airbase;
 - (d) the imposition of an obligation to ensure any required acoustic treatment measures are not removed without the Council's consent, including requiring the obligation to be registered on the certificate of title; and
 - (e) the nature, size and scale of the proposed development.

APPENDIX C

MARSHALL DAY REPORT 1992301A 002 R09



84 Symonds Street PO Box 5811 Wellesley Street Auckland 1141 New Zealand T: +64 9 379 7822 F: +64 9 309 3540 www.marshallday.com

PO Box 64

Queenstown 9348

Attention: Steve Sanderson

DATE: 6 July 2009

PROJECT: Queenstown Airport -

Updated Airport Noise Contours and Assessment of Noise Effects

REPORT NO.: 1992301A 002 R09

PREPARED BY: Steve Peakall

REVIEWED BY: Christopher Day



TABLE OF CONTENTS

1.0	INTRODUCTION	4
2.0	NOISE MONITORING	5
2.1 2.2 2.3	Methodology District Plan Compliance Compliance Contours	6
3.0	INM VERIFICATION AND ADJUSTMENTS	7
3.1 3.2	Evaluation of Typical DayIndividual Event Analysis	
4.0	UPDATED MODELLING	9
	Introduction to the INM	10 11 11 12 13 13
5.0	PROPOSED NOISE CONTROL BOUNDARIES	13
5.1 5.2 5.3 5.4	Outer Control BoundarySound Insulation BoundaryAirnoise BoundaryNight Noise Boundary	14 14
6.0	ASSESSMENT OF NOISE EFFECTS	15
6.1 6.2 6.3 6.4	Change in Noise Level	17 19
7.0	LAND USE PLANNING RECOMMENDATIONS	22
7.1 7.2	Current Land Use RulesProposed Land Use Rules	
8.0	AIRPORT NOISE CONTROL RECOMMENDATIONS	25
8.1 8.2	Airport Noise Management Engine Testing	



9.0 CONCLU	SION	26
APPENDIX A:	EXISTING DISTRICT PLAN AIRPORT NOISE RULES	28
APPENDIX B:	SUMMARY OF NZS 6805:1992	30
APPENDIX C:	SUMMARY OF AIRCRAFT MOVEMENTS	32
APPENDIX D:	INM INPUT - PERCENTAGE RUNWAY USAGE	33
APPENDIX E:	COMMUNITY RESPONSE – NUMBER OF PEOPLE HIGHLY ANNOYED	34
	PROPOSED 'ACCEPTABLE CONSTRUCTIONS' TABLES AND AIRPORT NO	
AF1.2 Pro	posed Sound Insulation Construction Tables posed Airport Noise Controls posed District Plan Definitions	38
APPENDIX G:	FIGURES	40
APPENDIX H:	GLOSSARY OF TERMINOLOGY	41



1.0 INTRODUCTION

Marshall Day Acoustic (MDA) has been engaged by Queenstown Airport Corporation Ltd (QAC) to prepare revised airport noise contours for Queenstown Airport. The purpose of the preparation of revised airport noise contours is to include more up to date operational data and thus to provide revised noise control boundaries that could be used in a Plan Change or Variation application.

The Queenstown Lakes District Council (QLDC) Partially Operative District Plan (District Plan) contains Airport noise contours and noise rules based on the approach recommended in New Zealand Standard NZS 6805:1992 "Airport Noise Management and Land Use Planning". The objective of this Standard is to develop a set of noise boundaries around the Airport which are designed to protect both the surrounding residents by setting a maximum noise limit for the Airport and to protect the Airport from reverse sensitivity effects by restricting development of new noise-sensitive activities. The existing airport noise rules are contained in Appendix A and the District Plan land-use planning and noise control provisions are discussed in Sections 7 and 8. An explanation of NZS 6805 is contained in Appendix B and a glossary of technical terms is provided in Appendix H.

The noise contours in the partially Operative District Plan were developed through a detailed study carried out in the 1990's which included advice from aviation experts on future growth, aircraft utilisation and flight tracks. These various inputs were collated by Marshall Day Acoustics and used as input into the INM computer program to produce airport noise contours. The INM (Integrated Noise Model) is an internationally recognised computer program developed by the Federal Aviation Authority (FAA) of America for calculating equal loudness noise contours around airports.

Following significant scrutiny at various Hearings, the noise contours were adopted in the District Plan along with a noise rule for the airport (Appendix A) and a set of land use planning rules (refer Section 7.1) for the surrounding land.

NZS 6805 recommends that the noise contours are based on future aircraft operations. The previous study utilised anticipated annual growth rates to determine expected levels of future operations at the airport. Such projections inherently contain a level of uncertainty and in reality will not be exactly correct. Ten years 'down the track' provides an appropriate time to review the noise boundaries versus reality and to look at updating these projections as required.

Marshall Day Acoustics and Airbiz were engaged in 2007 by Queenstown Airport Corporation (QAC) to update the projected airport operations at Queenstown and recalculate the noise contours based on the updated information and upgraded versions of the INM program. Marshall Day Acoustics was also engaged to monitor current noise levels at the Airport and this was carried out for three months during 2007.

This report provides a record of the noise monitoring survey, a summary of the updated aircraft projections, details of the INM procedures to calculate updated noise contours



and provides a set of noise boundaries and rules which are proposed for inclusion in the Plan Change application.

The QAC also requested an assessment of the noise effects from the proposed increased number of future movements and the possible inclusion of 'night arrivals' of a small number of jets between 10pm and midnight.

2.0 NOISE MONITORING

Noise monitoring of aircraft activity was undertaken at several locations around Queenstown Airport between 7 May, 2007 and 13 August, 2007. The noise monitoring had two main objectives:

- To undertake an assessment of compliance with the airport noise provisions within the QLDC District Plan (Appendix A);
- To undertake an assessment of the accuracy of the INM model compared to noise level measurements of specific aircraft operations at Queenstown.

2.1 Methodology

A sophisticated Bruel & Kjaer noise monitoring terminal (NMT) was positioned at three relevant locations in close proximity to Queenstown Airport with consideration to the objectives outlined above. The three positions were close to the current District Plan Airnoise Boundary (ANB); as shown in Figure 1, Appendix G. The location of the NMTs are described in Table 2–1 below.

Table 2-1: Noise Monitoring Station Locations

Location	ID	Period	NZMG Co-ordinates		
Location			Easting	Northing	
Sideline South – 'Met Station'	NMT 1	07/05/07 -11/06/07	2174635	5567714	
Sideline North – 'Paddock'	NMT 2	12/06/07 - 09/07/07	2174710	5568102	
Centreline West - 82 McBride St	NMT 3	09/07/07 - 13/08/07	2173802	5567643	

The noise monitor was located for approximately one month at each location, with the microphone on a mast at a height of 6.5m above ground level. Calibration of the monitoring station was carried out both at the start and end of each monitoring period.

The noise monitor is capable of continuously measuring the noise level received over one second logging periods, as well as having internal event recognition software that automatically activates during aircraft events. This event recognition software enables discrete noise level measurements of each aircraft event that occurs. In addition the instrumentation makes a short digital audio recording during each aircraft event



which allows later subjective and objective analysis. The monitoring terminal was able to be controlled and observed from Auckland via GSM modem.

Measured noise levels from the monitoring station were verified by operator-attended noise level measurements undertaken at the same location as the noise monitor. The variation in noise level between the automatic noise monitor and the operator-attended measurements was less than one decibel, and hence it is concluded that the automatic noise level measurements are accurate.

The overall daily L_{dn} from aircraft events was calculated from the individual events for comparison with the District Plan noise criteria. The software is optimised so that only measured aircraft events are included in the noise calculations and extraneous events, such as nearby traffic, fire alarms or industrial activity are excluded.

Extensive visual aircraft activity records were collected on-site during the period of the noise monitoring. The observation detailed aircraft type, aircraft operation (arrival or departure), runway usage and time of day. Further, these records ensured that measured noise levels could be accurately correlated with aircraft activity and ensure the measured $L_{\rm de}$ was specifically from the airport.

2.2 District Plan Compliance

The measured L_{dn} noise levels at each monitoring location have been averaged over the monitoring period and are presented in Table 2–2 below for comparison with the District Plan limit of 65 dBA.

Table 2-2: Monitoring Results (one month average)

Monitor Location	Measured Noise Level (L _{dn} dBA)	Peak Load Factor	Load Adjusted Noise Level (L _{dn} dBA)
Sideline South - Met Station - NMT1	60.0	10%	60.4
Sideline North - Paddock - NMT2	62.1	20%	62.9
Centreline - 82 McBride Street - NMT3	61.5	20%	61.9
Centreline at ANB (McBride+0.8dB)	62.3	20%	62.7

Table 2-2 also shows the measured level adjusted for a 'peak load' factor. This adjustment is as a result of aircraft activity during the month that was monitored, being potentially lower than other months, resulting in a correspondingly lower measured noise level. To give an indication of what the noise level might be in the busier months the 'peak load adjustment' was calculated as detailed below.

The Airways/QAC records of aircraft arrivals were analysed to determine the busiest 90 day period. The number of scheduled movements in this period was compared with the number of scheduled movements during the month monitored, to obtain the peak



load factor. The scheduled movements (excluding General Aviation and flight-seeing) were used as they provide the dominant contribution to the noise contours.

As can be seen from Table 2-2, measured noise levels at all locations comply with the District Plan noise limit of 65 dBA, as do the Peak Load Adjusted noise levels.

The monitoring position at 82 McBride Street is not exactly on the Airnoise Boundary in the District Plan – it is approximately 50m outside. The INM was used to calculate the increase in noise level by moving 50m closer to the ANB as +0.8 dB. Thus the measured noise level corrected to centerline at the ANB would be 62.7 dBA, which is still compliant with the limit of Ldn 65 dBA.

2.3 Compliance Contours

The Queenstown Airport Noise Management Plan (NMP) lays out procedures for carrying out compliance monitoring using the recorded number and type of aircraft operation and the INM program used to calculate 'compliance contours'. This was carried out in 2006, 2007 and 2008. The 2008 contours are shown in Figure 2 Appendix G.

In summary, the predicted 2008 activity $L_{\tiny dn}$ 65 dBA contour does not exceed the ANB at any location, but the predicted 2008 activity $L_{\tiny dn}$ 55 dBA contour does exceed the Outer Control Boundary (OCB) in some locations.

The areas of exceedance of the OCB are not considered significant. The reason for this is that they are small and the extent of exceedance is only one decibel. In addition, it is noted that the INM does not take account of the noise attenuation effects of nearby buildings (screening). This would be noticeable in the Frankton area near the existing helicopter operations.

It is noted that due to the current airport noise emissions being shown to be close to the District Plan noise contours, an update to the District Plan contours is timely.

3.0 INM VERIFICATION AND ADJUSTMENTS

Marshall Day Acoustics has been involved in noise monitoring at a number of New Zealand airports over several years. By far the largest sample of data is from Auckland Airport, where four noise monitoring terminals (NMT) operate continuously. This monitoring has enabled a comparison of the INM predicted noise level with measured noise levels from actual aircraft events. As with any computer modelling program it is not expected to be absolutely precise and thus it is important to verify the level of accuracy of the software. A general trend has appeared from the extensive monitoring carried out to date. The INM is generally reasonably accurate on runway centreline (within 1 dB) however, on sideline it has been found to be under predicting by up to three decibels for different aircraft types.

The INM was primarily developed for the prediction of noise levels at large airports. Queenstown Airport is unusual in that it is a relatively small airport in terms of jet operations and in addition, it has a residential area very close to the western end of



the runway. For this reason it is particularly important to assess the validity of the INM predictions for Queenstown Airport.

3.1 Evaluation of Typical Day

To provide an initial check on the overall INM accuracy, a typical day of noise monitoring was summed to provide a measured 24-hour Day/Night Sound Level ($L_{\tiny dn}$). Details of the individual aircraft operations (type, runway, direction etc) were visually recorded by on-site personnel. These details enabled the operations for that day to be entered into the INM model and the noise level predicted for comparison with the measured noise level.

This analysis showed that on sideline (NMT 2 – paddock), the INM predicted L_{dn} was found to be approximately 2 dB lower than the measured levels. At the position in McBride Street (west end main runway centreline), the INM prediction matched the measured level reasonably well for the overall Day/Night Sound Level (L_{dn}).

3.2 Individual Event Analysis

The difference in predicted noise level to the measured noise level could be due to specific aircraft being inaccurate by a large amount or a number of aircraft being inaccurate by a small amount. To determine this effect and enable modifications to be made to the INM, it was necessary to analyse individual noise events in detail by correlating measured noise events with visually observed aircraft identification. This necessarily involves a large amount of data analysis and so the study focussed on the key aircraft that contribute most significantly to the noise contours. Using the INM, it was found that the larger jets (B737–800 and the Airbus A320) and the ATR–72 are the main contributors to the $L_{\rm dn}$ noise contours.

The four operations of each of these aircraft were analysed in detail, i.e. departure on runway 05, departure on runway 23, arrival on runway 05 and arrival on runway 23. The measured noise level was averaged for each of these specific operations and then compared with the INM predicted sound level for each individual event.

As a result, discrepancies were found with different aircraft operations. In summary, the results showed that for Queenstown the INM is generally under predicting the noise levels from jets on side-line. For the ATR-72, the INM is over predicting on approach and under predicting on departure.

Marshall Day Acoustics proceeded to make a number of sophisticated modifications to the INM to improve the correlation between the computer model and the measured levels. The proposed modifications did not make the INM exact, however, in our opinion they provide an improvement in the INM accuracy that would be important if the fleet mix changes significantly in the future.

New noise contours were produced using these 'modifications' and were published as 'Draft' and also sent to the USA for peer review by Professor J-P Clarke. Professor Clarke was of the opinion that the INM should not be modified in the case of Queenstown. Details of the INM corrections and the J-P Clarke review are contained in a separate report.



While Marshall Day disagrees with the J-P Clarke approach in principle, it was decided to check how much difference to the predicted noise contours the INM modifications have.

This study showed that the 'over' and 'under' predictions tend to balance each other out and the overall difference in the combined L_{dn} contours is not all that large. In order to avoid a contracted technical argument, it was decided to accept the contours without INM adjustments as the basis for the proposed District Plan boundaries.

4.0 UPDATED MODELLING

The following section outlines the methodology and results of the re-modelling study to update the noise contours for the year 2037. The noise contours have been predicted using the following modelling data and assumptions.

4.1 Introduction to the INM

Several computer based models have been developed to predict aircraft noise in the vicinity of an airport. The most widely used of the models (and the model recommended in NZS 6805) is the Integrated Noise Model (INM) developed by the US Federal Aviation Authority. The INM calculation procedures use an energy averaging technique to calculate the noise exposure in terms of L₄.

The INM calculates the noise level at a large number of grid points by summing the 'noise energy' from each aircraft movement during a 'typical' day's operation. The 'noise energy' is calculated using the hourly L_{eq} value, night-weighted by +10 dBA and then averaged over 24 hours to give the daily L_{dn} value at each grid point. The grid points with equal noise level are then joined graphically to give a plot of L_{dn} noise contours. The INM predicts the noise level from aircraft operations in take-off and landing and excludes engine testing and taxi-ing.

The original airport noise contours used to develop the District Plan airport noise boundaries were generated in 1995 using INM version 5.1. Since this time there have been a number of upgrades to the INM program which produce slightly different results. The current version used for this updated set of contours is INM v7a.

This software includes revised lateral attenuation algorithms to more accurately predict lateral attenuation of sound for propeller-driven aircraft and helicopters. In previous versions of the noise model these algorithms were developed using data relating to jet aircraft and therefore were not as accurate for propeller driven aircraft or helicopters.

Version 7a of the INM also enables a calculation that allows for variation in surrounding topography. This is regarded as important for Queenstown and has been used in the updated contours.



4.2 Projected Aircraft Activity

Future aircraft activity has been projected for the year 2037 by AirBiz Limited and is shown in Appendix C. The adoption of the 2037 planning horizon takes into account such issues as;

- The forecast intentions of airport based operators
- Visitor arrivals for the Queenstown area
- · Local business activities and growth
- Airline planning and marketing initiatives
- Airport planning and development proposals
- Airline and other operator's choice of aircraft type, size, frequency and schedules

Therefore the subsequent noise contours represent a reasonable worst case scenario, in terms of noise and provides robust protection of the Airport's ability to operate.

Movement data has been provided for each different aircraft type for different periods of the day. This movement data has been modified to include revised jet movements in the fleet mix following the J-P Clarke peer review to more accurately account for the type of aircraft likely to be operating in the future.

This movement data has also been assigned to differing flight tracks as a percentage of the overall movements. NZS 6805 states that projections should be based on an average day calculated from all operations during the busiest three months of the year. Therefore, operations that are atypical, such as airshow flights, have not been included in the projections

For each aircraft movement, including departures, arrivals and training circuits, the following information was provided for input in the model:

- Aircraft type
- Time of day (day 0700-2200 or night 2200-0700)
- · Runway usage
- Departure, arrival or training circuit tracks
- Stage length at take-off

The table in Appendix C presents a summary of the projected aircraft movement data provided by AirBiz for the year 2037.



4.3 Flight tracks

The flight tracks and the percentage of aircraft using each track for Queenstown have been updated to provide a more accurate representation of actual movements. Queenstown Airport Corporation, in conjunction with AirBiz have provided flight track details. Updated helicopter flight tracks have also been included in the model. Runway usage for different aircraft types are shown in Appendix D, and the tracks are show on Figures 3 to 7, Appendix G.

As can be seen, all tracks for all runways have been included to more accurately predict aircraft noise emissions for Queenstown. The tracks utilised include the various international and scheduled tracks and the general aviation circuits, in addition to all standard arrival and departure tracks.

4.4 Terrain

Since the existing noise contours were implemented in the District Plan, the INM noise model has been updated several times. The latest version of the INM has the ability to include terrain effects in the noise contour calculation procedure. In summary, the effects of terrain are the screening it provides and the change in distance between aircraft noise sources and receivers on the ground.

Terrain data for Queenstown has been derived from NASA topographical data.

However, analysis of the calculated attenuation due to screening for Queenstown shows some anomalies. Therefore, the specific screening effects of terrain have not been included in the noise model and subsequent results. It is believed that these anomalies have occurred in this case due to the close proximity of the noise contours to the airport and the sensitivity of the screening algorithms in the INM when aircraft are on the ground and at lower altitudes. The reasons for the anomalies are being investigated, in consultation with the US FAA.

Notwithstanding this, the other terrain effect (i.e. the effect of the change in distance between noise sources (aircraft) and receivers on the ground) has been taken into account.

Good agreement between actual measured noise levels and predicted noise levels (with distance corrections, but without screening effects) has been demonstrated and therefore the adopted approach is considered to be accurate.

4.5 Peak Load

A seasonal loading, or 'Peak Load' has been applied to the future movement projections to account for the potential busiest three month period within a year, as recommended by NZS 6805. This peak load has been derived from data provided by AirBiz of recorded monthly movements at Queenstown since October 2004.

The applied Peak Load Factor varies, dependent on the aircraft type, and is presented in Table 4-1.



Table 4-1: Peak Load Factors

Aircraft Type	Applied Peak Load Factor
Scheduled	10%
Corporate	60%
Flight-seeing	60%
General Aviation	30%
Helicopters	20%

4.6 Night Time Operations

The current airport planning provisions in the District Plan make no allowance for scheduled night-time aircraft operations between 10.00 pm and 6.00 am. It is understood that the airport company now anticipates a potential future demand for a small number (11 per week) of jet arrivals between 10.00 pm and midnight. These flights have been included in the 2037 L_m noise contours.

4.7 Helicopters

Due to the distinctive character of helicopter noise, and the nature of helicopter operations, New Zealand Standard NZS 6807:1994 "Noise Management and Land Use Planning for Helicopter Landing Areas" has been developed specifically to deal with noise from helicopter landing areas.

NZS 6807 is similar to NZS 6805 in that it recommends controlling noise and the use of land around helicopter landing areas by establishing a 'helinoise boundary', defining an area of land within which, no new incompatible land uses are recommended unless adverse effects are mitigated.

The helinoise boundary is generally defined at L_{dn} 50 which is 5dB more stringent than the L_{dn} 55 contour used for the fixed wing Outer Control Boundary, recommended in NZS 6805. The land use planning measures recommended inside the helinoise boundary are the same as those recommended in NZS 6805 for areas within the outer control boundary, ie. new noise sensitive activities are prohibited unless a District Plan permits such uses subject to appropriate sound insulation.

NZS 6807 recommends that where an area is subject to planning measures in accordance with NZS 6805 as well as in accordance with NZS 6807, the position of the OCB should take into account the position of the helinoise boundary. Due to the complexities of applying two separate standards to mixed use airports, MDA typically recommends assessing fixed wing and rotary aircraft together in accordance with NZS 6805.



4.8 General Aviation and Helicopter Location

It is recognised that there is the potential for the current general aviation and helicopter operations that occur at the airport to be relocated to the north or to the south of the main runway. Therefore, the predicted noise contours include provision for these operations to occur either in the current location or in the two potential locations. For the northern area, the boundaries allow for the operation to be located anywhere between the eastern end of the main runway and the cross-wind runway intersection.

4.9 Predicted 2037 Noise Contours

4.9.1 Chronology of Predicted Noise Contours

Several sets of predicted contours have been produced (and consulted on) since the updated noise contour process was initiated by QAC.

In summary, these are:

May 2008 – Initial Noise Contours, inclusive of INM modifications (refer section 3.2)

November 2008 – Revised Noise Contours (removal of INM modifications and incorporating minor revisions to fleet mix) – following J-P Clarke peer review

The final updated noise contours included as part of this report now reflect the full set of finalised flight tracks, which take into account aircraft using new 'Required Navigational Performance' (RNP) technology, in addition to all scheduled, general aviation and helicopter tracks.

4.9.2 Final Version of Predicted Noise Contours

The updated noise contours calculated using the procedures outlined in Section 4.1 – 4.6 are presented in Figure 8, Appendix G. As can be seen, in general the predicted 2037 noise contours are wider and longer than the current District Plan contours, with the exception of a small area to the south of the crosswind runway on centreline.

5.0 PROPOSED NOISE CONTROL BOUNDARIES

Based on the predicted noise contours, the recommended noise control boundaries are presented in Figure 9, Appendix G. In summary, these are:

- The Outer Control Boundary (OCB)
- The Sound Insulation Boundary (SIB)
- The Airnoise Boundary (ANB)
- The Night-time Noise Boundary (NNB)



The Outer Control Boundary and Airnoise Boundary are similar in concept to those already contained in the District Plan and are effectively direct replacements. However it is anticipated that the land use planning controls associated with the noise control boundaries would be revised through a Plan Change. Recommended land use planning and airport noise controls associated with the proposed boundaries are detailed in Section 7 and 8.

5.1 Outer Control Boundary

NZS 6805 recommends the $L_{\tiny dn}$ 55 contour be used for the OCB. This approach has been adopted for the existing District Plan noise boundaries and is also proposed for this revision of the boundaries. The proposed OCB is shown on Figure 9, Appendix G.

Refer to Section 7 and 8 for details of the land use planning and airport noise control recommendations associated with the OCB.

5.2 Sound Insulation Boundary

A Sound Insulation Boundary (SIB) is proposed based on the $L_{\tiny dn}$ 58 dBA contour. The SIB would delineate the area within which noise sensitive activities should be sound insulated to mitigate the effects of aircraft noise. The background to this is that an extensive sound insulation survey was carried out in Manukau City of houses under the Auckland Airport flight path. One of the interesting findings was that the typical New Zealand home can achieve a noise reduction from outside to inside of 17 to 18 dBA with the windows ajar. This means that a house at $L_{\tiny dn}$ 57 dBA requires no special sound insulation treatment to achieve the desired internal noise level of $L_{\tiny dn}$ 40 dBA. Thus sound insulation is proposed to be a requirement for new or altered properties inside $L_{\tiny dn}$ 58 dBA.

Refer to Section 7 for details of the land use planning recommendations associated with the SIB.

5.3 Airnoise Boundary

NZS 6805 recommends the $L_{\tiny dn}$ 65 contour be used as the basis for the Airnoise Boundary (ANB). This approach has been adopted for the existing District Plan noise boundaries and is also proposed for this revision of the boundaries. The proposed ANB is shown on Figure 9, Appendix G.

Refer to Section 7 and 8 for details of the land use planning and airport noise control recommendations associated with the ANB.

5.4 Night Noise Boundary

The current airport planning provisions in the District Plan make no allowance for night-time aircraft operations as there has historically been no expectation or capability for night-time flights at Queenstown. It is understood that the airport company now anticipates a potential future demand for a small number of night-time scheduled aircraft arrivals.



The effect of these operations is proposed to be included in the airport planning provisions of the District Plan. These flights have been included in the 2037 L_{dn} noise contours and they do not change the predicted contours significantly. However, these night flights may result in sleep disturbance effects for some parts of the community.

NZS 6805 recommends an assessment of individual maximum noise levels from aircraft operating at night time, but does not define limits of acceptability. At other airports in New Zealand the Single Event Level (SEL) 95 dBA contour has been adopted as the limit which defines the onset of significant sleep disturbance. SEL is a measure of the total sound energy of an individual aircraft movement.

Figure 8, Appendix G shows the worst case SEL 95 dBA contour for Queenstown Airport, calculated based on the noise emissions from both a B737-800 and A320 arrival. It is recommended that this contour provide the basis for a Night Noise Boundary (NNB), as shown in Figure 9, Appendix G.

Like the ANB concept, the NNB defines an area within which residential activity is adversely affected due to single event noise levels at night which may result in sleep disturbance. It is therefore recommended that land use controls which prohibit new noise sensitive activities in Rural areas (similar to those within the ANB) and subject to appropriate sound insulation in other zones should be imposed within the NNB to protect the potential for night-time operations at the airport.

Refer to Section 7 and 8 for details of the land use planning and airport noise control recommendations associated with the NNB.

6.0 ASSESSMENT OF NOISE EFFECTS

The effects of the proposed revised noise boundaries on the surrounding community have been assessed by considering the change in noise level, annoyance effects and sleep disturbance effects.

6.1 Change in Noise Level

The proposed revised airport noise boundaries represent a change in aircraft noise levels compared with the current noise exposure and the District Plan noise boundaries. The effect of this change on the surrounding community has been assessed.

The three airport operating scenarios which have been examined are:

- The level of activity in 2008, i.e. the current level of noise
- The level of airport activity anticipated by the operative District Plan
- The proposed updated future noise boundaries (Figure 9, Appendix G)

The change in noise level varies depending on the location around the airport so four representative locations have been selected as shown in Figure 8. The INM was then used to calculate the noise level at each of these positions for each of the three



operational scenarios. Table 6-1 shows the predicted change in noise exposure for the revised noise boundaries compared with the current noise exposure.

Table 6–1: Predicted Noise Levels – 2037 vs 2008

Location	Noise Level L _{dn} dBA		Change in Level (2037-2008)	
	2008	2037	(2037-2008)	
R1 -82 McBride St	62	67	5	
R2 -29 Robertson St	49	56	7	
R3 -13 Copper Beech Ave	52	54	2	
R4 –DP 20596 Lot 1	54	56	2	

The subjective response to a change in noise level is widely variable from individual to individual and is also different for a change that occurs immediately, compared with a change that occurs slowly over many years – as will be the case for Queenstown Airport.

However, to give an indication of the meaning of the changes in noise level tabled above, the following general response to an immediate change in noise is typical;

- An increase in noise level of 10 dB sounds subjectively about 'twice as loud';
- A change in noise level of 5 to 8 dB is regarded as noticeable;
- A change in noise level of 3 to 4 dB is just detectable;
- A change in noise level of 1 to 2 dB is not discernible.

The predicted change in noise level of two decibels from 2008 to 2037 for some locations around Queenstown Airport would be imperceptible for residents. A change of five to seven decibels would be noticeable if it occurred overnight. However as this increase is predicted to occur slowly over 30 years, it would not be as noticeable. The predicted increase in noise level is considered to be reasonable in this situation, taking into account the importance of airport growth to the region and the realistic expectations of residents living adjacent to a regional airport.

It is also useful to compare the difference between the proposed revised noise boundaries and the existing District Plan boundaries. Table 6-2 below lists the calculated difference for the same four assessment locations.



Table 6-2: Predicted Noise Levels - 2037 vs Current District Plan

Location	Noise Leve	Difference in Level (2037-DP)	
	District Plan	2037	(2037 51)
R1 -82 McBride St	62	67	5
R2 -29 Robertson St	50	56	6
R3 -13 Copper Beech Ave	57	54	-3
R4 –DP 20596 Lot 1	57	56	-1

Table 6-2 shows that two receiver locations experience an increase in noise level relative to the current District Plan contours and the other two would experience a decrease. The increase would generally occur in the Frankton residential area to the west of the state highway and the decreases would be experienced off the ends of the cross-wind runway.

The reason for the increase is a greater number of the large scheduled aircraft and helicopter movements, compared to that anticipated in the existing District Plan boundaries. However, as discussed above, the predicted increase in noise level is considered to be reasonable in this situation

The reason for the decrease is a combination of changes to flight tracks and a reduction in the forecast general aviation activity compared with that included in the current District Plan boundaries.

6.2 Annoyance Effects

Individual responses to a certain level of aircraft noise vary greatly. A large number of studies have been carried out overseas in an attempt to determine a general relationship of response to noise of a residential community as a whole. Much of this formed the basis of NZS 6805 when it was developed.

In 1978 Shultz¹ combined the results of eleven different studies to produce a 'curve' of the percentage of people highly annoyed (%HA) versus external noise level (L_{dn}). The studies involved a number of different transportation noise sources including trains, road traffic and aircraft.

Since this time dose response relationships specific to aircraft noise have been developed by Miedema and Oudshoorn², as shown in Figure 6.1 below. This relationship

¹ Schultz T J (1978) "Synthesis of social surveys on noise annoyance" J.Acoust. Soc. Am. 64, 2, 337-405.

² Miedema, H M E and Oudshoorn, G M (2001) "Annoyance from transportation noise: relationships with exposure metrics DNL and DENL and their confidence intervals." Environmental Health Perspectives 109 (4) 409 – 416.



is similar to other relationships by Bradley³ and Miedema and Vos⁴ and provides similar results.

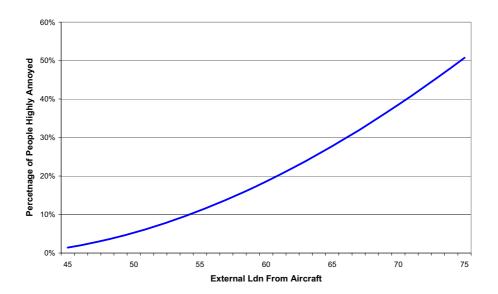


Figure 6-1 Miedema & Ouldshoorn Dose-Response Relationship

The dose response relationship indicates that for aircraft noise environments of $L_{\scriptscriptstyle dn}$ 65 dBA, 28% of the population are likely to be highly annoyed. For aircraft noise environments of $L_{\scriptscriptstyle dn}$ 55 dBA, 11% of the population are likely to be highly annoyed by the noise.

An analysis has been carried out for the Queenstown situation to predict the number of people likely to be highly annoyed by aircraft noise under three different operating scenarios as follows:

- The level of activity in 2008, i.e. the current level of noise
- The level of airport activity anticipated by the operative District Plan
- The proposed updated future noise boundaries (Figure 9, Appendix G)

Details of the analysis are provided in Appendix E and the results are summarised in Table 6-3.

³ Bradley, J S (1996). "Determining acceptable limits for aviation noise". Proceedings of Internoise 1996

⁴ Miedema, H M E and Vos, H (1998). "Exposure-response relationships for transportation noise". J. Acoust. Soc. Am. 104 (6) 3432 – 3445.



Table 6-3: People Highly Annoyed

	55–60 dBA # Houses	60-65 dBA # Houses	> 65 dBA # Houses	# People Highly Annoyed
Compliance Contours 2008	73	26	0	42
District Plan Noise Boundaries	85	67	0	71
Proposed Noise Boundaries	268	108	72	219

The proposed revised noise boundaries represent an appreciable increase in the number of people likely to be highly annoyed compared with both the current situation and the existing District Plan boundaries.

It is noted that annoyance effects are not confined to noise levels in excess of $L_{\mbox{\tiny dn}}$ 55 dBA. Although the $L_{\mbox{\tiny dn}}$ 55 contour forms the basis of the OCB, and the outer extent to which land use planning and airport noise controls are proposed, there may be some annoyance effects for a small percentage of people in areas outside the OCB. This is because aircraft movements outside of the OCB would still be audible.

To give an indication of this, Figure 10, Appendix G is an indicative aircraft noise emission plot which demonstrates the noise impact relative to proximity to the airport and flight paths. The figure shows the extent of aircraft noise in the community out to L_{dn} 50 dBA. It needs to be understood that aircraft noise would be audible well beyond the OCB however the extent of noise effects resulting from lower levels of exposure are generally considered to be acceptable. As such, land use planning and airport noise controls commence at exposure levels of L_{dn} 55 dBA as recommended in NZS 6805.

It is noted that there are approximately 72 dwellings inside the ANB. The recommended noise control criteria for land use planning inside the ANB is that new noise sensitive uses be prohibited, that steps be taken to ensure a satisfactory internal noise environment for existing dwellings, and alterations or additions be permitted only with appropriate acoustic insulation. This confirms that in general, noise levels in excess of $L_{\rm dn}$ 65 dBA are unsuitable for residential activity.

The 72 dwellings inside the ANB are predicted to experience levels of $L_{\tiny dn}$ 65 – 67 dBA in the future. To mitigate the effects on residents QAC will offer over time sound insulation treatment to ensure a satisfactory internal noise environment as recommended in NZS 6805. Section 6.4 details the proposed mitigation measures.

6.3 Sleep Disturbance Effects

The proposed revised noise boundaries include an allowance for a small number of weekly scheduled jet arrivals between 10pm and midnight. Despite the ten decibel penalty applied at night, this small number of movements has little effect on the



extent of the L_{dn} contours. Nonetheless, each individual noise event may result in sleep disturbance effects on residents.

There have been many studies on the effects of noise on sleep carried out both in the laboratory and in the field. The term sleep disturbance itself has various connotations and can include a range of aspects from awakenings to affects on the depth of sleep in various stages and creating difficulty with falling asleep.

NZS 6805 recommends an assessment of individual maximum noise levels from aircraft operating at night time, but does not define limits of acceptability. The findings of relevant studies, relate sleep disturbance to either the SEL or L___ noise level in the bedroom. L_{max} is the maximum noise level occurring during a measurement period. SEL is a measure of the total noise energy of an individual aircraft movement.

Historically, Marshall Day has come to the position that the sleep disturbance effects below SEL 85 dBA are low and that SEL 95 dBA (outdoors) defines a point of significant sleep disturbance.

The sleep disturbance effects at this recommended threshold level are likely to vary depending on the number of night time events and the timing of the events. However the effects can be quantified in general terms by applying a dose-response relationship. A relationship developed in 1997 by FICAN⁵ (shown in Figure 6.2) predicts the maximum percentage of an exposed population expected to be behaviourally awakened for a given indoor SEL exposure.

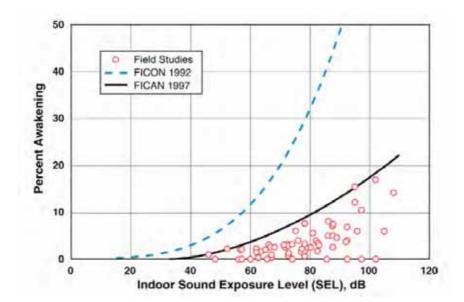


Figure 6.2 FICAN Sleep Disturbance Dose-Response Relationship

⁵ Federal Inter-agency Committee on Aviation Noise (1997). "Effects of Aviation Noise on Awakenings from Sleep".

⁶ The study recommends that this relationship applies to adults residing in aircraft noise affected areas.



This relationship predicts a maximum of six percent of the population being awakened by events of SEL 70 dBA (indoor level) and ten percent awakened by events of SEL 80 dBA received in the bedroom. With windows ajar for ventilation, SEL 80 dBA indoors is approximately equivalent to SEL 95 dBA outdoors.

The Queenstown Airport NNB shown in Figure 9 Appendix G, is based on the SEL 95 dBA contour for arrival of A320 and B737-800 aircraft. Approximately 35 houses at the western end of the main runway are located inside the NNB and these houses are predicted to experience SEL 95 – 100 dBA (outdoors) during the proposed night time movements.

In order to mitigate potential sleep disturbance effects on these residents, MDA recommends that sound insulation treatment packages for dwellings inside the NNB be offered prior to the commencement of night flights. In addition, these events would be occurring in the 'shoulder' periods – thus avoiding the critical sleep period from midnight to 6am.

In our opinion, the potential sleep disturbance effects from the proposed night time aircraft arrivals, is considered reasonable based on the low number of movements (11 per week), the timing of the events (i.e. before midnight and after 6.00 am) and the provision of sound insulation treatment for the most affected dwellings. Refer to section 6.4 for details of the proposed mitigation measures.

6.4 Mitigation of Effects

NZS 6805 recommends that the mitigation of aircraft noise effects be achieved through a combination of:

- Aircraft noise management measures;
- Restriction on development of noise sensitive activities;
- Sound insulation treatment measures.

This is the approach previously adopted in the District Plan and it is considered appropriate that this approach be maintained. Sections 7 and 8 review the relevant controls currently in the District Plan and outline recommended changes where appropriate.

Further to land use planning and airport noise management controls, sound insulation treatment for the most affected existing dwellings is recommended. A number of dwellings are located inside the proposed ANB (L_{dn} 65 dBA) and NNB (SEL 95 dBA) which delineate areas that are unsuitable for residential activity.

Therefore, to mitigate annoyance and sleep disturbance effects on these dwellings as far as is practicable; it is recommended that a sound insulation treatment programme be offered. Retrofit sound insulation treatment could be offered to residents once their property is exposed to L_{dn} 65 dBA or when night time operations commence (whichever occurs first).



While sound insulation does not completely mitigate noise effects, particularly for outdoor environments and when windows and doors are open, it is considered that providing an acceptable internal noise environment is the best practicable option in this case.

7.0 LAND USE PLANNING RECOMMENDATIONS

NZS 6805 lays out recommended criteria for Land Use Planning around airports, which is discussed in more detail in Appendix B. In summary, Tables 1 and 2 of the Standard recommend that;

- Inside the ANB, new noise sensitive uses should be prohibited and existing residential buildings and alterations should have appropriate sound insulation, and
- Between the ANB and OCB, new noise sensitive uses should be prohibited unless a
 District Plan permits such use subject to appropriate sound insulation and
 alterations should include appropriate sound insulation.

The various local authority District Plans around the country have implemented these recommendations from NZS6805 in different ways. The process is influenced by a number of factors including, the extent of existing residential development inside the noise contours, the availability of land outside the noise contours for future residential development etc.

By way of example, Christchurch has an established green belt around the airport and a low shortage of other residential area for future development. The land use rules are thus quite restrictive inside the noise contours. Wellington on the other hand has over 600 existing houses inside the ANB and shortage of residential land in the area. Very little is provided in terms of land use controls around Wellington Airport – the issues are sound insulation and noise controls.

7.1 Current Land Use Rules

The Partially Operative Queenstown Lakes District Plan includes land use controls for six zones which are affected by the Outer Control Boundary and Air Noise Boundary of Queenstown Airport. Table 7-1 summarises the activity controls and standards for each of the affected zones.



Table 7-1: Summary of Current Land Use Controls in Airport Noise Affected Areas

Zone	Activity	Status	Insulation Standard
Residential	New residential activities in the OCB	Permitted	Internal design criterion of 40 dBA $\rm L_{\tiny dn}$
	visitor accommodation, and community activities in the OCB	Controlled	Internal design criterion of 40 dBA $\rm L_{\tiny dn}$
Rural	New residential, visitor accommodation, and community activities in the OCB	Prohibited	Not applicable
	Additions/alterations to residential, visitor accommodation and community activities in the OCB	Controlled	Internal design criterion of 40 dBA L _{dn}
Frankton Flats	Visitors accommodation, community and residential activities inside the OCB	Discretionary	Internal design criterion 40 dBA $L_{\rm dn}$ & 55 dBA $L_{\rm max}$
	Commercial activities, services activities and recreational activities inside the OCB	Discretionary	Internal design criterion 60 dBA $L_{\rm dn}$ & 75 dBA $L_{\rm max}$
	Offices inside the OCB	Discretionary	Internal design criterion 50 dBA $L_{\rm dn}$ & 65 dBA $L_{\rm max}$
Remarkables Park	Residential activities, visitor accommodation and community activities inside specific Airport Measures Area	Varies within the zone	Internal design criterion of 40 dBA L _{dn}
Industrial	Additions/alterations to existing residential activities in the OCB	Controlled	Internal design criterion of 40 dBA L _{dn}
	New residential, visitor accommodation, and community activities in the OCB	Prohibited	N/A

7.2 Proposed Land Use Rules

Mitchell Partnerships has prepared detailed wording for the proposed land-use planning provisions. The full text of the District Plan noise rules and conditions that are proposed for Queenstown Airport is contained in the proposed Plan Change and Notice of Requirement documentation. However, the derived 'Acceptable Constructions' tables associated with the proposals and proposed definitions are



provided in Appendix F for reference. A summary of the proposals is presented below, with some additional recommendations included:

Between OCB and SIB

- New noise sensitive activities shall be prohibited in the Rural Zone, Industrial Zone and Frankton Flats (B) Zone
- Alterations, additions or replacement buildings do not need special sound insulation treatment

Between SIB and ANB

- New noise sensitive activities shall be prohibited in Rural Zone, Industrial Zone and Frankton Flats (B) Zone
- New noise sensitive activities in residential areas, or alterations and additions to noise sensitive activities in all zones, need sound insulation treatment to achieve appropriate indoor sound levels.
- Sound insulation shall be achieved at the same time as maintaining appropriate levels of ventilation. This means a forced ventilation or airconditioning system will be required.
- Appropriate sound insulation shall be determined by using the 'acceptable constructions' included in the Plan or by obtaining a certificate from a person suitably qualified in acoustic engineering. It is therefore recommended that an internal noise criterion of L_{dn} 40 dBA be provided in the appropriate rules.

Inside the ANB and NNB

- New noise sensitive activities shall be prohibited in Rural areas
- New noise sensitive activities, or alterations and additions to noise sensitive
 activities, in the residential zone needs sound insulation treatment to achieve
 appropriate indoor sound levels.
- Sound insulation shall be achieved at the same time as maintaining appropriate levels of ventilation. This means a forced ventilation or airconditioning system will be required.
- Appropriate sound insulation shall be determined by using the 'acceptable constructions' included in the Plan or by obtaining a certificate from a person suitably qualified in acoustic engineering. It is therefore recommended that an internal noise criterion of L_{dn} 40 dBA in habitable rooms and SEL 65 to 70 dBA in bedrooms be provided in the appropriate rules.
- Existing houses; The QAC should provide sound insulation and ventilation packages to achieve appropriate indoor sound levels (based on L_{dn} 40 dBA in habitable rooms and SEL 65 to 70 dBA in bedrooms). The package should be provided when the L_{dn}



65 dBA Annual Aircraft Noise Contour (AANC) reaches the individual property or before the commencement of night time jet arrivals occurs (10pm to midnight). Refer Section 8 for the proposed implementation of this control.

8.0 AIRPORT NOISE CONTROL RECOMMENDATIONS

8.1 Airport Noise Management

The current District Plan rules controlling airport operations to L_{dn} 65 dBA and L_{dn} 55 dBA at the ANB and OCB respectively are recommended to be maintained.

However, improved wording is proposed for this rule to clarify procedures for assessing compliance. To this end, a requirement to publish Annual Aircraft Noise Contours (AANC) has also been added.

An additional noise control rule is proposed to be added to ensure that single event noise received at night is no greater than the SEL contour included in the proposed plan change.

The full text of the recommended airport noise controls and proposed definitions are detailed in Appendix F.

In summary, MDA recommends that:

- The Airport should be managed so that the noise from aircraft operations does not exceed a Day/Night Level of L_{dn} 65 dBA outside the proposed Air Noise Boundary (ANB) and L_{dn} 55 dBA outside the proposed Outer Control Boundary (OCB).
- To ensure compliance with the above, calculation of Annual Aircraft Noise Contours (AANC) using the Integrated Noise Model (INM) program and records of actual aircraft activity at the Airport is recommended.
- Noise monitoring should be undertaken to check the compliance contours are
 accurate. It is recommended that this should include at least the following level of
 monitoring over a three year period; a minimum of one month summer and one
 month winter at each of two measurement locations.
- No scheduled aircraft operations should take place between midnight and 06.00 am. All scheduled aircraft operations that take place between 10.00 pm and midnight shall be certified in advance to have an SEL 95 dBA noise contour that does not exceed the Night Noise Boundary (NNB).

8.2 Engine Testing

The running of aircraft engines in-situ is essential following maintenance work for safety and regulatory reasons. In addition, turbo-prop engines are run in-situ for the purpose of cleaning. At the Airport there is no large-scale maintenance facility, but low level engine run-ups are undertaken regularly and unscheduled maintenance work is occasionally carried out, which requires engines to be tested prior to being returned to service.



The testing of aircraft engines is an activity which is vital to the operational viability of a commercial airport, but like aircraft movements, cannot be accommodated within standard district plan noise rules. As such engine testing often requires a specific noise control. MDA recommends that the following condition be included in the District Plan Designation for the Airport:

All scheduled engine testing is to be carried out so that the following noise limits are not exceeded at or within the boundary of any land zoned Residential, Frankton Flats or Remarkables Park, and at the notional boundary of any dwellings in the Rural zone:

$$(7am - 10pm)$$
 55 dBA L_{eq} (15 hours)
 $(10pm - 7am)$ 45 dBA L_{eq} (9 hours)
 85 dBA L_{max}

For the purposes of essential unscheduled maintenance an allowance is made for engine testing to take place with relaxed noise limits on not more than 18 occasions per year. All unscheduled engine testing is to be carried out so that the following noise limits are not exceeded at or within the boundary of any land zoned Residential, Frankton Flats or Remarkables Park, and at the notional boundary of any dwellings in the Rural zone:

$$(7am - 10pm)$$
 65 dBA L_{eq} (15 hours)
 $(10pm - 7am)$ 60 dBA L_{eq} (9 hours)
85 dBA L_{eq}

9.0 CONCLUSION

Marshall Day Acoustics has prepared revised airport noise boundaries for Queenstown Airport. The revised boundaries represent future forecast aircraft movements to the year 2037.

It is recommended that the revised Outer Control Boundary and Air Noise Boundary replace the equivalent airport noise boundaries in the Queenstown Lakes District Plan. It is also recommended that an additional Sound Insulation Boundary and Night Noise Boundary be implemented.

An assessment of noise effects resulting from the proposed noise boundaries has been carried out. The change in noise level due to growth in air traffic would be noticeable for most of the community but not significant and this change is expected to occur over an extended period of time.

Sleep disturbance and annoyance effects for existing dwellings could be adequately mitigated through the Airport funded sound insulation treatment programme for dwellings inside the ANB and NNB.

A comparison has been made between the proposed noise boundaries and the existing District Plan noise boundaries. It was found that the proposed airport noise



boundaries represent an increase in the land area and number of people and dwellings affected compared with the current boundaries.

The airport noise management and land use planning controls proposed to be included in the District Plan have been reviewed and some minor adjustments recommended.

It is the opinion of MDA that the proposed land use and airport noise controls are appropriate and reflect the intentions of NZS 6805.



APPENDIX A: EXISTING DISTRICT PLAN AIRPORT NOISE RULES

The Queenstown Lakes District Plan contains the following rules relating to Queenstown Airport:

"Designation D.2 Air Noise Boundary Controls

Noise

The Airport shall be managed so the noise does not exceed a day/night level (L_{dn}) of 65 outside the Air Noise Boundary and 55 dBA outside the Outer Control boundary. Aircraft Noise shall be measured in accordance with NZS 6805:1992 Airport Noise Management and Land Use Planning and calculated as a 90 day rolling average or calculated from a record of the individual aircraft movements and single event noise levels obtained from a detailed noise monitoring study for a minimum of 3 months.

Aircraft operations which will involve:

- (a) aircraft landing in an emergency
- (b) aircraft using the Airport as a planned alternative to landing at a scheduled airport
- (c) military aircraft movements shall be excluded from the calculation of the three month average.

A noise monitoring regime is to be established and implemented by Queenstown Airport Corporation, the purpose of which is to meet the minimum reporting requirements set out in Clause 2.3.3.1 of NZS 6805:1992. This regime is to be recorded in a noise management plan, a copy of which is to be lodged with the Council not later than six months after the date this designation is included in the District Plan.

The data recorded and evaluated is to be reported at not more than 90 day intervals and a copy of the report forwarded to the Queenstown Lakes District Council not later than 20 working days after the expiry of the 90 day interval.

Queenstown Airport Corporation is to convene a standing Airport Liaison committee comprising at least one representative each from aircraft and airline operators, Airways Corporation of New Zealand, Queenstown Lakes District Council and the local community. The purpose of the committee is to foster a cooperative approach to the management of airport noise and other environmental effects"

It can be seen that the aircraft operations should not exceed $L_{\tiny dn}$ 65 dBA outside the ANB and $L_{\tiny dn}$ 55 dBA outside the OCB.



Further, the Noise Management Plan (NMP) for Queenstown Airport (July 2005) sets out the procedure to be followed for compliance monitoring. In Section 3.4 of the NMP, Threshold Criteria are given which should not be exceeded. These are:

- Where the calculated noise contour at any point on the ANB is L_{dn} 68 dBA or above
- Where the calculated noise contour at any point on the OCB is L_{dn} 58 dBA or above



APPENDIX B: SUMMARY OF NZS 6805:1992

In 1991 the Standards Association of New Zealand published New Zealand Standards NZS 6805:1992 "Airport Noise Management and Land Use Planning" with a view to providing a consistent approach to noise planning around New Zealand Airports. The Standard has two majors aims:

- (i) to establish compatible land use planning around an airport; and
- (ii) to set noise limits for the management of aircraft noise at airports.

B1 - Noise Boundaries

The Standard recommends two noise boundaries be developed to achieve its aims. This involves fixing an Outer Control Boundary (OCB) and a smaller, much closer Airnoise Boundary (ANB) around the airport. These boundaries represent noise limits which the airport must not exceed, as well as guidelines for land use planning.

The Standard recommends that inside the ANB, new noise sensitive uses (including residential) should be prohibited. Between the ANB and the OCB new noise sensitive uses should also be prohibited unless provided with sound insulation. The ANB is also nominated as the location for future noise monitoring of compliance with an $L_{\rm do}$ 65 dBA limit.

The Standard is based on the Day/Night Sound Level (L_{dn}) which uses the cumulative 'noise energy' that is produced by all flights during a typical day with a 10 dB penalty applied to night flights (see Appendix A for an explanation of terminology). L_{dn} is used extensively overseas for airport noise assessment and it has been found to correlate well with community response to aircraft noise.

When establishing the location of the Noise Boundaries, an allowance for the expected growth of the airport can be made and NZS 6805 recommends a minimum 10 year projection should be made of future aircraft operations. The L_{dn} contours for the airport can be calculated using a computer programme called the Integrated Noise Model (INM).

The location of the ANB is then based upon the projected L_{dn} 65 dBA contour and the OCB on the projected L_{dn} 55 dBA. NZS 6805 also recommends that, where appropriate, night time single event noise levels should be considered in the location of the ANB.



B2 - Land Use Planning

Land Use Planning can be an effective way to minimise population exposure to noise around airports. Aircraft technology and flight management, although an important component in abating noise, will not be sufficient alone to eliminate or adequately control aircraft noise. Uncontrolled development of noise sensitive uses around an airport can unnecessarily expose additional people to high levels of noise and can constrict, by public pressure as a response to noise, the operation of the airport.

NZS 6805 lays out recommended criteria for Land Use Planning around airports. In summary, Tables 1 and 2 of the Standard recommend the following:

Inside the ANB

- (i) New noise sensitive uses (including residential) should be prohibited;
- (ii) Existing residential buildings and subsequent alterations should have appropriate sound insulation.

Between ANB and OCB

- (i) New noise sensitive uses (including residential) should be prohibited unless a District Plan permits such use subject to appropriate sound insulation.
- (ii) Alterations or additions to existing noise sensitive uses (including residential) should include appropriate sound insulation.

B3 - Airport Noise Management

In addition to land use controls, noise controls can be used to manage the level of noise impact around airports. These controls can take the form of preferential runway usage, noise abatement flight tracks, curfews, noise emission limits and others. NZS 6805 proposes maximum noise emission limits for the airport. This procedure is consistent with the general approach to noise control in New Zealand, in that it is left to the operator to best decide how to manage its activities to comply with an agreed level of noise.

The Standard proposes that the Day/Night Sound Level (L_{dn}) produced by the Airport should not exceed 65 dBA at or outside the ANB (or L_{dn} 65 dBA contour). A measurement would involving monitoring the hourly noise levels over a period of typically 3 months and obtaining the L_{dn} by averaging the daytime and weighted night-time noise levels.

The location of the L_{dn} 65 and 55 dBA contours determines the extent of the noise emission from the airport and thus the extent to which the airports future operations are constrained. Therefore when calculating the contours and locating the ANB and OCB it is vital that the future expansion of the airport be taken into account.



APPENDIX C: SUMMARY OF AIRCRAFT MOVEMENTS

Scenario	Total	Scheduled	Corporate	Flightseeing	GA	Heli
2008 Compliance Contours	58780	9065	758	6365	19914	22678
District Plan Contours ¹	108175	15465	-	19645	53794	19272
Updated 2037 Contours	94600	21300	1200	20500	16200	35400

¹Corporate movements accounted for in GA movement numbers

(source: AirBiz Aviation Consultants - 2008)



APPENDIX D: INM INPUT - PERCENTAGE RUNWAY USAGE

Fixed Wing Arrivals

Runway	Scheduled (%)	Corporate (%)	Flightseeing (%)	General Aviation (%)
05	26	30	39	12
23	74	70	21	43
14	-	-	24	40
32	-	-	16	5

Fixed Wing Departures

Runway	Scheduled (%)	Corporate (%)	Flightseeing (%)	General Aviation (%)
05	31	30	66	65
23	69	70	6	12
14	-	-	7	20
32	-	-	21	3

Helicopters

Helicopter Track	Arrivals (%)	Departures (%)
A	25	6
В	4	6
С	15	18
D	19	21
Е	10	10
F	5	6
G	8	28
Н	13	6



APPENDIX E: COMMUNITY RESPONSE - NUMBER OF PEOPLE HIGHLY ANNOYED

Scenario	Level	No. Houses	No. People	No. People Highly
	(dBA L _{dn})			Annoyed
Current Noise Contours	55-60	73	186	27
2008 Actual Operations	60-65	26	66	15
	>65	0	0	0
Current TOTAL				42
District Plan Noise Boundaries	55-60	85	217	32
	60-65	67	171	39
	>65	0	0	0
District Plan TOTAL				71
Updated Noise Contours	55-60	268	683	100
	60-65	108	275	63
	>65	72	187	56
Updated TOTAL				219

Assumptions;

No. People per house = 2.6 (source – Statistics NZ census data)

Percentage of people highly annoyed is based on the Miedema & Ouldshoorn relationship:

 L_{dn} 55-60dBA 15% HA L_{dn} 60-65dBA 23%

 $L_{dn} > 65$ 30% (based on $L_{dn} 66$)

No. of Houses inside L_{dn} 55 – 65 dBA is based on an analysis of cadastral boundaries. The number inside L_{dn} 65 dBA is based on site visits and photographic evidence undertaken by Maltbys Ltd, quantity surveyors.

Note: This document may be reproduced in full but not in part without the written consent of Marshall Day Acoustics Limited j:\jobs\1980_93\92166b qtn\rp 002 r09 090703 sipaneunc.doc Page 34 of 41



APPENDIX F: PROPOSED 'ACCEPTABLE CONSTRUCTIONS' TABLES AND AIRPORT NOISE CONTROL PROVISIONS

Section AF1.1 contains the 'Acceptable Constructions' tables referenced in the proposed Plan Change and Notice of Requirement documentation.

Section AF1.2 contains proposed Airport Noise Controls, relating to noise emission from airport operations.

Section AF1.3 contains the proposed definitions that would apply.



AF1.1 Proposed Sound Insulation Construction Tables

<u>Table 1: Sound Insulation Requirements – Acceptable Constructions.</u>

Building Element	Minimum Construction			
External Walls	Exterior Lining:	Brick or concrete block or concrete, or 20mm timber or 6 fibre cement		
	Insulation:	75mm thermal insulation blan	nket/batts	
	Frame: Two layers of 9mm gypsum or plasterboard (or an equipment combination of exterior and interior wall mass)		•	
Windows/Glazed Doors	6mm glazing with effective compression seals or for double glazing 8mm-12mm airgap-6mm			
Pitched Roof	Cladding:	0.5mm profiled steel or masonry tiles or 6mm corrugated fibre cement		
	Insulation:	100mm thermal insulation blanket/batts		
Ceiling: 2 layers 9mm gypsum or plaster board		er board		
Skillion Roof		Skillion Roof Option 1	Skillion Roof Option 2	
	Cladding:	0.5mm profiled steel or 6mm fibre cement	0.5mm profiled steel or 6mm fibre cement	
	Sarking:	20mm particle board or plywood	None Required	
	Insulation:	100mm thermal insulation blanket/batts	100mm thermal insulation blanket/batts	
	Ceiling:	1 layer 9mm gypsum or plasterboard	2 layers 9mm gypsum or plaster board	
External Door	Solid core door (min 24kg/m²) with weather seals			

Note: The specified constructions in this table are the minimum required to meet the acoustic standards.

Alternatives with greater mass or larger thicknesses of insulation will be acceptable. Any additional construction requirements to meet other applicable standards not covered by this rule (eg fire, Building Code etc) would also need to be implemented



<u>Table 2: Sound Insulation Requirements – Acceptable Constructions.</u>

Building Element	Minimum Construction		
External Walls	Exterior Lining:	Brick or concrete block or concrete, or 20mm timber or 6mm fibre cement	
	Insulation:	Not required for acoustical purposes	
	Frame:	One layer of 9mm gypsum or plasterboard (or an equivalent combination of exterior and interior wall mass)	
Windows/Glazed Doors	4mm glazing with effective compression seals or for double glazing 6mm-6mm airgap-6mm		
Pitched Roof	Cladding:	0.5mm profiled steel or masonry tiles or 6mm corrugated fibre cement	
	Insulation:	100mm thermal insulation blanket/batts	
	Ceiling:	1 layer 9mm gypsum or plaster board	
Skillion Roof	Cladding:	0.5mm profiled steel or 6mm fibre cement	
	Sarking:	None Required	
	Insulation:	100mm thermal insulation blanket/batts	
	Ceiling:	1 layer 9mm gypsum or plasterboard	
External Door	Solid core door (min 24kg/m²) with weather seals		

Note: The specified constructions in this table are the minimum required to meet the acoustic standards. Alternatives with greater mass or larger thicknesses of insulation will be acceptable. Any additional construction requirements to meet other applicable standards not covered by this rule (eg fire, Building Code etc) would also need to be implemented.

Table 3: Ventilation Requirement

Room Type	Outdoor Air Ventilation Rate (Air Changes per Hour)	
	<u>Low Setting *</u>	<u>High Setting *</u>
Principle living areas	<u>1-2 ac/hr</u>	<u>Min. 15 ac/hr</u>
Other habitable areas	<u>1 2 ac/hr</u>	<u>Min. 5 ac/hr</u>

^{*} Each system must be able to be individually switched on and off and when on, be controlled across the range of ventilation rates by the occupant with a minimum of 3 stages.

Each system providing the low setting flow rates is to be provided with a heating system which, at any time required by the occupant, is able to provide the incoming air with an 18 degC heat rise when the airflow is set to the low setting. Each heating system is to have a minimum of 3 equal heating stages.

If air conditioning is provided to any space then the high setting ventilation requirement for that space is not required.



AF1.2 Proposed Airport Noise Controls

The Airport shall be managed so that the noise from aircraft operations does not exceed a Day/Night Level (L_{dn}) of 65 dBA outside the Air Noise Boundary (ANB) and 55 dBA outside the Outer Control Boundary (OCB) as shown on the District Plan Maps.

Compliance with this rule shall be determined by the calculation of Annual Aircraft Noise Contours (AANC) using the Integrated Noise Model (INM) program and records of actual aircraft activity at the Airport. The same version of the INM and the same methodology used for the District Plan contours shall be used for the AANC. A report, prepared by a suitably qualified acoustic consultant, shall be provided annually to the Council. The report shall contain the AANC and the methodology used in the preparation of the contours.

The Airport shall carry out noise monitoring to check the AANC are within 2 dB of the measured levels. The monitoring program should include at least the following level of monitoring over a three year period; a minimum of one month summer and one month winter at each of two measurement locations.

No scheduled aircraft operations shall take place between midnight and 7.00 am. All scheduled aircraft operations that take place between 10.00 pm and midnight shall be certified in advance to have an SEL 95 dBA noise contour that does not exceed the Night Noise Boundary (NNB).

AF1.3 Proposed District Plan Definitions

Air Noise Boundary (ANB) – means a boundary as shown in Figure 31A, the location of which is based on the predicted day/night sound level of L_{dn} 65 dBA from future airport operations.

Night Noise Boundary (NNB) – means a boundary as shown in Figure 31A, the location of which is based on the sound exposure level (SEL) 95 dBA contour for the arrival of a Boeing 737-800 and Airbus A320, adjusted for reverse thrust as used at Queenstown Airport.

Sound Insulation Boundary (SIB) – means a boundary as shown in Figure 31A, the location of which is based on the predicted day/night sound level of $L_{\tiny dn}$ 58 dBA from future airport operations.

Outer Control Boundary (OCB) – means a boundary as shown in Figure 31A, the location of which is based on the predicted day/night sound level of $L_{\tiny dn}$ 55 dBA from future airport operations.

Annual Airport Noise Contours (AANC) – means the Annual Airport Noise Contours calculated using the Integrated Noise Model (INM) developed by the US Federal Aviation Authority and a record of the actual aircraft movements recorded over the



past year. The same version of the INM and the same methodology as used for the District Plan contours shall be used for the AANC. The version used for the District Plan noise control boundaries is INM v7a.

Activity Sensitive to Aircraft Noise (ASAN) – means habitable rooms within household units, minor household units, pre-schools/education facilities, schools, other education facilities, childcare centres, and other care centres, residential centres, hospitals, other healthcare facilities, rest homes and other homes for the aged.

Aircraft Operations – includes the operation of aircraft during landing, take-off and taxiing but excludes:

- aircraft operating in an emergency;
- aircraft using the Airport as a planned alternative to landing at a scheduled airport;
- military aircraft movements;
- engine testing (controlled by separate rule).



APPENDIX G: FIGURES

Figure 1: Current District Plan Noise Contours

Figure 2: 2008 Compliance Noise Contours

Figure 3: Flight Tracks Runway 05

Figure 4: Flight Tracks Runway 23

Figure 5: Flight Tracks Runway 14

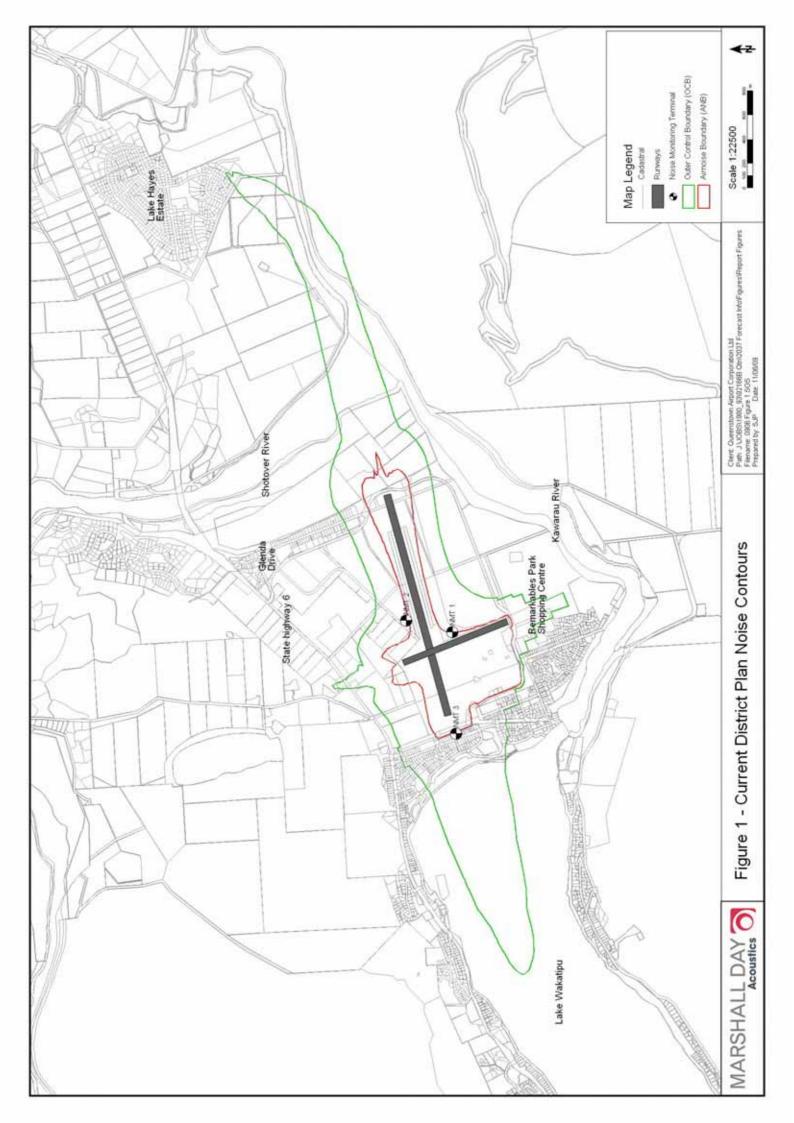
Figure 6: Flight Tracks Runway 32

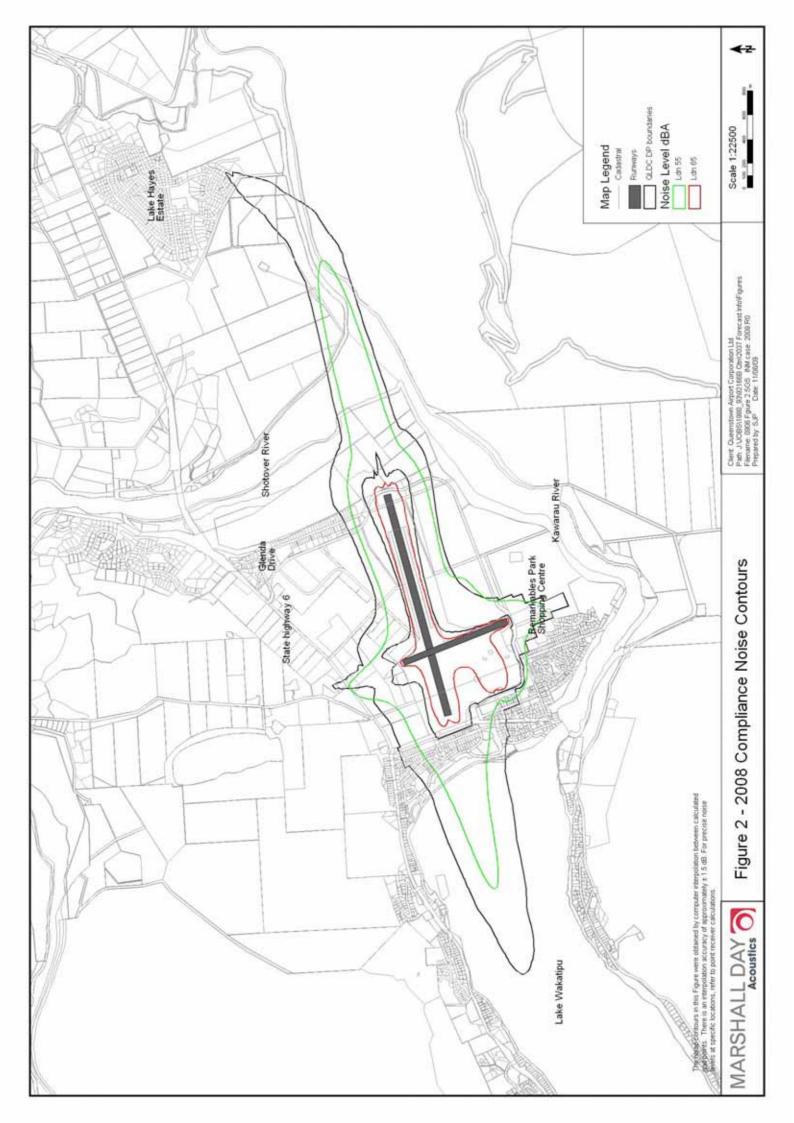
Figure 7: Flight Tracks Fixed Wing Circuits and Helicopters

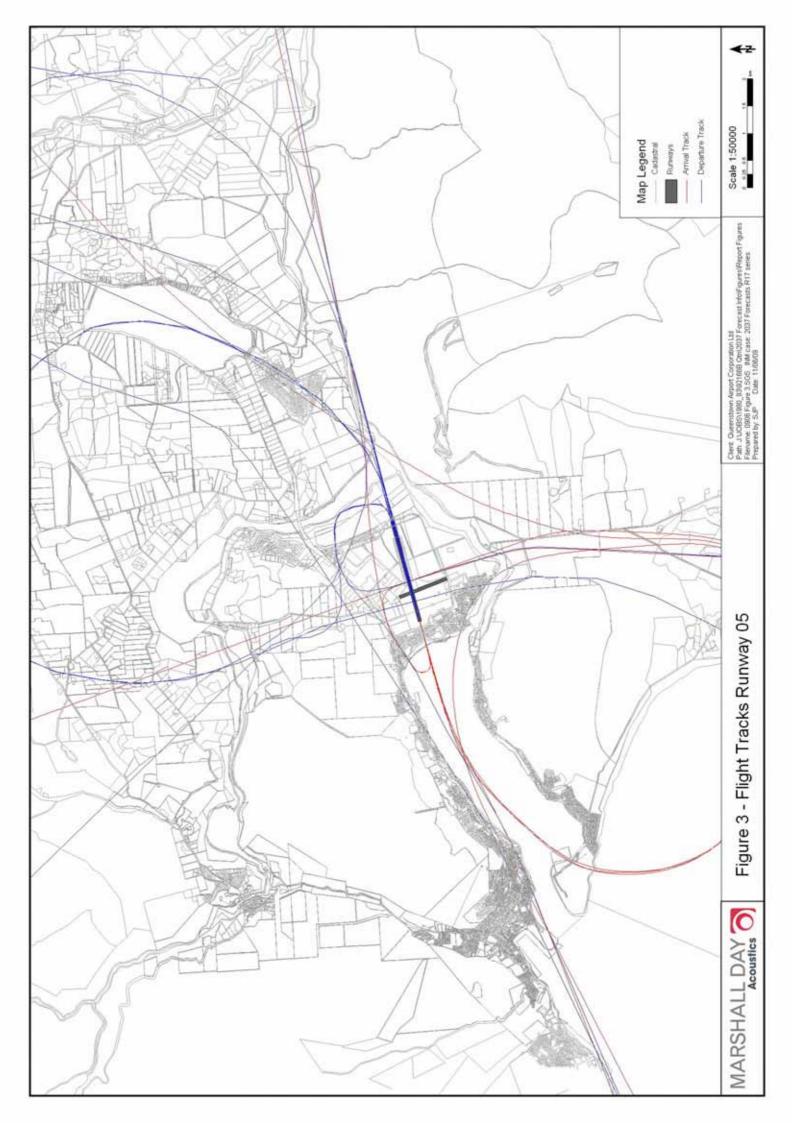
Figure 8: 2037 Noise Contours

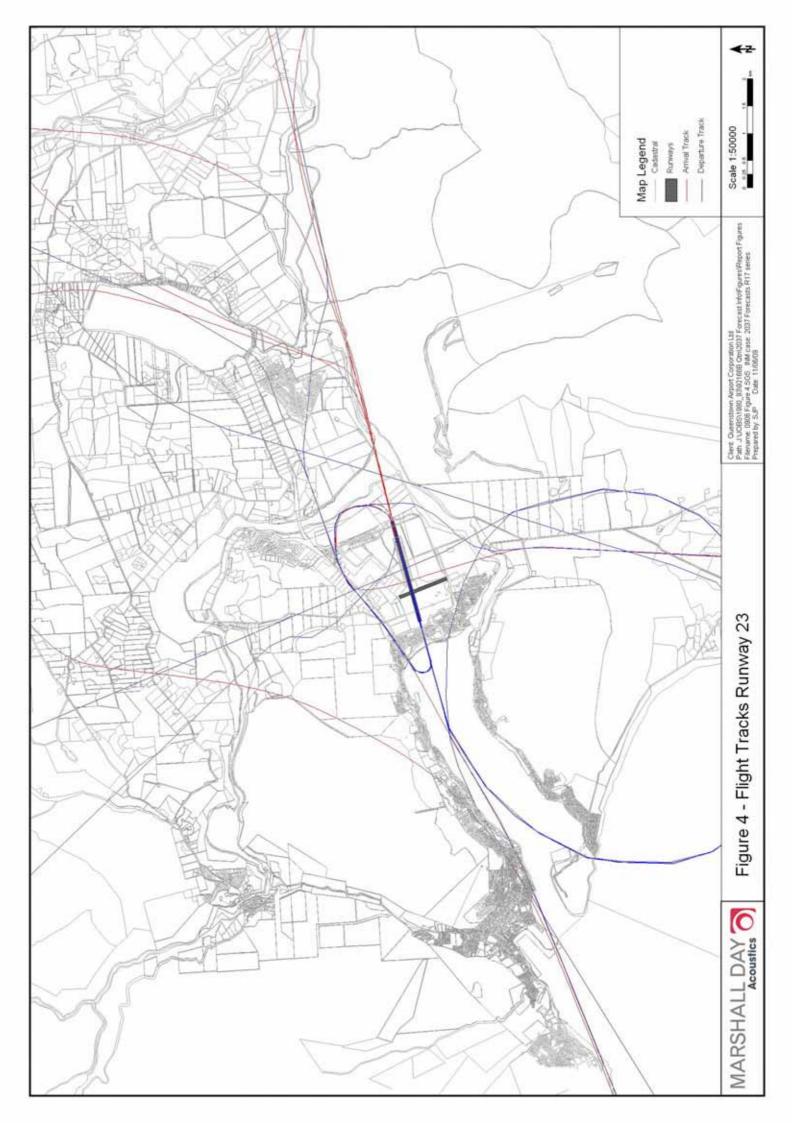
Figure 9: Proposed Noise Control Boundaries

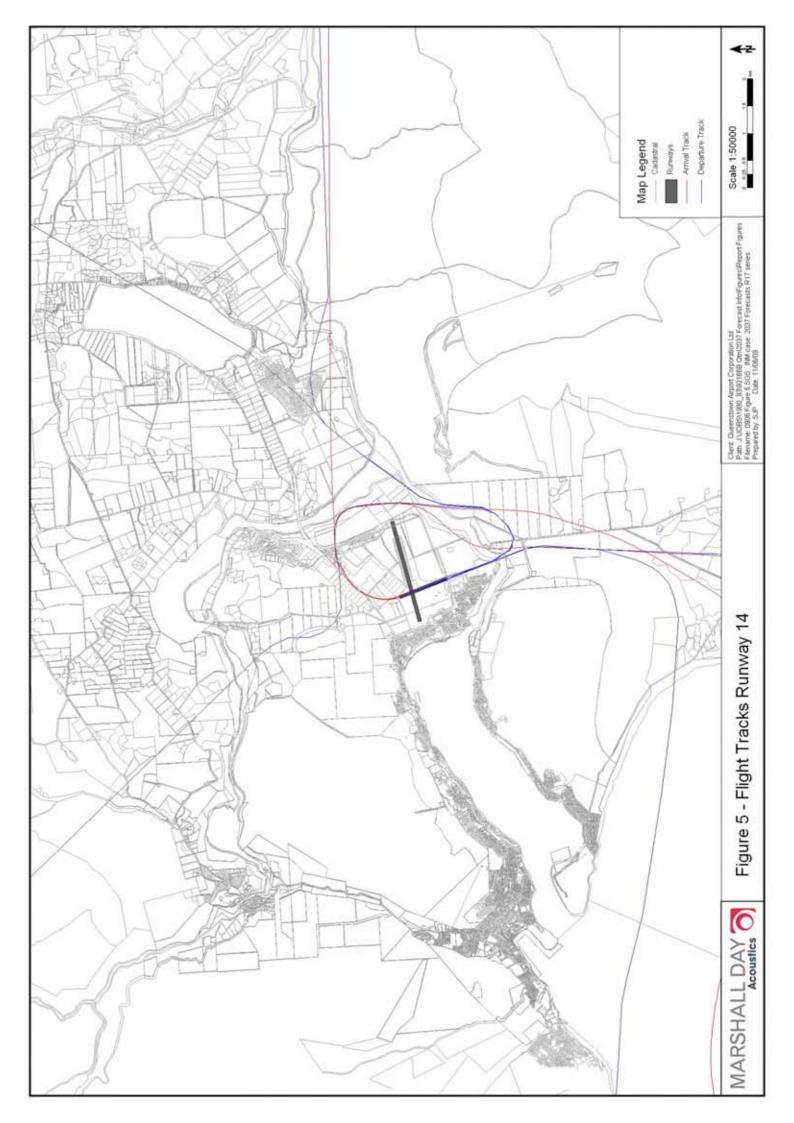
Figure 10: Indicative Airport Noise Emissions

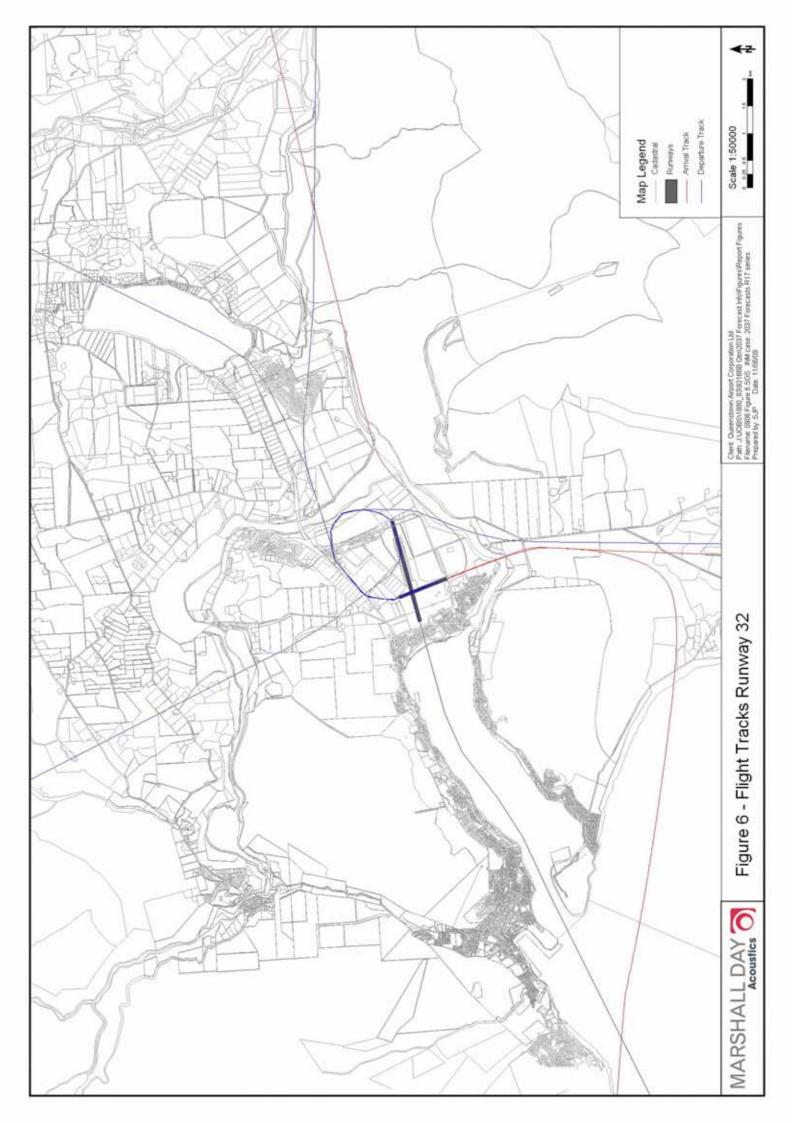


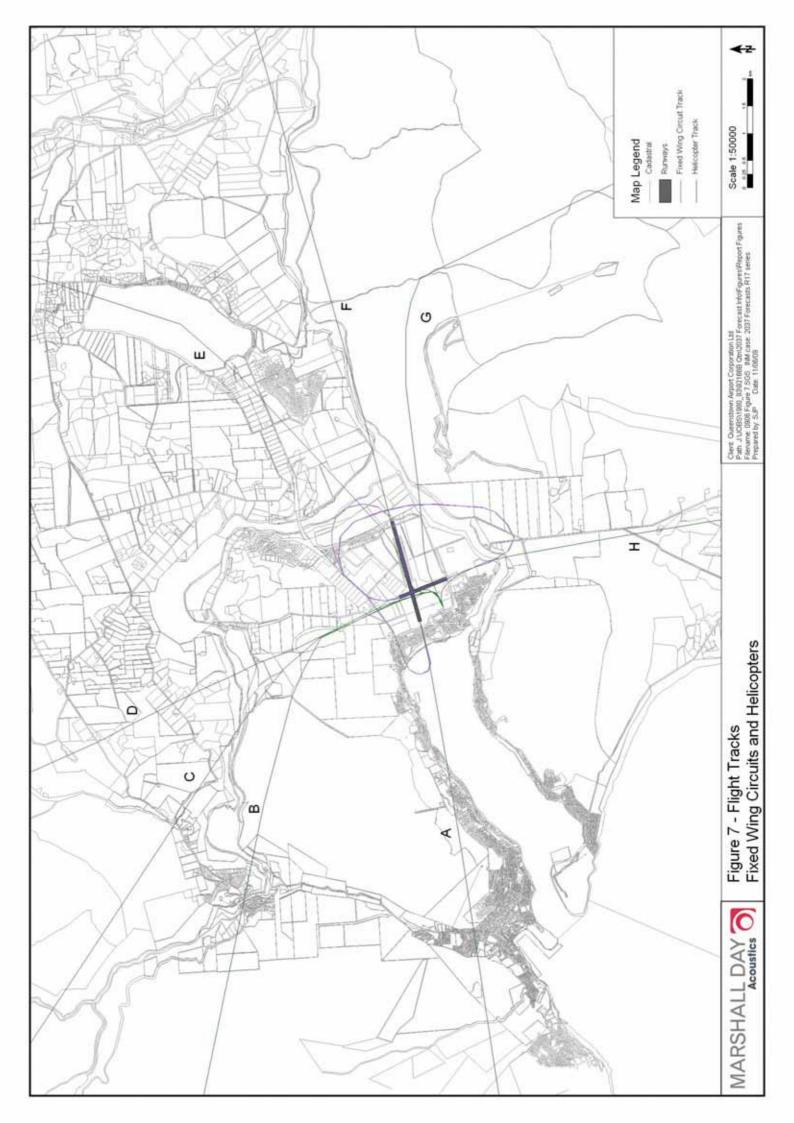


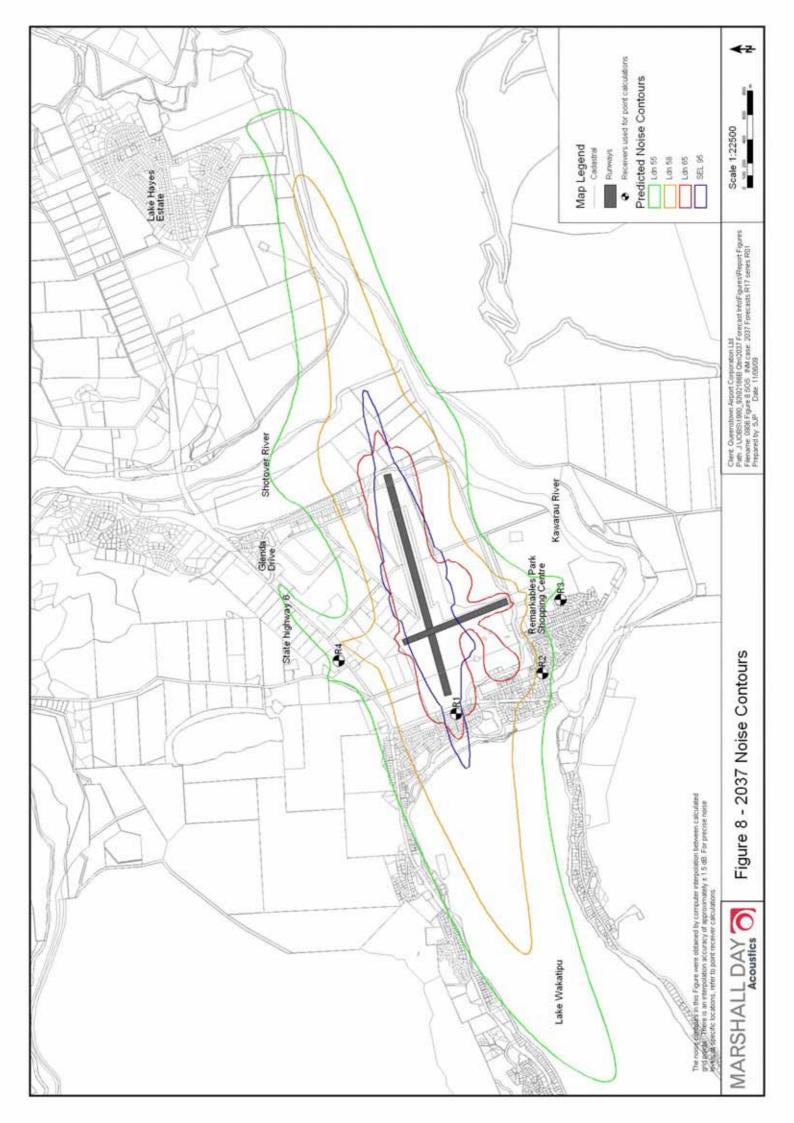


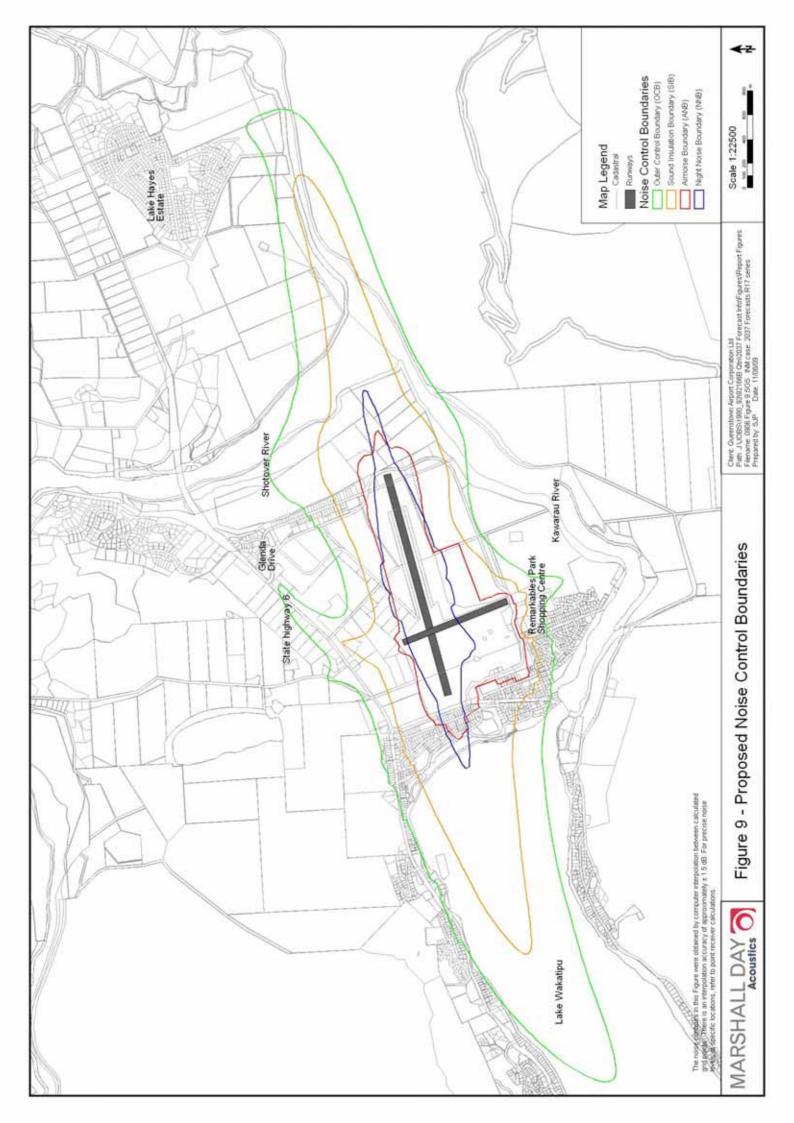


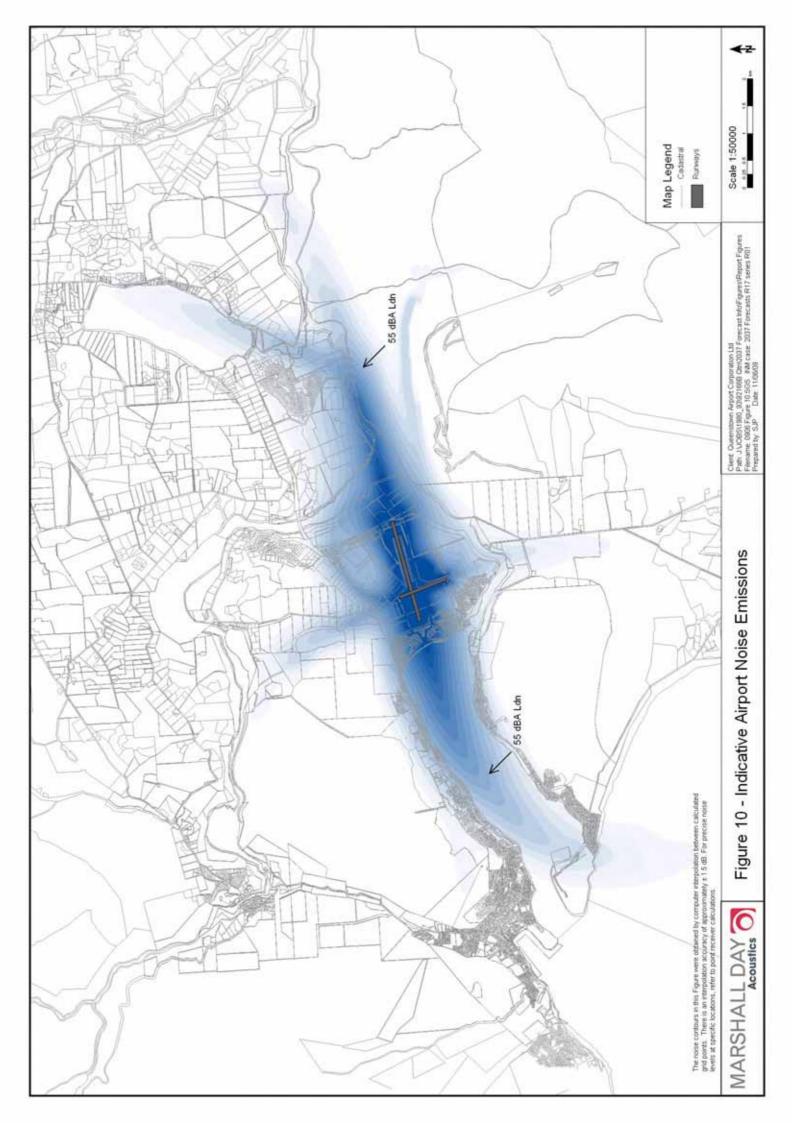














APPENDIX H: GLOSSARY OF TERMINOLOGY

dBA	A measurement of sound level which has its frequency characteristics modified by a filter (A-weighted) so as to more closely approximate the frequency bias of the human ear.
L_{eq}	The time averaged sound level (on a log/energy basis) over the measurement period (normally A-weighted).
L _{dn}	The day-night sound level which is calculated from the 24 hour $L_{\rm eq}$ with a 10 dBA penalty applied to the night-time (2200–0700 hours) $L_{\rm eq}$ (normally A-weighted).
L ₉₅	The sound level which is equalled or exceeded for 95% of the measurement period. L_{95} is an indicator of the mean minimum noise level and is used in New Zealand as the descriptor for background noise (normally A-weighted).
L ₁₀	The sound level which is equalled or exceeded for 10% of the measurement period. L_{10} is an indicator of the mean maximum noise level and is used in New Zealand as the descriptor for intrusive noise (normally A-weighted).
L _{max}	The maximum sound level recorded during the measurement period (normally A-weighted).
SEL	The sound level of one second duration which has the same amount of energy as the actual noise event measured.
Noise	A sound that is unwanted by, or distracting to, the receiver.
Ambient Noise	Ambient Noise is the all-encompassing noise associated with any given environment and is usually a composite of sounds from many sources near and far.
NZS 6801	New Zealand Standard NZS 6801:1991 "Measurement of Sound"
NZS 6802	New Zealand Standard NZS 6802:1991 "Assessment of Environmental Sound".
NZS 6805	New Zealand Standard NZS 6805:1992 "Airport Noise Management and Land Use Planning"
NZS 6807	New Zealand Standard NZS 6807:1994 "Noise Management and Land Use Planning for Helicopter Landing Areas"