BEFORE THE ENVIRONMENT COURT

Decision No. [2017] NZEnvCOS\

IN THE MATTER

of the Resource Management Act 1991

AND

of an appeal under clause 14 of Schedule 1

to the Act

BETWEEN

ROYAL FOREST & BIRD PROTECTION

SOCIETY OF NEW ZEALAND

INCORPORATED

(ENV-2016-AKL-000014)

Appellant

AND

WHAKATĀNE DISTRICT COUNCIL

Respondent

Court:

Environment Judge DA Kirkpatrick

Environment Commissioner RM Dunlop Environment Commissioner WR Howie

Hearing:

At Whakatane on 9 March 2017

Respondent's submissions in reply filed on 24 March 2017

Appearances:

S Gepp for Royal Forest & Bird Protection Society Inc

D Riley for Whakatane District Council

Date of Decision:

6 April 2017

Date of Issue:

6 April 2017

DECISION OF THE ENVIRONMENT COURT

A: The appeal is refused.

B: The provisions of the proposed Whakatāne District Plan are amended in the terms set out in **Attachments A and B** to this decision.

C: There is no order as to costs.



REASONS

Introduction


- [1] The review of the Whakatāne District Plan, notified on 28 June 2013, has now progressed to the point where the only remaining issue to be resolved is the status or classification of the activity of harvesting of mānuka and kānuka in Significant Indigenous Biodiversity Sites (SIBS) listed in the schedules to Chapter 15 Indigenous Biodiversity.
- [2] The relevant decisions of the Whakatāne District Council (**the Council**) on submissions were that such harvesting should be a restricted discretionary activity in SIBS listed in Rule 15.7.1 Schedule A (Coastal and Wetland Sites) and a permitted activity in SIBS listed in Rule 15.7.3 Schedule C (Te Urewera-Whirinaki Sites).
- [3] The appellant, Royal Forest & Bird Protection Society Inc (**the Society**) seeks in its appeal that such harvesting be a non-complying activity in SIBS in Schedule A and a restricted discretionary activity in SIBS in Schedule C.
- [4] The parties agree that such harvesting should be a restricted discretionary activity in SIBS listed in Rule 15.7.2 Schedule B (Foothills).

Background

[5] As notified, the proposed Whakatāne District Plan included Rule 15.2.1.1(9) stating the activity status for the following activity:

	Activity Status	Schedule A	Schedule B	Schedule C
9.	Harvesting of mānuka and kānuka, excluding any kānuka in the Rural Coastal Zone, for commercial use provided that; a. an area equal to that harvested annually is replanted in the same year in the same or similar indigenous species or allowed to naturally regenerate; b. that no more that 10% of the Significant Indigenous Biodiversity Site is harvested in any one year; and c. that a sustainable management plan verifying the above is submitted to Council.	RD	С	Р

The Society, in its submissions on the proposed District Plan in relation to this



activity, submitted that there should be no permitted or controlled harvesting of mānuka and kānuka within scheduled SIBS, that the replanting conditions were not enforceable and that the ten per cent per year threshold was unsustainable. It sought to change the activity status or classifications in this part of the activity table to non-complying for SIBS in Schedule A and to discretionary for SIBS in Schedules B and C.

[7] The Council's decisions on submissions and further submissions on the plan in relation to Chapter 15 – Indigenous Biodiversity said this at paragraph 13.2.9 in relation to activity 9 in Rule 15.2.1:

The committee heard evidence from several submitters including Mr Brosnahan about the status and threshold level for sustainable harvesting of mānuka and kānuka. Forest & Bird and P Fergusson asked for a more restrictive status for commercial harvesting of kānuka and mānuka within SIBS, while DoC requested clarification that the reference to ten per cent in the Rule applied to mānuka and kānuka rather than all indigenous vegetation. Federated Farmers and John Fairbrother for Nikau Farms sought provisions that allow the harvesting in a sustainable way as either a permitted or controlled activity in all SIBS.

The committee notes that the rule is intended to provide for sustainable harvesting of mānuka and kānuka, recognising that in some SIB regenerating mānuka and kānuka can be managed sustainably to enable the economic benefits to be gained from the activity. However, the committee takes particular note that the rule does not apply to vulnerable coastal mānuka and kānuka in the Rural Coastal zone.

The committee notes that commercial extraction of mānuka and kānuka have been managed sustainably for many years as mānuka and kānuka grows relatively fast and can be sustainably harvested while retaining significant values.

The committee agrees with the submission by DoC that clearance of ten per cent of the total area of a SIB could amount to a large amount of clearance in any one year, particularly in the SIB extended over multiple titles and included other vegetation types. To address this issue the amended wording is accepted to clarify that the clearance relates to ten per cent of the total area of mānuka and kānuka as follows:

"Harvesting of mānuka and kānuka excluding any kānuka in the rural coastal zone, for commercial use provided that:

- (a) an area equal to that harvested annually is replanted in the same year in the same or similar indigenous species or allowed to naturally regenerate;
- (b) that no more than ten per cent of the total area of kānuka and mānuka in a scheduled feature Significant Indigenous Biodiversity Site on any site is harvested in any one year; and
- (c) that a sustainable management plan verifying the above is submitted to Council."
- [8] The decision made no change to the activity status in any of the Schedules.
- [9] The Society's appeal against this decision is on the grounds that allowing commercial harvesting of mānuka and kānuka on a concessionary basis does not protect the habitat values of this vegetation type which may contain threatened species, and does not recognise the successional aspect of forest ecology, and that the



conditions are unenforceable. The relief sought in the appeal on this matter was the same as the submission, namely that the activity should be non-complying in Schedule A sites and discretionary in Schedules B and C sites.

[10] The Council and the Society, with other interested parties, participated in mediation of this and many other matters in the Indigenous Biodiversity chapter. The relevant outcomes for the purposes of this appeal were that the description of Activity 9 in (now) Rule 15.2.1.2 (including its requirements, conditions, and permissions) was reworded but the activity status for areas listed in Schedules A and C was not agreed, as follows:

	Activity Status	Schedule A Coastal and Wetlands	Schedule B	Schedule C Te Urewera - Whirinaki
9.	Harvesting of mānuka and kānuka, excluding any kānuka in the Rural Coastal zone, for commercial use provided that: a. an area equal to that harvested annually is replanted in the same year in the same or similar indigenous species or allowed to naturally regenerate; b. the replanted or regenerating area is not subject to any further harvesting operation until at least twenty years has elapsed from the commencement of replanting or regeneration; and bc. no more than 10% of the total area of kānuka and mānuka in a scheduled feature on any site is harvested in any one year; and d. kānuka and mānuka is harvested only from identified areas where kānuka and mānuka represent at least 80% of the vegetation canopy cover; and e. a sustainable management plan verifying the above is submitted to Council.	RD D <u>or</u> NC	€ RD	P <u>or</u> RD

[11] The deletion of condition (c) (as notified) was addressed through mediation by the insertion of a new rule 15.2.6 – *Harvesting of kānuka and mānuka (Rule 15.2.1.2(9))*, which provides:

An initial plan prepared by a suitably qualified professional identifying that the areas to be harvested meet the requirements (in (c) and (d) of 15.2.1.2(9) is submitted to Council prior to the activity being carried out, and two further plans verifying that replanting and/or regeneration is occurring in accordance with (a) and (b) of 15.2.1.2(9) are submitted to Council at five and 15 year intervals after the clearance has occurred.

OF THE

POMMENT COU

Also agreed through this mediation process was that the activity status for sification of such harvesting in SIBS listed in Schedule B should be restricted

discretionary.

[13] The remaining issues for the Society and the focus of the hearing of this appeal are the appropriate activity statuses or classifications for such harvesting as described in Activity 9 in SIBS listed in Schedules A and C.

Relevant planning provisions

[14] It was common ground between the Society and the Council that the following provisions of the operative Bay of Plenty Regional Policy Statement (**RPS**) concerning matters of national importance are relevant to this appeal:

Policy MN 1B: Recognise and provide for matters of national importance

- (a) Identify which natural and physical resources warrant recognition and provision for as matters of national importance under section 6 of the Act using criteria consistent with those contained in Appendix F of this Statement;
- (c) Recognise and provide for the protection of areas of significant indigenous vegetation and habitats of indigenous fauna identified in accordance with (a); ...

Policy MN 2B: Giving particular consideration to protecting significant indigenous habitats and ecosystems

Based on the identification of significant indigenous habitats and ecosystems in accordance with Policy MN 1B:

- (a) Recognise and promote awareness of the life-supporting capacity and the intrinsic values of ecosystems and the importance of protecting significant indigenous biodiversity;
- (b) Ensure that intrinsic values of ecosystems are given particular regards to in resource management decisions and operations;
- (c) Protect the diversity of the region's significant indigenous ecosystems, habitats and species including both representative and unique elements;
- (d) Manage resources in a manner that will ensure recognition of, and provision for, significant indigenous habitats and ecosystems; and
- (e) Recognise indigenous marine, lowland forest, freshwater, wetland and geothermal habitats and ecosystems, in particular, as being underrepresented in the reserves network of the Bay of Plenty.

Policy MN 3B: Using criteria to assess values and relationships in regard to section 6 of the Act

Include in any assessment required under Policy MN 1B, an assessment of: ...

(c) Whether areas of indigenous vegetation and habitats of indigenous fauna are significant, in relation to section 6(c) of the Act, on the extent to which criteria consistent with those in Appendix F set 3: Indigenous vegetation and habitats of indigenous fauna are met;

Policy MN 7B: Using criteria to assist in assessing inappropriate development

Assess, whether subdivision, use and development is inappropriate using criteria consistent with those in Appendix G, for areas considered to warrant protection under section 6 of the Act due to:

(a) Natural character;



- (b) Outstanding natural features and landscapes;
- (c) Significant indigenous vegetation and habitats of indigenous fauna;
- (d) Public access;
- (e) Māori culture and traditions; and
- (f) Historic heritage.

Appendix G - Criteria applicable to Policy MN 7B

Policy MN 7B

Methods 1, 2, 3 and 11

- 1 Character and degree of modification, damage, loss or destruction;
- 2 Duration and frequency of effect (for example long-term or recurring effects);
- 3 Magnitude or scale of effect (for example number of sites affected, spatial distribution, landscape context);
- 4 Irreversibility of effect (for example loss of unique or rare features, limited opportunity for remediation, the costs and technical feasibility of remediation or mitigation);
- Resilience of heritage value or place to change (for example ability of feature to assimilate change, vulnerability of feature to external effects);
- 6 Opportunities to remedy or mitigate pre-existing or potential adverse effects (for example restoration, enhancement), where avoidance is not practicable;
- 7 Probability of effect (for example likelihood of unforeseen effects, ability to take precautionary approach);
- 8 Cumulative effects (for example loss of multiple locally significant features).

Policy MN 8B: Managing effects of subdivision, use and development

Avoid and, where avoidance is not practicable, remedy or mitigate any adverse effects of subdivision, use and development on matters of national importance assessed in accordance with Policy MN 1B as warranting protection under section 6 of the Act.

- [15] The proposed District Plan, as amended by decisions on submissions, is now past the point where any of its provisions (other than those which are the subject of this appeal) can be changed. We therefore treat the proposed provisions as having greater weight than any provisions in the operative District Plan.
- [16] The following strategic provisions of the proposed District Plan were agreed to be relevant:

Strategic objective 7 (Our special places - Māori and iwi):

Subdivision, use and development are managed so that tangata whenua, including kaitiaki maintain and enhance their culture, traditions, economy and society.

Strategic objective 8 (Our special places):

The natural, cultural and heritage resources that contribute to the character of the district are identified, retained and protected from inappropriate subdivision, use and development.

Policy 2

To recognise the contribution that natural character, landscapes, biodiversity and heritage resources make to the social, cultural and economic wellbeing of people; and to provide for the maintenance



and enhancement of those resources in resource management decisions.

[17] The following objectives and policies of chapter 15 of the proposed District Plan on Indigenous Biodiversity¹ were agreed to be relevant:

Objective IB1: Maintenance of the full range of the district's indigenous habitats and ecosystems, including through restoration and enhancement.

Policy 2 To recognise sustainable land management practices and cooperative industry arrangements that reflect the principles of stewardship and kaitiākitanga, and to take into account the range of alternative methods in the maintenance and protection of indigenous biodiversity, including Tasman Forest Accord, NZFOA Forest Accord, lwi Management Plans, Bay of Plenty Regional Council biodiversity management plans and protective covenants with the QEII Trust and Nga Whenua Rāhui.

Objective IB2: Areas of indigenous vegetation and habitats of indigenous fauna identified as significant in Schedules 15.7.1, 15.7.2 and 15.7.3 are protected.

- Policy 1(b): To ensure that subdivision, use and development, is undertaken in a manner that protects scheduled significant indigenous biodiversity sites by: ...
 - (b) outside the coastal environment, avoiding and where avoidance is not practicable, remedying or mitigating adverse effects including the loss, fragmentation or degradation of those sites and the cumulative effects on ecosystems.
- **Policy 5:** To provide for the sustainable use of indigenous vegetation including scheduled significant indigenous biodiversity sites where the adverse effects of this use are minor.
- [18] Section 15.4 of the proposed District Plan sets out the assessment criteria for restricted discretionary activities and Rule 15.4.4 provides:
 - 15.4.4 Harvesting of kānuka and mānuka where restricted discretionary activity status is due to grazing during regeneration in Schedule C sites (Rule 15.2.1.2(9))
 - 15.4.4.1 Council shall restrict its discretion to:
 - a. Timing to enhance the regeneration or establishment of mānuka and kānuka;
 - b. Stock type:

THE

- c. Grazing intensity;
- d. Stock containment methods; and
- e. Potential adverse effects on water bodies within the property.

[19] In relation to activities which are classified as discretionary or non-complying, the relevant assessment criteria are set out in section 3.7 in Chapter 3 of the proposed District Plan. The introductory paragraph of this section states that the criteria are a guide to the matters that the Council can have regard to when assessing an application, but that they do not restrict the Council's discretionary powers under s 104(1)(a) of the Act to consider any actual or potential effects on the environment of allowing the

As amended by a consent order dated 5 October 2016 in this proceeding and other related appeals.

activity.

[20] Section 3.7.13 sets out the criteria in respect of indigenous biodiversity effects as follows:

3.7.13.1 Council shall have regard to;

- a. any adverse effect on ecosystems including;
 - i. coastal ecosystems;
 - ii. estuarine margins;
 - iii. rivers and streams, wetlands and their margins;
 - iv. habitats of indigenous fauna or flora;
 - v. the cumulative effects of the activity on habitat of **indigenous vegetation** and fauna;
 - vi. the degree to which the activity will result in the fragmentation of indigenous habitat and adversely impact on the sustainability of remaining vegetation;
 - vii. the impact on ecological linkages and connectivity between significant natural areas;
 - viii. the degree to which the effects are reversible and the resilience of the feature to change;
 - ix. the long-term sustainability of an affected coastal **ecosystem**, waterway, estuarine margin, wetlands and their margins, indigenous vegetation or habitat;
 - x. the indigenous vegetation to be retained and the degree to which the proposal will protect, restore or enhance indigenous vegetation and the net ecological gain as a consequence of the activity; and
 - xi. the means to protect fish habitats by maintaining riparian vegetation;
- b. the effect on Significant Biodiversity areas identified in Appendix 15.7.1, 15.7.2 and 15.7.3, or other sites considered significant according to criteria in the Bay of Plenty Regional Policy Statement;
- the location of buildings, structures and services (such as accessways) in relation to how that may adversely affect ecological features;
- specifically, the management of existing kānuka stands in the Rural Coastal Zone, and means of restoring or rehabilitating this regionally significant feature;
- e. whether there is a reasonable alternative siting for the proposed activity or any alternative subdivision layout that will avoid, remedy or mitigate a significant adverse effect on the environment;
- f. location of the activity relative to any indigenous area and its vulnerability to the pest species; method of containing the pest plant or animal; other barriers to the spread of the plant or animal pest; method of identifying animals (for example, branding); method of dealing with escapes;
- g. plant and animal pest management;
- h. the means to manage the adverse effects of pets, for example, cats, dogs, ferrets and rabbits on wildlife and vegetation;
- i. whether there will be adverse effects on ecosystems, including effects that;



- i. may deplete the abundance, diversity or distribution of native species;
 or
- ii. disrupt natural successional processes; or
- iii. disrupt the long term ecological sustainability of Significant Biodiversity sites, including through increased fragmentation and vulnerability to pests; or
- iv. obstruct the recovery of native species and the reversal of extinction trends, or the restoration of representative native biodiversity within an ecological district, ecological region, or nationally, or
- v. reduce representative biological values within an ecological district, ecological region, or nationally, or
- vi. reduce the area, or degrade the habitat value of an area set aside by statute or covenant for the protection and preservation of native species and their habitat, or
- vii. degrade landscape values provided by native vegetation, or
- viii. degrade soil or water values protected by native vegetation, or
- ix. degrade a freshwater fishery, or
- x. degrade aquatic ecosystems.
- j. the degree of clearance in relation to the area retained or protected property.

The evidence

- [21] Mr Shaw, an expert ecologist called by the Council, has extensive knowledge of the natural environment in the district. He gave essentially unchallenged evidence of primary facts about the circumstances in which mānuka and kānuka are present in the district as follows:
 - (a) The three types of scheduled SIBS in Chapter 15 of the proposed Plan and the table in Rule 15.2.1.2 have been identified based on Land Environment New Zealand Classifications.
 - (b) There are six sites listed in Schedule A containing kānuka forest (that is, where more than 80 per cent of the cover consists of kānuka) and one further site of mixed kānuka-kamahi forest that could potentially contain more than 80 per cent cover in kānuka. They are located in the Te Teko, Taneātua and Ōtānewainuku Ecological Districts. They are smaller in size than the sites in Schedules B and C and are located in much modified environments.
 - (c) The sites listed in Schedule C are much larger and fall largely within the Whirinaki, Ikawhenua and Waimana Ecological Districts with some also present in the Taneātua and Waioeka Ecological Districts. Large



proportions of these districts, other than Taneātua, have a cover of indigenous vegetation: from Waimana at 98 per cent to Whirinaki at 78 per cent. Most of these districts also have very high levels of formal protection as reserves under the Reserves Act or by way of covenants, of the order of 76-89 per cent.

- (d) Commercial harvesting of kānuka for firewood is a longstanding (over many decades) activity in various parts of Whakatāne district. Typically, trees are harvested and the areas are left to regenerate naturally, often in the presence of grazing. Currently, most of this activity occurs on sites listed in Schedule B, with little or none presently occurring on sites listed in Schedules A and C.
- (e) The areas in Schedule C with significant extensive kānuka dominant forest which are unprotected either as reserves or by way of covenants are all physically inaccessible and therefore are not subject to harvesting.
- (f) The value of mānuka as firewood appears to be diminishing, with much higher values being placed on it for the harvesting of foliage for use in skin and hair care products and as a resource for bee keeping and honey production.
- [22] Against this factual background, Mr Shaw expressed the following principal opinions:
 - (a) The small size and limited number of the sites listed in Schedule A means that assessment of the effects of harvesting in these areas can be done effectively.
 - (b) An activity status of discretionary is sufficient in the Schedule A areas, given the clear requirements in the objectives, policies and assessment criteria for promoting sustainable management in terms of the conditions on the activity for regeneration and the scope of the general discretion to decline consent.
 - (c) While the sites listed in Schedule C are substantially larger, other methods of protection and limited accessibility means that including rules in the plan to require resource consents to be obtained for harvesting in these areas would be of little benefit.



- [23] The Council also called Mr McGhie, its principal planner, to outline the Council's planning approach. Mr McGhie relied on the evidence of Mr Shaw as the basis for his planning assessment. Mr McGhie also outlined the views that had been expressed to the Council by Māori, who own much of the land in the areas where the Schedule C sites are located, during consultation and the submission process.
- [24] Mr McGhie characterized the issue before the Court as one of balancing the protection of indigenous biodiversity with management responses that would be appropriate to each type of SIBS. In that regard, he observed that the Council had originally proposed only two types of SIBS, but had created Schedule C for two main reasons:
 - (i) Māori had objected to large tracts of land being controlled in ways that would unnecessarily restrict their development opportunities; and
 - (ii) the list in Schedule B would otherwise have consisted of sites varying significantly in size.
- [25] Mr McGhie set out in his statement of evidence numerous amendments that had been made to Rule 15.2.1.2(9) and in other plan provisions through the process of mediation as summarised above. As well as the Rules referred to earlier in this decision, he also explained that a new definition of "naturally regenerate" had been inserted in chapter 21 of the proposed Plan and that the definition of "indigenous vegetation" had been amended to ensure that regenerated kānuka or mānuka was not covered by the exclusion for vegetation established for commercial purposes. These amendments were not in issue before us.
- [26] Mr McGhie also set out his analysis of the activity rule in terms of s 32 of the Act and in the context of the relevant objectives and policies of the Regional Policy Statement and the proposed District Plan. In his opinion, a non-complying activity status for harvesting in Schedule A sites would be out of proportion with those objectives and policies given the degree of protection that the rule has been drafted to provide and the extent to which the process of considering an application for resource consent should include an assessment of sustainable practice to address the relevant assessment criteria in section 3.7.13 of the proposed District Plan. Given those considerations, he opined that a discretionary status was more appropriate.
- [27] In relation to a permitted activity status for the Schedule C sites, he also expressed the opinion that this would be consistent with the relevant objectives and



policies and would better address landowner concerns, subject to a restricted discretionary activity status applying where grazing is proposed during the natural regeneration phase.

[28] The Society called Ms Myers as an expert ecologist. In her evidence, Ms Myers set out the ecological context for the harvesting of mānuka and kānuka. She noted the extent of ongoing loss of indigenous biodiversity nationally and emphasised the ecological values of kānuka and mānuka forest in Whakatāne District and, especially, the national importance of Te Urewera for its range of ecological diversity. She stressed the successional role of kānuka and mānuka and the benefits that these species provide in the form of buffers for other forest species and corridor functions between stands of bush and forest. She noted that there was a lack of specific survey information to enable the extent of harvesting and regeneration to be quantified.

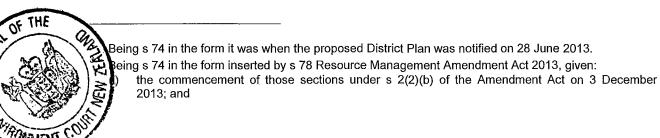
[29] In her opinion, rules for vegetation clearance should be based on the ecological values of that vegetation, as the degree of threat to an ecosystem may be unknown or can change over time. On that basis, she expressed the opinion that harvesting in areas listed in Schedule A should be non-complying because those areas are small and vulnerable and that resource consent as a restricted discretionary activity should be required for harvesting in sites in Schedule C in order to provide a basis for understanding the extent of that activity and its effects.

[30] Ms Myers agreed with the changes to these plan provisions that had been achieved through mediation.

Relevant considerations for a district plan

[31] Under s 290 of the Act, the Court has the same power, duty, and discretion in respect of a decision appealed against as the person against whose decision the appeal is brought. We must accordingly proceed to consider the issues on appeal on the same statutory basis as they were considered by the Council.

[32] The Council was required to prepare its the proposed District Plan in accordance with ss 74 and 75 of the Act,² and the Court must now consider the provisions still in issue in this appeal under those sections.³ Those sections now



relevantly provide:

74 Matters to be considered by territorial authority

- (1) A territorial authority must prepare and change its district plan in accordance with—
 - (a) its functions under section 31; and
 - (b) the provisions of Part 2; and ...
 - (d) its obligation (if any) to prepare an evaluation report in accordance with section 32; and
 - (e) its obligation to have particular regard to an evaluation report prepared in accordance with section 32: ...
- (2) In addition to the requirements of section 75(3) and (4), when preparing or changing a district plan, a territorial authority shall have regard to— ...
 - (b) any-
 - (i) management plans and strategies prepared under other Acts; ...
- (2A)A territorial authority, when preparing or changing a district plan, must take into account any relevant planning document recognised by an iwi authority and lodged with the territorial authority, to the extent that its content has a bearing on the resource management issues of the district. ...

75 Contents of district plans

- (3) A district plan must give effect to-...
 - (c) any regional policy statement.
- [33] The Council plainly has a function of the control of any actual or potential effects of the use, development, or protection of land, including for the purpose of the maintenance of indigenous biological diversity under s 31(1)(b)(iii).
- [34] In relation to the consideration of Part 2 of the Act, counsel for the Council referred us to the Court's decision in *Appealing Wanaka Inc v Queenstown-Lakes District Council*⁴ and submitted that because the relevant objectives and policies of the proposed Plan for indigenous biodiversity are beyond challenge, there is no need to look past them to Part 2 of the Act.
- [35] That decision is based on the reasoning of the Supreme Court in *Environmental Defence Society v NZ King Salmon*.⁵ The Supreme Court held that there is a hierarchy of statutory planning instruments under the Act in order to achieve the purpose of the Act. The purpose of these instruments is to give substance to the principles in Part 2 of the Act. Where an instrument has been prepared to give effect to a higher instrument,

 ⁽ii) there appears to be no transitional provision in the Amendment Act which would require the application of s 74 of the Act as it stood when the proposed District Plan was notified.
 Appealing Wanaka Inc v Queenstown Lakes District Council [2015] NZEnvC 139.
 Environmental Defence Society v NZ King Salmon [2014] NZSC 38; [2014] 1 NZLR 593; [2014] NZRMA 195; (2014) 17 ELRNZ 442.



there is no need to refer back to that higher instrument, or to Part 2 of the Act, to interpret and apply the lower instrument unless there was a challenge based on invalidity, incompleteness or uncertainty in relation to the lower instrument.⁶

[36] In the present case, there is no issue before us of invalidity, incompleteness or uncertainty in the relevant objectives and policies of the proposed District Plan. Accordingly, our consideration of the most appropriate activity status for the harvesting or mānuka and kānuka in SIBS listed in Schedules A and C to the District Plan should be in terms of those relevant objectives and policies.

[37] We address matters concerning the obligation to prepare and have particular regard to an evaluation report in accordance with s 32 of the Act under a separate heading below.

[38] In relation to management plans and strategies prepared under other Acts, Counsel for the Council referred us to Te Urewera Act 2014. The purpose of that Act is.⁷

... to establish and preserve in perpetuity a legal identity and protected status for Te Urewera for its intrinsic worth, its distinctive natural and cultural values, the integrity of those values, and for its national importance, and in particular to—

- (a) strengthen and maintain the connection between Tūhoe and Te Urewera; and
- (b) preserve as far as possible the natural features and beauty of Te Urewera, the integrity of its indigenous ecological systems and biodiversity, and its historical and cultural heritage; and
- (c) provide for Te Urewera as a place for public use and enjoyment, for recreation, learning, and spiritual reflection, and as an inspiration for all.

[39] The principles for achieving that purpose are:8

- (1) In achieving the purpose of this Act, all persons performing functions and exercising powers under this Act must act so that, as far as possible,—
 - (a) Te Urewera is preserved in its natural state:
 - (b) the indigenous ecological systems and biodiversity of Te Urewera are preserved, and introduced plants and animals are exterminated:
 - (c) Tūhoetanga, which gives expression to Te Urewera, is valued and respected:
 - (d) the relationship of other iwi and hapū with parts of Te Urewera is recognised, valued, and respected:
 - (e) the historical and cultural heritage of Te Urewera is preserved:
 - (f) the value of Te Urewera for soil, water, and forest conservation is

Te Urewera Act 2014, s 5.



⁶ Ibid at [85] and [88].

Te Urewera Act 2014, s 4.

maintained:

- (g) the contribution that Te Urewera can make to conservation nationally is recognised.
- (2) In achieving the purpose of this Act, all persons performing functions and exercising powers under this Act must act so that the public has freedom of entry and access to Te Urewera, subject to any conditions and restrictions that may be necessary to achieve the purpose of this Act or for public safety.
- [40] This Act declares Te Urewera to be a legal entity and establishes a board for its governance and management. That board is under an obligation to prepare a management plan to identify how the purpose of the Act is to be achieved and to set objectives and policies for Te Urewera, but we understand that such a plan has not yet been prepared.
- [41] We were also referred to an integrated planning protocol between Tuhoe Te Uru Taumatua, the Council and other local authorities in which Te Urewera is situated, but that is not a statutory document and did not appear to contain any objectives or policies.
- [42] We have set out above the policies of the RPS of most relevance to this appeal.

Evaluation under section 32 of the Act

- [43] The necessary evaluation of a proposed rule under s 32 of the Act⁹ involves an examination, to a level of detail that corresponds to the scale and significance of any anticipated effects, of whether the rule is the most appropriate way to achieve the objectives of the Plan by:
 - (a) identifying other reasonably practicable options for achieving those objectives;
 - (b) assessing the efficiency and effectiveness of the rule in achieving those objectives, including:
 - i) identifying, assessing and, if practicable, quantifying the benefits and

⁽iii) the last day for making further submissions on the proposed District Plan being 19 December 2013.



Being s 32 in the form inserted by s 70 Resource Management Amendment Act 2013, given:

the commencement of those sections under s 2(2)(b) of the Amendment Act on 3 December 2013;

⁽ii) the transitional provision in cl 2 of Schedule 2 to the Amendment Act (inserting a new Schedule 12 in the principal Act) which requires the further evaluation under s 32 to be undertaken as if s 70 of the Amendment Act had not come into force only if it came into force on or after the last day for making further submissions on the proposed District Plan; and

- costs of all the effects that are anticipated to be provided or reduced from the implementation of the rule; and
- ii) assessing the risk of acting or not acting if there is uncertain or insufficient information; and
- (c) summarising the reasons for deciding on that rule.
- [44] Section 32 of the Act has been through several amendments since the Act first came into force. It is not necessary to rehearse the whole evolution of the section for the purposes of this case, but in light of the focus of this appeal and the wording of the relevant objectives and policies of the proposed District Plan it is appropriate to address one particular aspect of s 32 which has recently been inserted.
- [45] The requirement to identify other means or options for achieving the purpose of the Act and the objectives of the plan which is being evaluated has been a central element of s 32 of the Act in all its versions. The current version appears to be the first time that the options have been qualified by the words *reasonably practicable*. The potential importance of this qualification is emphasised in this case given the centrality of Policy MN 8B in the RPS and Policy IB2(1)(b) in the proposed District Plan in argument before us and their wording which calls for consideration of whether avoiding adverse effects on significant indigenous vegetation and SIBS is or is not "practicable."
- [46] Neither the word "practicable" nor the phrase "reasonably practicable" is defined in the Act. There is a definition of "best practicable option" in s 2 where it is defined to mean, unless the context otherwise requires:

in relation to a discharge of a contaminant or an emission of noise, means the best method for preventing or minimising the adverse effects on the environment having regard, among other things, to—

- (a) the nature of the discharge or emission and the sensitivity of the receiving environment to adverse effects; and
- (b) the financial implications, and the effects on the environment, of that option when compared with other options; and
- (c) the current state of technical knowledge and the likelihood that the option can be successfully applied.

[47] While acknowledging that this case is not concerned with the discharge of a contaminant or the emission of noise, we consider that this definition is helpful in understanding what the word "practicable" may mean in the context of the Act and how the practicability of an option should be analysed.

[48] The word "reasonably" is often used to qualify other words both in legislation and in case law. It has been held in relation to the predecessor provision to s 6(a) of the Act that it may be an implied qualification of the word "necessary." Similarly in relation to s 341(2)(a) of the Act, the same qualification has been implied on the basis that it is unlikely that the legislature envisaged the unreasonable. In the context of an earlier version of s 171(1)(c) of the Act, it has been held to allow some tolerance to the meaning of "necessary" as falling between expedient or desirable on the one hand and essential on the other. There does not appear to be any reason why it should be interpreted differently when used (whether expressly or by implication) in the phrase "reasonably practicable."

[49] Examining other legislation which may be of assistance in this context, we also note that there is a definition of "reasonably practicable" in the Health and Safety at Work Act 2015, as follows:

In this Act, unless the context otherwise requires, reasonably practicable, in relation to a duty of a PCBU set out in subpart 2 of Part 2, means that which is, or was, at a particular time, reasonably able to be done in relation to ensuring health and safety, taking into account and weighing up all relevant matters, including—

- (a) the likelihood of the hazard or the risk concerned occurring; and
- (b) the degree of harm that might result from the hazard or risk; and
- (c) what the person concerned knows, or ought reasonably to know, about—
 - (i) the hazard or risk; and
 - (ii) ways of eliminating or minimising the risk; and
- (d) the availability and suitability of ways to eliminate or minimise the risk; and
- (e) after assessing the extent of the risk and the available ways of eliminating or minimising the risk, the cost associated with available ways of eliminating or minimising the risk, including whether the cost is grossly disproportionate to the risk.

[50] Similar definitions are to be found in other legislation concerned with matters of health and safety and the protection of property, including in s 2 Electricity Act 1992, s 2 Gas Act 1992, s 69H Health Act 1956 and s 5 Railways Act 2005. The phrase is also used in many statutes without definition.

[51] These legislative examples are, perhaps unsurprisingly, consistent with wellestablished case law interpreting the meaning of "reasonably practicable." It has been

Augle v Cowie [1998] 1 NZLR 104 at 109-110; [1997] NZRMA 395 at 400-401; (1997) 3 ELRNZ 261 at 86 (HC).

Bungalo Holdings Ltd v North Shore City Council A137/2002 at [94].



Environmental Defence Society Inc v Mangonui County Council [1989] 3 NZLR 257 at 260; (1989) 13 NZTPA 197 at 203 (CA) per Cooke P in relation to s 3(c) of the Town and Country Planning Act 1977, citing Carlton & United Breweries Ltd v Minister of Customs [1986] 1 NZLR 423, 430; and Commissioner of Stamp Duties v International Packers Ltd and Delsintco Ltd [1954] NZLR 25, 54.

held that the phrase is a narrower term than "physically possible" and implies a computation of the quantum of risk against the measures involved in averting the risk (in money, time or trouble), so that if there is a gross disproportion between them, then extensive measures are not required to meet an insignificant risk. 13 Where lives may be at stake, a practicable precaution should not lightly be considered unreasonable, but if the risk is a very rare one and the trouble and expense involved in precautions against it would be considerable but would not afford anything like complete protection, then adoption of such precautions could have the disadvantage of giving a false sense of security.14 "Practicable" has been held to mean "possible to be accomplished with known means or resources" and synonymous with "feasible," being more than merely a possibility and including consideration of the context of the proceeding, the costs involved and other matters of practical convenience. 15 Conversely, "not reasonably practicable" should not be equated with "virtually impossible" as the obligation to do something which is "reasonably practicable" is not absolute, but is an objective test which must be considered in relation to the purpose of the requirement and the problems involved in complying with it, such that a weighing exercise is involved with the weight of the considerations varying according to the circumstances; where human safety is involved, factors impinging on that must be given appropriate weight. 16

[52] While acknowledging that this case is not governed by any of those other Acts referred to and that the case law summarised above was decided under other legislation, nonetheless we consider the approach consistently taken in other legislation and by other Courts to the assessment of the correct approach to or the boundaries of what is "practicable" in relation to a duty to ensure the health and safety of people and the protection of property could be analogous to the approach which may be taken to protecting, or otherwise dealing with adverse effects on, the environment under the Resource Management Act 1991.

[53] We consider that these statutory provisions and cases together illustrate a consistent approach to the meaning of "reasonably practicable" which we respectfully adopt in this case in considering the options before us. We accordingly proceed to consider RPS Policy MN 8B and District Plan Policy IB2(1)(b) and identify reasonably practicable options for achieving the objectives of the proposed District Plan by examining the options having regard to, among other things:

Auckland City Council v NZ Fire Service & anor [1996] 1 NZLR 330 (HC).



Edwards v National Coal Board [1949] 1 KB 704; [1949] 1 All ER 743 (EWCA).

Marshall v Gotham Co Ltd [1954] AC 360; [1954] 1 All ER 937 (UKHL).

¹⁵ Union Steam Ship Co of NZ Ltd v Wenlock [1959] 1 NZLR 173 (CA).

- i) The nature of the activity and its effects;
- ii) The sensitivity of the environment to adverse effects generally and to the identified effects of the activity in particular;
- iii) The likelihood of adverse effects occurring;
- iv) The financial implications and other effects on the environment of the option compared to other options;
- v) The current state of knowledge of the activity, its effects, the likelihood of adverse effects and the availability of suitable ways to avoid or mitigate those effects;
- vi) The likelihood of success of the option; and
- vii) An allowance of some tolerance in such considerations.

The extent to which adverse effects must be avoided

[54] A further consideration arising from the centrality of RPS Policy MN 8B and District Plan Policy IB2(1)(b) in the argument is the need expressed in those policies to avoid adverse effects on significant indigenous vegetation and scheduled SIBS or, where avoidance is not practicable, to remedy or mitigate adverse effects.

The most obvious meaning of "avoid" in the context of the Act and in policy statements under it, as held by the Supreme Court in *Environmental Defence Society v NZ King Salmon*,¹⁷ is "not allow" or "prevent the occurrence of." The Supreme Court then goes on to explore the contexts in which the word is used and, in particular, the importance of its meaning when used with the word "inappropriate" in relation to subdivision, use and development. That exploration is principally in the context of s 6(a) and (b) of the Act and against the framework of the New Zealand Coastal Policy Statement. It is clear, however, that the approach of the Supreme Court is equally applicable in other contexts where the extent of avoidance called for by a policy is to be considered.¹⁸

See for example *R J Davidson Family Trust v Marlborough DC* [2017] NZHC 52 at [61]-[93] where the Supreme Court's approach in relation to a proposed plan change was held to be a lawful consideration in relation to an application for resource consents.



Environmental Defence Society v NZ King Salmon [2014] NZSC 38; [2014] 1 NZLR 593; [2014] NZRMA 195; (2014) 17 ELRNZ 442 at [92]-[97].
 See for example R J Davidson Family Trust v Marlborough DC [2017] NZHC 52 at [61]-[93] where the

[56] Certainly, in relation to this case which involves a plan review and proposed provisions intended to recognise and provide for the protection of areas of significant indigenous vegetation as required by s 6(c) of that Act, it was common ground that the approach of the Supreme Court was applicable.

[57] The consideration of context is, as it usually is, ¹⁹ an essential part of the interpretation and application of policy provisions. It is generally insufficient to refer to the presence of the word "avoid" as a conclusion in itself: a policy to avoid adverse effects of activities on the environment, without any greater particularity, could be said to be a basis for not allowing any activity at all. As the Court of Appeal recently observed in *Man o'War Station Ltd v Auckland Council*, ²⁰ much turns on what is sought to be protected.

[58] We bear this guidance respectfully in mind in considering not just whether the SIBS listed in Schedules A and C to Chapter 15 of the proposed District Plan should be protected, but the extent of such protection and the manner in which such protection is intended to be achieved.

[59] In considering what rule may be the *most appropriate* in the context of the evaluation under s 32 of the Act, we consider that notwithstanding the amendments that have been made to that section in the meantime, the presumptively correct approach remains as expressed in *Wakatipu Environmental Society Inc v Queenstown Lakes District Council*:²¹ that where the purpose of the Act and the objectives of the Plan can be met by a less restrictive regime then that regime should be adopted. Such an approach reflects the requirement in s 32(1)(b)(ii) to examine the efficiency of the provision by identifying, assessing and, if practicable, quantifying all of the benefits and costs anticipated from its implementation. It also promotes the purpose of the Act by enabling people to provide for their well-being while addressing the effects of their activities.

Classes, categories or status of activities

[60] The power to categorise activities into one of six classes and to make rules and specify conditions for each class is conferred by s 77A of the Act. The six classes of

Wakatipu Environmental Society Inc v Queenstown Lakes District Council Decision C153/2004 at [56].



⁹ R (Daly) v Secretary of State for the Home Department [2001] 2 WLR 1622 (UKHL), 1636 per Lord Steyn; referred to in McGuire v Hastings DC [2001] NZRMA 557 (PC) at [9] per Lord Cooke.

Man o'War Station Ltd v Auckland Council [2017] NZCA 24 at [65] as part of discussion in [59]-[66] and [70]-[73].

activities are listed in s 77A(2) and described in s 87A. The class of an activity is often referred to as its "activity status." ²²

- [61] The six classes may be seen as a spectrum of control from *permitted* through to *prohibited* in a progression of increasing levels of constraint:
 - (i) a permitted activity requires no resource consent and may be undertaken as of right if it complies with the requirements, conditions and permissions, if any, specified in the Act, regulations or relevant plan;
 - (ii) a controlled activity requires a resource consent but that consent must (with limited exceptions) be granted and may be subject to conditions within the scope of control specified in the relevant plan or national environmental standard;
 - (iii) a restricted discretionary activity requires a resource consent but the consent authority's power to decline an application for such an activity or to grant consent and impose conditions is restricted to the matters specified for that purpose in the plan or national environmental standard;
 - (iv) a discretionary activity requires a resource consent and the consent authority's discretion to decline consent or to grant consent with or without conditions is, within the scope of the Act itself, unlimited;
 - (v) a non-complying activity must be assessed against the threshold tests in s 104D of the Act and may be granted only if it passes one of those threshold tests; and
 - (vi) a prohibited activity is one for which no application for resource consent may be made.
- [62] Counsel for the Council referred us to well-known decisions in *New Zealand Mineral Industry Association v Thames-Coromandel District Council*²³ and *Mighty River Power Limited v Porirua District Council*²⁴ in support of her argument that the harvesting of trees from sites listed in Schedule A should be discretionary rather than non-

CAVIRONNIEM 22

The phrase "activity status" appears only in s 149G of the Act, inserted on 1 October 2009, but the usage among practitioners is considerably older than that.

New Zealand Mineral Industry Association v Thames-Coromandel District Council (2005) 11 ELRNZ 105.

Mighty River Power Limited v Porirua District Council [2012] NZEnvC 213.

complying. She did acknowledge, however, in response to a question from the Court that the statements in those decisions on which she relied were conditioned by the factual circumstances before the Court in those two cases. We consider that acknowledgement to be properly made and, with respect to those decisions and others of a similar nature, we think that caution must be exercised in applying the reasoning in those decisions to other cases. Without doubting the correctness of the statements in the context of the cases in which they were made, the complexity of plan making means that the classification of activities in other circumstances is likely to require specific analysis of the effects of the activity against the particular objectives and policies which relate to the activity being assessed.

[63] It is important to note that the statutory framework for the classification of activities contains no provisions which address the application of these categories or classes to any particular activities or in terms of the nature of the effects of any activity. Instead, the scheme of the Act is that the categorization or classification of an activity is to be done by rules under s 77A. Such rules, like all others in a district plan, must be examined and assessed in accordance with the requirements of s 32 of the Act and consistent with the requirement under s 76(3) of the Act to have regard to the actual or potential effect on the environment of the activity under consideration including, in particular, any adverse effect.

Evaluating the most appropriate activity status

[64] In terms of achieving the objectives of the proposed District Plan, both parties pointed to Objective IB2 as being the most relevant:

Objective IB2: Areas of indigenous vegetation and habitats of indigenous fauna identified as significant in Schedules 15.7.1, 15.7.2 and 15.7.3 are protected.

The focus of the argument was then on the issue of the most relevant policy, with the focus of the case being on policies IB2(1)(b) and IB2(5).

[65] Counsel for the Council, in addressing the extent of protection that is appropriate in the circumstances, placed the most weight on Policy IB2(5):

Policy 5: To provide for the sustainable use of indigenous vegetation including scheduled significant indigenous biodiversity sites where the adverse effects of this use are minor.

[66] She submitted, based on Mr Shaw's evidence, that classifying harvesting in



In relation to permitted activities, see *Twisted World Limited v Wellington City Council* W024/2002 at [62]-[64]; in relation to restricted discretionary activities see *Auckland City Council v John Woolley Trust* (2007) 14 ELRNZ 106 at [49] (HC); and in relation to discretionary activities, see *Lakes District Rural Landowners Society Inc v Wakatipu Environmental Society Inc* C75/2001 at [43]-[44].

Schedule A sites as non-complying would go too far, given the extent to which the plan provided for the assessment of effects in terms of specific criteria and the status of discretionary left open the ability of the Council to decline an application.

[67] In relation to classifying harvesting in Schedule C sites as permitted, she submitted, on the basis of Mr Shaw's evidence that the effects would be no more than minor, that it was unnecessary to impose the costs of the consenting process on landowners except where grazing was proposed during the regeneration phase.

[68] It was common ground that grazing generally slows the regeneration of indigenous species, but that as kānuka and mānuka are relatively unpalatable to stock they are able to regenerate in the presence of managed grazing. On that basis, the parties were agreed that the activity status in Schedule C sites should be restricted discretionary where grazing is proposed during the regeneration phase, which amounts to a partial allowance of the Society's appeal.

[69] The Council proposed that, should the Court confirm the status of Activity 9 in Schedule C sites as otherwise permitted, this outcome could be provided for in the rules by inserting a footnote to that activity status stating that restricted discretionary status applies where grazing is proposed during the natural regeneration phase. The assessment of an application for consent for that activity would not be against the assessment criteria for clearance of indigenous vegetation and so the heading of Rule 15.4.1 would explicitly exclude Activity 9. Instead, such assessment was proposed to be dealt with by a new rule 15.4.4 setting out the restrictions on the Council's discretion, as follows:

- 15.4.4 Harvesting of kānuka and mānuka where restricted discretionary activity status is due to grazing during regeneration in Schedule C sites (Rule 15.2.1.2(9))
- 15.4.4.1 Council shall restrict its discretion to:
 - a. Timing to enhance the regeneration or establishment of mānuka and kānuka;
 - b. Stock type;

EWIRONN

- c. Grazing intensity;
- d. Stock containment methods; and
- e. Potential adverse effects on water bodies within the property.

[70] Counsel for the Council also addressed the relocation and expansion of condition (c) in Activity 15.2.1.2(9) (as notified) to become a new rule 15.2.6, in the following terms:

15.2.6 Harvesting of kānuka and mānuka in Schedule C sites (Rule 15.2.1.2(9))
15.2.6.1 An initial plan prepared by a suitably qualified professional identifying that the areas to be harvested meet the requirements in (c) and (d) of 15.2.1.2(9) is

submitted to Council prior to the activity being carried out, and two further plans verifying that replanting and/or regeneration is occurring in accordance with (a) and (b) of 15.2.1.2(9) are submitted to Council at five and 15 year intervals after the clearance has occurred.

[71] Counsel submitted that this rule would apply to Activity 15.2.1.2(9) regardless of its activity status because it forms part of the rules for indigenous biodiversity generally. We note the statement at the beginning of section 15.2 of the District Plan:

The following standards and terms apply to Permitted, Controlled, and Restricted Discretionary activities and will be used as a guide for Discretionary and Non-Complying activities.

[72] Should any harvesting of kānuka and mānuka not meet the standards and terms²⁶ of Rule 15.2.1.2(9) or Rule 15.2.6, counsel noted that then it would be subject to Rule 15.2.1.2(14), the catch-all activity rule which makes activities involving indigenous vegetation clearance or modification or habitat disturbance not otherwise provided for in the activity table a non-complying activity in sites listed in Schedule A and a discretionary activity in sites listed in Schedules B and C.

[73] The Court expressed a doubt about the likelihood of compliance with Rule 15.2.6.1, particularly at years five and 15 and especially where the subject property may have been transferred. In reply, counsel for the Council submitted that much of the land listed in Schedule C is Māori land and unlikely to be transferred to third parties. She said that monitoring of sites that had been subject to harvesting would occur whether the activity was the subject of a consent or not and whether the costs of monitoring were the subject of an administrative charge under s 36(1)(c) or not.

[74] In response, counsel for the Society placed the most weight on Policy IB2(1)(b):

Policy 1(b): To ensure that subdivision, use and development, is undertaken in a manner that protects scheduled **significant indigenous biodiversity sites** by: ...

(b) outside the coastal environment, avoiding and where avoidance is not practicable, remedying or mitigating adverse effects including the loss, fragmentation or degradation of those sites and the cumulative effects on ecosystems.

[75] Counsel for the Society approached the issue of the appropriate activity status for harvesting k\u00e4nuka and m\u00e4nuka by referring us to the decision in Royal Forest and Bird Protection Society of NZ Inc v New Plymouth District Council. There the Court was concerned with the level of protection of significant natural areas required in terms

Being the "requirements, conditions, and permissions" referred to in s 87A of the Act.

Royal Forest and Bird Protection Society of NZ Inc v New Plymouth District Council [2015] NZEnvC 219.

ENVIRONIN

of s 6(c) of the Act. By analogy with the consideration of the requirements of s 6(a) and (b) of the Act taken by the Supreme Court in *Environmental Defence Society v NZ King Salmon*,²⁸ the Environment Court held that there was a requirement to implement the protective element of sustainable management in those circumstances.

[76] While recognising that counsel for the Society referred to the *New Plymouth* case for its clarification of the meaning of the word "protection" which is not defined in the Act, we note that the case concerned an application for declarations and enforcement orders based on claims that the Council had not appropriately recognised and provided for protection of areas of significant indigenous vegetation, among other things. Those circumstances clearly come within the exception of incompleteness to the hierarchical approach as explained by the Supreme Court.

[77] In the present case there is a clear relationship between Policy IB2(1)(b) in the District Plan and Policy MN 8B in the RPS where the former gives effect to the latter, providing local and regional substance in terms of the principles in s 6(c) of the Act. On that basis, and consistent with the approach described in the *Appealing Wanaka* decision²⁹ discussed above, we should not go back to Part 2 of the Act in a more general assessment of what is appropriate.

[78] Counsel for the Society stressed the character of the adverse effects of the harvesting activity and relied on the evidence of Ms Myers in relation to the disruption of forest succession, loss of habitat, hedge effects and the particular threat to Schedule A sites given their small size. She also submitted that the evidence that little or no harvesting was presently occurring in the Schedule A and C sites meant that there was no economic incentive to undertake harvesting and therefore it would be unnecessary to provide for that activity so as to enable reasonable use of the land. With respect, we think that latter submission is not supported by the scheme of the Act or other authority. In our view, the Act is not drafted on the basis that activities are only allowed where they are justified: rather, the Act proceeds on the basis that land use activities are only restricted where that is necessary.

[79] Another point raised in the argument before us was the notion that the classification of an activity as non-complying tended to indicate that it ought not to occur, while the classification as discretionary usually means that the activity will be

Environmental Defence Society v NZ King Salmon [2014] NZSC 38; [2014] 1 NZLR 593; [2014] NZRMA 195; (2014) 17 ELRNZ 442 at [24]-[28].

Appealing Wanaka Inc v Queenstown Lakes District Council [2015] NZEnvC 139.



acceptable if it is made subject to appropriate conditions.

[80] With respect, cognisant of the degree to which some earlier decisions of the Court noted above³⁰ may give that impression, we consider it better to approach these two classifications in their statutory context. In particular, they share the same consenting provision in s 104B of the Act, which is expressed simply as a general discretion. While a non-complying activity must first pass one of the thresholds set out in s 104D, if it does so then in terms of s 104B it is to be considered on the same statutory basis as a discretionary activity. At that stage, both types of activities must be considered in terms of the matters set out in s 104 of the Act, including having regard to any effects on the environment of allowing that activity and any relevant provisions of any of the planning documents listed in s 104(1)(b). Typically, the most relevant provisions will be the objectives and policies which bear most directly on the activity or others of like nature and on the environmental context in which the activity is proposed to be established.

[81] In relation to the Schedule A sites, we conclude that a discretionary activity classification is the most appropriate for the activity of harvesting of mānuka and kānuka. We consider that this activity status responds to the policy framework in the District Plan by providing suitable protection of SIBS through an assessment and consenting process for sustainable use of the resource. The detailed assessment criteria for this activity should ensure a thorough analysis of all likely effects, including effects on wider ecosystems. Given those provisions in the District Plan, we do not see any reason to require a prior threshold assessment under s 104D of the Act: that would amount to a further restriction which would add little if anything to the assessment under s 104.

[82] In relation to the Schedule C sites, we conclude that a permitted activity classification is the most appropriate for the activity of harvesting of mānuka and kānuka where grazing will not occur during the regeneration phase. We consider that the requirements, conditions, and permissions for this activity appropriately delimit the extent to which it could occur without a resource consent being required and provide a reasonably clear boundary to the activity for the purposes of monitoring and enforcement. We also have regard to the fact that harvesting of mānuka and kānuka has been occurring in the district for a long time without evidence of more than minor adverse effects on the environment. We also note the fact that currently little or no such

At fn 23 and fn 24.

harvesting activity is occurring in the Schedule C sites and see no evidence that a requirement to obtain resource consent should be imposed on any sort of pre-emptive basis. We acknowledge the relationship of the Māori owners with much of the land listed in Schedule C and take into account the principles of the Treaty of Waitangi / Te Tiriti o Waitangi and the purpose and principles of Te Urewera Act 2014 in reaching our conclusion.

- [83] We are grateful to the parties for the constructive way in which they have worked together to improve the related provisions of the District Plan, including since mediation. In particular:
 - (a) We endorse the suggested amendment of the activity description to replace the words "in the same year" with "within one year." This amendment effectively addresses the potential problem of treating the activity as occurring within a calendar year when it is much more likely to be seasonal.
 - (b) We endorse the agreed position that if harvesting in the Schedule C sites is to be generally a permitted activity, nonetheless it should be a restricted discretionary activity if grazing is proposed in the harvested area during the regeneration phase, given the effect of grazing to delay such regeneration.
 - (c) As a consequence of that adjustment to the activity status in the Schedule C sites, we also confirm the appropriateness of the amendments to the headings of Rules 15.2.6, 15.4.1 and 15.4.4 to make that distinction clear.
- [84] We attach to this decision as **Attachment A** the relevant provisions of the District Plan, amended in accordance with our decision. We attach as **Attachment B** the same provisions with those amendments shown with deletions struck through and additions underlined.

[85] In accordance with the Court's usual practice on appeals under clause 14 of Schedule 1 to the Act, there is no order as to costs.

For the Court:

P A Kirkpatrick

Environment Judge

Attachment A

Relevant provisions of the Whakatāne District Plan, amended in accordance with this decision

1. In Rule 15.2.1 Activity Status Table:

	Activity Status	Schedule A	Schedule B	Schedule C
9.	Harvesting of mānuka and kānuka, excluding any kānuka in the Rural Coastal zone, for commercial use provided that: a. an area equal to that harvested annually is replanted within one year in the same or similar indigenous species or allowed to naturally regenerate; b. the replanted or regenerating area is not subject to any further harvesting operation until at least twenty years has elapsed from the commencement of replanting or regeneration; c. no more than 10% of the total area of kānuka and mānuka in a scheduled feature on any site is harvested in any one year; and d. kānuka and mānuka is harvested only from identified areas where kānuka and mānuka represent at least 80% of the vegetation canopy cover.	D	RD	P ¹

¹ RD activity status applies where grazing is proposed during the natural regeneration phase

2. New rule 15.2.6.1

15.2.6 Harvesting of kānuka and mānuka in Schedule C sites (Rule 15.2.1.2(9))

An initial plan prepared by a suitably qualified professional identifying that the areas to be harvested meet the requirements in (c) and (d) of 15.2.1.2(9) is submitted to Council prior to the activity being carried out, and two further plans verifying that replanting and/or regeneration is occurring in accordance with (a) and (b) of 15.2.1.2(9) are submitted to Council at five and 15 year intervals after the clearance has occurred.

Amended heading of Rule 15.4.1

15.4.1 Clearance of Indigenous Vegetation (Activity Status 15.2.1), including placement or construction of a building (excluding 15.2.1.2(9) in Schedule C sites where restricted discretionary activity status is due to grazing during regeneration)



4. New Rule 15.4.4


- 15.4.4 Harvesting of kānuka and mānuka where restricted discretionary activity status is due to grazing during regeneration in Schedule C sites (Rule 15.2.1.2(9))
- 15.4.4.1 Council shall restrict its discretion to:
 - a. Timing to enhance the regeneration or establishment of mānuka and kānuka;
 - b. Stock type;
 - c. Grazing intensity;
 - d. Stock containment methods; and
 - e. Potential adverse effects on water bodies within the property.

5. New and Amended Definitions

Indigenous Vegetation means any native naturally occurring plant community containing a complement of habitats and native species normally associated with that vegetation type or having the potential to develop these characteristics. It includes vegetation with these characteristics that has regenerated following disturbance or has been restored or planted. It excludes plantations and vegetation that have been established for commercial purposes.

Where indigenous vegetation naturally regenerates or is replanted within a SIB in accordance with Rule 15.2.1.2(9), it is not a "plantation or vegetation established for commercial purposes" as described in the definition of indigenous vegetation.

Naturally regenerate means the harvested area is retired from other active land uses (including grazing) and indigenous vegetation is allowed to regenerate through natural processes. For kānuka and mānuka dominant stands this will typically take ten to twenty years.



Attachment B

Relevant provisions of the Whakatāne District Plan, amended in accordance with this decision

Amendments are shown with deletions struck through and additions underlined

1. In Rule 15.2.1 Activity Status Table:

	Activity Status	Schedule A	Schedule B	Schedule C
9.	Harvesting of mānuka and kānuka, excluding any kānuka in the Rural Coastal zone, for commercial use provided that: a. an area equal to that harvested annually is replanted in the same within one year in the same or similar indigenous species or allowed to naturally regenerate; b. the replanted or regenerating area is not subject to any further harvesting operation until at least twenty years has elapsed from the commencement of replanting or regeneration; bc. no more than 10% of the total area of kānuka and mānuka in a scheduled feature on any site is harvested in any one year; and d. kānuka and mānuka is harvested only from identified areas where kānuka and mānuka represent at least 80% of the vegetation canopy cover. c. a sustainable management plan verifying the above is submitted to Council.	RĐ <u>D</u>	€ RD	P ¹

¹ RD activity status applies where grazing is proposed during the natural regeneration phase

2. New rule 15.2.6.1

15.2.6 Harvesting of kānuka and mānuka in Schedule C sites (Rule 15.2.1.2(9))

An initial plan prepared by a suitably qualified professional identifying that the areas to be harvested meet the requirements in (c) and (d) of 15.2.1.2(9)) is submitted to Council prior to the activity being carried out, and two further plans verifying that replanting and/or regeneration is occurring in accordance with (a) and (b) of 15.2.1.2(9) are submitted to Council at five and 15 year intervals after the clearance has occurred.

Amended heading of Rule 15.4.1

15.4.1 Clearance of Indigenous Vegetation (Activity Status 15.2.1), including placement or construction of a building (excluding 15.2.1.2(9) in Schedule C sites where restricted discretionary activity status is due to grazing during regeneration)



4. New Rule 15.4.4

- 15.4.4 Harvesting of kānuka and mānuka where restricted discretionary activity status is due to grazing during regeneration in Schedule C sites (Rule 15.2.1.2(9))
- 15.4.4.1 Council shall restrict its discretion to:
 - a. Timing to enhance the regeneration or establishment of manuka and kanuka;
 - b. Stock type;
 - c. Grazing intensity;
 - d. Stock containment methods; and
 - e. Potential adverse effects on water bodies within the property.

5. New and Amended Definitions

Indigenous Vegetation means any native naturally occurring plant community containing a complement of habitats and native species normally associated with that vegetation type or having the potential to develop these characteristics. It includes vegetation with these characteristics that has regenerated following disturbance or has been restored or planted. It excludes plantations and vegetation that have been established for commercial purposes.

Where indigenous vegetation naturally regenerates or is replanted within a SIB in accordance with Rule 15.2.1.2(9), it is not a "plantation or vegetation established for commercial purposes" as described in the definition of indigenous vegetation.

Naturally regenerate means the harvested area is retired from other active land uses (including grazing) and indigenous vegetation is allowed to regenerate through natural processes. For kānuka and mānuka dominant stands this will typically take ten to twenty years.

