IN THE MATTER	of the Resource Management Act 1991
AND	
IN THE MATTER	of the Queenstown Lakes Proposed District Plan
AND	
IN THE MATTER	of Hearing Stream 9: Jack's

**Point Zone** 

## MINUTE CONCERNING LAND OWNERSHIP MAPS

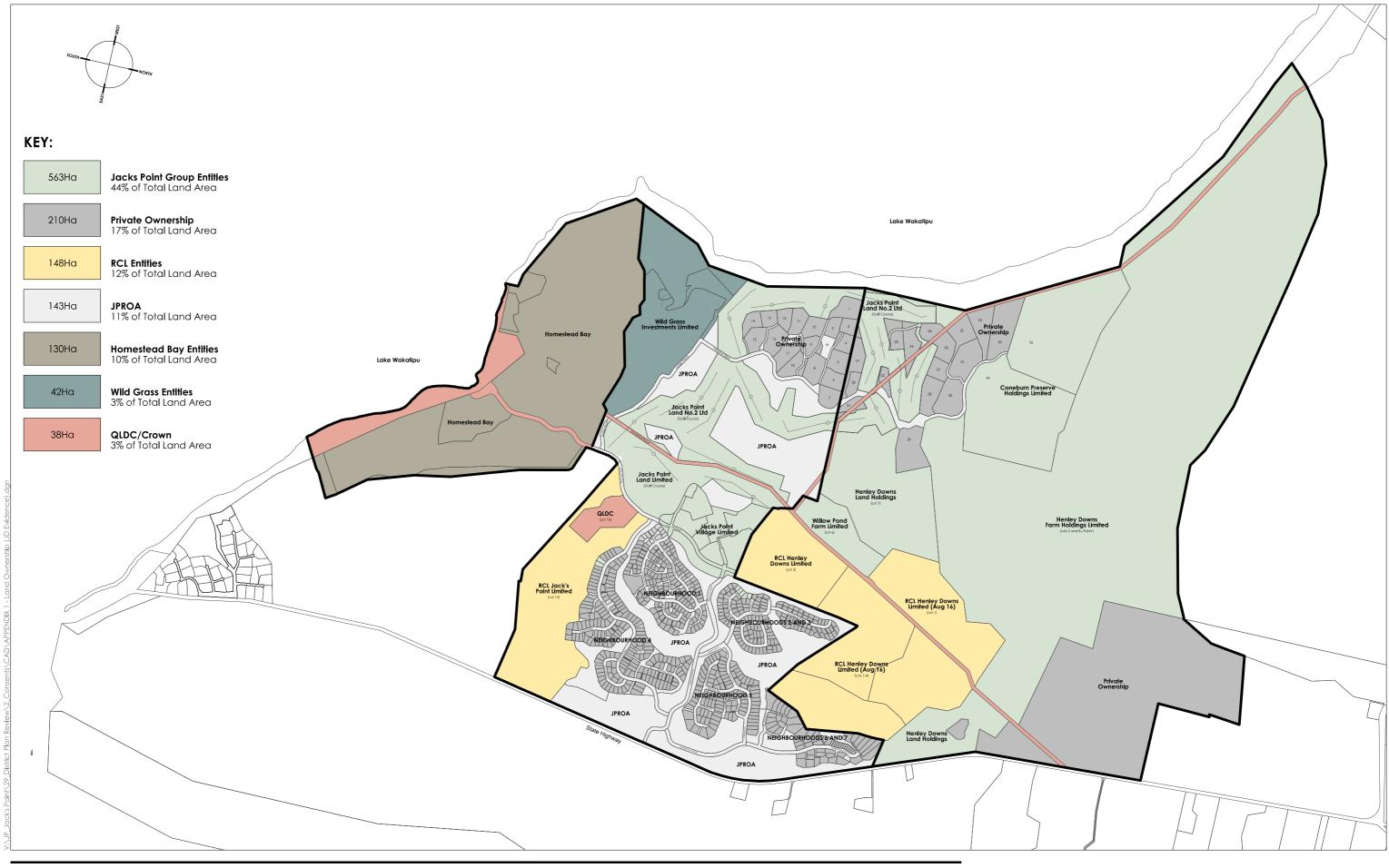
- At the hearing on 15 February 2017, Mr John Darby presented evidence stating that the Jack's Point Group, of which he is a Director, controlled 563 hectares, being 44% of the Zone's area (paragraph 5(a)). He also provided as Appendix 1 to that evidence a map showing land ownership supporting that statement.
- 2. The following day, Mr David Wightman, a Director of RCL Real Estate Pty Limited ("RCL"), in his evidence to the Hearing Panel, listed a series of properties in the Jack's Point Zone that he stated RCL controlled. We asked that this be mapped so we could understand the respective interests of the two companies. On Friday 17 February 2017, Mr Wells as representative for RCL provided two plans identifying properties as either owned by RCL, controlled by RCL, or subject to purchase by RCL.
- 3. On the face of it, the two classifications of ownership provided do not appear consistent. We wish to be sure that we have an undisputed factual understanding of land ownership within the zone.
- 4. The three relevant maps are attached to this Minute.
- 5. We ask that the Jack's Point Group either confirm that these two classifications are consistent, or identify any areas of inconsistency, and the basis for claiming inconsistency. Such response is to be provided to the Council at <u>DP.Hearings@qldc.govt.nz</u> by 4pm Friday 24 February 2017 and copied to RCL.
- If any inconsistencies are claimed by the Jack's Point Group, RCL will have until 4pm on Thursday 2 March 2017 to file any response to the same address.

For the Hearing Panel

Augent

Denis Nugent 18 February 2017







SCALE: 1:10,000 (A1); 1:20,000 (A3)

CONSULTANTS:

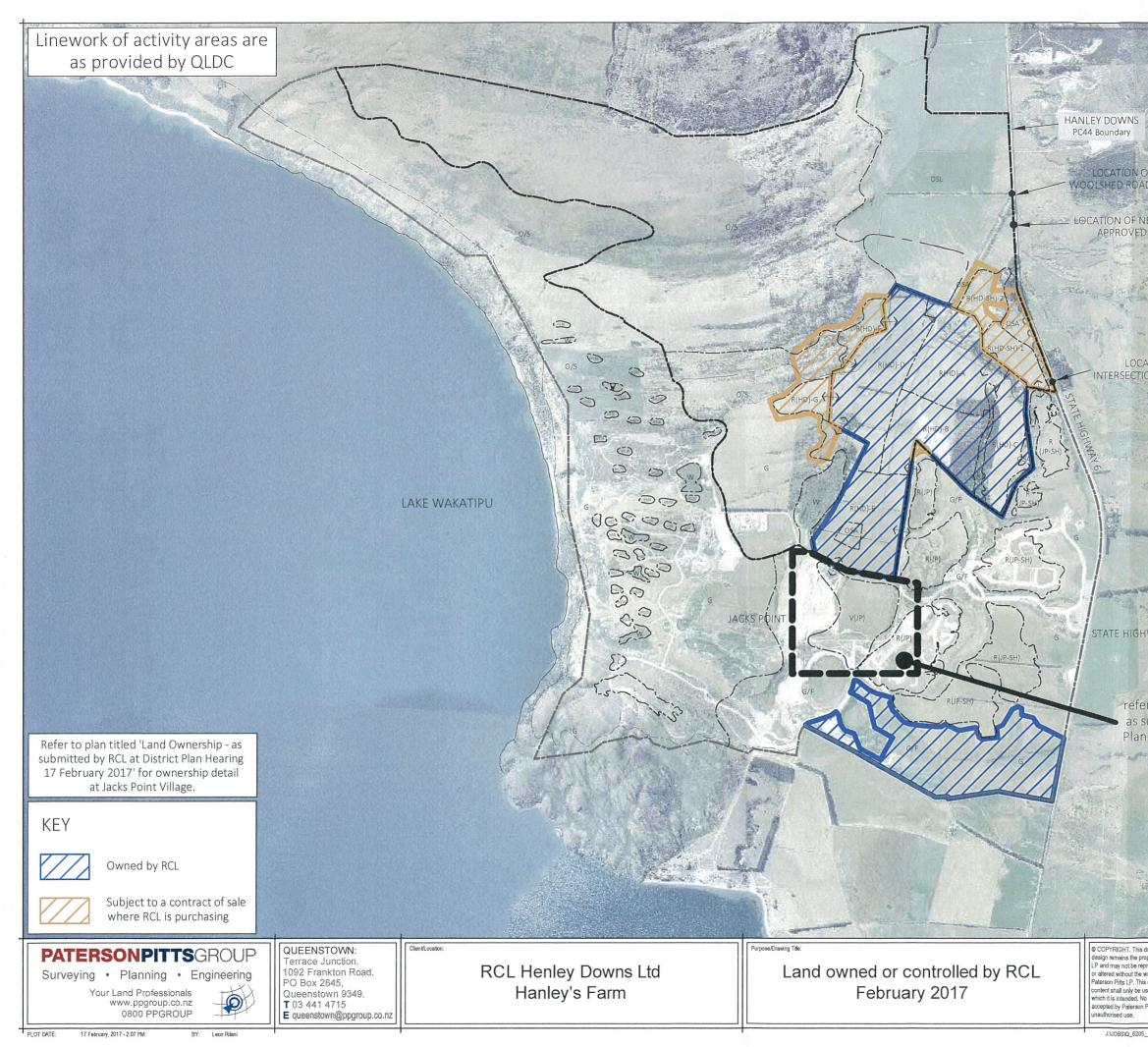
## NOTES: Disclaimer

Every precaution has been taken to establish the accuracy of the Information set out here. Prospective to the property information set out here and should make their yown independent enquifies to satisfy the an agreement to buy, Jacks Polint Management IIII-tello, Darby Partners: Initined nor any related compa of any errors, Inaccuracies or misstatements contained herein, should any details prove to be incomple ny will accent ~ ts prior to entering into ponsibility in respect REVISION: NO DESCRIPTION For Evidence

DATE DRAWN REVIEWED APPROVED 14.02.17 ZC TG JD

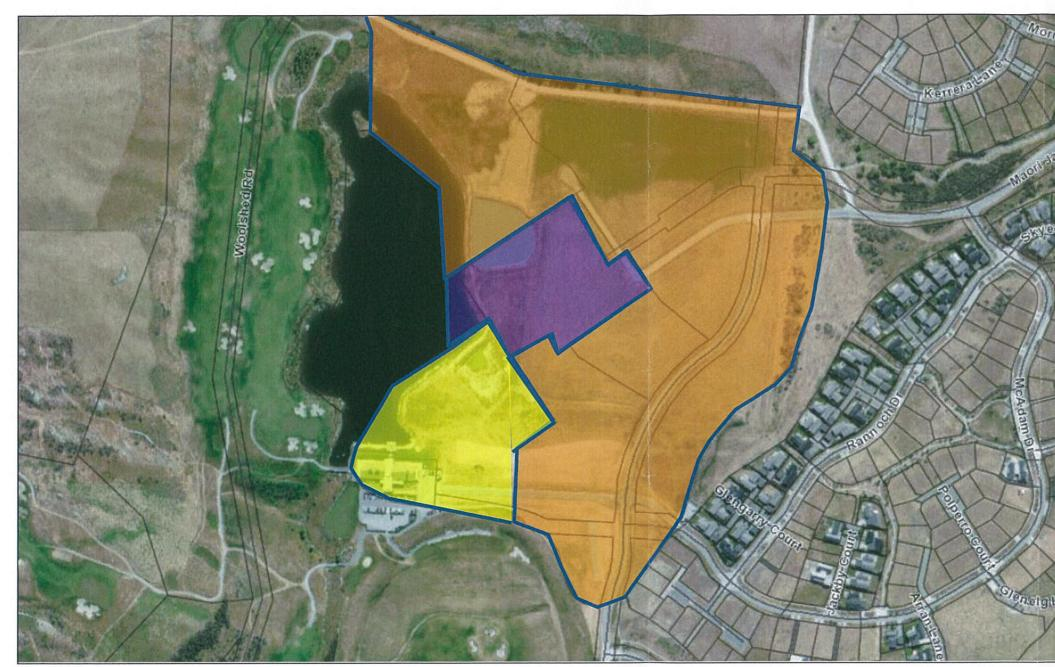
Level 1, Steamer Wharf, Lower Beach Street PO Box 1164, Queenstown 9348 Tel +64 3 450 2200 Fax +64 3 441 1451 info@darbypartners.co.nz www.darbypartners.co.nz

## **JACK'S POINT ZONE** APPENDIX 1: LAND OWNERSHIP

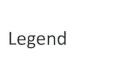


5	1.			Sale in		1
					N	
	THE STATE			Re la		1
				1		
and the second	Paris and			A.	1000	
F EXISTING			1 are	and a second sec		a har
DINTERSECTIC	N			1		and and a
EW INTERSECT	TION					
UNDER PC44	Call and		- a	di,	and a star	Reins
	P			ALC: NOT	and a	
reading spins of						e . air
2	A Star & Day	an provide and	Soften L			
Second St.	4.0				area an	and the second
TION OF NEW				Series .		12
ON NOW CONS	SENTED	in the second			N. Cart	19/10
				garal C	1 sh	1
		調為	Night	and the second s		
	and the second	C CAL	15.2C		and the second	
	Contraction of the			177	100	
Section States	and a state					1
1.1.1	4				die 1	E II
AND DESCRIPTION OF THE PARTY OF	A DE			19 1 19 19 19 19 19 19 19 19 19 19 19 19		1
Since and			and the	in de	1 a	4
WAY ACCESS	The Algoria		a set		and and a start of the	2-03
		- and		and the	Not to	A IS AN
	10	1		and and		and a
r to plan 'La ubmitted by					et ja	1
Hearing 17	February	y 2017'				1
and such					1. A. A.	A. C.
	1 the	Barry				P
	Calls.					
			A ANE	3		
TA BLA	Om	and a set	500m		1,000	m
				1		
		SC	CALE B	AR	No.	1
trawing, content, and	Surveyed by:	-	Original Size:	Scale: 1.5	20,000 at	A3
perty of Paterson Pitts roduced in part or full written permission of	Designed by: Drawn by: Checked by:	- MA / DB Feb 2017 DW Feb 2017	A3	1.2	10,000 at	
drawing and its sed for the purpose for liability shall be	Approved by: Job Ref.	-	Sheet No:	DO N Revision No:	OT SCAL	
Pitts LP for its	Q6205 - 1	4	4	B	17/02/2	017

J'. JOBSIQ\_6205\_\_RCL HANLEY DOWNSICADI 170217 RCL OWNED AREAS -REVBIPPQ6205-14-1B-3B RCL OWNED OR CONTROLLED LAND.DWG



Land Ownership – As submitted by RCL at District Plan Hearing 17 February 2017



Subject to a contract of sale to Jacks Point Village Holdings



Owned by Jacks Point



Controlled by RCL via mortgage

