

VICTORIA FLATS | GENERAL INDUSTRIAL ZONE GRAPHIC ATTACHMENT - FURTHER EXHIBITS FOR HEARING

Prepared for Cardrona Cattle Company Ltd. by Rough and Milne Landscape Architects Ltd | 12 August 2020

rough & milne landscape architects

DOCUMENT INFORMATION

project VICTORIA FLATS GEN	IERAL INDUSTRIAL ZONE	
project no.		

address LOT 2 DP 420346 & LOT 8 DP 402448

client CARDRONA CATTLE COMPANY LTD

status

19139

FOR REVIEW

revision

FOR REVIEW 11/08/2020 0

reviewed by

AUTHOR: AN CHECKED BY: TΜ

document

SUMMARY (A4 WRITTEN REPORT)

prepared by ROUGH & MILNE LANDSCAPE ARCHITECTS LTD.

disclaimer

These plans and drawings have been produced as a result of information provided by the client and/or sourced by or provided to Rough and Milne Landscape Architects Limited (r+m) by a third party for the purposes of providing the services. No responsibility is taken by r+m for any liability or action arising from any incomplete or inaccurate information provided to r+m (whether from the client or a third party). These plans drawings are provided to the client for the benefit and use by the client and for the purpose for which it is intended.

© Rough and Milne Landscape Architects Limited 2020

Data Source:



 $(\hat{\mathsf{T}})$

GRAPHIC ATTACHMENT - FURTHER EXHIBITS FOR HEARING, TO ACCOMPANY LANDSCAPE EVIDENCE

CONTENTS

further exhibits

SHEET	
04	Structure Plan
05	Viewpoint Location Plan
06	Viewpoint Photographs 1 & 2

- 07 Viewpoint Photograph 3
- 08 ZTV Analysis Ground Level
- 09 ZTV Analysis 6m
- 10 ZTV Analysis 10m

NB: This document is intended to be printed A3 Landscape format



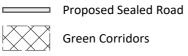




Proposed GIZ Boundary

Parcel Boundaries

Area 1 Area 2 Area 3



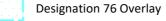
- 🗖

Green Corridors

Transmission Lines



Planted Amenity Setbacks



---- Setbacks

rough & milne landscape architects

Data Source: Land Information New Zealand Stats New Zealand





Victoria Flats GIZ Structure Plan



Viewpoint Location

 Proposed GIZ Boundary •••

Parcel Boundaries





Viewpoint Location Plan




State Highway 6 Viewpoint 1 with Overlay of Structure Plan Zones



State Highway 6 Viewpoint 2 (Google Street View) with Overlay of Structure Plan Zones

04/08/2020 A3 Olympus OM-D E-M10 Mark II Viewpoint Photographs



State Highway 6 Viewpoint 3 with Overlay of Structure Plan Zones

Viewpoint Photographs



Proposed GIZ Boundary

ZTV Analysis Corridor - West Bound +()

ZTV Analysis Corridor - East Bound HO

 Highly Visible Not Visible

Zone of Theoretical Visibility Composite Analysis - Existing Ground Level



Scale 1:10,000 @A3



Proposed GIZ Boundary

HO-

ZTV Analysis Corridor - West Bound

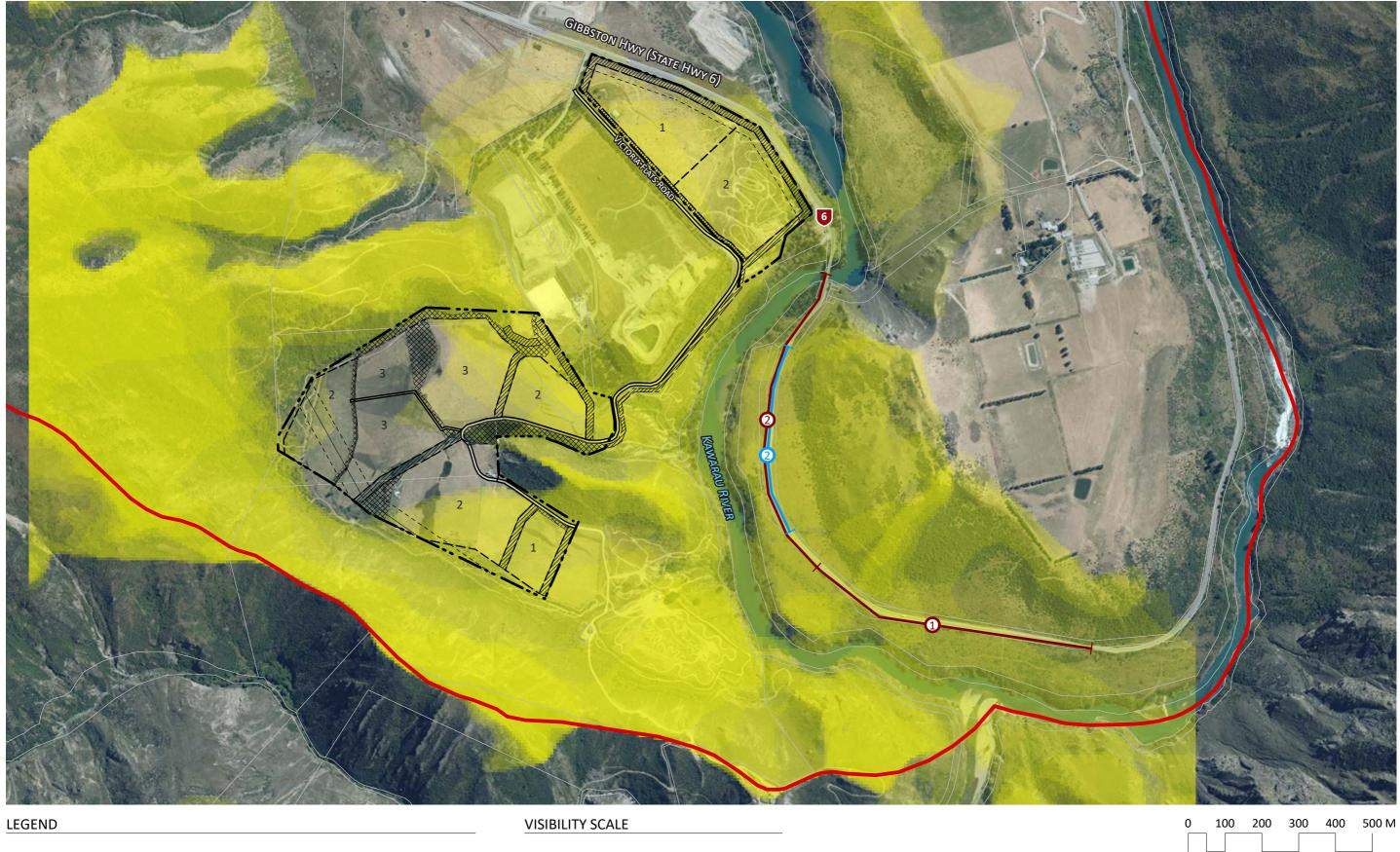
ZTV Analysis Corridor - East Bound HO

 Highly Visible Not Visible



Scale 1:10,000 @A3

Zone of Theoretical Visibility Composite Analysis - 6m



Proposed GIZ Boundary

HO-

ZTV Analysis Corridor - West Bound

ZTV Analysis Corridor - East Bound HO

 Highly Visible Not Visible

Zone of Theoretical Visibility Composite Analysis - 10m



Scale 1:10,000 @A3